

DeKalb County Government Services Center 178 Sams Street Decatur, GA 30030 404-371-2155

www.dekalbcountyga.gov/planning https://www.dekalbcountyga.gov/planning-and-sustainability/public-hearing-agendas-info

Planning Commission Hearing Date: March 4, 2025 Board of Commissioners Hearing Date: March 27, 2025

STAFF ANALYSIS

CASE NO.:	SLUP-24-1246917	File ID #: 2024-0366	
Address:	2098 & 2124 Cedar Grove Road, Ellenwood, Georgia.	Commission District: 3 Super District: 6	
Parcel ID(s):	15 021 01 015; 15 021 01 016		
Request:	For a Special Land Use Permit (SLUP) to allow the construction of single-family attached townhomes. live-work units, and single-family detached cluster homes in the Bouldercrest Overlay District Tier 3 & Soapstone Historic District under RSM (Residential Small Lot Mix) zoning standards.		
Property Owner(s):	Bouldercrest Holdings, LLC		
Applicant/Agent:	Battle Law		
Acreage:	11.35 acres		
Existing Land Use:	Vacant land.		
Surrounding Properties:	Commercial and Single-Family Residential.		
Adjacent Zoning:	North: Bouldercrest Overlay Tier 3/R-100 South: Bouldercrest Overlay Tier 3/R-100 East: MR-2 West: C-1 & HR-3		
Comprehensive Plan:	Comprehensive Plan: SUB (Suburban) <u>X</u> Consistent Inconsist		
Proposed Density: 6.9 du/a	acre	Existing Density: N/A	
Proposed Units/Square Ft.	: 47 single-family, attached	Existing Units/Square Feet: Vacant	
townhomes, 8 live/work unit	ts, 24 rear loaded cluster homes		

STAFF RECOMMENDATION: APPROVAL WITH CONDITIONS (REVISE 3/10/25)

This application was deferred from the November 2024 agenda to allow the applicant time to consider revising the plan to incorporate community concerns raised at the Community Council District 3 meeting on August 14th, 2024. Since the November 21, 2024 Board of Commissioners meeting, the applicant submitted a revised master plan (see attached revised plan dated 03/06/25) which includes a mixture of single-family detached cluster homes and live-work units in addition to single-family attached townhomes, and has decreased the total number of residential units and density from 88 units (7.7 units per acre) to 79 units (6.9 units per acre). This revision also includes two publicly accessible parks/open spaces that will be maintained by the HOA of the development.

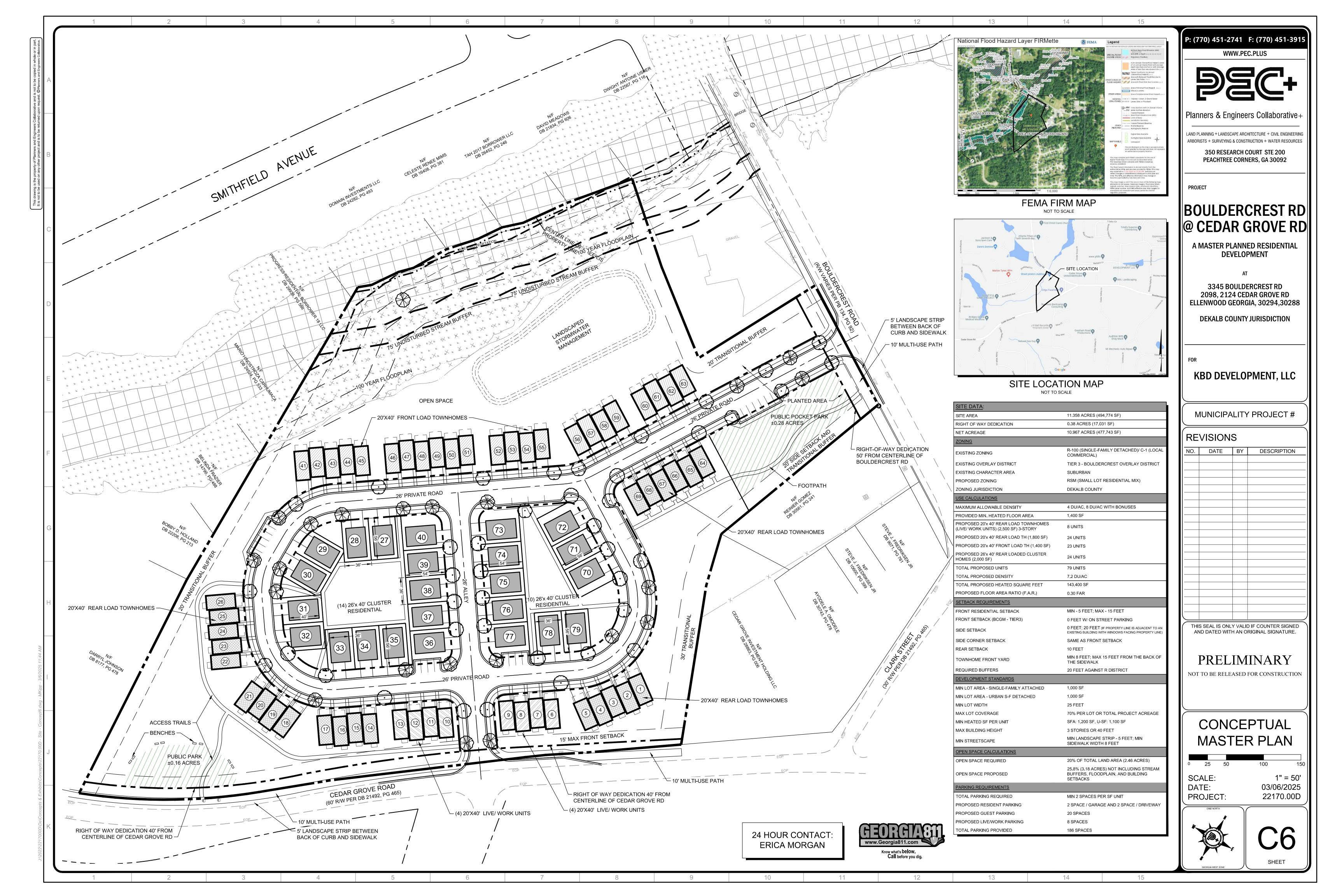
The revised proposal contains a mixture of housing options that are designed to preserve sensitive environmental features (floodplain and stream buffers along northern portion of the site). The plan also provides for more than the minimum degree of open space (20% required, 30% provided) along with opportunities for passive recreation for the immediate and surrounding community, and streetscape improvements. The proposed mix of townhomes, single-family cluster homes, and live/work units at a maximum of 6.4 units per acre appears to be consistent with the Tier 3 goals of the BOD to "promote small scale development within a mixed-use context to provide for a more compatible use to adjacent single-family

neighborhoods" (Section 3.39.2.C, Bouldercrest Overlay District). With appropriate zoning conditions the project is also consistent with the following goals, strategies, and guiding principles of the 2050 Comprehensive Plan: 1. Maximum density of eight dwelling units per acre; 2. New development should be designed to preserve existing undeveloped greenspace including the provision of cluster development; 3. Promotion of streetscaping and a strong public realm; 4.Protect existing single-family neighborhoods through appropriate transitions, buffers, and infill development; 5. Provide a variety of housing options for County residents; 6. Development should prioritize sustainability and the preservation of DeKalb County's dwindling natural spaces and undeveloped areas; and 7. Promote healthy living within neighborhoods by incorporating a pedestrian environment that encourages socialization, walking, biking, and connectivity (page 29 and 47, 2050 Comprehensive Plan).

While there is a significant amount of open space provided, the BOD requires that all open space be publicly accessible and provide connections from public sidewalks and adjacent parks/open space. The applicants updated plan (dated 3/6/25) now shows these open spaces are connected an accessible. Additionally, the updated plan has addressed the minor technical issues from Planning Department Staff mentioned at the March Planning Commission meeting, although relatively minor variances may be necessary. Therefore, it is the recommendation of the Planning & Sustainability Department that the application be "Approved" with the following conditions.

- 1. There shall be a mixture of single-family detached cluster homes, single-family attached townhomes and live-work units constructed at the Site. The maximum number of residential dwelling units must not exceed 79 units. No less than 25% of the Site shall be maintained as open space, this shall not include stream buffers and floodplain areas. Any request to increase the number of units shall be deemed a major change and thus, subject to major modification procedures, per Section 7.3.10 of the DeKalb County Zoning Ordinance.
- 2. There shall be general compliance with the locations of single-family cluster homes, single-family attached townhomes, live-work units, open space, and two pocket parks shown on the approved site plan, dated March 6, 2025, entitled "Bouldercrest Road @Cedar Grove Road Conceptual Master Plan" by PEC Planners & Engineers Collaborative. To the extent that there is any conflict between the site plan and the other approved conditions, the written conditions shall control. To the extent there is any conflict between the site plan and the DeKalb County Zoning Ordinance, the Zoning Ordinance shall prevail. Changes to the location of homes due to significant engineering, topography, or archaeological challenges shall be permitted.
- 3. The approval of this SLUP application by the Board of Commissioners shall have no bearing on the requirements for other regulatory approvals under the authority of the Zoning Board of Appeals or other entity whose decision should be based on the merits of the application under review by such entity.
- 4. General consistency with the live-work, townhomes, and single-family cluster conceptual elevations prepared by Eric Morgan submitted to the Planning & Sustainability Department on February 26, 2025 a copy of which is attached hereto as Exhibit A, subject to the requirements set forth in Section 3.39.6 of the DeKalb County Zoning Ordinance. Consistent with the submitted elevations, the live-work units must show a distinctive office architecture on the bottom floor and residential on the top floors. When viewed from any street, the bottom floor should look like its designed to be a commercial/retail/office space.
- 5. Consistent with the Site Plan dated March 6, 2025, pedestrian trails which connect the project to the open space and park areas from Bouldercrest Road and Cedar Grove Road shall be provided prior to the issuance of any building permits.

- 6. All internal streets shall be private. Transportation improvements including but not limited to right-of-way dedications, landscape strips, sidewalks/multi-use paths shall be as required by the DeKalb County Transportation Department.
- 7. All housing units built in the development shall be "solar ready" and have electric service panels with sufficient capacity to accommodate electric vehicle charging within any attached garages and solar roof panels. The electrical panel shall be sized to accommodate a 40- amp double pole breaker on the opposite end of the panel labeled "reserved for solar". A minimum of one 240 V AC plug will be installed in each attached garage to accommodate electric vehicle charging. Details for each home shall be provided during building permit review.
- 8. Prior to the issuance of any certificates of occupancy, the two pocket parks shall be completed.





DeKalb County Government Services Center 178 Sams Street Decatur, GA 30030 404-371-2155

www.dekalbcountyga.gov/planning https://www.dekalbcountyga.gov/planning-and-sustainability/public-hearing-agendas-info

Planning Commission Hearing Date: March 4, 2025 Board of Commissioners Hearing Date: March 27, 2025

Exhibit A





February 2, 2025

VIA Email (jreid@dekalbcountyga.gov)

John Reid, Senior Planner DeKalb County Planning & Sustainability Dept. 178 Sams Street Decatur, GA 30030

Re: Amendment to SLUP-24-124917 (Bouldercrest/Cedar Grove Road)

Dear John:

Enclosed please find the following items regarding SLUP-24-124917:

- 1. Amended and Restated Application Form: The form was modified to updated the contact information for the Applicant, and to add to update the SLUP request to include the following product types: (a) townhomes, (b) cluster homes, and (c) live/work units.
- 2. Updated Owner Authorization Form
- Updated Conceptual Master Plan dated January 27, 2025 prepared for KBD Development, LLC for 3345 Bouldercrest Rd, and 2098 & 2124 Cedar Grove Rd by Planners & Engineers Collaborative
- 4. Updated proposed elevations

Please be advised that I have scheduled a follow-up meeting with the Bouldercrest Community through their representative, Ms. Pat Culp to discuss the updated site plan. The meeting will be held in-person on Thursday, February 6, 2025 at 6:30pm at a location to be determined by Ms. Culp.

Feel free to contact me should you have any questions regarding the enclosed.

Sincerely,

Michèle L. Battle, Esq.

President/Senior Attorney



AMENDED AND RESTATED

DEPARTMENT OF PLANNING & SUSTAINABILITY

SPECIAL LAND USE PERMIT APPLICATION

Amendments will not be accepted after 5 working days after the filing deadline.

Date Received: Application I	No: SLUP-24-1246917
APPLICANT NAME: ERICA MORGAN c/o Battle Law	, P.C.
Daytime Phone: 404-601-7616 E-Mail: mlb@battl	elawpc.com & jeb@battlelawpc.com
Mailing Address: 3562 Habersham at Northlake, Bldg. J,	Suite 100, Tucker, GA 30084
Owner Name: Bouldercrest Holdings, LLC	
(If more than one owner, attach contact information Daytime Phone: 678-956-4944 E-Mail: cmcho	,
Mailing Address: P.O. Box 20465, Atlanta, GA 30	
SUBJECT PROPERTY ADDRESS OR LOCATION: 2098 & 2124 Ceda	r Grove Rd, Conley, GA 30288 DeKalb County, GA
15 021 01 015 & 15 021 01 016 Parcel ID: Acreage or Square Feet: <u>11.1acres</u> Commission	
Existing Zoning: Tier 3 Proposed Special Land Use (SLUP): Cluste Bouldrecrest Overlay	
I hereby authorize the staff of the Planning and Sustainable Departmen this application.	t to inspect the property that is the subject of
Owner: Agent: X Sign	ature of Applicant:
ALAN	



Notary Public

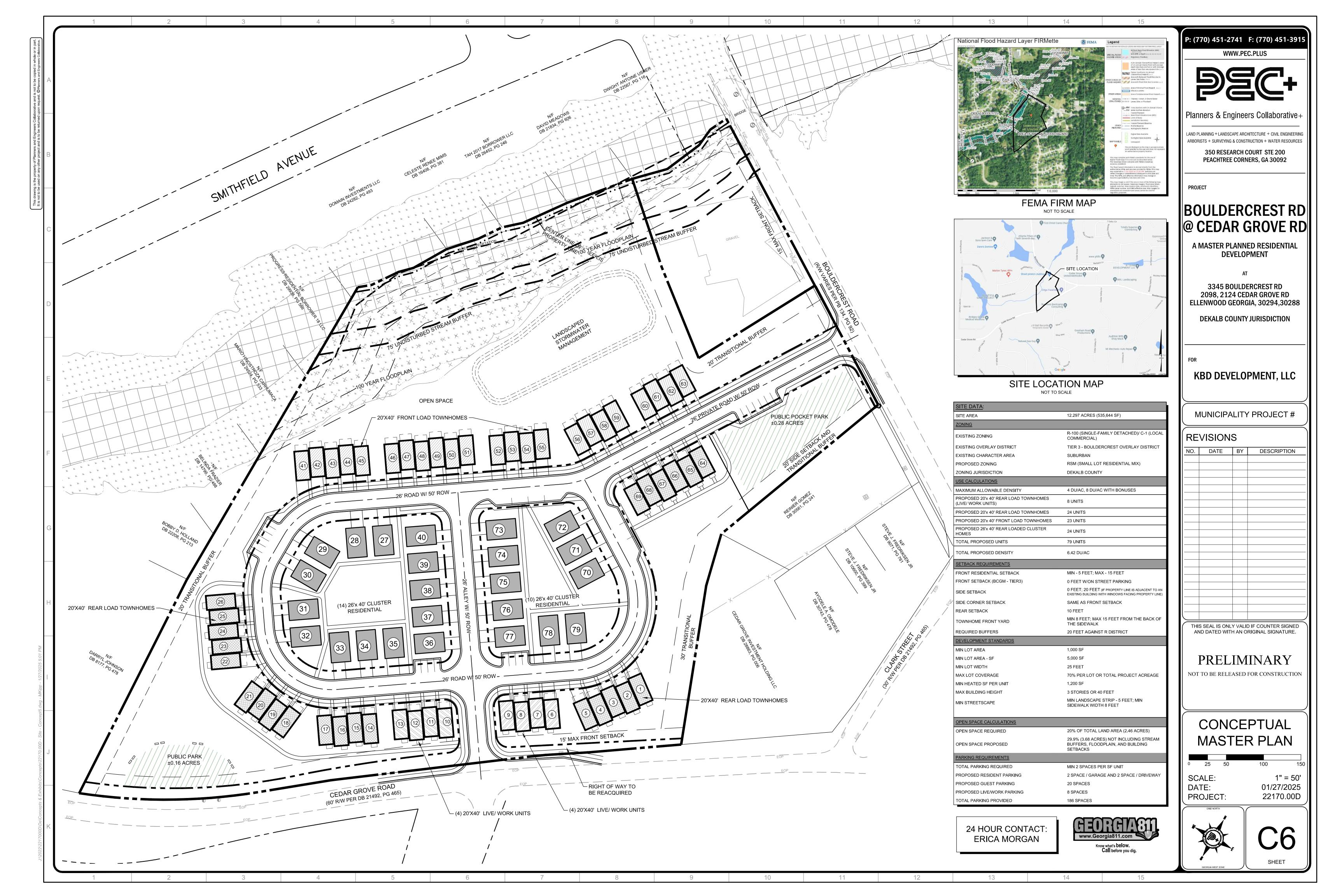
DEPARTMENT OF PLANNING & SUSTAINABILITY

AUTHORIZATION

The property owner should complete this form or a similar signed and notarized form if the individual who will file the application with the County is not the property owner.

TO WHOM IT MAY CONCERN: (I), (WE) Bouldercrest Holdings, LLC Name of owners(s) (If more than one owner, attach a separate sheet) Being (owner) (owners) of the subject property described below or attached hereby delegate authority to: Erica Morgan and Battle Law, P.C. Name of Agent or Representative to file an application on (my), (our) behalf. **NOTARY PUBLIC Bouldercrest Holdings LLC** Fulton County, GEORGIA EM, nanager By: My Commission Expires 11/07/2027 Notary Public Owner **Notary Public** Owner **Notary Public** Owner **Notary Public** Owner

Owner





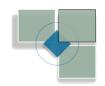




DeKalb County Department of Planning & Sustainability

178 Sams Street, Suite 3600 Decatur, GA 30030





Planning Commission Hearing Date: September 12, 2024
Board of Commissioners Hearing Date: September 26, 2024

STAFF ANALYSIS

Case No.:	SLUP-24-1246917	Agenda #: 2024-0366		
Location/Address:	2098 and 2124 Cedar Grove Road in Ellenwood, Georgia.	Commission District: 3 Super District: 6		
Parcel ID:	15-021-01-015,15-021-01-016			
Request:	1 - 1	o allow the construction of single-family attached District Tier 3 & Soapstone Historic District zoning standards.		
Property Owner:	Bouldercrest Holdings, LLC	Bouldercrest Holdings, LLC		
Applicant/Agent:	Erica Morgan			
Acreage:	11.2 acres			
Existing Land Use:	Vacant Land			
Surrounding Properties:	Commercial and Single-Family Residen	tial		
Adjacent Zoning:	North: Bouldercrest Overlay Tier 3/R-100 South: Bouldercrest Overlay Tier 3/R-100 East: MR-2 West: C-1 & HR-3			
Comprehensive Plan:	SUB (Suburban) X	Consistent Inconsistent		
Proposed Density: 7.8	du/acre	Existing Density: NA		
	Ft.: 82 single-family attached townhom	· ·		

STAFF RECOMMENDATION: FULL CYCLE DEFERRAL

Due to community concerns raised at the Community Council District 3 meeting, the applicant is requesting a full cycle deferral (see attached) to consider potential changes to the application to address some of the concerns. Therefore, it is the recommendation of the Planning & Sustainability Department that the application be "Deferred, Full Cycle".



August 28, 2024

Via Email (rlbragg@dekalbcountyga.gov)

Rachel Bragg, Zoning Administrator DeKalb County Planning & Sustainability Department 178 Sams Street Decatur, GA. 30030

Re: Deferral Request for SLUP-24-124917

Dear Rachel:

On behalf of the Applicant for the SLUP for 2098 & 2124 Cedar Grove Road, I am respectfully requesting to defer this application one cycle.

Sincerely,

Michele L. Battle, Esq.



Government Services Center 178 Sams Street Decatur, GA 30030 www.dekalbcountyga.gov/planning 404-371-2155 (o); 404-371-4556 (f)

Chief Executive Officer
Michael Thurmond

DEPARTMENT OF PLANNING & SUSTAINABILITY

Interim Director Cedric Hudson

Zoning Comments - May 2024

N1. 15-193-09-024. No on-street parking allowed on South Hairston Road or Lost Colony Drive as part of the SLUP comments. IF a Land Development Permits is required for this project- please see infrastructure requirements in Zoning Code 5.4.3 and Land Development Code 14-190. South Hairston Road is classified as a major arterial. Requires a right of way dedication of 50 feet from centerline OR such that all public infrastructure is within right of way, whichever greater. Requires a 10-foot landscape strip (with at least 5 feet between the back of curb and the sidewalk/path) 6 foot sidewalk with 4 foot bike lanes OR (preferred) 10 foot multiuse path in lieu of sidewalk and bike lane. Street Lighting required. (hefowler@dekalbcountyga.gov) Lost Colony Drive is classified as a local road. Requires a right of way dedication of 27.5 feet from centerline OR such that all public infrastructure is within right of way, whichever greater. Requires a 5-foot landscape strip with a 5-foot sidewalk. Requires pedestrian scale streetlights. (hefowler@dekalbcountyga.gov). No poles may remain within the limits of the path/sidewalk on either street.

N2. 16-102-03-014. No comment on SLUP

N3.15-154-01-095. No Comment on SLUP. Shamrock Drive and Kennard Lane are both classified as local roads. IF a Land Development Permit is required for this project- please refer to the requirements in Zoning Code 5.4.3 and Land Development Code 14-190. Requires a right of way dedication of 27.5 feet from centerline OR such that all public infrastructure is within right of way, whichever greater. Requires a 5-foot landscape strip with a 5-foot sidewalk. Requires pedestrian scale streetlights. (hefowler@dekalbcountyga.gov). No poles may remain within the limits of the path/sidewalk on either street.

N4. 18-028-03-003 No comment on SLUP. IF a Land Development Permits is required for this project- please see infrastructure requirements in Zoning Code 5.4.3 and Land Development Code 14-190. Mountain Harbor is classified as a local road. Requires a right of way dedication of 27.5 feet from centerline OR such that all public infrastructure is within right of way, whichever greater. Requires a 5-foot landscape strip with a 5-foot sidewalk. Requires pedestrian scale streetlights. (hefowler@dekalbcountyga.gov). No poles may remain within the limits of the path/sidewalk.

N5. 18-050-14-021. For SLUP: add concrete island to protect the power pole in front of 558. IF a Land Development Permits is required for this project- please see infrastructure requirements in Zoning Code 5.4.3 and Land Development Code 14-190. Medlock Road is classified as a local road. Requires a right of way dedication of 27.5 feet from centerline OR such that all public infrastructure is within right of way, whichever greater. Requires a 5-foot landscape strip with a 5-foot sidewalk. Requires pedestrian scale streetlights. (hefowler@dekalbcountyga.gov). No poles may remain within the limits of the path/sidewalk.

N6. 15-021-01-015 &15-021-01-016. In Overlay District. Where overlay is silent- the Zoning Code and Land Development Codes are applied. All interior neighborhood streets are to be private. Existing house driveway must be discussed further. Intentions of this structure unknown at this time. Bouldercrest Rd is classified as a major arterial Requires a right of way dedication of 50 feet from centerline OR such that all public infrastructure is within right of way, whichever greater. Requires a 10-foot landscape strip (with at least 5 feet between the back of curb and the sidewalk/path) 6 foot sidewalk with 4 foot bike lanes OR (preferred) 10 foot multiuse path in lieu of sidewalk and bike lane. Street Lighting required. (hefowler@dekalbcountyga.gov) Cedar Grove Road is classified as a minor arterial. Requires a right of way dedication of 40 feet from centerline OR such that all public infrastructure is within right of way, whichever greater. Requires a 5-foot landscape strip with 6 foot sidewalk with 4 foot bike lanes OR (preferred) 10 foot multiuse path in lieu of sidewalk and bike lane. Street Lighting required. (hefowler@dekalbcountyga.gov)

N7. 16-094-01-074, 16-094-01-075, 16-094-01-076. No Comment on SLUP. IF a Land Development Permits is required for this project- please see infrastructure requirements in Zoning Code 5.4.3 and Land Development Code 14-190. Paul Road is classified as a local road. Requires a right of way dedication of 27.5 feet from centerline OR such that all public infrastructure is within right of way, whichever greater. Requires a 5-foot landscape strip with a 5-foot sidewalk. Requires pedestrian scale streetlights. (hefowler@dekalbcountyga.gov).

N8 & 9. 3901 Durham Park Road. Applicant is required complete all items in the Atlanta Regional Commission's Attachment A in the Notice of Decision, once approved, in addition to requirements of the Zoning Code, Land Development Code and PW-Transportation Division. Durham Park Road is classified as a local road. However, a 10-foot multiuse path will be required along the frontage due to the direct multimodal connection to the MARTA station. Requires a right of way dedication of 27.5 feet from centerline OR such that all public infrastructure is within right of way, whichever greater. Requires a 5-foot landscape strip between the back of curb and the 10-foot multiuse path. Requires pedestrian scale streetlights. (hefowler@dekalbcountyga.gov). Coordination with the GDOT Major Mobility Investment Program (MMIP) I-285 Managed Lane Project is required. (Tim W. Matthews, State Express Lanes Administrator, TMatthews@dot.ga.gov or Xavier James at xjames@dot.goa.gov .) MARTA is required to construct a multi-use path, at least 10 feet in width, through the property to connect Durham Park Road to Redan Road.



04/03/2024

To: Mr. John Reid, Senior Planner

From: Ryan Cira, Environmental Health Manager Cc: Alan Gaines, Technical Services Manager

Re: Rezone Application Review

General Comments:

DeKalb County Health Regulations prohibit use of on-site sewage disposal systems for

- multiple dwellings
- · food service establishments
- · hotels and motels
- commercial laundries
- funeral homes
- schools
- nursing care facilities
- personal care homes with more than six (6) clients
- child or adult day care facilities with more than six (6) clients
- residential facilities containing food service establishments

If proposal will use on-site sewage disposal, please contact the Land Use Section (404) 508-7900.

Any proposal, which will alter wastewater flow to an on-site sewage disposal system, must be reviewed by this office prior to construction.

This office must approve any proposed food service operation or swimming pool prior to starting construction.

Public health recommends the inclusion of sidewalks to continue a preexisting sidewalk network or begin a new sidewalk network. Sidewalks can provide safe and convenient pedestrian access to a community-oriented facility and access to adjacent facilities and neighborhoods.

For a public transportation route, there shall be a 5ft. sidewalk with a buffer between the sidewalk and the road. There shall be enough space next to sidewalk for bus shelter's concrete pad installation. Recommendation: Provide trash can with liner at each bus stop with bench and monitor for proper removal of waste.

Since DeKalb County is classified as a Zone 1 radon county, this office recommends the use of radon resistant construction.

DeKalb County Board of Health

404.508.7900 • www.dekalbhealth.net 4/1/2024

N.4	2024-0363 SLUP-24-1246908 18-028-03-003
598 Mountain Ha	arbor, Stone Mountain, GA 30087
Amendment	
- Please review	general comments.
- DeKalb Count more than six	ty Public Health prohibits use of on-site sewage disosal systems for child or adult day care facilities with (6) clients.
N.5	2024-0365 Z-24-1246908 18-028-03-003
558 Medlock Ro	ad, Decatur, GA 30030
Amendment	
- Please review	general comments.
- Note: There a	re indications of septic installed on several surrounding properties.
N.6	
11.0	2024-0366 SLUP-24-1246917 15-021-01-015 & 15-021 01 016
2098 & 2124 Ce	dar Grove Road, Conley, GA 30288
Amendment	
- Please review	general comments.
- Septic installe	ed on property 2098 in 3/28/66 and 2124 on 7/11/69.
N.7	2024-0366 / CZ-24-1246919 16 094 01 074; 16 094 01 075; 16 094 01 076
6020,6038, and	6048 Paul Road, Lithonia, GA 30058
Amendment	

- Please review general comments.



DEKALB COUNTY GOVERNMENT PLANNING DEPARTMENT DISTRIBUTION FORM

NOTE: PLEASE RETURN ALL COMMENTS VIA EMAIL TO EXPEDITE THE PROCESS TO JOHN REID jreid@dekalbcountyga.gov AND/OR LASONDRA HILL lahill@dekalbcountyga.gov

Γhe f	ollowing areas below may warrant comments from the Development Division. Please respond accordingly as the issues relate to the
orop	osed request and the site plan enclosed as it relates to Chapter 14. You may address applicable disciplines.
	LOPMENT ANALYSIS:
,	ransportation/Access/Row
•	Storm Water Management
	Flood Hazard Area/Wetlands
•	-lood Hazard Area/wetlands
	andscaping/Tree Preservation
	Lanuscaping/Tree Freservation
•	ributary Buffer

Fire Safety			



DEKALB COUNTY GOVERNMENT PLANNING DEPARTMENT DISTRIBUTION FORM

NOTE: PLEASE RETURN ALL COMMENTS VIA EMAIL TO EXPEDITE THE PROCESS TO JOHN REID <u>jreid@dekalbcountyga.gov</u> AND/OR LASONDRA HILL <u>lahill@dekalbcountyga.gov</u>

COMMENTS FORM: PUBLIC WORKS WATER AND SEWER

Case No.:	Parcel I.D. #:	
Address:		
WATER:		
Size of existing water main:		(adequate/inadequate)
Distance from property to nearest main:	Size of lin	e required, if inadequate:
SEWER:		
Outfall Servicing Project:		
Is sewer adjacent to property: Yes	No If no, distance to nearest line:	:
Water Treatment Facility:	adequate inadequ	uate
Sewage Capacity:	(MGPD) Current Flow:	(MGPD)
COMMENTS:		

Signature:



DEKALB COUNTY GOVERNMENT PLANNING DEPARTMENT DISTRIBUTION FORM

NOTE: PLEASE RETURN ALL COMMENTS VIA EMAIL TO EXPEDITE THE PROCESS TO JOHN REID <u>ireid@dekalbcountyga.gov</u> AND/OR LASONDRA HILL <u>lahill@dekalbcountyga.gov</u>

COMMENTS FORM: PUBLIC WORKS TRAFFIC ENGINEERING

	098 and 2124 ce	Parcel I.D. #s: 15-021-01-015, 15-021-01-010
		Adjacent Roadway (s):
		(classification) (classification)
Peak Hour. V Existing num Existing right Proposed nur	CD) (TPD) city (VPH) folume (VPH) aber of traffic lanes t of way width mber of traffic lanes ht of way width	Hourly Capacity (VPH) Peak Hour. Volume (VPH) Existing number of traffic lanes Existing right of way width Proposed number of traffic lanes
According to studies	5) vehicle trip end (VTE) per 1, 000 square foot place of	affic Engineers (ITE) 6/7th Edition (whichever is applicable), churches generate an square feet of floor area, with an eight (8%) percent peak hour factor. Based on the worship building would generate vehicle trip ends, with approximately
actor. Based on the units per acres	e above referenced formula, the , and the given fact that the project	erate ten (10) VTE's per day per dwelling unit, with a ten (10%) percent peak hour (Single Family Residential) District designation which allows a maximum of a site is approximately acres in land area, daily vehicle trip end, and ith residential development of the parcel.
comments:)	id Not see any t	raffic engineering concerns
		Signature: Jerry With



DEKALB COUNTY GOVERNMENT PLANNING DEPARTMENT DISTRIBUTION FORM

NOTE: PLEASE RETURN ALL COMMENTS VIA EMAIL TO EXPEDITE THE PROCESS TO JOHN REID jreid@dekalbcountyga.gov AND/OR LASONDRA HILL lahill@dekalbcountyga.gov

REZONE COMMENTS FORM:

PUBLIC WORKS ROAD AND DRAINAGE

Case No.:	Parcel I.D. #:
Address:	
Address.	
Drainage Basin:	
Upstream Drainage Area:	
Percent of Property in 100-Year Floodplain:	
Impact on property (flood, erosion, sedimentation) under	er existing zoning:
ran range and a second	
Required detention facility(s):	
COMMENTS:	

Signature: Akin A. Akinsola



DEPARTMENT OF PLANNING & SUSTAINABILITY

SPECIAL LAND USE PERMIT APPLICATION

Amendments will not be accepted after 5 working days after the filing deadline.

Date Received: Application No:	
APPLICANT NAME: Erica Morgan	
Daytime Phone: 404-840-2494 E-Mail: permits@morgandesigns	tudios.com
Mailing Address: P O Box 43294 Atlanta GA 30311	
Owner Name: Bouldercrest Holdings, LLC (If more than one owner, attach contact information for each owner)	
Daytime Phone: (678)956-4944 E-Mail: cmcholdingsllc@gma	ail.com
Mailing Address: PO Box 20465 Atlanta GA 30325	
SUBJECT PROPERTY ADDRESS OR LOCATION 2098 & 2124 Cedar Grove Rd, (Conley, GA 30288
	Α
Parcel ID: $\frac{1502101016}{1502101015}$ Acreage or Square Feet: $\frac{11}{1502101}$ Commission Districts: $\frac{3}{1502101015}$	_
District (BOD) Tier 3 Existing Zoning:/R-100 Proposed Special Land Use (SLUP): RSM	
hereby authorize the staff of the Planning and Sustainable Department to inspect the propethis application.	rty that is the subject of
Owner: Agent: X Signature of Applicant:	
Evel Nun	
() Y ()	



Development Services Center 178 Sams Street Decatur, GA 30030 www.dekalbcountyga.gov/planning 404-371-2155 (o); 404-371-4556 (f)

DEPARTMENT OF PLANNING & SUSTAINABILITY

Chief Executive OfficerInterim DirectorMichael ThurmondCedric Hudson

SPECIAL LAND USE PERMIT (SLUP) APPLICATION CHECKLIST

EMAIL COMPLETED PACKET IN ONE (1) PDF to PLANNER

 	<u>re-Application Conference</u> with Planning & Sustainability staff by appointment. Pre-Application lication meeting). Please email <u>lahill@dekalbcountyga.gov</u> for appointment.
	<u>Community Meeting</u> with surrounding neighborhood associations and residents. Provide eeting notice and sign in sheets). Letter(s) from homeowners' association(s) may also be provided.
 3. Submit: Application - Su	ibmit 1 complete, combined PDF version via email or flash drive. Please assemble materials in the
	n name and address of applicant and owner, and address of subject property;
	unity meeting notice and sign-in sheet and other documentation of meeting, if any;
 C. Letter of application 1. Letter of application use or modification requuse (e.g., floor area, heigoperation), d)(optional) 2. Impact analyresponse to the standard Modification, please incomplete to the standard Modification form, Authorization must continuous form,	and impact analysis plication identifying a) the proposed zoning classification, b) the reason for the rezoning or special lest, c) the existing and proposed use of the property, d) detailed characteristics of the proposed ght of building(s), number of units, mix of unit types, number of employees, manner and hours of statement of conditions discussed with the neighborhood or community, if any. If ysis of the anticipated impact of the proposed use and rezoning on the surrounding properties in a sand factors specified in Article 7.3 of the DeKalb County Zoning Ordinance, as attached. If a Major under previously approved conditions and Board of Commissioner meeting minutes. If applicant is not the owner. Must be signed by all owners of the subject property and notarized. Sin the mailing address and phone number of any applicant or agent who is authorized to represent
-	ect property. Please include warranty deed, if property ownership is less than 2 years. statement (required by State law).
 sealed within the last ye	ey of the subject property, (showing boundaries, structures, and improvements), prepared and ar by a professional engineer or land surveyor registered in the State of Georgia. (<i>If survey shows es of a public street right-of-way, file a separate application for each property.)</i>
than 1 acre, site plan sho a. boundaries o b. dimensioned c. location of a d. location of 1 e. notation of t f. landscaping, g. site plan not	scale, folded, of any existing and or proposed development/redevelopment. For projects larger ould be at least 1:50 scale. The site plan must include the following of subject property; I access points and vehicular circulation drives; Il existing and proposed buildings, structures, setbacks and parking; O0-year floodplain and any streams; the total acreage or square footage of the subject property; tree removal and replacement, buffer(s); and tes of building square footages, heights, density calculations, lot coverage of impervious sking ratios, open space calculations, and other applicable district standards.
 H. Written Legal Desc survey).	ription of metes and bounds of the subject property (can be printed on site plan or
 I. Building Form Inform Article 5 of the Zoning O	ation. Elevation (line drawing or rendering), or details of proposed materials, in compliance with rdinance.
J. Completed, signed Pr	e-application Form (Provided at pre-application meeting)

- 2. Provide documentation of the meeting (meeting notice and sign in sheets).
 - 1. Community Meeting Flyer
 - 2. Mailing Addresses
 - 3. Email Addresses
 - 4. Screenshot from Zoom Meeting

Bouldercrest Cedar Grove Project

Property Owner,

Please Join Us At Our Community Meeting To Discuss
The Special Land Use Application to Allow For The Development of Fee
Simple Single Family Attached Townhomes.

When: February 16, 2024

Time: 6:00 pm est

Register in advance for this meeting:

Scan the QR Code:



Property Located at: 2098 & 2124 Cedar Grove Road

For more Information Contact
Erica Morgan

Phone: 404.840.2494

Email: info@morgandesignstudios.com

Zoom Step by Step Instructions

Go to https://us06web.zoom.us/meeting/register/tZEvcOCsqDspE9Yx5jCiXqeh6Bpf6rH6B0F7 and Enter the Meeting ID that you have been provided with in the appropriate field and click "Join" (the meeting ID will be a 9 digit or 10 digit number)

(Meeting ID:852 7946 0392)

If joining from a mobile Device

If you are joining from a mobile device (Android smartphone/tablet, Apple iPhone/iPad) then it will simply prompt you to download the Zoom Cloud Meeting app from the App/Play Store.

If joining from a computer

When entering a Zoom meeting for the first time from a computer you may need to download a small application file. This process is easy to complete on all commonly used browsers. Google Chrome should automatically download the file.

Just before Entering the meeting you will be prompted to enter a display name. This name is simply to identify you in the meeting.

Join Audio via Computer

You will then be prompted how you wish to join your audio. If you wish to join audio via the telephone, follow the instructions further down, otherwise simply select Join Computer by Audio.

Join Audio via Telephone

Dial in as using the number provided, however after entering the Meeting ID, you will be prompted to enter your Participant ID/Password. Simply enter this number followed by # and the video audio will then be synchronized.

Raising Your Hand

As the non-speaker, if you wish to ask a question or make a point during the meeting it's good protocol to use the "Raise Hand" facility.

If the tool bar is not showing at the bottom of the Zoom window, place your cursor over the Zoom window so it appears and select the "Participants" icon.

A window listing other participants will appear, there is also a "Raise Hand" icon, click the icon to make it known to the Host that you would like to raise your hand.

If you wish to lower your hand, click the "Lower Hand" icon that will have replaced the "Raise Hand" icon.

Leave Meeting

To leave a meeting from Zoom on your desktop, select "End Meeting" then "Leave Meeting."

QR Code Instructions:

On your compatible iPhone, Android phone or tablet, open the built-in camera app. Point the camera at the QR code. Tap the banner that appears on your Android phone or tablet. Follow the instructions on the screen to finish signing in.



Chief Executive Officer
Michael Thurmond

DEPARTMENT OF PLANNING & SUSTAINABILITY

Interim Director Cedric Hudson

DEKALB COUNTY COMMUNITY COUNCIL ROSTERS

Member Name	Email
	Community Council District 1
Bob Espy	respy49779@aol.com
Chuck Hunt	chuckhunt1972@gmail.com
Bruce Penn	pennhastings@yahoo.com
Jenna Teston	jennateston@gmail.com
Edgar Tingley	ewtingley@gmail.com
Louisa Tovar	louisatovar1@gmail.com
Ben Truman	btru404@gmail.com
	Community Council District 2
Benjamin Bell	estusemucho@icloud.com
Ted Daniel, III	tedaniel@mindspring.com
Art Hansen	artghansen@gmail.com
Mary Hinkel	Maryhinkel@comcast.net
Bruce MacGregor	brucemac@earthlink.net
Tim Miner	javasea2635@gmail.com
Louis Myer	lamyer@aol.com
Jim Smith	jf1smith@gmail.com
Joel Thomas	jthoma31@gmail.com
John Turner	jtatltravel@gmail.com
Allen Venet	avenet@bellsouth.net
	Community Council District 3
Chris Anglin	canglin@anglingroup.com
B'Randi Armstrong	bam3dst@gmail.com
Elfreda Berry	elfreda227@att.net
Alison Clark	alisonnmiller@gmail.com
Pat Craig	pat.lawrencecraig@gmail.com
Peggy Hobdy	phthompson3@msn.com
Netti Jackson	nettieJackson@me.com
Jihad Muhammad	springreens.atl@gmail.com
Robert Murphy	rmurphyga@gmail.com
Kenneth Wayne Powell	pdk-powell@comcast.net
Willie Pringle	tolip209@gmail.com
Regenia Roberts	regeniarobertsone@gmail.com
Tommy T. Travis	Tommyt4dekalb@gmail.com
Norma Washington	nahwash4ms@aol.com

	•	•
CedarGroveRd-BldrcrstRd	CedarGroveRd-BldrcrstRd	CedarGroveRd-BldrcrstRd
DRB GROUP GEORGIA LLC	DRB GROUP GEORGIA LLC	FREDRIKSEN STEVE J JR
2099 GAITHER RD STE 600	160 WHITNEY ST	9300 SE 157TH PL
ROCKVILLE MD 20850	FAYETTEVILLE GA 30214	SUMMERFIELD FL 34491
TOCKVILLE IVID 20030		
CedarGroveRd-BldrcrstRd	CedarGroveRd-BldrcrstRd	CedarGroveRd-BldrcrstRd
LEE NAN-HSIUNG	MEADOWS DAVID	ROBBINS JAMES
2020 CEDAR GROVE RD	2048 SMITHFIELD AVE	2097 CEDAR GROVE RD
CONLEY GA 30288	ELLENWOOD GA 30294	CONLEY GA 30288
Code Cook and Dideout Did	Codes Cosse Bd Blds set Bd	
CedarGroveRd-BldrcrstRd	CedarGroveRd-BldrcrstRd	CedarGroveRd-BldrcrstRd
SMITH SAMUEL D	NALL EZELL	MILE HIGH BORROWER 1 VALUE LLC
2132 SILVA DR	2125 SILVA DR	PO BOX 4090
CONLEY GA 30288	CONLEY GA 30288	SCOTTSDALE AZ 85261
CedarGroveRd-BldrcrstRd	CedarGroveRd-BldrcrstRd	CedarGroveRd-BldrcrstRd
WHITE CEOLA R	BOULDERCREST HOLDINGS LLC	CEDAR GROVE INVESTMENT HOLDING
2007 SMITHFIELD AVE	P O BOX 20465	P.O. BOX 33795
ELLENWOOD GA 30294	ATLANTA GA 30325	DECATUR GA 30033
CedarGroveRd-BldrcrstRd	CedarGroveRd-BldrcrstRd	CedarGroveRd-BldrcrstRd
GILL STEPHEN B	OMODELE AYODELE A	WRIGHT ALEXIS
4077 SMITHFIELD LN	4203 CLARK ST	2036 CEDAR GROVE RD
ELLENWOOD GA 30294	CONLEY GA 30288	CONLEY GA 30280
CedarGroveRd-BldrcrstRd	CedarGroveRd-BldrcrstRd	CedarGroveRd-BldrcrstRd
RS RENTAL II LLC	BURRELL EARL GORDON	SAFARI ONE ASSET COMPANY LLC
NS RENTAL II LLC 31 HUDSON YARDS	2107 CEDAR GROVE RD	5001 PLAZA ON THE LAKE STE 200
NEW YORK NY 10001	ATLANTA GA 30310	AUSTIN TX 78746
NEW TORK INT 10001		AUSTIN 1X 76740
CedarGroveRd-BldrcrstRd	CedarGroveRd-BldrcrstRd	CedarGroveRd-BldrcrstRd
BAILEY MAURICE	TAH MS 2 BORROWER LLC	CERRIO DONNA
2138 SILVA DR	1508 BROOKHOLLOW DR	2015 SMITHFIELD AVE
CONLEY GA 30288	SANTA ANA CA 92705	ELLENWOOD GA 30294
CedarGroveRd-BldrcrstRd	CedarGroveRd-BldrcrstRd	CedarGroveRd-BldrcrstRd
CARHUAMACA MARIO HINOSTROZA	FRAZIER BELINDA	FREEMAN ERIK
2008 SMITHFIELD AVE	2000 SMITHFIELD AVE	4175 OLD HOUSE DR
ELLENWOOD GA 30294	ELLENWOOD GA 30294	CONLEY GA 30288
LLLLIAVVOOD ON 30274		
CedarGroveRd-BldrcrstRd	CedarGroveRd-BldrcrstRd	CedarGroveRd-BldrcrstRd
BOLDEN CAMILLE KUULEI	SIMMONS ELLIS	JOY JUANITA T EST PERS REP AND HEI
4185 OLD HOUSE DR	4698 TARA WOODS WAY	325 CHESTNUT RD
CONLEY GA 30288	ELLENWOOD GA 30294	COVINGTON GA 30016
CodarGrovoPd Pldrers+Pd	. CodarCrovoPd PldroratPd	. CodarGrovoPd PldrerstPd
CedarGroveRd-BldrcrstRd	CedarGroveRd-BldrcrstRd	CedarGroveRd-BldrcrstRd
RESICAP GEORGIA OWNER II LLC	ROBINSON SAMUEL	SMITHFIELD LLC
3630 PEACHTREE RD NE	1991 SMITHFIELD AVE	200 MISTLETOE RD
ATLANTA GA 30326	ELLENWOOD GA 30294	LOS GATOS CA 95032

CedarGroveRd-BldrcrstRd	CedarGroveRd-BldrcrstRd	Cedar Grove Rd-Bldrcrst Rd		
REINIER GOMEZ	MIMS CELESTE RENEE	BLACK JAMES H		
3375 BOULDERCREST RD	2032 SMITHFIELD AVE	2065 CEDAR GROVE RD		
ELLENWOOD GA 30294	ELLENWOOD GA 30294	CONLEY GA 30288		
CedarGroveRd-BldrcrstRd	CedarGroveRd-BldrcrstRd	CedarGroveRd-BldrcrstRd		
FISHER FELICIA	HARRIS BROWN CYDRENA YVONNE	BRUNSON JACKSON SHELIA		
4160 OLD HOUSE DR	2111 SILVA DR	2023 SMITHFIELD AVE		
CONLEY GA 30288	CONLEY GA 30288	ELLENWOOD GA 30294		
CedarGroveRd-BldrcrstRd	CedarGroveRd-BldrcrstRd	· CedarGroveRd-BldrcrstRd		
FORD DUBOIS	USHER DWIGHT ANTOINE	DOMAIN INVESTMENTS LLC		
5050 6TH PLACE NE	2058 SMITHFIELD AVE	950 EAGLES LANDING PKWY ST		
WASHINGTON DC 20017	ELLENWOOD GA 30294	STOCKBRIDGE GA 30281		
WASHINGTON BE 20017				
CedarGroveRd-BldrcrstRd	CedarGroveRd-BldrcrstRd	CedarGroveRd-BldrcrstRd		
PARKS ROBYN	LYONS ILINA	BELL WILLIE FRANK JR		
1982 SMITHFIELD AVE	2085 CEDAR GROVE RD	2117 SILVA DR		
ELLENWOOD GA 30294	CONLEY GA 30288	CONLEY GA 30288		
	•			
CedarGroveRd-BldrcrstRd	Cedar Grove Rd-Bldrcrst Rd	CedarGroveRd-BldrcrstRd		
FLOWERS RICKEY	JOHNSON DONNA	BANKS DEXTER B		
4184 OLD HOUSE DR	4025 SMITHFIELD LN	4035 SMITHFIELD LN		
CONLEY GA 30288	ELLENWOOD GA 30294	ELLENWOOD GA 30294		
Code Cooke Dd Didwydd Dd	· CoderCorre Dd DldrentDd			
CedarGroveRd-BldrcrstRd	CedarGroveRd-BldrcrstRd	CedarGroveRd-BldrcrstRd		
JOHNSON DARRYL PO BOX 144	HOLLAND BOBBY D 1992 SMITHFIELD AVE	CJ SCHMIDT HOLDINGS LLC 2639 BRICKELL SQ		
CONLEY GA 30288	ELLENWOOD GA 30294	ATLANTA GA 30341		
CONLLY DA 30200				
CedarGroveRd-BldrcrstRd	CedarGroveRd-BldrcrstRd	CedarGroveRd-BldrcrstRd		
FORTE SHANNON M	WATTERS LINZY	DOWORG NETWORKS LLC		
4165 OLD HOUSE DR	4195 OLD HOUSE DR	3046 MILLER RD		
CONLEY GA 30288	CONLEY GA 30288	LITHONIA GA 30038		
		•		
CedarGroveRd-BldrcrstRd	CedarGroveRd-BldrcrstRd	CedarGroveRd-BldrcrstRd		
CARTER LINDA JOYCE	SMITHFIELD LANE TRUST	FLETCHER JOHN W		
4150 OLD HOUSE DR	1445 WOODMONT LN NW # 4403	4069 SMITHFIELD LN		
CONLEY GA 30288	ATLANTA GA 30318	ELLENWOOD GA 30294		
CedarGroveRd-BldrcrstRd	CedarGroveRd-BldrcrstRd	Cedar Grove Rd-Bldrcrst Rd		
TATUM YVONNE 3306 BOULDERCREST RD	MULLEN JIMMIE J PO BOX 563	AKG FUTURE INVESTMENT INC 562 CASCADE DR		
ELLENWOOD GA 30294	STOCKBRIDGE GA 30281	LILBURN GA 30047		
CedarGroveRd-BldrcrstRd	CedarGroveRd-BldrcrstRd	CedarGroveRd-BldrcrstRd		
JONES SHUPIER	THOMAS EDWARD L	WARKA INVESTMENTS LLC		
	D O DOY OCA	2C40 MAINUT CREEK MAY		
2144 SILVA DR	P.O. BOX 963	3619 WALNUT CREEK WAY		

	CedarGroveRd-BldrcrstRd A TO Z MANAGEMENT LLC P O BOX 370189 DECATUR GA 30037	CedarGroveRd-BldrcrstRd GROSS DAVETA 4056 SMITHFIELD LN ELLENWOOD GA 30294	. CedarGroveRd-BldrcrstRd HENDRIX GRADY L 4064 SMITHFIELD LN ELLENWOOD GA 30294		
•	CedarGroveRd-BldrcrstRd SHAW MARY ANN 303 TRAIL SPRINGS CT MCDONOUGH GA 30253				
٠					
٠					
٠					

Email	Last Name	First Name	Address	City	State	Zip Code	Affiliation Name	Other
	Hassan	Ali	3496 Midway	Decatur	GA	30032	Ali Hasan and Associates	
	Lips	Erik	1307 Crescent Wood Lane	Decatur	GA	30032	Meadow Acres Neighborhood Assoc.	
	Freeman	James		Decatur	GA	30034	The Summit at Chapel Lake	
	Frank	Leanne	3141 Bonway Dr	Decatur	GA	30032	Meadow Acres Neighborhood	
	McGannon	Monica	1305 Crescentwood Lane				Assoc. Meadowbrook Acres Neighborhood	
				D	C 4	20022	incade in a receipt to a recipt to a	
	Akins Berlinsky	Pat Samantha	3347 Beech Dr 1301 Crescentwood Lane	Decatur Decatur	GA GA	30032 30032	Crescentwood	
adriannez.realty@gmail.com	Zimmerman	Annie	1361 Skyhaven Road SE	Atlanta	GA	30316	Crescentwood	
albertajordan@bellsouth.net	Jordan	Alberta	1501 Skynaven Roda SE	Decatur	GA	30034	Huntingdale Association	
barnesve@yahoo.com	Barnes, AIA	Vernell	3826 Loyola Court	Decatur	GA	30034	Staff/Appointee - Commissioner Watson	
bcpace2@gmail.com	Pace	Brenda	2638 Glenvalley Drive	Decatur	GA	30032	East Lake Terrace Community Association, Inc.	President
berryelfreda227@gmail.com	Berry	Elfreda					Community Council 3	
bethbond@bellsouth.net	Bond	Beth	1491 Deerwood Drive	Decatur	GA	30034	Community Council 3	
bjaevnt@gmail.com	Jackson	Brenda		Decatur	GA	30034	Pointe Bleue Neighborhood Association	
							Greystone Park Community	
christinedennis@bellsouth.net	Dennis	Christine	1987 Joseph Court	Decatur	GA	30032	Association	
csanders@eastmetrocid.com	Sanders	Christopher	2724 Wesley Chapel Road #360909	Decatur	GA	30036	East Metro DeKalb CID	
dbonino1@aol.com	Bonino	Doninck	4125 Milton Parkway	Alpharetta	GA	30055	Brighton Village HOA	
dlocks1019@aol.com edsan@bellsouth.net	Locks Arnold	Danita	1211 Crescentwood Lane	Decatur	GA GA	30328	Cedar Grove Civic Association	
edsan@bensodtn.net	Arriold	Sandra	4296 Cedar Valley Court	Conley	GA	30326	Pointe Bleue Neighborhood	
elitedesignsatl@yahoo.com	Mustafa	Laurel		Decatur	GA	30034	Association	
ericastewart2009@gmail.com	Stewart	Erica	2902 Cedar Trace Drive	Ellenwood	GA	30294	South DeKalb Neighborhoods Coalition	
ericwschwartz@gmail.com	Schwartz	Eric		Atlanta	GA	30316	Parkview Civic Club	President
frank@golleyrealty.com	Golley	Frank	3392 Midway Rd	Decatur	GA	30032	Meadow Acres Neighborhood Assoc.	
hjpreston23@gmail.com	Preston	Judy	2305 Bailey St				Corner Stone Of Praise	
info@greshamhills.org	Carter	Rachel		Atlanta	GA		Gresham Hills Neighborhood Association	Vice President
jacquelynbuiebrown@gmail.com	Buie-Brown	Jacquelyn		Decatur	GA	30034	Huntingdale Association	
jgross@stickybusiness.net	Gross	Joel	4140 Bonsal Rd	Conley	GA		GCI CID	
k1776usa@yahoo.com	Banks	Kenneth	4116 Marquette Court	Decatur	GA	30034	Chapel Hill Neighborhood Association	President
linn.jeff@gmail.com	Linn	Jeff	1361 Skyhaven Road SE	Atlanta	GA	30316	Manday Agree Neighborhood	
mfunk64@att.net	Funk	Melanie	3392 Midway Rd	Decatur	GA	30032	Meadow Acres Neighborhood Assoc.	
mkirkwood73@outlook.com	Kirkwood	Michael	415 Sugarmill Oaks Avenue	Atlanta	GA	30316		
naacpdek@comcast.net	Evans	John	3011 Rainbow Drive, Suite 180A	Decatur	GA	30034	NAACP DeKalb County Branch	President
nahwash4ms@aol.com	Washington	Norma	3268 Harbor View Court	Decatur	GA	30034	Community Council 3	CC3 Chairman as of 2020
NettieJackson@me.com	Jackson	Nettie	3714 Valpariso Circle	Decatur	GA	30034	Community Council 3	
norfley@yahoo.com	Coleman	Michael		Decatur	GA	30034	Kings Row Coomunity Association	
parkviewcivicclub@gmail.com	Club	Parkview Civic					Parkview Civic Club	
pat.lawrencecraig@gmail.com phthompson3@msn.com	Craig Hodby	Pat	3830 Brookview Point 2791 Treadway Drive	Decatur Decatur	GA GA	30034 30034	Community Council 3 Community Council 3	
ppculp@att.net	Culp	Peggy Patricia	2751 Headway Drive	Decatui	GA	30034	Cedar Grove Neighborhood	
				Docation	CA	20024	Association	
president@naacpdekalb.org rachelbarber4@gmail.com	Hardy	Teresa	3675 Radcliff Boulevard	Decatur	GA GA	30034	NAACP DeKalb County Branch	
racheibarber4@gmail.com	Barber	Rachel	3675 Radciiii Boulevard	Decatur	GA	30034	Meadow Acres Neighborhood	
rbarrow@comcast.net	Barrow	Rachel	3355 Beech Dr	Decatur	GA	30032	Assoc.	CC2 Vine
regeniarobertsone@gmail.com	Roberts	Regenia	1896 Cedar Walk Lane	Conley	GA	30288	Community Council 3	CC3 Vice Chairman as of
rigel.cable@gmail.com	Cable	Rigel	1274 Skyhaven Road SE	Atlanta	GA	30316		2020
robroark@allsouthwarehouse.co	Roark	Rob	1775 Continental Way	Atlanta	GA	30316	CABA Vice President	404 867-4974
m	Cmith	Comusel	2440 Parking d Daily	Docation	CA	20022	Community Coursell 2	
samandbettysmith@bellsouth.net		Samuel	2440 Parkland Drive	Decatur	GA	30032	Community Council 3	
sbhouston@bellsouth.net	Houston	S B	4000	Decatur	GA	30034	Kings Row Coomunity Association	
sls1289@gmail.com	Stephens	Sandra	1289 Crescentwood Lane	Decatur	GA	30032	Crescentwood HOA	
tolip209@gmail.com	Pringle	Willie	2722 Pleasant Wood Drive	Decatur	GA	30034	Community Council 3	
tommyt4dekalb@gmail.com	Travis	Tommy	2836 Reveille Circle	Atlanta	ga	30316	Community Council 3	
wazulamor@aol.com	Stewart	Willie J.	2902 Cedar Trace	Ellenwood	GA GA	30294	Royal Hills	
wmtoliver7@gmail.com	Toliver	Marvin	2310 Springside Way	Decatur	GA GA	30032	Spring Valley	
jackson.gloria1@gmail.com	Jackson Simmons	Gloria Khristine	2712 Neptune PL 1507 Snapfinger Rd	Decatur Decatur	GA GA	30034 30032		
	51111110113	KILIJUILE	2307 Shapiniger Nu	Scoatal	Un			
loue738@gmail.com	Laue	Larry	1787 Derrill Dr	Decatur	GA	30032		

Bouldercrest Cedar Grove Project

Erica Morgan <permits@morgandesignstudios.com>

Fri 2/2/2024 9:00 PM

To:Erica Morgan <permits@morgandesignstudios.com> Cc:Erica Morgan <permits@morgandesignstudios.com>

Bcc:Erica Morgan <info@morgandesignstudios.com>;adriannez.realty@gmail.com <adriannez.realty@gmail.com>; albertajordan@bellsouth.net <albertajordan@bellsouth.net>;barnesve@yahoo.com <barnesve@yahoo.com>; bcpace2@gmail.com <bcpace2@gmail.com>;berryelfreda227@gmail.com <berryelfreda227@gmail.com>; christinedennis@bellsouth.net <christinedennis@bellsouth.net>;csanders@eastmetrocid.com <csanders@eastmetrocid.com>;dbonino1@aol.com <dbonino1@aol.com>;dlocks1019@aol.com <dlocks1019@aol.com>;edsan@bellsouth.net <edsan@bellsouth.net>;elitedesignsatl@yahoo.com <elitedesignsatl@yahoo.com>;ericastewart2009@gmail.com <ericastewart2009@gmail.com>; ericwschwartz@gmail.com <ericwschwartz@gmail.com>;frank@golleyrealty.com <frank@golleyrealty.com>; hjpreston23@gmail.com <hjpreston23@gmail.com>;info@greshamhills.org <info@greshamhills.org>; jacquelynbuiebrown@gmail.com <jacquelynbuiebrown@gmail.com>;jgross@stickybusiness.net <igross@stickybusiness.net>;k1776usa@yahoo.com <k1776usa@yahoo.com>;linn.jeff@gmail.com linn.jeff@gmail.com>;mfunk64@att.net <mfunk64@att.net>;mkirkwood73@outlook.com <mkirkwood73@outlook.com>;naacpdek@comcast.net <naacpdek@comcast.net>;nahwash4ms@aol.com <nahwash4ms@aol.com>;NettieJackson@me.com <NettieJackson@me.com>;norfley@yahoo.com <norfley@yahoo.com>;parkviewcivicclub@gmail.com <parkviewcivicclub@gmail.com>;pat.lawrencecraig@gmail.com <pat.lawrencecraig@gmail.com>;phthompson3@msn.com <phthompson3@msn.com>;ppculp@att.net <ppculp@att.net>;president@naacpdekalb.org comomc <rachelbarber4@gmail.com>;rbarrow@comcast.net <rbarrow@comcast.net>;regeniarobertsone@gmail.com <regeniarobertsone@gmail.com>;rigel.cable@gmail.com <rigel.cable@gmail.com>; robroark@allsouthwarehouse.com <robroark@allsouthwarehouse.com>;samandbettysmith@bellsouth.net <samandbettysmith@bellsouth.net>;sbhouston@bellsouth.net <sbhouston@bellsouth.net>;sls1289@gmail.com <sls1289@gmail.com>;tolip209@gmail.com <tolip209@gmail.com>;tommyt4dekalb@gmail.com <tommyt4dekalb@gmail.com>;wazulamor@aol.com <wazulamor@aol.com>;wmtoliver7@gmail.com <wmtoliver7@gmail.com>;jackson.gloria1@gmail.com <jackson.gloria1@gmail.com>;loue738@gmail.com <loue738@gmail.com>;info@destinedevents.com <info@destinedevents.com>

1 attachments (177 KB)

Bouldercrest:Cedar Grove Community Meeting.pdf;

Good Evening,

Hope that this email finds you well. We would like to cordially invite you to join us at our community meeting. This meeting is to discuss the Special Land Use Application to allow for the development of fee simple single-family townhouses. The meeting will take place on zoom and we would greatly appreciate if you would register for the meeting. Please see the attached document for additional information. If you have any questions feel free to contact us.

Permits 404.840.2494 Permits@morgandesignstudios.com

Bouldercrest Cedar Grove Project

Erica Morgan <permits@morgandesignstudios.com>

Fri 2/2/2024 9:00 PM

To:Erica Morgan <permits@morgandesignstudios.com> Cc:Erica Morgan <permits@morgandesignstudios.com>

Bcc:Erica Morgan <info@morgandesignstudios.com>;adriannez.realty@gmail.com <adriannez.realty@gmail.com>; albertajordan@bellsouth.net <albertajordan@bellsouth.net>;barnesve@yahoo.com <barnesve@yahoo.com>; bcpace2@gmail.com <bcpace2@gmail.com>;berryelfreda227@gmail.com <berryelfreda227@gmail.com>; christinedennis@bellsouth.net <christinedennis@bellsouth.net>;csanders@eastmetrocid.com <csanders@eastmetrocid.com>;dbonino1@aol.com <dbonino1@aol.com>;dlocks1019@aol.com <dlocks1019@aol.com>;edsan@bellsouth.net <edsan@bellsouth.net>;elitedesignsatl@yahoo.com <elitedesignsatl@yahoo.com>;ericastewart2009@gmail.com <ericastewart2009@gmail.com>; ericwschwartz@gmail.com <ericwschwartz@gmail.com>;frank@golleyrealty.com <frank@golleyrealty.com>; hjpreston23@gmail.com <hjpreston23@gmail.com>;info@greshamhills.org <info@greshamhills.org>; jacquelynbuiebrown@gmail.com <jacquelynbuiebrown@gmail.com>;jgross@stickybusiness.net <igross@stickybusiness.net>;k1776usa@yahoo.com <k1776usa@yahoo.com>;linn.jeff@gmail.com linn.jeff@gmail.com>;mfunk64@att.net <mfunk64@att.net>;mkirkwood73@outlook.com <mkirkwood73@outlook.com>;naacpdek@comcast.net <naacpdek@comcast.net>;nahwash4ms@aol.com <nahwash4ms@aol.com>;NettieJackson@me.com <NettieJackson@me.com>;norfley@yahoo.com <norfley@yahoo.com>;parkviewcivicclub@gmail.com <parkviewcivicclub@gmail.com>;pat.lawrencecraig@gmail.com <pat.lawrencecraig@gmail.com>;phthompson3@msn.com <phthompson3@msn.com>;ppculp@att.net <ppculp@att.net>;president@naacpdekalb.org comomc <rachelbarber4@gmail.com>;rbarrow@comcast.net <rbarrow@comcast.net>;regeniarobertsone@gmail.com <regeniarobertsone@gmail.com>;rigel.cable@gmail.com <rigel.cable@gmail.com>; robroark@allsouthwarehouse.com <robroark@allsouthwarehouse.com>;samandbettysmith@bellsouth.net <samandbettysmith@bellsouth.net>;sbhouston@bellsouth.net <sbhouston@bellsouth.net>;sls1289@gmail.com <sls1289@gmail.com>;tolip209@gmail.com <tolip209@gmail.com>;tommyt4dekalb@gmail.com <tommyt4dekalb@gmail.com>;wazulamor@aol.com <wazulamor@aol.com>;wmtoliver7@gmail.com <wmtoliver7@gmail.com>;jackson.gloria1@gmail.com <jackson.gloria1@gmail.com>;loue738@gmail.com <loue738@gmail.com>;info@destinedevents.com <info@destinedevents.com>

1 attachments (177 KB)

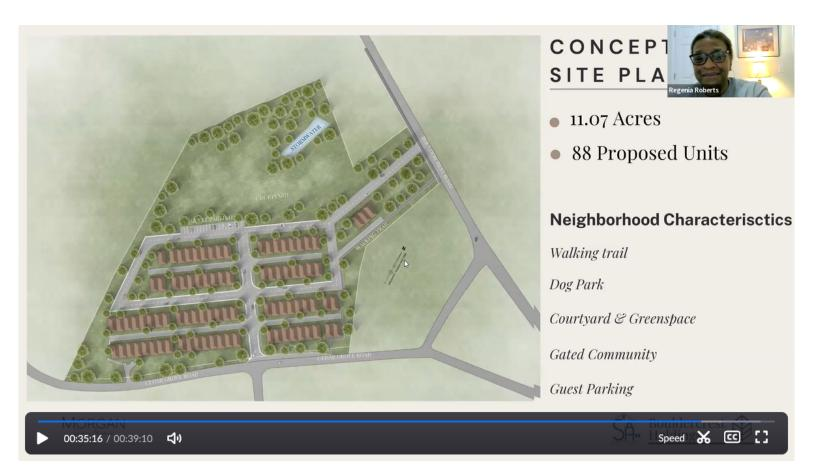
Bouldercrest:Cedar Grove Community Meeting.pdf;

Good Evening,

Hope that this email finds you well. We would like to cordially invite you to join us at our community meeting. This meeting is to discuss the Special Land Use Application to allow for the development of fee simple single-family townhouses. The meeting will take place on zoom and we would greatly appreciate if you would register for the meeting. Please see the attached document for additional information. If you have any questions feel free to contact us.

Permits 404.840.2494 Permits@morgandesignstudios.com









Letter of Intent

Bouldercrest Cedar Grove Development Project

On behalf of Sherry Ann Homes and Bouldcrest Holdings, LLC, this Letter of Intent is for a proposed site located at 2098 & 2124 Cedar Grove Road. The proposed zoning classification for this site is RSM (Small Lot Residential). The reason for the request for special use is because the Bouldercrest Tier III overlay allows for townhomes in any residential zoning district with a Special Land Use Permit. Some details of the proposed townhomes are that they will have a total square footage of approximately 1500 sf, a 25 foot building height and include 1-2 car garages which will be accessed from the rear of the townhomes. There will be a total of 88 proposed units, with neighborhood characteristics such as a courtyard, dog park, walking trail, and guest parking. During the community meeting, we discussed their concerns regarding current and future traffic, connectivity, commerci and the overall impact of the proposed project. Our intent is to bring more middle housing options to the neighborhood, while still being inclusive and providing physical and visible connectivity between Cedar Grove Road and Bouldercrest Road.



IMPACT ANALYSIS

Criteria: Sec 27-7.4.6 The following criteria shall be considered by the Department of Planning and Sustainability, the Planning Commission and the Board of Commissioners in evaluating and deciding any application for a special land use permit. No application for a special land use permit shall be granted by the Board of Commissioners unless satisfactory provisions and arrangements have been made concerning each of the following factors, all of which are applicable to each application, and unless the application is in compliance with all applicable regulations in Article 4.

- A. Adequacy of the size of the site for the use contemplated and whether or not adequate land area is available for the proposed use including provision of all required yards, open space, off-street parking, transitional buffer zones, and all other applicable requirements of the zoning district in which the use is proposed to be located.
- B. Compatibility of the proposed use with adjacent properties and land uses and with other properties and land uses in the district, and whether the proposed use will create adverse impacts upon any adjoining land use by reason of traffic volume/congestion, noise, smoke, odor, dust, or vibration generated by the proposed use.
- C. Adequacy of public services, public (or private) facilities, and utilities to serve the proposed use.
- D. Adequacy of the public street on which the use is proposed to be located and whether or not there is sufficient trafficcarrying capacity for the use proposed so as not to unduly increase traffic and create congestion in the area.
- E. Adequacy of ingress and egress to the subject property and to all proposed buildings, structures, and uses thereon, with particular reference to pedestrian and automotive safety and convenience, traffic flow and control, and access in the event of fire or other emergency.
- F. Whether the proposed use will create adverse impacts upon any adjoining land use by reason of the manner and hours of operation of the proposed use.
- G. Whether the proposed use is otherwise consistent with the requirements of the zoning district classification in which the use is proposed to be located.
- H. Whether the proposed use is consistent with, advances, conflicts, or detracts from the policies of the comprehensive plan.
- I. Whether there is adequate provision of refuse and service areas.
- J. Whether the length of time for which the special land use permit is granted should be limited in duration.
- K. Whether the size, scale and massing of proposed buildings are appropriate in relation to the size of the subject property and in relation to the size, scale and massing of adjacent and nearby lots and buildings; and whether the proposed use will create any shadow impact on any adjoining lot or building as a result of the proposed building height.
- L. Whether the proposed use will adversely affect historic buildings, sites, districts, or archaeological resources.
- M. Whether the proposed use satisfies the requirements contained within the supplemental regulations for such special land use permit.
- N. Whether the proposed use would be consistent with the needs of the neighborhood or the community as a whole, as expressed and evidenced during the review process.





Impact Analysis

- A. The site is the adequate size for the proposed use and other requirements.
- B. The proposed townhome community is compatible with the adjacent properties, single family homes, and land use, subdivision, in the district.
- C. The adequacy of the public services, facilities, streets, and utilities will be met.
- D. The adequacy of the public street where the proposed site is located and the concern for sufficient traffic capacity will be taken into consideration.
- E. There will be adequate ingress and egress to the property and all proposed buildings, structures and uses in reference to pedestrian and automotive safety and convenience, and traffic flow.
- F. The proposed use will not create adverse impacts upon any adjoining land use.
- G. The proposed use is consistent with the requirements of the zoning district classification.
- H. The proposed use is consistent with the policies of the comprehensive plan.
- I. There is adequate provision of refuse and service areas.
- J. Yes, the length of time for which the special land use permit is granted will be limited in duration.
- K. Yes, the size, scale and massing of proposed buildings on the property are appropriate in relation to the size, scale and massing of the adjacent and nearby lots and buildings, and the proposed use will not create a shadow impact on any adjoining lot or building.
- L. The proposed plan will not adversely affect historic buildings, sites, districts, or archaeological resources.
- M. Yes, the proposed use satisfies the requirements contained within the Supplemental Regulations for special land use permit.
- N. Yes, the proposed use would be consistent with the needs of the neighborhood or the community.



AUTHORIZATION

The property owner should complete this form or a similar signed and notarized form if the individual who will file the application with the County is not the property owner.

Date: 2/23/2024	
TO WHOM IT MAY CONCERN:	
(I), (WE) Bouldercrest Holdings, LLC	
Name of owners(s) (If more than one	
Being (owner) (owners) of the subject property descri	bed below or attached hereby delegate authority to:
Erica Morgan	
Name of Agent or R	epresentative
to file an application on (my), (our) behalf.	
NOTARY PUBLIC	
Fulton County, GEORGIA	1. 244
My Commission Expires 11/07/2027	Welf, nanager
Notary Public	Owner
Notary Public	Owner
Notary Public	Owner
•	
Notary Public	Owner
	S WITCH
Notary Public	Owner
Notary Public Notary Public Notary Public	
Notary Public	Owner



FILING FEES

At the time of submittal, a filing fee shall accompany each Special Land Use Permit application as follows:

SPECIAL LAND USE PERMIT \$400.00

Applications for non-contiguous property (separated by a street) must be filed separately. A separate fee will be charged for each application. Applications deferred "full cycle" do not require additional fees. An application that is withdrawn and later re-filed will be treated as a new case and will require a new fee.

ADDITIONAL CRITERIA FOR SPECIFIED USES

No application for a special land use permit for the uses specified below shall be granted by the board of commissioners unless it is determined that, in addition to meeting the requirements contained within the zoning district in which such property is located and the criteria contained in section 7.4.6 and complying with applicable regulations in Article 4, satisfactory provisions and arrangements have been made concerning each of the following criteria:

- A. *Telecommunications towers and antennas*. In determining whether to authorize a special land use permit for a telecommunication tower or antenna, the board of commissioners shall comply with and apply the requirements of section 4.2.57.
- B. Mine, mining operation, gravel pit, quarry, or sand pit. In determining whether to authorize a special land use permit for a mine, mining operation, gravel pit, quarry, or sand pit, the board of commissioners shall also consider each of the following criteria:
 - 1. Whether the type and volume of traffic associated with such use will cause congestion in the streets and will create noise and vibration along streets used for residential purposes or adjacent to activity centers.
 - 2. Whether the applicant has provided a soil erosion control plan and a reuse or reclamation plan which meets the requirements of DeKalb County and of the Georgia Surface Mining Act, O.C.G.A. § 12-4-70, et seq., as amended, and the Rules of Department of Natural Resources, Chapter 391- 3-3, as amended.
 - 3. Whether or not the applicant meets the requirements of the county's noise ordinance.
- C. *Child day care facility*. In determining whether to authorize a special land use permit for a child day care facility, the board of commissioners shall also consider each of the following criteria:



- 1. Whether the proposed off-street parking areas and the proposed outdoor play areas can be adequately screened from adjoining properties so as not to adversely impact any adjoining land use.
- 2. Whether there is an adequate and safe location for the dropping off and picking up of children at the child day care facility.
- 3. Whether the character of the exterior of the proposed structure will be compatible with the residential character of the buildings in the zoning district in which the child day care facility is proposed to be located, if proposed for a residential zoned district.
- D. Biomedical waste disposal facilities, disposal facilities, landfills, county solid waste disposal facilities, county solid waste landfills, private industry solid waste disposal facilities, solid waste handling facilities, solid waste thermal treatment technology facilities, and disposal facilities for hazardous and/or toxic materials including radioactive materials.
 - In determining whether to authorize a special land use permit for a biomedical waste disposal
 facility, disposal facility, landfill, county solid waste disposal facility, county solid waste landfill,
 private industry solid waste disposal facility, solid waste handling facility, solid waste thermal
 treatment technology facility, or disposal facility for hazardous and/or toxic materials
 including radioactive materials, the board of commissioners shall also consider each of the
 following criteria:
 - a. Whether the proposed use does not pose any potential negative impact resulting from air pollution, degradation of soil and/or water quality, noise, odor, or other negative environmental effects.
 - b. Whether the proposed use will not have a significant deleterious effect on use of land and value of existing housing in adjacent and nearby neighborhoods.
 - c. Whether the proposed use will not create a negative traffic impact on any adjacent or nearby residential street(s) resulting from truck and other vehicular traffic associated with the facility.
 - d. Whether the proposed use does not represent an over-concentration of such uses in the area.
 - 2. An assessment shall be prepared by the DeKalb County sanitation division regarding item 1.d above.



LATE NIGHT ESTABLISHMENT OR NIGHTCLUB CHECK LIST

1.	Is the requested SLUP for a new business or an existing business? (Please check only one) New Business Existing Business If the SLUP is for an existing business, please answer question Nos. 2 - 5.						
2.	Does this Business have a current Business License? YesNo If yes, provide a copy of current business license.						
3.	Has this business ever been operated without a Business License? YesNo						
	If yes, how long did the business operate without a business license?						
4.	 Has this business received a citation for any of the following: a. Life safety violations such as pyrotechnics, overcrowding, inadequate ingress/egress operating beyond the permitted hours of operation. b. Construction (major/minor renovation, alteration and addition) without a valid DeKalb County permit. c. Business closure and renovation without surrendering license to State and County as required by State law. d. Change of business name, ownership, or use without DeKalb County approval. e. No valid Certificate of Occupancy issued by DeKalb County f. Violation of operating hours of the Zoning ordinance or Alcohol Ordinance. g. Lack of proof of residency under DeKalb County. Any person who holds a liquor license in DeKalb County is required under DeKalb County law to be a resident of DeKalb 						

Submittal of a fraudulent application is a violation of DeKalb County and State law.

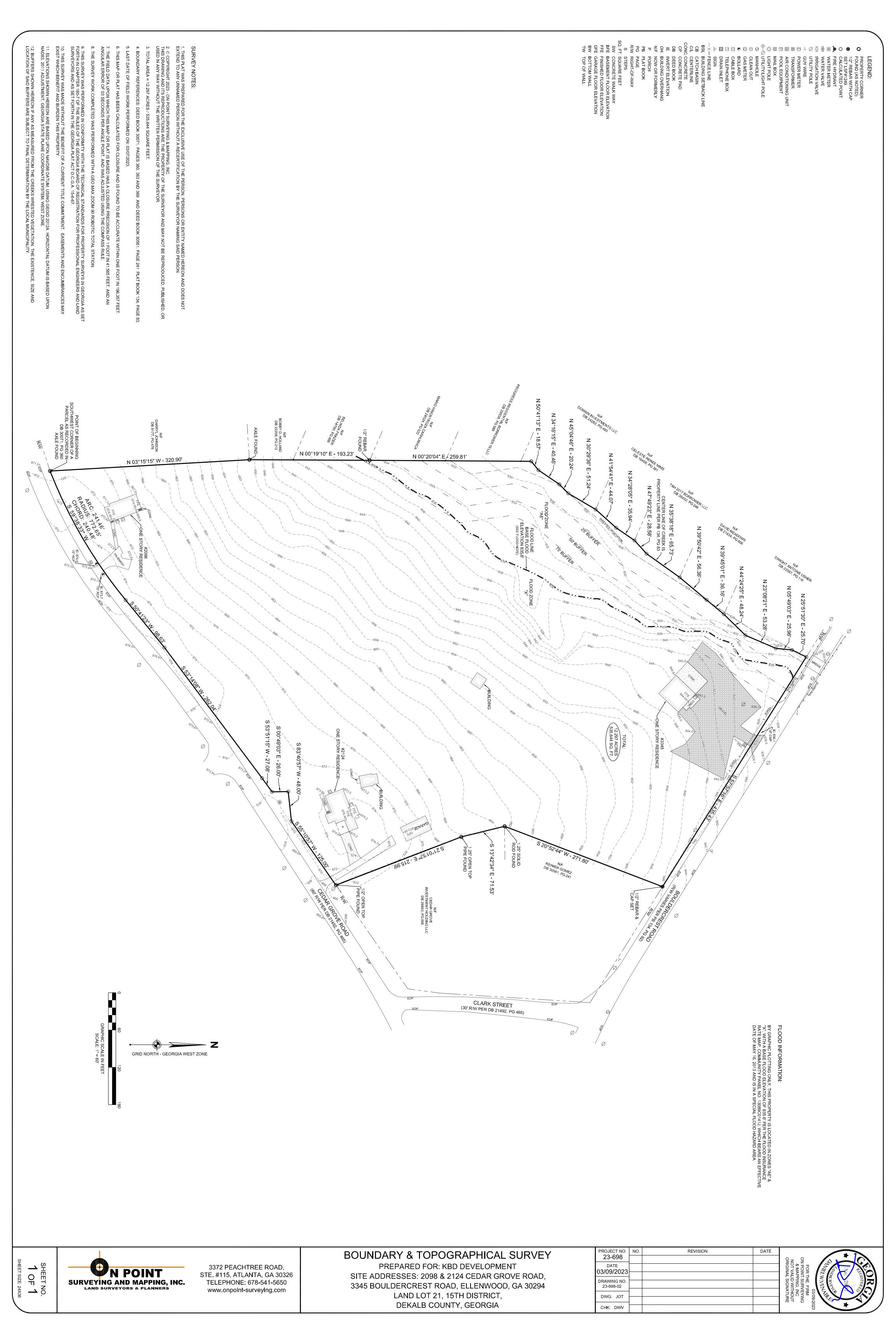
5. If one or more of the citations mentioned in No. 4 have been issued, please provide copies

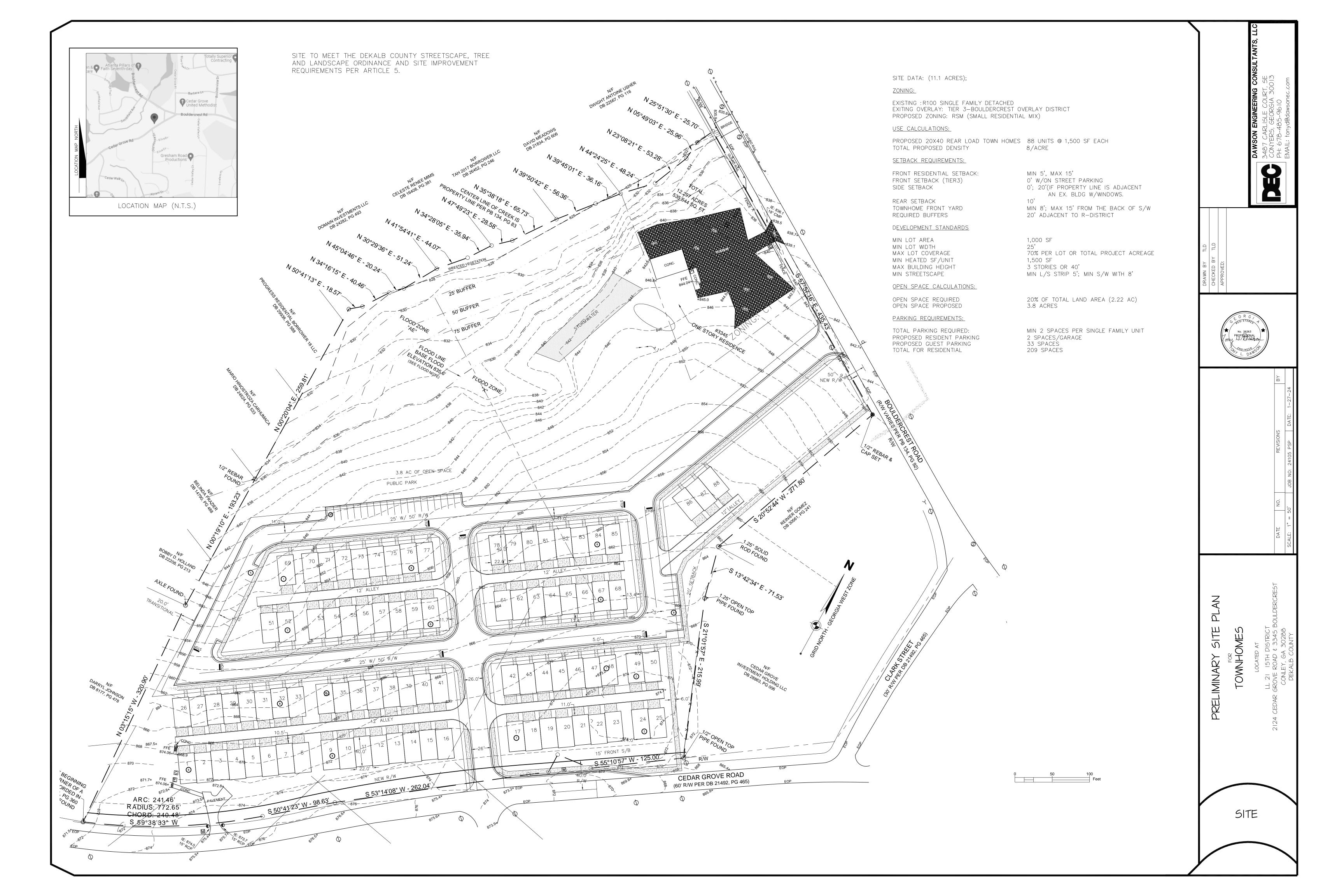
of summons and citations and summary of court decision or resolution.

DISCLOSURE OF CAMPAIGN CONTRIBUTION

In accordance with the Conflict of Interest in Zoning Act, OCGA Chapter 36-67A, the following questions <u>must</u> be answered.							
Have you, the applicant, made \$250.00 or more in campaign contribution to a local government official within two years immediately preceding the filling of this application?							
Yes*							
If the answer is yes, you must file a disclosure report with the governing authority of DeKalb County showing:							
 The name and official position of the local government official to whom the campaign contribution was made. 							
2. The dollar amount and description of each campaign contribution made during the two years immediately preceding the filing of this application and the date of each such contribution.							
The disclosure must be filed within 10 days after the application is first filed and must be submitted to the C.E.O. <u>and</u> to the Board of Commissioners of DeKalb County, 1300 Commerce Drive, Decatur, GA 30030.							
Notary Signature of Applicant /Date							
Check one: OwnerAgent							
Expiration Date/ Seal							

*Notary seal not needed if answer is "no".









SITE PLAN







3D RENDERINGS









Director

Andrew A. Baker, AICP

PRE-APPLICATION FORM REZONE, SPECIAL LAND U SE PERMIT, MODIFICATION, AND LAND USE

(Required prior to filing application: signed copy of this form must be submitted at filing)

Applicant Name:Erica Morgan phone: 404-840-2494 Property Address: _2098 & 2124 Cedar Grove Road								
Tax Parcel ID: _15 021 01 016, 015 Comm. District(s): _3 & 6 Acreage: 11 acres								
Existing Use: Single-family structures Proposed Use: Townhomes								
Supplemental Regs:NO DRI:NA								
Rezoning : Yes NoX								
Existing Zoning: See above Proposed Zoning: see above Square Footage/Number of Units:								
Rezoning Request:								
Land Use Plan Amendment: YesNoX_								
Existing Land Use:SUB Proposed Land Use: _NA Consistent Inconsistent Special Land Use Permit: Yes_X No								
Major Modification: NA								
Existing Case Number(s):								
Condition(s) to be modified:								
Proposed townhomes								

WHAT TO KNOW BEFORE YOU FILE YOUR APPLICATION



Pre-submittal Com	munity Meeting: _	X	Review Calen	dar Dates:	PC:	05/02/24**	BOC:		
_05/23/24**	_ Letter of Intent: _	_XIm	pact Analysis:	_X O	wner Authoriz	zation(s):	_		
Campaign Disclosu	re: _X Zonin	g Conditio	ons:X	Commu	nity Council l	Meeting:			
04/08/24*	_ Public Notice, Si	gns: _X	Tree	Survey, Co	onservation: _	_X Lan	ıd		
Disturbance Permit	(LDP):	Sketch Pl	at:	_ Bldg. Pe	rmits:X	Fire Inspe	ection:		
XBusiness	s License:X	State	License:	Lig	hting Plan:	Tent Per	mit:		
Submittal 1									
*Deadline for host 02/19/24	ing pre-communi	ty meetin	g with 15 days	s notice for	May 2024 a	genda cycle w	ould be		
**Filing Deadline	for application is	02/26/24							
Review of Site Plan—NO SITE PLAN SUBMITTED									
Density:	Density Bonuses:		Mix of Uses	s:	Open Space:	: Enha	anced		
Open Space:	Setbacks: fro	ontX_	sides _X	side co	rnerX 1	rear L	ot Size:		
X Frontage	:XS	Street Wid	ths:X	Landsca	pe Strips:	X			
Buffers: P	arking Lot Landsc	aping:	Parking	- Auto:	_X Pa	arking - Bicycl	e:		
Screenir	ng:X	Streetsca	apes:X	_ Sidewalk	s: _X Fe	ncing/Walls:			
Bldg. Height:X_	Bldg. Orientati	on:X	Bldg. Separa	ation: _X_	Bldg. Mat	terials: F	Roofs:		
Fenestration	:X Façad	e Design:	Garage	es:	Pedestrian Pla	an: Pe	rimeter		
Landscape Strip:									
Possible Variances:	:_								
Comments:									
-	2 11 1 1				1.77		. 0.11		

The proposed single-family attached townhomes will require a Special Land Use Permit since properties fall within Tier 3 of the Bouldercrest Overlay District (BOD) and about single-family. Because Tier 3 allows townhomes as a permit use, no rezoning is required. However, since the underlying zoning is single-family detached R-100, the applicant will need to indicate on the submitted plan as well as the SLUP application what underlying zoning they are using to determine proposed lot sizes, building setbacks, density, etc. The applicant will first need to show compliance with the Bouldercrest Overlay District requirements, and where the BOD is silent, the applicant will need to show what zoning district they are using to determine their proposed lot sizes.

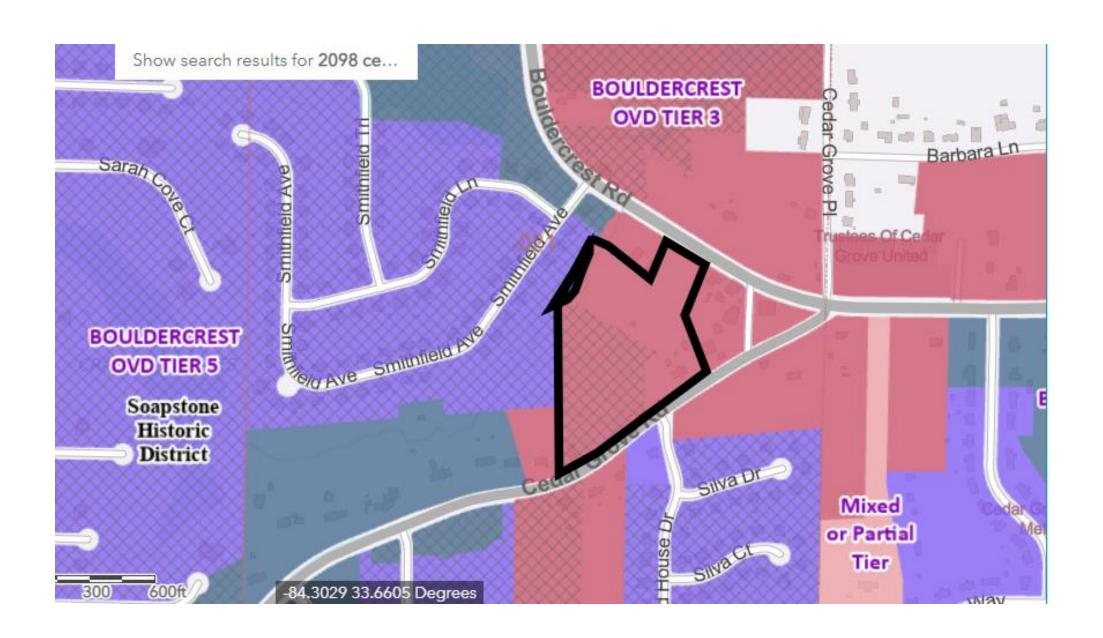


The maximum base density will be determined by the underlying district choses (for example, if RSM is chosen maximum base density is 4 units per acre) Anything above the base density of the zoning district will require density bonuses as illustrated as Artcile 2 of the Zoning Ordinance. The maximum base density allowed in suburban character area is 8 dwelling units per acre. To qualify for density bonuses there must be at least two fee simple lots. Additionally, the BOD has a maximum FAR, I believe it is 1.00 but please confirm. Applicant will need to show compliance with zoning ordinance and bouldercrest overlay requirements including but not limited to building material requirements, maximum building height and transitional height plane requirements, parking, parking lot landscaping, street trees, sidewalks, and landscape strips along Cedar Grove Rd and Bouldercrest Rd, and a transitional buffer where site abuts single-family R-100 residential zoning. While not a zoning issues, there appears to be a stream on the northwest side of the property which could impact buildability due to stream buffer/floodplain issues. Other requirements per Art 2 and 5 of zoning ordinance. It appears that a portion of the property falls within the Soapstone Historic Overlay District which has additional requirements. Please contact Paige Jennings for more information.

This only a preliminary review and is not a complete list of zoning requirements, a final and complete review will be done upon official submission of a Rezoning or Special Land Use Permit (SLUP) application and concept plan. If the application were to be approved, the applicant would have to submit and obtain a certificate of occupancy for the proposed buildings as well as county business licenses. Planner: John Reid Date 01/30/24 Filing Fees **REZONING:** RE, RLG, R-100, R-85, R-75, R-60, MHP, RSM, MR-1 \$500.00 RNC, MR-2, HR-1, HR-2, HR-3, MU-1, MU-2, MU-3, MU-4, MU-5 \$750.00 OI, OD, OIT, NS, C1, C2, M, M2 \$750.00 LAND USE MAP AMENDMENT \$500.00 SPECIAL LAND USE PERMIT \$400.00



SLUP 24 1246917 ZONING MAP





FUTURE LAND USE MAP









