DeKalb County

DeKalb County Department of Planning & Sustainability

178 Sams Street Decatur, GA 30030

(404) 371-2155 / www.dekalbcountyga.gov/planning

Planning Commission Hearing Date: May 05, 2022 Board of Commissioners Hearing Date: May 26, 2022

STAFF ANALYSIS

Case No.:	Z-22-1245579		Agenda #: N11/	2022-1479	
Location/Address:	496 and 510 Warren Avenue, S Georgia 30079	cottdale,	Commission Dis	trict: 04 Super District: 06	
Parcel ID(s):	18-046-04-145, 18-046-04-146				
Request:	Rezone two parcels from Tier 2 to Tier 1 within the Scottdale Area Compatible Use Overlay District to allow the development of a cottage home and townhouse community.				
Property Owner(s):	Nationwide Investments, LLC				
Applicant/Agent:	Nationwide Investments, LLC				
Acreage:	Approximately 0.66 acres				
Existing Land Use:	Vacant				
Surrounding Properties:	Scottdale Tier 2 to the north, ea	st and west;	Scottdale Tier 1 to	the south.	
Comprehensive Plan:	Traditional Neighborhood (TN	N) X	Consistent	Inconsistent	
Proposed Density: 6.67 units per acre		Existing Density: NA			
Proposed Units: 12 units	5	Existing Units/Building Square Feet: NA			
Proposed Lot Coverage: Undetermined		Existing Lot Coverage: NA			

Companion Application:

The applicant has filed a companion application (Z-22-1245580/2022-1480 to rezone from R-75 (Residential Medium Lot-75) to MR-1 (Medium Density Residential-1), to allow construction of a single-family detached and single-family attached (townhome) development.

Summary of Proposed				
	Existing		Existing	Proposed
Address	Zoning	Proposed Zoning	Tier	Tier
3356 N Decatur Road	C-2	MR-1	Tier 1	Tier 1
481 Glendale Road	C-2	MR-1	Tier 1	Tier 1
472 Warren Ave	C-2	MR-1	Tier 1	Tier 1
476 Warren Ave	C-2	MR-1	Tier 1	Tier 1
480 Warren Ave	C-2	MR-1	Tier 1	Tier 1
482 Warren Ave	C-2	MR-1	Tier 1	Tier 1
496 Warren Ave	R-75	MR-1	Tier 2	Tier 1
510 Warren Ave	R-75	MR-1	Tier 2	Tier 1

ZONING HISTORY:

The subject properties are located within the *Scottdale Overlay District (Tiers 1 and 2)*, which was adopted in 2008. The parcels are a mixture of R-75 (Residential Medium Lot-75) to the north and C-2 (General Commercial) lots to the south. Staff identified no records of previous rezoning for these parcels.

PROJECT DESCRIPTION

The parcels comprise approximately 1.60 acres on the north side of North Decatur Road between Glendale Road and Warren Avenue at 3356 North Decatur Road, 481 Glendale Road, 472,476,480,482,496, and 510 Warren Avenue, Scottdale, DeKalb County, GA 30079. The properties are currently vacant and largely undeveloped. The only extant development is a vacant ones-story commercial building and the southwest corner of Glendale and North Decatur Roads. The 1955 *U.S. Geology Survey* aerial imagery shows only this development on the site. The topography of the site slopes up from North Decatur Road to the subject properties, before flattening but continuing to slope upwards toward the north.

The proposed project will have a total of 12 dwelling units; four (4) cottage style homes and eight (8) attached townhomes. The properties will be sold as fee simple units and will have a homeowner's association to care for the property held in common. The townhomes will be built facing North Decatur Road between Glendale Road and Warren Avenue and will have rear-loading garages. The one-and one-half story cottages will be clustered around an enhanced green space, toward the northern end of the property assemblage, and along Warren Avenue.

The overlay district regulates the density of the properties. This Tier change would increase the maximum density of these two lots from Tier 2 (6 units/acre) to Tier 1 (12 units/acre). This application proposes a maximum density of 6.67 units/acre and a transition in housing type from single-family, detached along Warren Avenue to single-family, attached along N. Decatur Road. This tier change will allow the applicant to develop all of the parcels with the same standards within the same tier.

<u>Supplemental Requirements:</u> There are supplemental regulations for single-family cottages regarding unit size, orientation, lot size, and layout (Chapter 27-5.7.5, 4.2.24, 9.1.3). This application appears to comply with these regulations.

Compliance with Tier 1 Scottdale Overlay District and Cottage Standards:

STA	NDARD	REQUIREMENT	PROPOSED/PROVIDED	COMPLIANCE
LOT	WIDTH	20ft. (cottages) 20ft. (fee simple townhomes)	Undetermined	Undetermined
LOT AREA		2,000sf (cottages) 1,000sf (fee simple	2,000 sq ft. Undetermined	Undetermined
TBACKS	FRONT	townhomes) 20ft. (cottages) 5ft. (fee simple townhomes)	5	Undetermined
BLDG. SETBACKS	SIDE	3ft. (& 10ft bldg. separation) (cottages) 10ft setback or bldg. separation (fee simple townhomes)	5	Undetermined
	CORNER LOT -SIDE	10ft.	5ft.	Undetermined
	REAR	10ft.	5	Undetermined
TRANS. BUFFERS		30ft. Type B buffer - No transitional buffer required between MR-1 single-family units and R-75 single family units.	10ft.	Undetermined
HEIGH	HT	35ft.	Max 35	Yes
LOT COVERAGE		35% (cottages) 75% (fee simple townhomes)	>60% Undetermined	Undetermined
PARKING		Cottages: 2 per unit (min)/4 per unit (max) = 8/16 Townhomes: 1.5 per unit + 0.25 per unit (min)/ 3 per unit + 0.25 per unit (max) = 16/26	13	Yes
	LEMENTAL REGULATIONS			
for co	(O) 2- Enhanced open space ttages	3,000 sq ft	3,500 sq ft	Yes
	(O) 2- Cottages around at two sides of the open space	Yes	Yes	Yes

ZONING ANALYSIS

Section 27-7.3.5 of the Zoning Ordinance, "Standards and factors governing review of proposed amendments to the official zoning map" states that the following standards and factors shall govern the review of all proposed amendments to the zoning maps. A change in Tier within an overlay is an amendment to the official zoning map.

A. Whether the zoning proposal is in conformity with the policy and intent of the comprehensive plan:

The proposal is consistent with the following policies of the *2035 Comprehensive Plan*: Traditional Neighborhood (TN) Policies:

- "Residential Protection: Protect stable neighborhoods from incompatible development that could alter established residential development patterns and density." The proposed development will have a density of 6.67 units per acre, only slightly higher than the Tier 2 properties to the north and lower than the allowed 12 units per acre of the tier. This density, design, and layout of this development will help to protect the established neighborhood to the north.
- "Walkability: Locate development and activities within easy walking distance of transportation facilities." There is a MARTA bus stop at the southwest corner of the property (903657) for Bus 117 which runs between Rockbridge Road and the Avondale Station.
- "Infill Development: Permit accessory housing units, or new well-designed, small-scale infill multifamily residences to increase neighborhood density and income diversity." The mix of small single-family detached houses and attached single-family houses may allow a mixture of incomes and will provide small-scale multi-family infill development.

B. Whether the zoning proposal will permit a use that is suitable in view of the use and development of adjacent and nearby properties:

Section 27-2.13.1 (B) states that MR-1 zoning district's purpose is, in part, "to provide for residential neighborhoods with a mix of single-family and multi-family housing types that maintain harmony of scale, intensity, and design with surrounding development." This proposal for single-family attached and cottages is consistent with this purpose and suitable in use and development. There are single-family homes and community buildings surrounding the subject property. There is a newly development detached townhome community to the west of the subject properties. This proposal for single-family attached and cottages is consistent with this purpose and suitable in use and development. The developer of the property will be required to install sidewalks and landscaping in compliance with the overlay district.

Section 27-3.36.3 (Scottdale) Statement of purpose and intent states, in part:

- B. To encourage new development that is appropriate to the existing character of the Scottdale Community;
- C. To enhance the long-term economic viability of this portion of DeKalb County by encouraging new commercial and residential developments that increase the tax base and provide jobs to the citizens of DeKalb County;
- F. To protect established residential areas from encroachment of uses which are either incompatible or unduly cause adverse impacts on such communities, and to protect the health, safety and welfare of the citizens of DeKalb County.

The proposed mixture of dwelling types and the scale and density of the development is consistent with these intentions of the overlay.

C. Whether the property to be affected by the zoning proposal has a reasonable economic use as currently zoned:

The properties may have reasonable economic use for single-family, detached residential development as currently tiered (Tier2).

D. Whether the zoning proposal will adversely affect the existing use or usability of adjacent or nearby property:

The property is surrounded by a mix of tiers and it is on the edge of Tier 2. This proposal would facilitate the rearrangement of the subject properties to accommodate the desired forms of housing for the Scottdale area. The transition of housing form from single-family, attached along N. Decatur Road to detached, cottages should be compatible with existing single-family, detached homes further into the interior of the neighborhood. Additionally, the smaller cottage units are modest and should not overwhelm adjacent homes.

E. Whether there are other existing or changing conditions affecting the use and development of the property, which give supporting grounds for either approval or disapproval of the zoning proposal:

The property has remained underdeveloped within the currently zoning and tier. This supports the approval of the change to the tier. The community has expressed concern regarding the setback between the western most cottage and the western boundary of the development, in response the applicant has proposed to increase this set back from 5-feet to 15-feet. Community Council 4 voted unanimously to recommend approval of this application.

One of the purposes of the Scottdale overlay is to encourage new development that is appropriate to the existing character of the Scottdale Community. This proposal supports this purpose. The proposed density is only slightly higher than the density allowed within Tier 2 (existing 6, proposed 6.67) and provides a transition between single-family attached and detached dwelling types. The construction of townhouses along North Decatur Road will provide development along an under-utilized segment of the overlay.

The purpose of the rezoning is to ensure future development on the site complies with MR-1 underlying zoning, instead of the existing C-2 underlying zoning. The uses permitted under MR-1 zoning are more consistent with the Scottdale Tier 1 overlay uses, while uses allowed by C-2 zoning are largely prohibited by the overlay, for example car repair and sales. Rezoning will also allow for more efficient administration of the zoning ordinance if all parcels of the development share the same zoning. Section 27-2.13.1 (B) states the purpose of MR-1 zoning is to provide for residential neighborhoods with a mix of single-family and multi-family housing types that maintain harmony of scale, intensity, and design with surrounding development. This development supports that purpose.

F. Whether the zoning proposal will adversely affect historic buildings, sites, districts, or archaeological resources:

No known historic buildings, sites, districts, or archaeological resources are located on the property or in the surrounding area.

G. Whether the zoning proposal will result in a use which will or could cause an excessive or burdensome use of existing streets, transportation facilities, utilities, or schools:

The **Transportation Division** submitted comments regarding the required right of way dedication and streetscape design, which may impact final lot size, design and/or setback. In addition, they have stated:

Developer needs to watch access management requirements in Land Development Code Section 14-200 (6) for the required distance between access point on Glendale Road and North Decatur Road. Access point on Glendale Road needs approval from Transportation Division in Land Development Permitting- may be restricted to right-in right out due to proximity to traffic signal.

The **Storm Water Management Division** commented there are concerns about how close the storm water detention ponds are to the roadway:

There are concerns related to the discharge point of the stormwater facility. Proximity of the stormwater facility to the street suggest that facility will discharge towards the street. No concentrated flow shall exit the site. Runoff Reduction Volume shall be provided, unless technical justification is provided as to the unfeasibility. Strongly recommend to investigate the site and identify location where RRv can be provided and re-design/revise the layout to comply with the RRv requirement.

No other departments submitted comments or concerns related to this application.

H. Whether the zoning proposal adversely impacts the environment or surrounding natural resources:

There is minimal expected impact on environmental resources. The applicant has identified a "tree protection area" on their submitted site plan. There will be a vegetated strip between the west of the property and the existing single-family homes that front along Glendale Road. The cottage portion of the development is required to have a central green space of at least 3,000 square feet. Street trees and landscape strips are required by the overlay district.

STAFF RECOMMENDATION:

This Tier change would increase the maximum density of these two lots from Tier 2 (6 units/ acre) to Tier 1 (12 unites/acre). This application proposes a transitional density with the submitted site plan of 6.67 units/acre and a transition of housing type from single-family detached to single-family attached. This tier change will allow the applicant to develop all of the parcels with the same standards within the same Tier.

One of the purposes of the Scottdale overlay is to encourage new development that is appropriate to the existing character of the Scottdale Community. This proposal supports this purpose. The proposed density is only slightly higher than the density allowed within Tier 2 (existing 6, proposed 6.67) and provides a transition between single-family attached and detached dwelling types. The construction of townhouses along North Decatur Road will provide development along an under-utilized segment of the overlay.

Therefore, the Department of Planning and Sustainability recommends "Approval" with the following conditions:

- 1. The approval of this rezoning application by the Board of Commissioners has no bearing on other approvals by the Zoning Board of Appeals or other authority, whose decision should be based on the merits of the application before said authority.
- 2. An outdoor lighting plan shall be submitted in conjunction with the application for a land disturbance permit and shall meet the standards of Sec. 5.6.1 of the DeKalb County Zoning Code.

- 3. Development will comply with the Scottdale Overlay District requirements including those that regulate design, architecture, sidewalks and landscaping or will seek a variance from the Zoning Board of Appeals.
- 4. There shall be substantial compliance with the proposed locations of cottage and attached homes shown on the site plan "Scottdale Cottages and Townhomes" dated 02/23/22.
- 5. The two retention ponds along North Decatur Road must be visually enhanced by at minimum:
 - a. Installing a black metal fence and planting at least two types of vegetation; OR
 - b. Installing retaining walls with a decorative surface to include a mural, or other aesthetic design.
- 6. Prior to land development permit approval, the developer must declare which amenities (seating, outdoor furniture, walkways, water features, etc) will be provided within the cottage development open space area and provide the requisite plan details. These amenities must be installed prior to the issuance of a certificate of occupancy for the first residential unit.
- 7. All dwelling units built in the development shall be "solar ready" and have electric service panels with sufficient capacity to accommodate electric vehicle charging within any attached garages and solar roof panels. The electrical panel shall be sized to accommodate a 40-amp double pole breaker on the opposite end of the panel labeled "reserved for solar". A minimum of one 240 V AC plug will be installed in each attached garage to accommodate electric vehicle charging. Details for each home shall be provided during building permit review.
- 8. Elevations will be reviewed by staff for compliance with the Scottdale overlay. Cottage building design should be substantially similar to the submitted, "Ross Chapin Architect's *Brightside House*".

Attachments:

- 1. Department and Division Comments
- 2. Board of Health Comments
- 3. Board of Education Comments
- 4. Application
- 5. Site Plan
- 6. Zoning Map
- 7. Land Use Plan Map
- 8. Aerial Photograph
- 9. Site Photographs

NEXT STEPS



Following an approval of this zoning action, one or several of the following may be required:

- Land Disturbance Permit (Required for of new building construction on non-residential properties, or land disturbance/improvement such as storm water detention, paving, digging, or landscaping.)
- **Building Permit** (New construction or renovation of a building (interior or exterior) may require full plan submittal or other documentation. Zoning, site development, watershed and health department standards will be checked for compliance.)
- **Certificate of Occupancy** (Required prior to occupation of a commercial or residential space and for use of property for a business. Floor plans may be required for certain types of occupants.)
- **Plat Approval** (Required if any parcel is being subdivided, re-parceled, or combined. Issued "administratively"; no public hearing required.)
- **Sketch Plat Approval** (Required for the subdivision of property into three lots or more. Requires a public hearing by the Planning Commission.)
- Overlay Review (Required review of development and building plans for all new construction or exterior modification of building(s) located within a designated overlay district.)
- **Historic Preservation** (A Certificate of Appropriateness is required for any proposed changes to building exteriors or improvements to land when located within the Druid Hills or the Soapstone Geological Historic Districts. Historic Preservation Committee public hearing may be required.)
- Variance (Required to seek relief from any development standards of the Zoning Ordinance. A public hearing and action by the Board of Appeals are required for most variances.)
- **Minor Modification** (Required if there are any proposed minor changes to zoning conditions that were approved by the Board of Commissioners. The review is administrative if the changes are determined to be minor as described by Zoning Code.)
- Major Modification (Required submittal of a complete zoning application for a public hearing if there are any proposed major changes to zoning conditions that were approved by the Board of Commissioner for a prior rezoning.)
- **Business License** (Required for any business or non-residential enterprise operating in Unincorporated DeKalb County, including in-home occupations).
- **Alcohol License** (Required permit to sell alcohol for consumption on-site or packaged for off-site consumption. Signed and sealed distance survey is required. Background checks will be performed.)

Each of the approvals and permits listed above requires submittal of application and supporting documents, and payment of fees. Please consult with the appropriate department/division.



DEKALB COUNTY GOVERNMENT PLANNING DEPARTMENT DISTRIBUTION FORM

NOTE: PLEASE RETURN ALL COMMENTS VIA EMAIL OR FAX TO EXPEDITE THE PROCESS TO MICHELLE ALEXANDER mmalexander@dekalbcountyga.gov AND/OR LASONDRA HILL lahill@dekalbcountyga.gov

COMMENTS FORM: PUBLIC WORKS WATER AND SEWER

18-046-0

Case No.: Z-22-124558	0			
Parcel I.D. #: 18-046-04-	145, 18-046-04-146, 18-04	16-04-147, 18-046-04-14	18, 18-046-04-1	49, 18-046-04-150,
Address: 3356 N Decatu	ır Road, 481 Glendale Roa	d, 472 Warren Ave, 476	Warren Ave	
480 Warren Av	ve ,482 Warren Ave, 496 W	/arren Ave, 510 Warren	Ave	
Scottdale, Dek	alb County, GA 30079			
WATER:				
Size of existing water main	8" adequacy unknown	_(adequate/inadequate)		
Distance from property to 1	nearest main: adjacent			
Size of line required, if inac	dequate:	_		
SEWER: Outfall Servicing Project: _	Indian Creek			
Is sewer adjacent to proper	rty: Yes (x) No () If no, distanc	e to nearest line:		
Water Treatment Facility:	Snapinger WWTP		_(3) adequate () in	adequate
Sewage Capacity; 36	(MGPD)	Current	Flow: 28.3	(MGPD)
COMMENTS:				
Sewer capacity approval	l required.			

Signature:

DeKalb County Board of Health

404.508.7900 • www.dekalbhealth.net 4/13/2022

N.9	Z-22-1245596	2022-1477	15-186-04-028,	15-186-04-029	
1500 Columbia Drive, Decatur, GA 30032					
Amendment					
- Please review general comments.					
- Septic system installed on 5/30/63					
N.10	Z-22-1245597	2022-1478	15-125-05-015		_
4031 Rainbow Drive, Decatur, GA 30034					
Amendment					
- Please review general comments.					
- Septic system installed 10/12/1973					
N.11				18-046-04-146, 18-046-04-147, 18- 18-046-04-151, 18-046-04-152	=
496 Warren Ave., Scottdale, GA 30079					
☐ Amendment					
- Please review general comments.					
- Note: Several properties in the surroundi	ng area operate	on septic.			
N.12				18-046-04-146, 18-046-04-147, 18- 18-046-04-151, 18-046-04-152	=
496 Warren Ave., Scottdale, GA 30079					
Amendment					
- Please review genral comments.					

- Note: Several properties in the surrounding area operate on septic.

intersection of Birch Road and North Druid Hills. Add a second left turn lane SB on Orion Dr at the intersection of Lawrenceville Hwy and Orion Drive. Sweet Briar Road, Birch Road, Mistletoe Road and Oaktree Road are all classified as local roads. Required right of way dedication of 27.5 feet from centerline or such that all public infrastructure is within right of way, whichever greater. Pedestrian scale lights and a 10-foot multiuse path required on all roads or as directed by the Transportation Division of Public Works. Multiuse path connection required to the South Fork Peachtree Creek Trail and along Orion Drive. No left turns allowed out of access point on Lawrenceville Hwy, unless signalized. No poles can remain within the limits of the sidewalk or multiuse path. Intersection and stopping sight distance must be met for all access points based on AASHTO. Reserve the right to alter comments after the Notice of Decision is released from the Atlanta Regional Commission and the Georgia Regional Transportation Authority.

- N9. Columbia Drive is classified as a minor arterial. Required right of way dedication of 40 feet from centerline or such that all public infrastructure is within right of way, whichever greater. Required: 6-foot sidewalk and 4-foot bike lane OR a 10-foot multiuse path (preferred), curb and gutter raised to current standards, 10-foot landscape strip (see Zoning 5.4.3 for options), pedestrian scale street lighting (contact: hefowler@dekalbcountyga.gov). Developer needs to watch access management requirements in Land Development Code Section 14-200 (6). No poles can remain within the limits of the sidewalk or multiuse path. Intersection and stopping sight distance must be met for all access points based on AASHTO. Would prefer not to have 3 new driveways on Columbia Drive. Can these properties be serviced from rear private alleys? If new internal street is public- required: Required right of way dedication of 55 feet (total ROW width) Required: 5-foot sidewalk 6-foot landscape strip (see Zoning 5.4.3 for options), pedestrian scale street lighting (contact: hefowler@dekalbcountyga.gov). Make sure underground detention pond is not within right of way.
- N10. Rainbow Drive is classified as a minor arterial. Required right of way dedication of 40 feet from centerline or such that all public infrastructure is within right of way, whichever greater. Required: 6-foot sidewalk and 4-foot bike lane OR a 10-foot multiuse path (preferred), curb and gutter raised to current standards, 10-foot landscape strip (see Zoning 5.4.3 for options), pedestrian scale street lighting (contact: hefowler@dekalbcountyga.gov). Developer needs to watch access management requirements in Land Development Code Section 14-200 (6). No poles can remain within the limits of the sidewalk or multiuse path. Intersection and stopping sight distance must be met for all access points based on AASHTO.
- Scottdale Overlay District Tier 1. Infrastructure requirements of the overlay district trump the zoning and land N11-12. development code. Overlay trumps Zoning trumps Land Development. When silent, the next code on the list applies. Overlay code requirements should be verified with the appropriate planning staff assigned to that overlay district. North Decatur Road is classified as a minor arterial. Required right of way dedication of 40 feet from centerline or such that all public infrastructure is within right of way, whichever greater. Required: 6-foot sidewalk and 4-foot bike lane OR a 10-foot multiuse path (preferred), curb and gutter raised to current standards, 10-foot landscape strip (see Zoning 5.4.3 for options), pedestrian scale street lighting (contact: hefowler@dekalbcountyga.gov). Glendale Road and Warren Ave are classified as local roads. Improvements are required to bring the development's side of the road (from centerline of road) up to current standards. Required right of way dedication of 27.5 feet from centerline. Right of way dedication may impact lot size, set back requirements and lot yield. Required: 5-foot sidewalk 6-foot landscape strip (see Zoning 5.4.3 for options), pedestrian scale street lighting (contact: hefowler@dekalbcountyga.gov). Developer needs to watch access management requirements in Land Development Code Section 14-200 (6) for the required distance between access point on Glendale Road and North Decatur Road. Access point on Glendale Road needs approval from Transportation Division in Land Development Permitting- may be restricted to right-in right-out due to proximity to traffic signal. No poles can remain within the limits of the sidewalk or multiuse path. Intersection and stopping sight distance must be met for all access points based on AASHTO.
- N13-14. Memorial Drive is SR 10. GDOT review and approval required prior to land development permit. (GDOT District 7 Contact: Mwilson@dot.ga.gov). Memorial Drive is classified as a major arterial. Please see Zoning Code 5.4.3 and Land Development Code 14-190 for infrastructure improvements. Required right of way dedication of 50 feet from centerline or such that all public infrastructure is within right of way, whichever greater. Required: 6-foot sidewalk and 4-foot bike lane OR a 10-foot multiuse path (preferred), 10-foot



DEKALB COUNTY GOVERNMENT PLANNING DEPARTMENT DISTRIBUTION FORM

The following areas below may warrant comments from the Development Division. Please respond accordingly as the issues relate to the proposed request and the site plan enclosed as it relates to Chapter 14. You may address applicable disciplines.

DEVELOPMENT ANALYSIS:

• Storm Water Management

Compliance with the Georgia Stormwater Management Manual, DeKalb County Code of Ordinances 14-40 for Stormwater Management and 14-42 for Storm Water Quality Control (sections have been amended recently; please request the amended chapter), to include Runoff Reduction Volume where applicable is required as a condition of land development permit approval. Use Volume Three of the G.S.M.M. for best maintenance practices. Use the NOAA Atlas 14 Point Precipitation Data set specific to the site. Recommend Low Impact Development features/ Green Infrastructure be included in the proposed site design to protect as much as practicable the statewaters and special flood hazard areas.

There are concerns related to the discharge point of the stormwater facility. Proximity of the stormwater facility to the street suggest that facility will discharge towards the street. No concentrated flow shall exit the site.

Runoff Reduction Volume shall be provided, unless technical justification is provided as to the unfeasibility. Strongly recommend to investigate the site and identify location where RRv can be provided and re-design/revise the layout to comply with the RRv requirement.

• Flood Hazard Area/Wetlands

The presence of FEMA Flood Hazard Area was not indicated in the County G.I.S. mapping records for the site; and should be noted in the plans at the time of any land development permit application. Encroachment of flood hazard areas require compliance with Article IV of Chapter 14 and FEMA floodplain regulations

• Landscaping/Tree Preservation

Landscaping and tree preservation plans for any building, or parking lot must comply with DeKalb County Code of Ordinances 14-39 as well as Chapter 27 Article 5 and are subject to approval from the County Arborist.

• Tributary Buffer

State water buffer was not reflected in the G.I.S. records for the site. Typical state waters buffer have a 75' undisturbed stream buffer and land development within the undisturbed creek buffer is prohibited without a variance per DeKalb County Code of Ordinances 14-44.1.

4-11



DEKALB COUNTY GOVERNMENT PLANNING DEPARTMENT DISTRIBUTION FORM

NOTE: PLEASE RETURN ALL COMMENTS VIA EMAIL OR FAX TO EXPEDITE THE PROCESS TO MICHELLE ALEXANDER mmalexander@dekalbcountyga.gov AND/OR LASONDRA HILL lahill@dekalbcountyga.gov

COMMENTS FORM:
PUBLIC WORKS TRAFFIC ENGINEERING

Case No.: Z 282-1243579 Parcel I.D. #: 18- 1916 + 510 Warren Avenue Scottdole, Ga. 30079	046.04-146
Adjacent Road	dway (s):
(classification)	(classification)
Capacity (TPD) Latest Count (TPD) Hourly Capacity (VPH) Peak Hour. Volume (VPH) Existing number of traffic lanes Existing right of way width Proposed number of traffic lanes Proposed right of way width	Capacity (TPD) Latest Count (TPD) Hourly Capacity (VPH) Peak Hour. Volume (VPH) Existing number of traffic lanes Existing right of way width Proposed number of traffic lanes Proposed right of way width
Please provide additional information relating to the following states: According to studies conducted by the Institute of Traffic Engineers generate an average of fifteen (15) vehicle trip end (VTE) per 1, 000 s factor. Based on the above formula, thesquare foot place of	(ITE) <u>6/7TH</u> Edition (whichever is applicable), churches square feet of floor area, with an eight (8%) percent peak hour
with approximatelypeak hour vehicle trip ends. Single Family residence, on the other hand, would generate ten (10) peak hour factor. Based on the above referenced formula, the a maximum ofunits per acres, and the given fact that the project vehicle trip end, andpeak hour vehicle trip end would be general.	VTE's per day per dwelling unit, with a ten (10%) percent (Single Family Residential) District designation which allows et site is approximately acres in land area, daily
COMMENTS: Pid not see any traffic This time.	engineering concerns at

Signature: Jersel







February 24th, 2022

RE: A proposed re-designation of the Scottdale Overlay Tier Category for 496 Warren Avenue and 510 Warren Avenue Scottdale, Dekalb County, GA 30079

To Whom it may concern,

We formally request a proposed re-designation of the Overlay Tier for properties located at 496 Warren Avenue, and 510 Warren Avenue in Scottdale, Dekalb County, Georgia 30079. These parcels are currently designated as Scottdale Overlay District Tier 2, and the requested designation is Scottdale Overlay District Tier 1 within Dekalb County unincorporated jurisdiction.

Our client is seeking to amend the current designation of the properties for the purpose of developing a community consisting of Townhomes and Cottage homes with open space on these properties. The portion of the development consisting of proposed cottage homes is located on current Scottdale Overlay Tier 2 district zoned property which does not allow cottage homes by right, however the configuration of the parcel is not conducive to traditional home development. Further, the development of cottages at this location would support the needs of the community in terms of variable housing opportunities. The cottages proposed in this development are approximately 1.5 stories, 1,200 square foot maximum per Dekalb county standards. They are to be constructed on site and are not pre-fabricated buildings. They will be connected to County sewer and utilities and operate as normal detached single-family homes. The community development proposed 4 cottage homes and 8 townhomes with shared community space maintained by a homeowners association. We have conducted a community meeting and corresponded with County staff and local experts to develop this project, and we are pleased to present this application for your consideration. We believe this project is consistent with the future growth and character of the Scottdale community and will not create undue burden on existing infrastructure.

Sincerely,

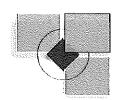
Roger G Grant Landscape Architect

Land Planner for Scottdale Townhomes and Cottages



DeKalb County Department of Planning & Sustainability

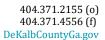
Michael L. Thurmond **Chief Executive Officer** Andrew A. Baker, AICP Director



APPLICATION TO AMEND OFFICIAL ZONING MAP OF DEKALB COUNTY, GEORGIA

			Z	//CZ No		
Date Receive	ed:	Applica		Filin	g Fee:	-
	Nationwide Investme					
Applicant Mai	iling Address: 4763 Buf	ord Highway,	Suite 200	Chamblee,	GA 30341	_
	one: <u>(770)410-4971</u>					yhnd
**************************************	Nationwide Investr More than one owner, atta	ments, LLC ach as Exhibit "A")	E-Mail:	mmillermgr	nt@icloud.com	**
Owner's Maili	ing Address: 4763 Bufor	d Highway, S	Suite 200 C	hamblee, (GA 30341	
	one:(770)410-49					_
Address/Loca	ation of Subject Property: _				arren Avenue, Scottdale	
District(s): 1	8 Land Lot(s):	46 B	lock: 14	Parcel(s: <u>1804604145 & 180</u> 4	1604146
Acreage:±		/ Commission	District(s):	04, Super District 6		••••
Present Zonir	R-75, Scottdale ng Category: <u>District Tier 2</u>	Overlay Pro	posed Zoning	Category: So	ottdale Overlay District nderlying zoning amend	Tier 1
Present Land	Use Category: TN	****	******	thi ******	s application)	**
		AD THE FOLLOV				
attachments :	ist be completed in its entire and filing fees identified or shall be determined as inco	n the attachments	s. An applicati	ion, which lack	it. It must include thats any of the require	e d
		sure of Campaig				
must be answ	e with the Conflict of Interevered:	_		•	- '	
Have you the two years imm	e applicant made \$250 or r mediately preceding the filli	more in campaign ng of this applicati	contributions ion?Y	to a local gov ′esNo	ernment official withi	n
If the answer	r is yes, you must file a	disclosure report	t with the gov	verning author	ity of DeKalb Coun	ty
1.	The name and official p contribution was made.	osition of the lo	cal governme	ent official to	whom the campaig	n
	The dollar amount and de immediately preceding the	filing of this applic	cation and the	date of each s	uch contribution.	's
The disclosur C.E.O. and th NOTARY	Me C Sold bio.	DeKallo County,	1300 Comme	roe Drive, Deca	e submitted to the atur, Ga. 30030. DATE	
<u>53-237</u>	77 BEL AU	LIC Z Che	NATURE OF	er Ag	ent	
LACHARION	I DATE / SEAL	TO CE STRIPE	00 E00 D '	(000	

330 West Ponce de Petri Avenue Suites 100-500 – Decatur, Georgia – 30030 [voice] 404.371.2155 – [Flanning Fax] (404) 371-4556 [Development Fax] (404) 371-3007 Web Address http://www.dekalbcountyga.gov/planning Email Address: planninganddevelopment@dekalbcountyga.gov



Clark Harrison Building 330 W. Ponce de Leon Ave Decatur, GA 30030



Chief Executive Officer
Michael Thurmond

DEPARTMENT OF PLANNING & SUSTAINABILITY

Director

Andrew A. Baker, AICP

PRE-APPLICATION FORM REZONE, SPECIAL LAND USE PERMIT, MODIFICATION, AND LAND USE

(Required prior to filing application: signed copy of this form must be submitted at filing)

Applicant Name: Ro	oger Grant								
<u>Pl</u>	none: 678.983.8171	Email: RGrant@columbia-engin	neering.com						
* *	<u>8 046 04 146, 18 046 04 145</u> <u>18 0</u>	ale Rd.; and 472, 476, 480, 482 046 04 14718 046 04 148 18 046 04							
Comm. District(s): D	Comm. District(s): District 4 and 6 Acreage: ~1.80								
Existing Use: Commerci	al and Residential Proposed	Use: Residential							
Supplemental Regs: Yes	, cottages Overlay District:	Scottdale Tier 1 and 2	DRI:						
Rezoning: Yes _X No									
Existing Zoning: C2 ar	nd R-75 <u>Proposed Zoning:</u>	MR 1 Square Footage	/Number of Units:						
Rezoning Request: 1) R	Rezoning Request: 1) Rezone/designate from Tier 2 to Tier 1 2) Rezone from C-2 and R-75 to MR-1								
Land Use Plan Amendo	ment: Yes No X								
Existing Land Use: Trad	itional Neighborhood Propose	ed Land Use: TN Consistent X	Inconsistent						
Special Land Use Perm	nit: Yes _ No X								
Major Modification: N	Jo <u>X</u>								
Existing Case Number(s):								
Condition(s) to be modif	fied:								



DEPARTMENT OF PLANNING & SUSTAINABILITY

WHAT TO KNOW BEFORE YOU FILE YOUR APPLICATION Pre-submittal Community Meeting: ____ Review Calendar Dates: ____ PC: ____ BOC: ____ Letter of Intent: Impact Analysis: Owner Authorization(s): Campaign Disclosure: Zoning Conditions: _____ Community Council Meeting: Public Notice, Signs: Tree Survey, Conservation: Land Disturbance Permit (LDP): Sketch Plat: Bldg. Permits: Fire Inspection: Business License: State License: Lighting Plan: _____ Tent Permit: ____ Submittal Format: NO STAPLES, NO BINDERS PLEASE **Review of Site Plan** Density: Density Bonuses: Mix of Uses: Open Space: Enhanced Open Space: Setbacks: front sides side corner rear Lot Size: Frontage: _____ Street Widths: ____ Landscape Strips: ____ Buffers: ____ Parking Lot Landscaping: Parking - Auto: Parking - Bicycle: Screening: Streetscapes: Sidewalks: Fencing/Walls: Bldg. Height: Bldg. Orientation: Bldg. Separation: _____ Bldg. Materials: _____ Roofs: _____ Fenestration: _____ Façade Design: _____ Garages: Pedestrian Plan: Perimeter Landscape Strip: Possible Variances: Transitional buffer decrease Comments: Check available right of way for compliance with sidewalk and streetscape requirements Planner: Rachel Bragg Date 12-14-2021 Filing Fees REZONING: RE, RLG, R-100, R-85, R-75, R-60, MHP, RSM, MR-1 \$500.00 RNC, MR-2, HR-1, HR-2, HR-3, MU-1, MU-2, MU-3, MU-4, MU-5 \$750.00 OI, OD, OIT, NS, C1, C2, M, M2 \$750.00

LAND USE MAP AMENDMENT

SPECIAL LAND USE PERMIT

\$500.00

\$400.00





2862 Buford Highway Suite 200 • Duluth, GA 30096

RE: Scottdale Cottages and Townhomes
Re-designation of Scottdale Overlay Tier application responses to Section 27-832

Background: The current request relates to the following parcels, all of which are located in Dekalb County unincorporated. The current request is for these 2 parcels, totaling ± 0.66 acres, but it is related to a concurrent rezoning request for a development of ± 1.54 acres to include townhomes and cottages per Dekalb County standards.

496 Warren Ave 510 Warren Ave

Current request: This application proposes amendment of the Scottdale Overlay Tier designation for 2 parcels located at 496 Warren Ave and 510 Warren Avenue. We request both parcels be re-designated from the current Scottdale Overlay Tier 2 designation to proposed Scottdale Overlay District Tier 1. The remainder of the parcels in the ± 1.54 acre master development of which this is a proposed part are already located within the Scottdale Overlay District Tier 1, and the current proposal would be to ensure all parcels in the development are in Tier 1 and subject to those standards.

A. Whether the zoning proposal is in conformity with the policy and intent of the Comprehensive Plan.

Response: Per the current Dekalb County 2035 Comprehensive Plan, the proposed parcels are designated as "TN: Traditional Neighborhood". Primary uses stated include traditional single-family homes, apartments, and assisted living. The proposed zoning amendment would permit Cottage homes per the proposed plan to be developed on these 2 parcels. Cottage homes are similar in nature and use to existing surrounding single-family homes in the neighborhood, and we believe this is consistent with the intent of the County Comprehensive plan.

B. Whether the zoning proposal will permit a use that is suitable in view of the use and development of adjacent and nearby properties.

Response: all adjacent properties are single-family residential, and the current request to amend the designation of the overlay Tier is to permit Cottage homes in these parcels. We believe the proposed small single family detached residences are consistent with and suitable to the surrounding areas.

C. Whether the property to be affected by the zoning proposal has a reasonable economic use as currently zoned.

Response: The economic use in the current Scottdale Overlay District Tier 2 is not reasonable because the lot configuration is narrow and shallow. District 2 requires a 30' front yard setback and a 30' rear yard setback, which eliminate the bulk of the property from building use.

D. Whether the zoning proposal will adversely affect the existing use or usability of adjacent or nearby properties.

Response: The proposed amendment would permit the development of 4 new cottage homes with only 2 driveways on Warren Avenue. There is a greenspace and buffer per cottage standards between the proposed homes and adjacent existing residential homes. We do not believe this would result in adverse conditions to existing neighbors and the use or usability of their land. The proposed request to amend the overlay tier is adjacent to properties currently in Tier 1, so the proposed redesignation is not requested of an isolated parcel within the Tier 1 area.

E. Whether there are other existing or changing conditions affecting the use and development of the property which give supporting grounds for either approval or disapproval of the zoning proposal

Response: The requested redesignation is concurrent with a separate rezoning application for the same 2 parcels as well as 6 additional adjacent parcels. The proposed concept is a small community with townhomes and cottages and shared greenspace and mail facilities. The current request is supported by this concurrent request in order to redevelop the corner of North Decatur Road between Glendale Road and Warren Avenue into a unique and mixed density residential community to benefit the Scottdale area.

F. Whether the zoning proposal will adversely affect historic buildings, sites, districts, or archaeological resources.

Response: Per the Georgia Natural, Archaeological, and Historic Resources GIS database, there are no known historical or archaeological points of interest on the site. There are no historic structure on site, nor are there nearby structures which would be impacted by this requested rezoning.

G. Whether the zoning proposal will result in a use which will or could cause excessive or burdensome use of existing streets, transportation facilities, utilities, or schools.

Response: The proposed redesignation of the 2 parcels in question totals an area of approximately 0.66 acres. The proposed 4 residential cottage units should not create an excess burden on transportation facilities and schools, and the subject area is within 250' of an existing MARTA bus station, which can further reduce the dependence of residents on cars in favor of public transportation. A preliminary engineering matting with the proposed concept has been reviewed by County transportation, and utility departments for feedback during the conceptual design process, and formal capacity and impact documentation will be finalized in the engineering phase of the project.

Sincerely,

Roger G Grant, Landscape Architect

Land Planner for Scottdale Townhomes and Cottages





February 7th, 2022

RE: A proposed re-designation of the Scottdale Overlay Tier Category for

496 Warren Avenue and 510 Warren Avenue

Scottdale, Dekalb County, GA 30079

Dear Property Owner:

We would like to invite you to join our Zoom Video Meeting on Wednesday, February 23rd, 2022 from 6:30 PM to 7:30 PM to discuss a proposed re-designation of the Overlay Tier for properties located at 496 Warren Avenue, and 510 Warren Avenue in Scottdale, Dekalb County, Georgia 30079. Our client is seeking to amend the current designation of the properties for the purpose of developing a community of Cottage homes with open space on these properties. These parcels are currently designated as Scottdale Overlay District Tier 2, and the requested designation is Scottdale Overlay District Tier 1 within Dekalb County unincorporated jurisdiction.

Below are the meeting instructions. There are multiple ways to join the meeting, including via your computer, tablet, or phone with or without video. No advance registration is required for the meeting. If you would like the meeting invitation emailed to you, or if you are unable to attend, but would like to learn more, please email Roger Grant at ScottdaleCottageandTownhome@gmail.com.

Topic: Warren Avenue Scottdale Overlay District Tier re-designation Time: Feb 23, 2022 06:30 PM Eastern Time until 7:30 PM Eastern Time

https://zoom.us/j/96901218173?pwd=UVIVRzV5S0xOU3VMQUNLR2thaUJDZz09

Meeting ID: 969 0121 8173

Passcode: 745306

Sincerely,

Roger G Grant Landscape Architect

Zoom Meeting Instructions:

If joining from a mobile device:

If you are joining from a mobile device (Android smartphone/tablet, Apple iPhone/iPad) then it will simply prompt you to download the Zoom Cloud Meeting App from the App/Play Store

If joining from a computer:

When entering a Zoom meeting for the first time from a computer you may need to download a small application file. This process is easy to complete on all commonly used browsers. Google Chrome should automatically download the file.

Just before entering the meeting, you will be prompted to enter a display name. The name is simply to identify you in the meeting.

Join Audio via Computer:

After you have joined via computer, you will then be prompted how you wish to join your audio. If you wish to join audio via telephone, follow the instructions further down, otherwise simply select Join Computer by Audio.

Join Audio via telephone:

Dial number: +1 929 205 6099

Enter meeting ID 969 0121 8173 and then "#"

Enter "#" for participant ID

Enter Passcode 745306 and then "#"

Raising your hand:

As the non-speaker if you wish to ask a question or make a point during the meeting, it's good protocol to use the "raise hand" function.

If the tool bar is not showing at the bottom of the Zoom window, place your cursor over the Zoom window so it appears and select the "Participants" icon.

A window listing other participants will appear, there is also a "Raise Hand" icon, cliock the icon to make it known to the Host that you would like to raise your hand.

If you wish to lower your hand, click the "Lower Hand" icon that will have replaced the "Raise Hand" icon.

Leave a meeting:

To leave a meeting from Zoom on your desktop, select the "End Meeting" button, then the "Leave Meeting" option.

Overlay Tier re-designation meeting attendees	address	City/State/Zip
James Alec Gelin	3114 Rockbridge Road	Avondale Estates, GA 30002
Victoria Webb	3137 Rockbridge Road	Avondale Estates, GA 30002
Kathleen Andres	2993 Eliza Street	Scottdale, GA 30079
Tate 3398 LVL	local resident	
George Shenberger	504 Lantern Woods Drive	Scottdale, GA 30079
Michael Miller	4763 Buford Highway, Suite 200	Chamblee, GA 30341
Roger Grant	325 Ruby Forest Parkway	Suwanee, GA 30024
Roslyn	local resident	
Matt	local resident	

02/23/22 6:30-7:30 PM Zoom Meeting

RE: A proposed re-designation of the Scottdale Overlay Tier Category for 496 Warren Avenue and 510 Warren Avenue Scottdale, Dekalb County, GA 30079

meeting led by Roger Grant, Columbia Engineering rgrant@columbia-engineering.com (770)925-0357

<u>Preliminary Legal Description of proposed assemblage:</u>

All that tract of land lying and being in block 14 of the Eskimo Heights subdivision, land lot 46 of the 18th district Dekalb County and more particularly described as follows:

Commencing at an iron pin set at the northwesterly right of way corner of the intersection of Warren Avenue (30' R/W) and North Decatur Road (100' R/W); along the Warren Avenue Right of Way line northeasterly 00°12′34″ a distance of 179.24′ to the point of beginning, thence northwesterly 88°30′29″ a distance of 134.51′, thence bearing northeasterly 13°56′49″ a distance of 63.62′ to a ½″ rebar found, thence bearing northeasterly 13°56′49″ a distance of 86.38′ to a ½″ rebar found, thence bearing northeasterly 12°28′39″ a distance of 50.22′ to a ½″ rebar found, thence bearing northeasterly 12°17′15″ a distance of 50.08′ to a ½″ rebar found, thence bearing southeasterly 88°41′42″ a distance of 67.26′ to the western right of way of Warren Avenue (30′ R/W), thence running along the western right of way of Warren Avenue southwesterly 00°12′34″ a distance of 148.92′, thence continuing along the western right of way of Warren Avenue southwesterly 00°12′34″ a distance of 146.51 which is the point of beginning.

THIS SURVEY IS A RETRACEMENT OF AN EXISTING PARCEL OF LAND AND DOES NOT SUBDIVIDE OR CREATE A NEW PARCEL. THE RECORDING INFORMATION OF THE ANEW PARCEL: 1 HB RECORDING INFORMATION OF THE DOCUMENT(S), MAP(S), PLAT(S) OR OTHER INSTRUMENT(S) WHICH CREATED THE PARCEL(S) ARE STATED HEREON. RECORDATION OF THIS SURVEY DOES NOT IMPLY APPROVAL OF THE LOCAL JURISDICTION,
AVAILABILITY OF PERMITS, COMPLIANCE WITH LOCAL
REGULATIONS OR REQUIREMENTS, NOR SUITABILITY FOR ANY USE OR PURPOSE OF THE LAND, FURTHER, THE UNDERSIGNED LAND SURVEYOR CERTIFIES THAT THIS MAP, PLAT, OR PLAN COMPLIES WITH THE MINIMUM TECHNICAL STANDARDS FOR PROPERTY SURVEYS IN GEORGIA AS SET FORTH IN CHAPTER 180-7 OF THE RULES OF THE GEORGIA BOARD OF REGISTRATION FOR PROFESSIONAL ENGINEERS AND LAND SURVEYORS AND AS SET FORTH IN THE GEORGIA PLAT ACT OCGA 15-6-6



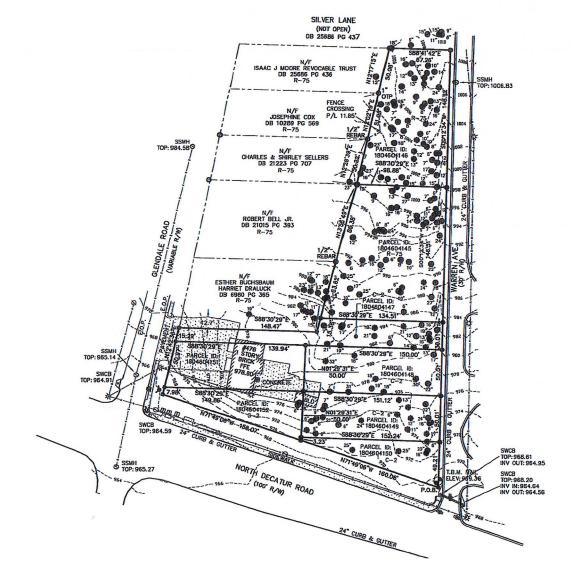
DANIEL F. CONROY PLS #235

ZONING SUMMARY: C-2 & R-75 SINGLE FAMILY RESIDENTIAL

FRONT SETBACK 50'(C-2): 35'(R-75)
SIDE SETBACK 20'(C-2): 7.5'(R-75)
REAR SETBACK 30'(C-2): 40'(R-75)

INFORMATION OBTAINED FROM DEKALB COUNTY ZONING

THE SURVEYOR IN NO WAY INTENDS TO INTERPRET OR MAKE CONCLUSION REGARDING THE ZONING AND SETBACK DESIGNATION SHOWN



PROPERTY CORNER FOUND (AS NOTED) 1/2" REBAR WITH CAP SET LSF# 839 R/W MONUMENT

FIRE HYDRANT

CLEAN OUT M WATER METER

M A/C UNIT → GUY WRE WATER VALVE POWER POLE - UGHT POLE

JUNCTION BOX OUTFLOW STRUCTURE O POWER / IGHT POLE

ICH GAS VALVE LL. LAND LOT CABLE BOX POWER METER POWER BOX REGULAR PARKING A HANDICAP

R/W RIGHT-OF-WAY P/L PRUPERTY LINE OH OVERHANG G GAS METER

N/F NOW OR FORMERLY CNT CANTILEVER I TELEPHONE BOX A SIGN -W-WATER LINE -U-OVERHEAD UTILITY LINE -920-CONTOUR LINE

C.B. CATCH BASIN

-S-SEWER LINE BSL BUILDING SETBACK LINE -G-GAS LINE -C-CABLE LINE -T-TELEPHONE LINE BFE -X-FENCE LINE

CONC.CONCRETE EOP EDGE OF PAVEMENT BASEMENT FLOOR ELEVATION GFE GARAGE FLOOR ELEVATION FFE FINISHED FLOOR ELEVATION

DB DEED BOOK PB PLAT BOOK PG PAGE POBPOINT OF BEGINNING POC POINT OF COMMENCEMENT A.K.A. ALSO KNOWN AS

F.K.A. FORMERLY KNOWN AS NAD NORTH AMERICAN DATUM NAVO NORTH AMERICAN VERTICAL DATUM

HARDWOOD TREE

THIS SURVEY WAS MADE WITHOUT THE BENEFIT OF A CURRENT TITLE COMMITMENT. EASEMENTS AND ENCUMBRANCES MAY EXIST WHICH BENEFIT AND BURDEN THIS PROPERTY.

THIS PLAT WAS PREPARED FOR THE EXCLUSIVE USE OF THE PERSON, PERSONS OR ENTITY NAMED HEREON AND DOES NOT EXTEND TO ANY UNNAMED PERSON WITHOUT A RECERTIFICATION BY THE SURVEYOR NAMING SAID

© COPYRIGHT 2021 - BOUNDARY ZONE, INC.
THIS DRAWING AND IT'S REPRODUCTIONS ARE THE PROPERTY OF THE SURVEYOR AND MAY NOT BE REPRODUCED, PUBLISHED OR USED IN ANY WAY WITHOUT THE WRITTEN PERMISSION OF THIS SURVEYOR.

TOTAL AREA: 1.533 ACRES / 66, 774 SQUARE FEET

BOUNDARY REFERENCE: DEED BOOK 6093 PAGE 220, PLAT BOOK 8, PAGE 64

THIS MAP OR PLAT HAS BEEN CALCULATED FOR CLOSURE AND IS FOUND TO BE ACCURATE WITHIN ONE FOOT IN 41,686 FEET.

THIS PLAT HAS BEEN PREPARED USING A TRIMBLE 5603 ROBOTIC TOTAL STATION

THE FIELD DATA UPON WHICH THIS PLAT IS BASED HAS A RELATIVE POSITIONAL ACCURACY OF 0.02 FEET.





SURVEYING LANDSCAPE ARCHITECTURE LAND PLANNING WWW.BOUNDARYZONE.COM (770) 271-5772 (919) 363-9226

BUPORD 195 SOUTH LEE STREET, SUITE I NUFORD, GEORGIA 20118 ATLANTA
235 PEACHTREE STREET NE, SUITE 400
ATLANTA GEORGIA 2022

1870 THE EXCHANGE, SUITE 100

2205-C CANDUN DRIVE, APEX NORTH CAROLINA 27523

E SURVEY BOUNDARY, TOPOGRAPHIC & TREE
PREPARED FOR: NATIONWIDE INVESTMENTS A
TITLE RESOURCES GUARANTY COMPANY
BLOCK 14, ESKIMO HEIGHTS SUBDIVISION
LAND LOT 46, 18 TH DISTRICT
DEKALB COUNTY, GEORGIA - 03/01/2021

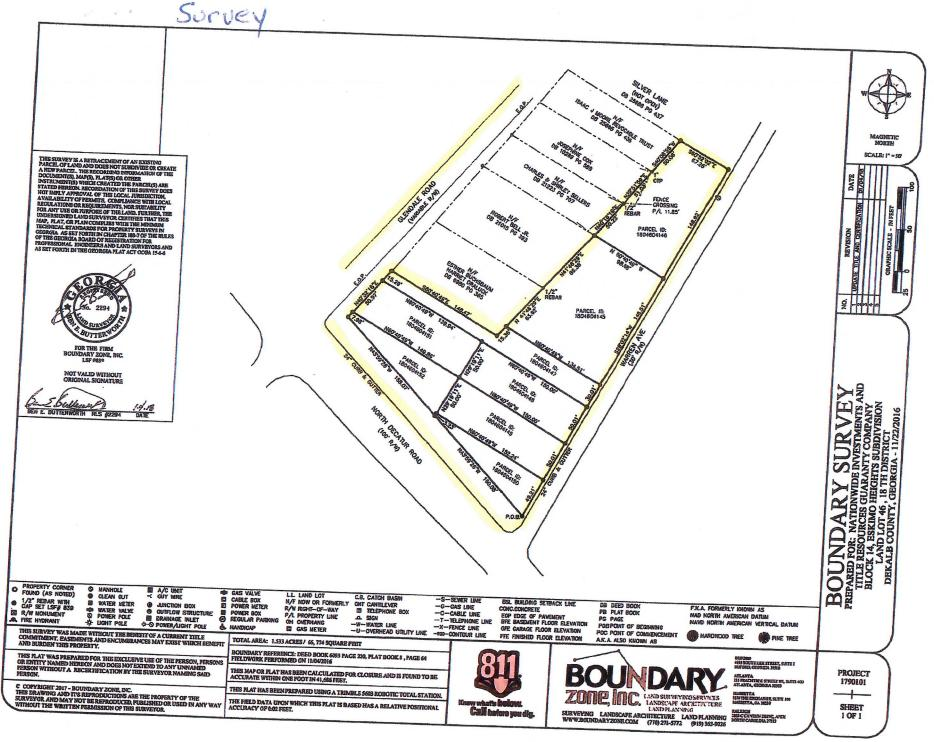
GRID NORTH

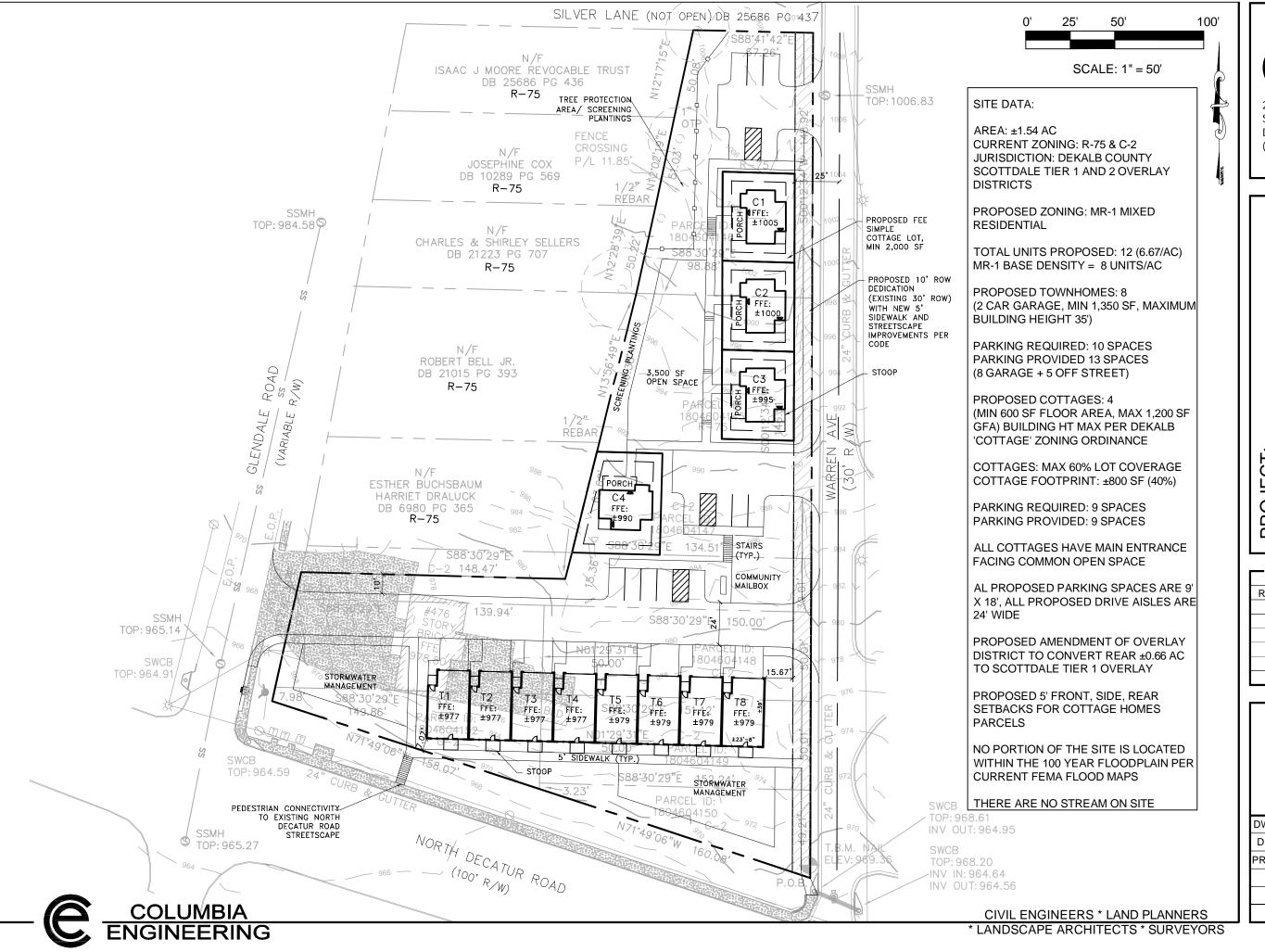
GA WEST NAD 83 **DATUM NAVD 88**

SCALE: 1" = 50'

DATE

PROJECT 1790102 SHEET 1 OF 1







2862 BUFORD HIGHWAY SUITE 200 DULUTH, GEORGIA 30096 (770) 925-0357

PROJECT: SCOTTDALE COTTAGES AND TOWNHOMES N. DECATUR ROAD AT WARREN AVENUE	
--	--

REVISIONS ————————————————————————————————————	- DATE -
REVIOIONO	DATE
REVISED	02/23/22

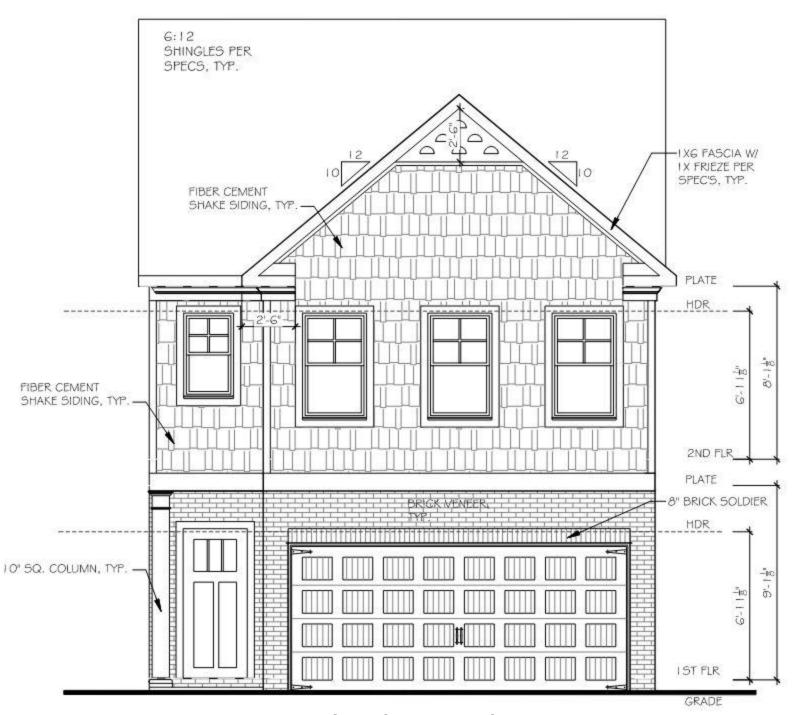
DRAWING TITLE							
SITE PLAN							
DWG FILE: U:/							
DRAWN BY:	RG	DRAWING NO.					
PROJECT NO.							
=	=	SK-3					
DATE:	10/22/21						



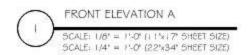
Brightside House

REFERENCE COTTAGE PROTOTYPE



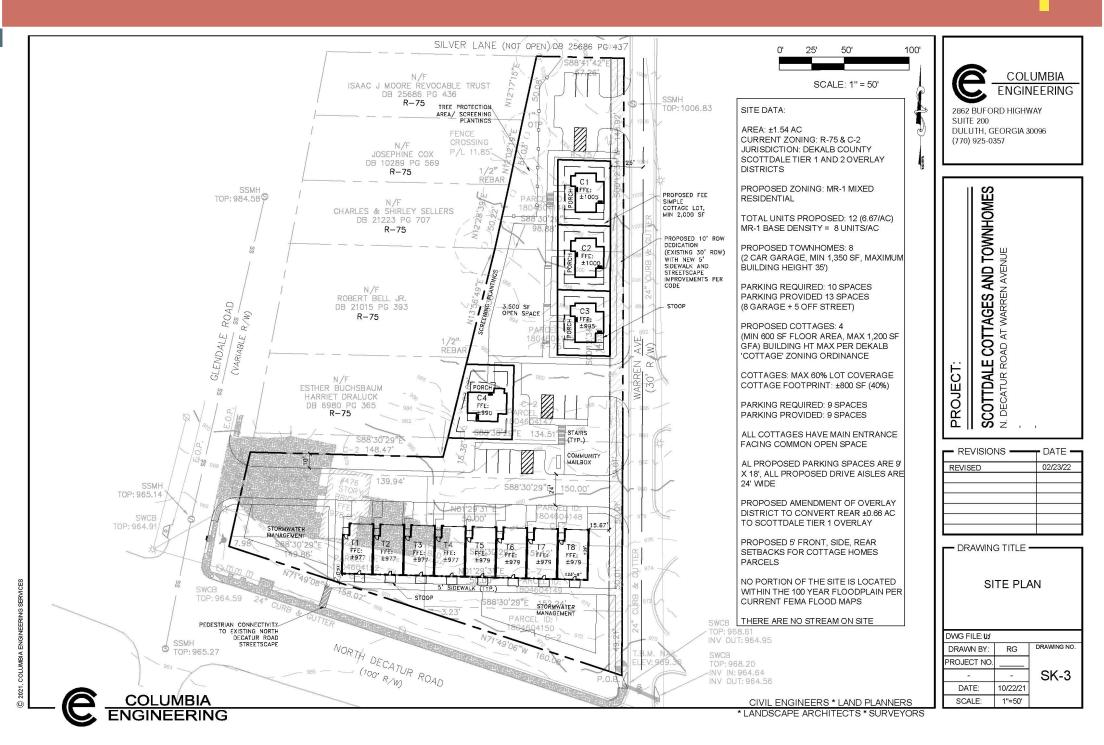


TOWNHOME ELEVATION

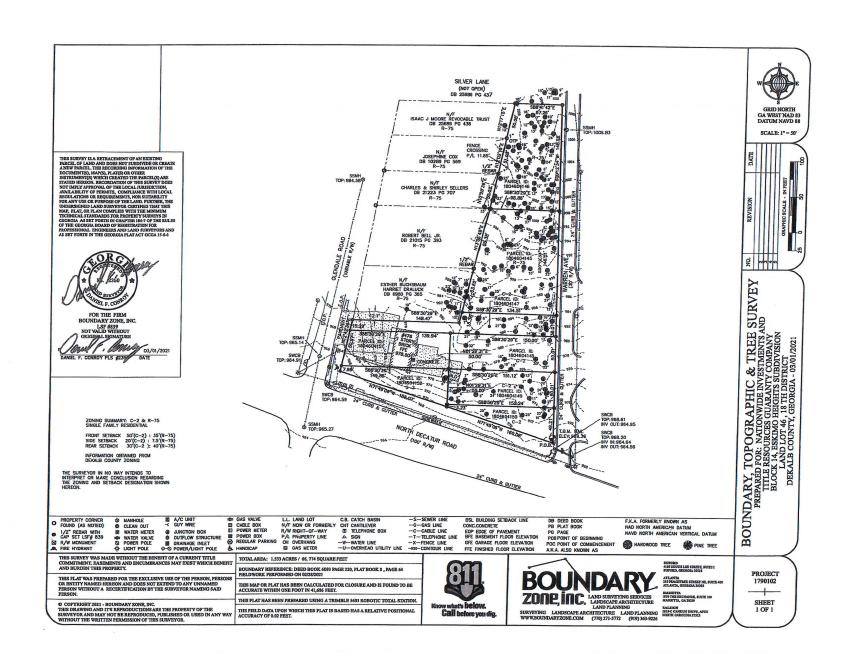


N. 11/12 Z-21-1245579 and 80

Site Plan



Survey

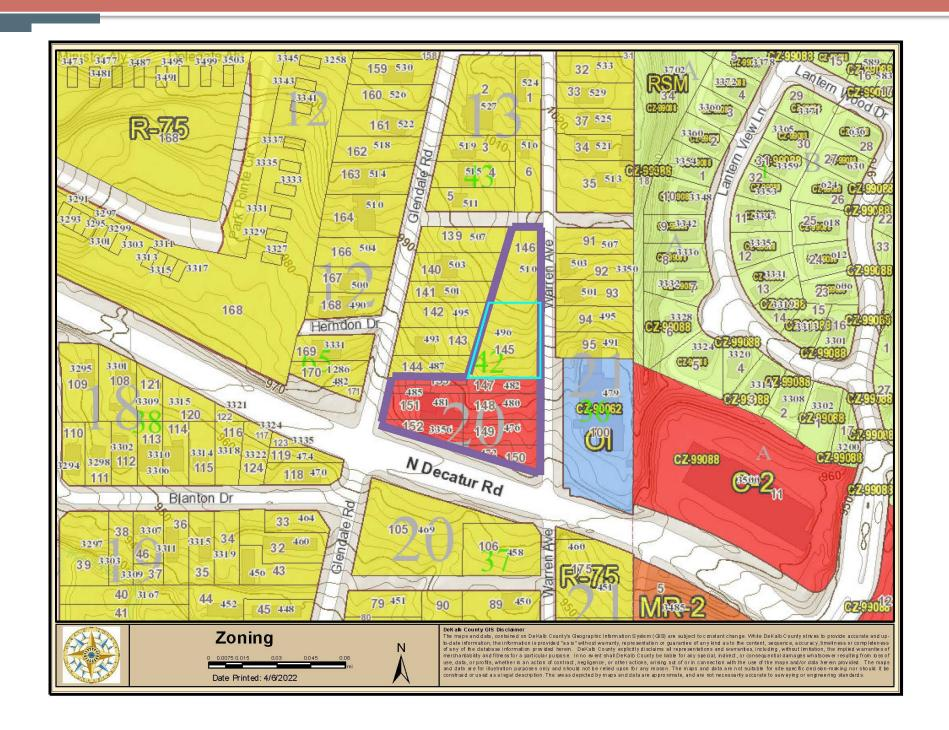




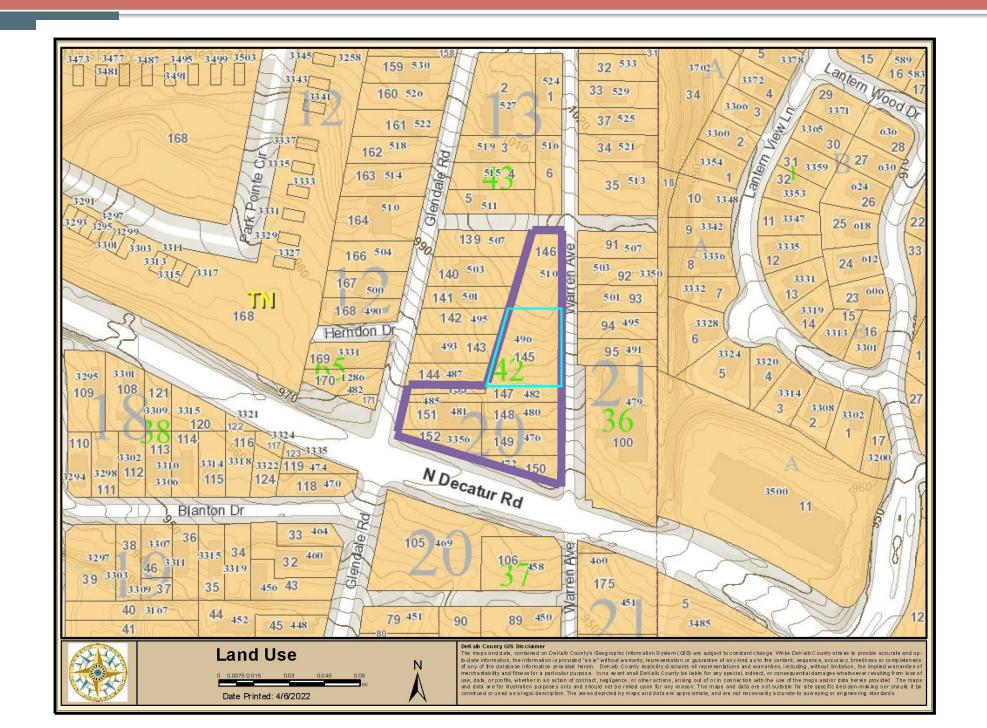
Building Design Example/Rendering 2



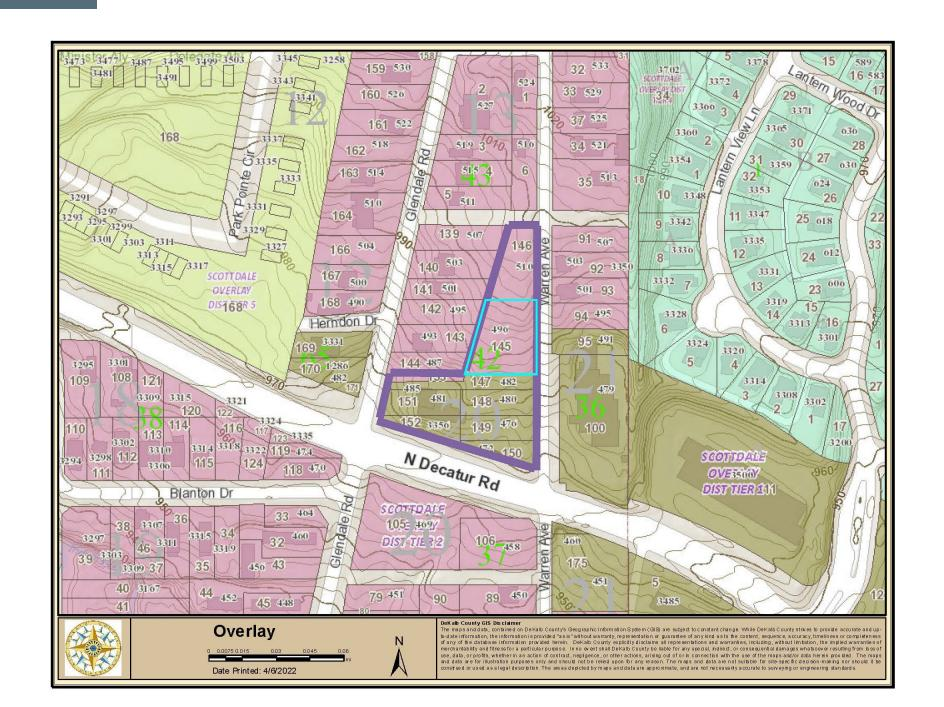
Zoning Map



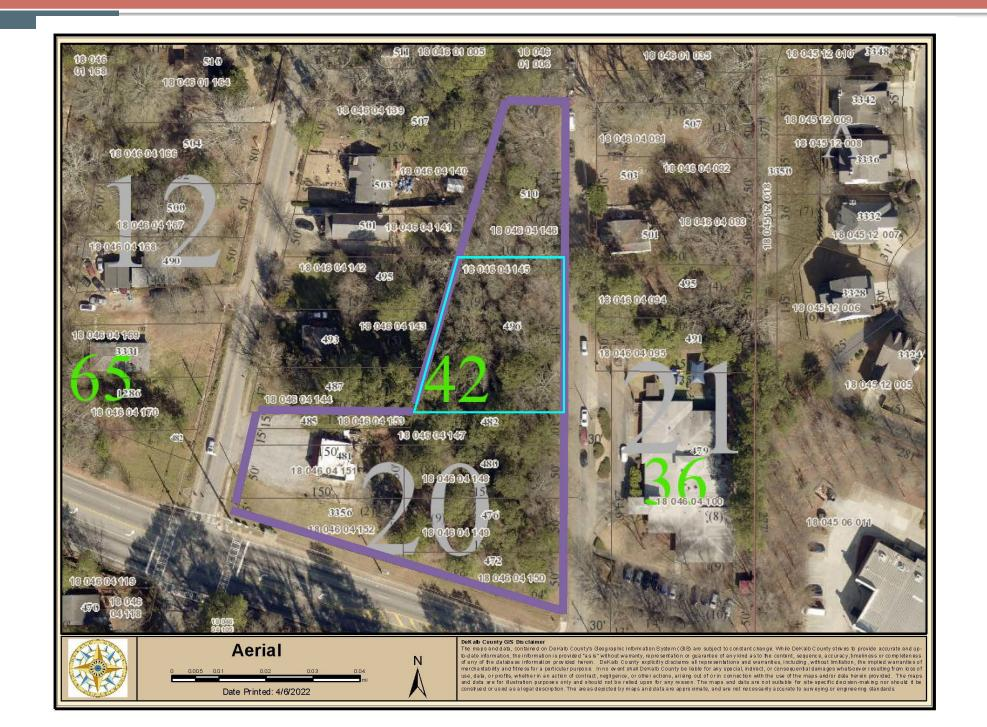
Land Use Map



Overlay District Map



Aerial View



Site Photos

