

DeKalb County Department of Planning & Sustainability

178 Sams Street, Decatur, GA 30030 (404) 371-2155 / plandev@dekalbcountyga.gov

Planning Commission Hearing Date: May 3, 2022 Board of Commissioners Hearing Date: May 26, 2022

STAFF ANALYSIS

Case No.:	SLUP-22-1245550	Agenda #: N5	
Location/Address:	1799 & 1805 Clairmont Road	Commission District: 2 Super District: 6	
Parcel ID:	18-103-03-017, -018		
Request:	Request for a Special Land Use Permit (SLUP) to allow a drive-through (health services clinic) in the NS (Neighborhood Shopping) Zoning District.		
Property Owner(s):	Viral Solutions		
Applicant/Agent:	Ryan D. Jones, PE		
Acreage:	0.64 acres		
Existing Land Use:	Office		
Surrounding Properties:	To the north of the subject property are a residential parcel and an office use, to the south are medical office uses, to the west is a gas station use, and to the east are townhomes.		
Comprehensive Plan:	CRC (Commercial Redevelopment Corridor)	X	
		Consistent Inconsistent	

Proposed Density: N.A. – no new construction proposed	Existing Density: N/A
Proposed Units: 4,500 SF	Existing Units: 1,150 SF/ 2,110 SF
Proposed Lot Coverage: Undetermined Existing Lot Coverage: Undetermined	

ZONING HISTORY

1799 Clairmont Road was rezoned from R-100 to O-I (conditional) in 1979 for a real estate office use. 1805 Clairmont Road was similarly rezoned in 1979. A 1983 administrative modification changed the conditional use from solely "real estate office" to "business and professional' offices."

SUBJECT PROPERTY AND VICINITY

The subject properties are a combined 0.64 acres and contain two, vacant, residential office buildings. The subject properties are north of the Department of Veterans Affairs Medical Center (VA Hospital) and adjacent to a collection of medical office uses along Clairmont Road. A townhome community sits east-northeast of the subject properties.

Clairmont Road is a four-lane, major arterial road. The subject properties are situated near the intersection of Clairmont Road at Mason Mill Road. The topography of the subject properties slopes downward from the right-of-way towards the rear of the lots. Additionally, 1805 rests slightly lower than 1799.

PROJECT DESCRIPTION

The applicant is seeking rezoning of the subject properties in order to redevelop the site for a medical clinic that will include a unique centralize service drive-through. According to the applicant's letter of intent, the proposed use will be "around 4,500 square feet and a maximum of only two stories." While the current zoning, OI (Office Institutional), permits medical offices, drive-through facilities are not permitted; hence, this request has been proposed for consideration.

	ELOPMENT NDARDS	NS REQUIREMENTS	PROVIDED/PROPOSED	COMPLIANCE
MIN	. OPEN SPACE	N/A	N/A	N/A
MIN BUF	. TRANSITIONAL FER	50ft (Type C) adjacent to residential zoning districts	0 feet	No; variances will be required
MIN	. LOT AREA	20,000sf	33,826 sf (0.77 acres)	Yes
MIN	. LOT WIDTH	100 feet	≈ 187 feet	Yes
МАУ	K. LOT COVERAGE	80%	Not provided	Undetermined
-BACKS	FRONT (arterial road)	Min. 30 ft.	> 30 feet	Yes
BUILDING SETBACKS	INTERIOR SIDE	Min. 20 ft.	> 20 feet	Yes
	REAR	Min. 20 ft.	> 20 feet	Yes
MAY	K. BLDG. HEIGHT	35 feet/2 stories	\approx 24 ft.	Undetermined
MIN	. STREETSCAPE	10-ft. landscape strip; 6-ft. sidewalk; 1 light pole/80ft. (max); and 1 street tree/50 ft.	Sidewalks existing along property frontage. Other features not provided.	Undetermined
PAR	KING	Min: 1 space/500sf – 9 Max: 1 space/200sf – 23	16 standard spaces & 1 handicapped accessible space	Yes

COMPLIANCE WITH DISTRICT STANDARDS:

LAND USE AND ZONING ANALYSIS

Section 27-7.4.6 of the DeKalb County Zoning Ordinance, "Special land use permit; criteria to be applied" states that the following criteria shall be considered...in evaluating and deciding any application for a special land use permit. No application for a special land use permit shall be granted...unless satisfactory provisions and arrangements have been made concerning each of the following factors, all of which are applicable to each application...

A. Adequacy of the size of the site for the use contemplated and whether or not adequate land area is available for the proposed use including provision of all required yards, open space, off-street parking, and all other applicable requirements of the zoning district in which the use is proposed to be located:

The subject property may be inadequate for the scale and manner of use contemplated. While the redevelopment proposal includes a health service clinic that would be compatible with similar uses in the vicinity, there are a number of land development site challenges. Proposed stormwater facilities have not been designated on preliminary plans. Redevelopment of the subject properties would require adequate management of stormwater runoff to prevent adverse impacts to adjacent properties.

The subject properties are located near the intersection of Clairmont Road and Mason Mill Road. The proposed northern point of ingress/egress into the site is situated at the intersection, however, it is aligned with Mason Mill Road. The proposed southern point of ingress/egress may not be permitted due to its proximity to the intersection along with existing traffic management features (e.g., turning lanes, traffic signals, stop bars, crosswalks, etc.). Secondly, visibility of traffic traveling northbound (i.e., south to north) appears to be limited from 1799 Clairmont Road when exiting the site due to the curvature and decline of the right-of-way.

Additionally, the proposed site plan indicates an intent to "to seek variance to eliminate buffer." A 50-foot vegetated buffer is required adjacent to residentially zoned properties.

B. Compatibility of the proposed use with adjacent properties and land uses and with other properties and landuses in the district:

The subject property is adjacent to multiple medical/health facilities (eye care, dental, counseling, physical therapy, urgent care, etc.) in addition to the Department of Veterans Affairs Medical Center (VA Hospital). Additionally, there are multi-story structures along this portion of the Clairmont Road corridor. In its basic form, a health services clinic is compatible with other medical/health services along this portion of the Clairmont Road corridor.

However, central to this project is a drive-through service feature through the center of the proposed building. Within the vicinity, there appears to only be two drive-through or auto related uses along this portion of the corridor. There is Citgo gas station across Clairmont Road from the subject property and a BP gas station north of the subject properties. Since this is a relatively new health service delivery method, it is unclear what the demand is for this mode of service and what the impacts will be.

C. Adequacy of public services, public facilities, and utilities to serve the contemplated use:

Clairmont Road is a four-lane, major arterial road. Its capacity should be sufficient for the proposed use. No significant impacts to traffic volume are expected. The Watershed Department indicated that adequate water service is available to the site. Sewer capacity review may be necessary prior to permit approval.

D. Adequacy of the public street on which the use is proposed to be located and whether or not there is sufficient traffic carrying capacity for the proposed use, so as not to unduly increase traffic or create congestion in the area:

See Criterion C.

E. Whether or not existing land uses located along access routes to the site would be adversely affected by the character of the vehicles or the volume of traffic to be generated by the proposed use: See Criteria B and C.

F. Ingress and egress to the subject property and to all proposed buildings, structures, and uses thereon, with particular reference to pedestrian and automotive safety and convenience, traffic flow and control, and access in the event of fire or other emergency:

The subject properties are located near the intersection of Clairmont Road and Mason Mill Road. The applicant proposes to use the existing two, full access points of ingress/egress to/from Clairmont Road. The proposed northern point of ingress/egress into the site is situated at the intersection, however, it is aligned with Mason Mill Road. The proposed southern point of ingress/egress may not be permitted due to its proximity to the northern access and the intersection along with existing traffic management features (e.g., turning lanes, traffic signals, stop bars, crosswalks, etc.). Secondly, visibility of traffic traveling northbound (i.e., south to north) appears to be limited from 1799 Clairmont Road when exiting the site due to the curvature and decline of the right-of-way. Ultimately, the Georgia Department of Transportation (GDOT) will have to evaluate the proposed access management plan in conjunction with the County Public Works Department—Transportation Division. Moreover, the existing sidewalk along the property frontage will need to be upgraded and enhanced per the *Zoning Ordinance*.

G. Whether or not the proposed use would create adverse impacts upon any adjoining land use by reason of noise, smoke, odor, dust, or vibration that would be generated by the proposed use:

Given that the proposed use is a relatively new health service delivery method, it is unclear what the impacts will be. However, one could assume that an active drive-through use will contribute to more vehicular emissions within the vicinity than exists presently or in contrast to a conventional health service clinic.

H. Whether or not the proposed use would create adverse impacts upon any adjoining land use by reason of thehours of operation of the proposed use:

Per the applicant's impact statement, "work hours are still to be determined."

I. Whether or not the proposed use would create adverse impacts upon any adjoining land use by reason of themanner of operation of the proposed use:

See Criteria F and G.

J. Whether or not the proposed plan is otherwise consistent with the requirements of the zoning district classification in which the use is proposed to be located:

See Criteria A. Additionally, there is a companion rezoning request to rezone the subject properties to NS (Neighborhood Shopping) to accommodate the drive-through proposal.

K. Whether or not the proposed use is consistent with the policies of the comprehensive plan:

The proposed use is consistent with the policies and strategies of the Commercial Redevelopment Corridor(CRC) character area, which encourages redevelopment and revitalization of vacant and declining commercial corridors. CRC commercial zoning options include: OI (Office-Institutional), OIT (Office-Institutional-Transitional), NS (Neighborhood Shopping), C-1 (Light Commercial), C-2 (General Commercial), and OD (Office-Distribution). The proposed rezoning would facilitate redevelopment of the subject properties and provide health/medical services that are consistent with the character of uses in the vicinity. Moreover, if approved, the rezoning proposal aligns with a number of CRC character area guidelines including streetscape enhancements along its frontage, improved signage, and contemporary building design.

L. Whether or not the proposed plan provides for all buffers and transitional buffer zones where required by theregulations of the district in which the use is proposed to be located:

See Criteria A.

M. Whether or not there is adequate provision of refuse and service areas:

Refuse is proposed to be stored in the northeastern corner of the site. The applicant pledges to comply with enclosure design regulations.

N. Whether the length of time for which the special land use permit is granted should be limited in duration:

Based on the proposed use and manner of operation, a limitation on use duration is not recommended.

O. Whether or not the size, scale, and massing of proposed buildings are appropriate in relation to the size of the subject property and in relation to the size, scale, and massing of adjacent and nearby lots and buildings:

The applicant proposes a 2-story building, which is compatible with its surroundings. There are multi-story structures along this portion of the Clairmont Road corridor, although the grades of the parcels vary and therefore, the visual impacts vary. Also, adjacent residential uses east of the subject properties are 2-3 story townhomes.

P. Whether the proposed plan would adversely affect historic building sites, districts, or archaeological resources:

No historic building sites, districts, or archaeological resources have been identified.

Q. Whether the proposed use satisfies the requirements contained within the supplemental regulations for such special land use permit:

Drive-through facilities are subject to the supplemental regulations of Sec. 4.2.23 within the *Zoning Ordinance*. The site plan does not indicate full compliance:

A. Drive-through facilities shall not be located within sixty (60) feet of a residentially zoned property, as measured from any menu or speaker box to the property line of the residential property, unless part of a mixed-use development.

Undetermined.

B. No drive-through facility shall be located on a property less than ten thousand (10,000) square feet in area, unless part of a mixed-use development. Stacking spaces for queuing of cars shall be provided for the drive-through area as required in <u>article 6</u> of this chapter.

The subject properties are approximately 33,826 sf (0.77 acres). Compliance with stacking requirements is undetermined at this time.

C. Drive-through lanes and service windows serving drive-through lanes shall only be located to the side or rear of buildings.

The drive-through lane is proposed through the center of the structure. A variance will be required.

D. Drive-through canopies and other structures, where present, shall be constructed from the same materials as the primary building and with a similar level of architectural quality and detailing.

The bulk of the building, including the drive-through tunnel, will be constructed of fiber cement material.

E. Speaker boxes shall be pointed away from any adjacent residential properties and shall require masonry sound attenuation walls with landscaping or other speaker volume mitigation measures. Speaker boxes shall not play music but shall only be used for communication for placing orders.

The proposed use will not include speaker boxes. Employees will be stationed outdoors.

F. All lighting from drive-through facilities shall be shaded and screened so as to be directed away from any adjacent residential property.

Undetermined.

G. Stacking spaces shall be provided for any use having a drive-through facility or areas having dropoff and pick-up areas in accordance with the following requirements. Stacking spaces shall be a minimum of ten (10) feet wide and twenty-five (25) feet long. Stacking spaces shall begin at the last service window for the drive-through lane (typically the "pick-up" window).

Compliance with stacking requirements is undetermined at this time.

H. All drive-through facilities with the exception of drive-through restaurants shall provide at least three (3) stacking spaces for each window or drive-through service facility.

Compliance with stacking requirements is undetermined at this time.

- I. The following standards shall apply to all stacking spaces and drive-through facilities:
 - 1. Drive-through lanes shall not impede on and off-site traffic movements, shall not cross or pass through off-street parking areas, and shall not create unsafe conditions where crossed by pedestrian access to a public entrance of a building.

Internal circulation will need to be reevaluated based on changes to site access.

2. Drive-through lanes shall be separated by striping or curbing from off-street parking areas. Individual lanes shall be striped, marked, or otherwise distinctly delineated.

Not addressed.

- 3. All drive-through facilities shall include a bypass lane with a minimum width of ten (10) feet, by which traffic may navigate around the drive-through facility without traveling in the drive-through lane. The bypass lane may share space with a parking access aisle.
- A 14.5-foot bypass lane is proposed.
- 4. Drive-through lanes must be set back five (5) feet from all lot lines and roadway right-of-way lines.

Complies.

- 5. Owner and operator are responsible for daily litter clean-up to ensure the property remains free of trash, litter, and debris.
- 6. Drive-through restaurants shall not be located within five hundred (500) feet of an elementary, middle, or high school.

N/A

7. Drive-through facilities located in activity centers require a special land use permit.

N/A

8. Distance shall be measured along the right-of-way, along the route of travel, from entrance to entrance.

N/A

R. Whether or not the proposed building as a result of its proposed height, would create a negative shadowimpact on any adjoining lot or building:

The proposed 2-story building should not create any negative shadow issues for adjacent properties.

S. Whether the proposed use would be consistent with the needs of the neighborhood or of the community as awhole, be compatible with the neighborhood, and would not be in conflict with the overall objectives of the comprehensive plan:

See Criteria B and K. Additionally, members of the surrounding community raised many issues with the proposed project at the community council meeting and expressed general opposition to it. Transportation, access, use viability, and operational concerns were among the many issues raised.

STAFF RECOMMENDATION: 2-Cycle Deferral

The NS (Neighborhood Shopping) Zoning District request and the proposed use is consistent with the *Comprehensive Plan*. The intent of the Commercial Redevelopment Corridor (CRC) Character Area is to "promote the redevelopment of declining commercial corridors and to improve the function and aesthetic appeal of more stable commercial corridors." CRC commercial zoning options include: OI (Office-Institutional), OIT (Office-Institutional-Transitional), NS (Neighborhood Shopping), C-1 (Light Commercial), C-2 (General Commercial), and OD (Office-Distribution). The proposed rezoning would facilitate redevelopment of the subject properties and provide medical services that are consistent with the character of uses in the vicinity. Moreover, if approved, the rezoning proposal aligns with a number of CRC character area guidelines including streetscape enhancements along its frontage, improved signage, and contemporary building design.

The appropriateness of a drive-through use at this location is unclear at this time. The site may accommodate the proposed use, in a traditional manner, however, a centralized drive-through feature may exacerbate some of the site development challenges that exist. The proposal has a number of zoning compliance deficiencies (buffers, loading/stacking, drive-through supplemental regulations, etc.) that need to be address in conjunction with access management concerns and internal circulation issues. Additionally, stormwater management needs to be contemplated as part of the redevelopment proposal. More details regarding these concerns may alleviate some of the concerns raised by community members.



DEKALB COUNTY GOVERNMENT PLANNING DEPARTMENT DISTRIBUTION FORM

NOTE: PLEASE RETURN ALL COMMENTS VIA EMAIL OR FAX TO EXPEDITE THE PROCESS TO MICHELLE ALEXANDER <u>mmalexander@dekalbcountyga.gov</u> AND/OR LASONDRA HILL <u>lahill@dekalbcountyga.gov</u>

COMMENTS FORM: PUBLIC WORKS WATER AND SEWER

Case No.: SLUP-22-1245550	
Parcel I.D. #: 18-103-03-017,-018	
Address: 1799 & 1805 Clairmont Road	
WATER:	
Size of existing water main: <u>36" adequate</u> Distance from property to nearest main: <u>Adjacent</u>	(adequate/inadequate)
Distance from property to nearest main:	
Size of line required, if inadequate:	
SEWER:	- Cruch
Outfall Servicing Project:	
Is sewer adjacent to property: Yes () No (x) If no, di	stance to nearest line: \sim 45 ft. or \sim 150 ft.
Water Treatment Facility: Atlanta IGA	() adequate () inadequate
Sewage Capacity; 36.3 (MGPD)	40 Current Flow:(MGPD)
COMMENTS:	
Sewer capacity approval required if connecti	ng to sewer.

Signature: _____

DEKALB COUNTY

Board of Health

alt and

4/13/2022

......

To: Ms. Madolyn Spann, Planning Manager Mr. John Reid, Senior Planner
From: Ryan Cira, Environmental Health Manager
Cc: Alan Gaines, Technical Sevices Manager
Re: Rezone Application Review

General Comments:

DeKalb County Health Regulations prohibit use of on-site sewage disposal systems for

- multiple dwellings
- food service establishments
- hotels and motels
- commercial laundries
- funeral homes
- schools
- nursing care facilities
- personal care homes with more than six (6) clients
- child or adult day care facilities with more than six (6) clients
- residential facilities containing food service establishments

If proposal will use on-site sewage disposal, please contact the Land Use Section (404) 508-7900.

Any proposal, which will alter wastewater flow to an on-site sewage disposal system, must be reviewed by this office prior to construction.

This office must approve any proposed food service operation or swimming pool prior to starting construction.

Public health recommends the inclusion of sidewalks to continue a preexisting sidewalk network or begin a new sidewalk network. Sidewalks can provide safe and convenient pedestrian access to a community-oriented facility and access to adjacent facilities and neighborhoods.

For a public transportation route, there shall be a 5ft. sidewalk with a buffer between the sidewalk and the road. There shall be enough space next to sidewalk for bus shelter's concrete pad installation.

Since DeKalb County is classified as a Zone 1 radon county, this office recommends the use of radon resistant construction.

DeKalb County Board of Health

DeKalb County Board of Health

404.508.7900 • www.dekalbhealth.net

4/13/2022

N.5	SLUP-22-1245550 2022-1473 18-103-03-017, 18-103-03-018
1799 Clai	rmont Road, Decatur, GA 30033
Amen	dment
	review general comments. Several properties in the area operate on septic system.
N.6	SLUP-22-1245546 2022-1474 18-018-01-093
518 Lake	Michele Court, Stone Mountain, GA 30088 dment
	review general comments. system installed on October 27, 1975.
N.7	Z-22-1245577 2022-1475 15-173-07-002, 15-173-07-018, 15-173-07-048
1847 2nd	Ave, Decatur, GA 30032 dment
	review general comments. Several properties in the surrounding area operate on septic.
N.8	Z-22-1245595 2022-1476 18-100-02-005, 18-100-02-040, 18-100-02-041, 18- 100-02-057, 18-100-04-014
2050 Law	rrenceville Highway Kiosk 1101, Decatur, GA 30033 dment

- Please review general comments.
- Note: Several properties in the surrounding area operate on septic.



DEKALB COUNTY GOVERNMENT PLANNING DEPARTMENT DISTRIBUTION FORM

<u>The following areas below may warrant comments from the Development Division. Please respond</u> accordingly as the issues relate to the proposed request and the site plan enclosed as it relates to Chapter 14. You may address applicable disciplines.

DEVELOPMENT ANALYSIS:

• Storm Water Management

Compliance with the Georgia Stormwater Management Manual, DeKalb County Code of Ordinances 14-40 for Stormwater Management and 14-42 for Storm Water Quality Control (sections have been amended recently; please request the amended chapter), to include Runoff Reduction Volume where applicable is required as a condition of land development permit approval. Use Volume Three of the G.S.M.M. for best maintenance practices. Use the NOAA Atlas 14 Point Precipitation Data set specific to the site. Recommend Low Impact Development features/ Green Infrastructure be included in the proposed site design to protect as much as practicable the statewaters and special flood hazard areas. Conceptual plan doesn't indicate the location of the stormwater management facility. Concerns are related to the discharge point of the facility. Development/residences are located downstream of the property, and consideration must be given as to where the discharge pipe from the facility is directed as to not create adverse effects. Additional, design professionnel shall be aware that (1) per county codes, existing conditions must be taken as wooded for the hydrology analysis (meaning existing impervious is not to be considered) and (2) Reduction Reduction Volume is the default water quality.

Runoff Reduction Volume shall be provided, unless technical justification is provided as to the unfeasibility. Strongly recommend to investigate the site and identify location where RRv can be provided and re-design/revise the layout to comply with the RRv requirement.

Flood Hazard Area/Wetlands

The presence of FEMA Flood Hazard Area was not indicated in the County G.I.S. mapping records for the site; and should be noted in the plans at the time of any land development permit application. Encroachment of flood hazard areas require compliance with Article IV of Chapter 14 and FEMA floodplain regulations

• Landscaping/Tree Preservation

Landscaping and tree preservation plans for any building, or parking lot must comply with DeKalb County Code of Ordinances 14-39 as well as Chapter 27 Article 5 and are subject to approval from the County Arborist.

• Tributary Buffer

State water buffer was not reflected in the G.I.S. records for the site. Typical state waters buffer have a 75' undisturbed stream buffer and land development within the undisturbed creek buffer is prohibited without a variance per DeKalb County Code of Ordinances 14-44.1.



DEKALB COUNTY GOVERNMENT PLANNING DEPARTMENT DISTRIBUTION FORM

NOTE: PLEASE RETURN ALL COMMENTS VIA EMAIL OR FAX TO EXPEDITE THE PROCESS TO MICHELLE ALEXANDER <u>mmalexander@dekalbcountyga.gov</u> AND/OR LASONDRA HILL <u>lahill@dekalbcountyga.gov</u>

COMMENTS FORM:			
PUBLIC WORKS TRAFFIC ENGINEERING			
Case No.: SLUP-22-124550 Parcel I.D. #: 18-103. 03-017			
1799-+ 1803 Clairmont Road			
Pecatur, 62. 30329			

Adjacent Roadway (s):

(classification)

(classification)

N-4

Capacity (TPD)	Capacity (TPD)
Latest Count (TPD)	Latest Count (TPD)
Hourly Capacity (VPH)	Hourly Capacity (VPH)
Peak Hour. Volume (VPH)	Peak Hour, Volume (VPH)
Existing number of traffic lanes	Existing number of traffic lanes
Existing right of way width	Existing right of way width
Proposed number of traffic lanes	Proposed number of traffic lanes
Proposed right of way width	Proposed right of way width

Please provide additional information relating to the following statement.

According to studies conducted by the Institute of Traffic Engineers (ITE) <u>6/7TH</u> Edition (whichever is applicable), churches generate an average of fifteen (15) vehicle trip end (VTE) per 1, 000 square feet of floor area, with an eight (8%) percent peak hour factor. Based on the above formula, the______square foot place of worship building would generate______vehicle trip ends, with approximately_____peak hour vehicle trip ends.

Single Family residence, on the other hand, would generate ten (10) VTE's per day per dwelling unit, with a ten (10%) percent peak hour factor. Based on the above referenced formula, the _____(Single Family Residential) District designation which allows a maximum of _____units per acres, and the given fact that the project site is approximately _____acres in land area, _____daily vehicle trip end, and _____peak hour vehicle trip end would be generated with residential development of the parcel.

COMMENTS:

Ridat see time	any traffic engin	eering concerns at this
		Signature: prily Personal

ZONING COMMENTS – APRIL 2022

- N1. LaVista Road is SR 236. GDOT review and approval required prior to land development permit. (GDOT District 7 Contact: <u>Mwilson@dot.ga.gov</u>). LaVista Road is classified as a minor arterial. Please see Zoning Code 5.4.3 and Land Development Code 14-190 for infrastructure improvements. Required right of way dedication of 40 feet from centerline or such that all public infrastructure is within right of way, whichever greater. Required: 6-foot sidewalk and 4-foot bike lane OR a 10-foot multiuse path (preferred), curb and gutter raised to current standards, 10 foot landscape strip (see Zoning 5.4.3 for options), pedestrian scale street lighting (contact: <u>hefowler@dekalbcountyga.gov</u>). Only one access point allowed on LaVista Road. I cannot read the site plan, but I would have the Fire Marshall take a look at your interior street widths. All interior streets must be private. No poles can remain within the limits of the sidewalk or multiuse path. Intersection and stopping sight distance must be met for all access points based on AASHTO.
- N2. No Comment
- N3. Bouldercrest overlay District Tier Corr 1. Infrastructure requirements of the overlay district trump the zoning and land development code. Overlay trumps Zoning trumps Land Development. When silent, the next code on the list applies. Overlay code requirements should be verified with the appropriate planning staff assigned to that overlay district. Bouldercrest Road is classified as a major arterial. Please see Zoning Code 5.4.3 and Land Development Code 14-190 for infrastructure improvements. Required right of way dedication of 50 feet from centerline or such that all public infrastructure is within right of way, whichever greater. Required: 6-foot sidewalk and 4-foot bike lane OR a 10-foot multiuse path (preferred), curb and gutter raised to current standards, 10-foot landscape strip (see Zoning 5.4.3 for options), pedestrian scale street lighting (contact: hefowler@dekalbcountyga.gov). No poles can remain within the limits of the sidewalk or multiuse path. Intersection and stopping sight distance must be met for all access points based on AASHTO.
- N4-5. Clairmont Road is SR 155. GDOT review and approval required prior to land development permit. (GDOT District 7 Contact: <u>Mwilson@dot.ga.gov</u>). Clairmont Road is classified as a major arterial. Required right of way dedication of 50 feet from centerline or such that all public infrastructure is within right of way, whichever greater. Required: 6-foot sidewalk and 4-foot bike lane OR a 10-foot multiuse path (preferred), curb and gutter raised to current standards, 10-foot landscape strip (see Zoning 5.4.3 for options), pedestrian scale street lighting (contact: <u>hefowler@dekalbcountyga.gov</u>). Only one access point allowed at the traffic signal. Northern driveway ties to the existing traffic signal. Signal will need to be fully upgraded to accommodate the new vehicular phase and pedestrian phases. Developer responsible for all GDOT required traffic studies, plans and permits. No poles can remain within the limits of the sidewalk or multiuse path. Intersection and stopping sight distance must be met for all access points based on AASHTO.
- N6. No comment.
- N7. Second Avenue is classified as a collector road. Please see Zoning Code 5.4.3 and Land Development Code 14-190 for infrastructure improvements. Required right of way dedication of 35 feet from centerline or such that all public infrastructure is within right of way, whichever greater. Required: 6-foot sidewalk and 4-foot bike lane OR a 10-foot multiuse path (preferred), curb and gutter raised to current standards, 10-foot landscape strip (see Zoning 5.4.3 for options), pedestrian scale street lighting (contact: hefowler@dekalbcountyga.gov). Traffic study required. Developer needs to watch access management requirements in Land Development Code Section 14-200 (6). No poles can remain within the limits of the sidewalk or multiuse path. Intersection and stopping sight distance must be met for all access points based on AASHTO. Make functional pedestrian and bicycle connections between the property destinations and the public right of way.
- N8. North DeKalb Mall DRI. Lawrenceville Hwy is SR 8. GDOT review and approval required prior to land development permits. Both Lawrenceville Hwy and North Druid Hills are classified as major arterials. Please see Zoning Code 5.4.3 and Land Development Code 14-190 for infrastructure improvements. Required right of way dedication of 40 feet from centerline or such that all public infrastructure is within right of way, whichever greater. Required: 6-foot sidewalk and 4-foot bike lane OR a 10-foot multiuse path (preferred), curb and gutter raised to current standards, 10-foot landscape strip (see Zoning 5.4.3 for options), pedestrian scale street lighting (contact: hefowler@dekalbcountyga.gov). Contribute \$500,000 towards a future project to add a left turn lane at the



DEPARTMENT OF PLANNING & SUSTAINABILITY

Rezoning Application to Amend the Official Zoning Map of DeKalb County, Georgia

Date Received:	Application No:		
Applicant Name: Ryan D. Jones, PE			
Applicant E-Mail Address: rjones@hayesjames.com			
Applicant Mailing Address: 3100 Breckinridge Blvd, E	Building 300, Duluth GA 30096		
Applicant Daytime Phone: 770-923-1600	Fax:		
Owner Name: Viral Solutions If more than one owner, attach list of owners.			
Owner Mailing Address: 2512 N Druid Hill Rd, Atlant			
Owner Daytime Phone: 770-843-0929			
Address of Subject Property: 1799 & 1805 Clairmont Rd, Decatur, GA 30329			
Parcel ID#: <u>18-108-03-017 & 18-103-03-018</u>			
Acreage: 0.64 Acre Total (2 Parcels)	Commission District: 2		
Present Zoning District(s): OI			
Proposed Zoning District: NS			
Present Land Use Designation: Real Estate Office			
Proposed Land Use Designation (if applicable): Medical Office with Drive Through			



Clark Harrison Building 330 W. Ponce de Leon Ave Decatur, GA 30030

Chief Executive Officer Michael Thurmond **DEPARTMENT OF PLANNING & SUSTAINABILITY**

Director Andrew A. Baker, AICP

REZONING APPLICATION CHECKLIST

Submit 4 printed, collated sets of the complete application (no staples, no binders) and a PDF version on a flash drive

2/17 1. Schedule a mandatory <u>Pre-Application Conference</u> with Planning & Sustainability staff by appointment. Obtain Pre-Application form (to be completed in pre-application meeting). Please call 404-371-2155 for appointment.

2/23 2. Hold a <u>Pre-Submittal Community Meeting</u> with surrounding neighborhood associations and residents. Provide documentation of the meeting (meeting notice and sign in sheets). Letter(s) from homeowners association(s) may also be provided.

<u>✓</u> 3. Submit <u>Application</u> (Submit 4 printed, collated sets and a PDF version on a flash drive. Please assemble materials in the following order.)

_A. Application form with name and address of applicant and owner, and address of subject property;

__B. Pre-submittal community meeting notice and sign-in sheet and other documentation of meeting, if any;

✓ _C. Letter of application and impact analysis

- 1. Letter of application identifying a) the proposed zoning classification, b) the reason for the rezoning or special use or modification request, c) the existing and proposed use of the property, d) detailed characteristics of the proposed use (e.g. floor area, height of building(s), number of units, mix of unit types, number of employees, manner and hours of operation), d)(optional) statement of conditions discussed with the neighborhood or community, if any.
- Impact analysis of the anticipated impact of the proposed use and rezoning on the surrounding properties in response to the standards and factors specified in Article 7.3 of the DeKalb County Zoning Ordinance, as attached. If a Major Modification, please include previously approved conditions and Board of Commissioner meeting minutes.

D. Authorization Form, if applicant is not the owner. Must be signed by all owners of the subject property and notarized. Authorization must contain the mailing address and phone number of any applicant or agent who is authorized to represent the owner(s) of the subject property. Please include warranty deed, if property ownership is less than 2 years. **L.** Campaign disclosure statement (required by State law).

_ V _ E. Campaign disclosure statement (required by state law).

 $_$ **F.** Legal boundary survey of the subject property, (showing boundaries, structures, and improvements), prepared and sealed within the last year by a professional engineer or land surveyor registered in the State of Georgia. (*If survey shows property on opposite sides of a public street right-of-way, file a separate application for each property.*)

G. Site Plan, printed to scale, folded, of any existing and or proposed development/redevelopment. For projects larger than 1 acre, site plan should be at least 1:50 scale. The site plan must include the following:

- a. complete boundaries of subject property;
- b. dimensioned access points and vehicular circulation drives;
 - ____ c. location of all existing and proposed buildings, structures, setbacks and parking;
- d. location of 100 year floodplain and any streams;
- e. notation of the total acreage or square footage of the subject property;
- _____f. landscaping, tree removal and replacement, buffer(s); and
- g. site plan notes of building square footages, heights, density calculations, lot coverage of impervious surfaces, parking ratios, open space calculations, and other applicable district standards.
- H. Reduced Site Plan, reduced to 8.5" x 11".

I. Written Legal Description of metes and bounds of the subject property (can be printed on site plan or survey).

J. Building Form Information. Elevation (line drawing or rendering), or details of proposed materials, in compliance with Article 5 of the Zoning Ordinance.

K. Completed, signed Pre-application Form (Provided at pre-application meeting.)

INCOMPLETE APPLICATIONS WILL NOT BE ACCEPTED



February 22, 2022

DeKalb County Office of Planning and Sustainability 1300 Commerce Drive Decatur, GA 30030

To Whom It May Concern:

This letter shall serve as the letter of application for a rezoning of Parcels 18-103-03-017 and 18-103-03-018 located at 1799 and 1805 Clairmont Road in Decatur, Georgia.

The current zoning of both parcels is OI (Office Institutional). The proposed zoning we are looking to obtain is NS (Neighborhood Shopping) with a Special Land Use Permit to ascertain a drive-through facility on the same property. The two properties are currently under review for a lot-consolidation that was submitted to DeKalb County on Monday, February 21, 2022. That Application Number is 1245533. Our plan is to take these two parcels and combine them into one parcel. The existing use of the properties, from a rezoning case in 1979, was from single-family homes to real estate offices. The proposed use of the combined parcel is to be medical office with a drive-through facility. In essence, a drive-through clinic. The proposed structure shall be around 4,500 square feet and a maximum of only two stories. Numbers of employees and work hours are still to be determined. To date, we have received no negative feedback from surrounding property/business owners.

As per the IMPACT ANALYSIS, see below:

A. Whether the zoning proposal is in conformity with the policy and intent of the Comprehensive Plan.

RESPONSE: The project and development is in conformity with the policy and intent of the Comprehensive Plan.

B. Whether the zoning proposal will permit a use that is suitable in view of the use and development of adjacent and nearby properties.

RESPONSE: This zoning proposal, through the rezoning process and special land use permit will be a use in view and development of the adjacent and nearby properties.

I:\Aprojdoc\2022\220003\Corr\2022\DeKalb 02-22-22 Rezoning.docx

Celebrating over 63 years of service

C. Whether the property to be affected by the zoning proposal has a reasonable economic use as currently zoned.

RESPONSE: The property shall have a very beneficial economic use; however, it cannot maintain its current zoning. It must be rezoned and acquire a special land use permit as well.

D. Whether the zoning proposal will adversely affect the existing use of usability of adjacent or nearby properties.

RESPONSE: The rezoning and SLUP we plan to acquire shall not have any adverse effect.

E. Whether there are other existing or changing conditions affecting the use and development of the property which give supporting grounds for either approval or disapproval of the zoning proposal.

RESPONSE: There are no other existing changing conditions affecting the use and development of the property.

F. Whether the zoning proposal will adversely affect historic building, sites, districts, or archaeological resources.

RESPONSE: This zoning proposal will not affect any historic building, sites, districts, or archaeological sites.

G. Whether the zoning proposal will result in a use which will or could cause excessive or burdensome use of existing streets, transportation facilities, utilities, or schools.

RESPONSE: This zoning proposal could cause increased traffic to the area, but this intersection is already traffic-light controlled. We will be doing a traffic study and will be incorporating an additional traffic light to better help the traffic flow and the additional traffic as well. There shall be no affects to transportation facilities, utilities, or schools.

H. Whether the zoning proposal adversely impacts the environment or surrounding natural resources.

RESPONSE: This zoning proposal shall have no adverse impacts to the environment or surrounding natural resources.

Thank you for your consideration in this matter.

Sincerely, HAYES, JAMES & ASSOCIATES, INC.

Min

Ryan D. Jones, PE 3100 Breckinridge Boulevard, Building 300, Duluth, GA 30096 770-923-1600, ext. 115, <u>rjones@hayesjames.com</u>

RDJ/sms

I:\Aprojdoc\2022\220003\Corr\2022\DeKalb 02-22-22 Rezoning.docx

Celebrating over 63 years of service



Clark Harrison Building 330 W. Ponce de Leon Ave Decatur, GA 30030

DEPARTMENT OF PLANNING & SUSTAINABILITY

AUTHORIZATION

The property owner should complete this form or a similar signed and notarized form if the individual who will file the application with the County is not the property owner.

Date: February 22, 2022

TO WHOM IT MAY CONCERN:

(I) (WE) Viral Solutions

Name of owner(s)

being (owner) (owners) of the subject property described below or attached hereby delegate authority to

Ryan D. Jones, PE (Hayes James & Associates)

Name of Agent or Representative

to file an application on (my) (our) behalf.

Susan Marie Seymon Notary Public

Notary Public

Notary Public

Owner

Owner

Owner

Notary Public



Owner



DEPARTMENT OF PLANNING & SUSTAINABILITY

DISCLOSURE OF CAMPAIGN CONTRIBUTION

In accordance with the Conflict of Interest in Zoning Act, OCGA Chapter 36-67A, the following questions <u>must</u> be answered.

Have you, the applicant, made \$250.00 or more in campaign contribution to a local government official within two years immediately preceding the filling of this application?

Yes_____ No__X_*

If the answer is yes, you must file a disclosure report with the governing authority of DeKalb County showing:

- 1. The name and official position of the local government official to whom the campaign contribution was made.
- The dollar amount and description of each campaign contribution made during the two years immediately preceding the filing of this application and the date of each such contribution.

The disclosure must be filed within 10 days after the application is first filed and must be submitted to the C.E.O. <u>and</u> to the Board of Commissioners of DeKalb County, 1300 Commerce Drive, Decatur, GA 30030.

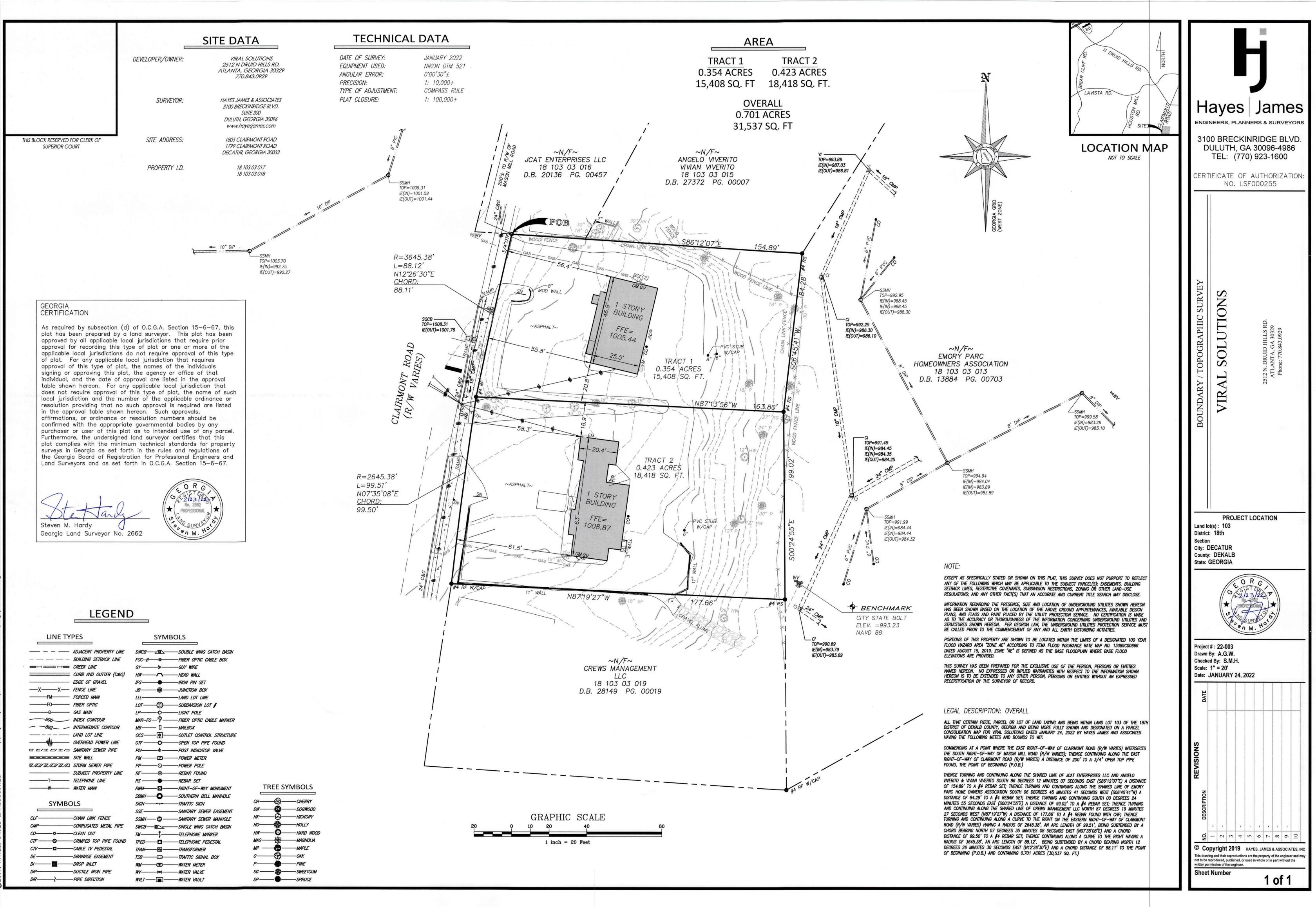
Notary

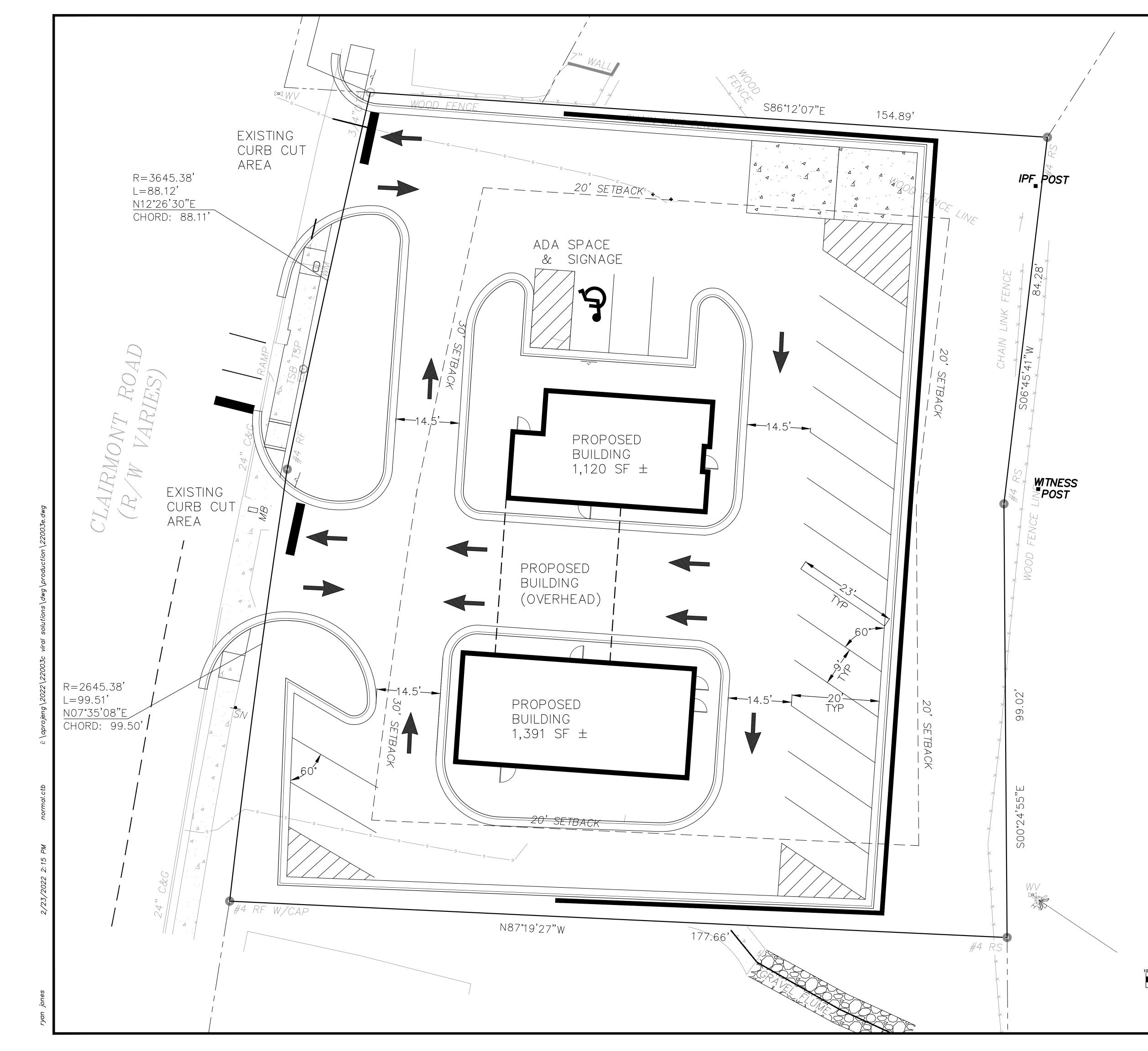
Signature of Applicant /Date

Check one: Owner_____ Agent_____


Expiration Date/ Seal

*Notary seal not needed if answer is "no".





SITE DATA SUMMARY		
ADDRESS:	1799 & 1805 CLAIRMONT RD	
	DECATUR, GA 30033	
PARCEL ID TOTAL PROPERTY AREA:	18-103-03-017 & 18-103-03-018 0.64 ± AC	
DISTURBED AREA:	$0.64 \pm AC$ $0.60 \pm AC$	
IMPERVIOUS AREA:	$0.54 \pm AC$	
UNDEVELOPED SPACE:	0.10 ± AC	
ZONING CLASSIFICATION		
JURISDICTION:	DEKALB COUNTY, GA	
CURRENT ZONING	OI (OFFICE INSTITUTIONAL)	
PROPOSED ZONING	NS (NEIGHBORHOOD SHOPPING) WITH SPECIAL LAND USE PERMIT	
	FOR DRIVE THROUGH FACILITY	
ADJACENT ZONING:	VARIOUS RESIDENTIAL	
REZONING CASE (2022)	TBD	
BUILDING SETBACKS (PROPOSED	<u>)</u>	
FRONT	30'	
SIDE	20'	
REAR	20'	
BUILDING SUMMARY		
PROPOSED BUILDING AREA:	4,500 SF ±	
BUILDING HEIGHT LIMIT:	35'	
PARKING SUMMARY		
PARKING REQUIREMENTS FOR MEDICAL	OFFICE UNDER NS	
TOTAL PARKING REQUIRED = 1SP/500SF		
TOTAL PARKING REQUIRED = 4,500/500 = PARKING PROVIDED	9 SPACES 16 SPACES	
ADA SPACES REQUIRED	1 (1 VAN ACCESSIBLE)	
ALL PARKING SPACES SHOWN SHALL BE		
DRIVE AISLES ARE ALL 14.5 FT WIDE		
PARKING ANGLE IS 60°	DE	
ALL CURB AND GUTTER SHOWN IS 24" WIDE		
TRANSISTIONAL BUFFER (ABUT RESIDENTIAL)50 FTPLAN TO SEEK VARIANCE TO ELIMINATE BUFFER		
PROPERTY OWNER(S)		
VIRAL SOLUTIONS		
2512 N DRUID HILLS RD		
ATLANTA, GA 30329		
CONTACT(S): RON SANDERS, BERNARD C PHONE: 770-843-0929	JUXION & BEN LEFKOVE	
PROPOSED USE		
MEDICAL OFFICE WITH DRIVE THROUGH	FACILITY	
DUMPSTER ENCLOSURE SHOWN, HOWEVER, ACTUAL DUMPSTER ENCLOSURE		
TO BE DESIGNED. CONCRETE PAD SHOWN FOR ILLUSTRATIVE PURPOSES ONLY AND IS ALSO TO BE DESIGNED.		
RETAINING WALLS SHOWN FOR ILLUSTRATIVE PUROPSES ONLY. ACTUAL		
WALLS, TYPES, HEIGHTS, FOOTINGS ARE	ALSO TO BE DESIGNED.	



Sheet	Number

C1

(IN FEET) 1 inch = 10 ft.

GRAPHIC SCALE

2022002306 DEED BOOK 30032 Pg 536

EXHIBIT "A" LEGAL DESCRIPTION

Property 1: 1799 Clairmont Road, Decatur, Georgia

All that tract or parcel of land lying and being in Land Lots 103 and 104, in the 18th District, of DeKalb County, Georgia, and being more particularly described as follows:

Beginning at an iron pin found on the Southeasterly side of Clairmont Road two hundred eighty-eight (288.00) feet Southwesterly, as measured along the Southeasterly side of Clairmont Road, from the corner formed by the intersection of the Southeasterly side of Clairmont Road from the corner formed by the intersection of the Southeasterly side of Clairmont Road with the Southerly side of Mason Mill Road (formerly Waterworks Road), if said street lines were extended to form an angle instead of a curve, which said Point of Beginning also being at the line dividing Lots 18 and 19, Block "B, of Clairmont Acres; run thence Southwesterly, along the Southeasterly side of Clairmont Road, one hundred (100.00) feet to an iron pin found at the Northwest corner of Lot 17, Block "B", of Clairmont Acres; run thence Southeasterly, along the Northeasterly line of said Lot 17, Block "B", one hundred ninety-three and four tenths (193.40) feet to an iron pin found; run thence North, one hundred (100.00) feet to an iron pin found at the Southeast corner of said Lot 19, Block "B"; run thence Northwesterly, along the Southwesterly line of said Lot 19, Block "B", one hundred seventy-two and two tenths (172.20) feet to the Southeasterly side of Clairmont Road, and being the Point of Beginning. Said tract of land being known as Lot 18, Block "B", of Clairmont Acres, as per Plat thereof recorded in Plat Book 11, Page 107, in the DeKalb County, Georgia Records, which Plat is incorporated herein and made a part hereto by reference; and being improved property being known as No. 1799 Clairmont Road, according to the present system of numbering in DeKalb County, Georgia.

Less and Except therefrom that portion of the property acquired by The State Highway Department of Georgia by Condemnation, in Case Number 32032, in the Superior Court of DeKalb County, Georgia, said Court Order being recorded in Deed Book 1735, Page 05, in the DeKalb County, Georgia Records.

Said tract of land also being the same property conveyed by Warranty Deed from Linwood Gray Whitlaw and Mozelle S. Whitlaw to John P. Tarlton, dated October 13, 1978, recorded October 19, 1978 in Deed Book 3912, Page 72, in the DeKalb County, Georgia Records.

Parcel ID: 18-103-03-018

Property 2: 1805 Clairmont Road, Decatur, Georgia

All that tract or parcel of land lying and being in Land Lots 103 and 104, in the 18th District, of DeKalb County, Georgia, and being more particularly described as follows:

Beginning at an iron pin found on the Southeasterly side of Clairmont Road two hundred (200.00) feet Southwesterly, as measured along the right-of-way of Clairmont Road, from the intersection of Clairmont Road with the right-of-way of Meson Mill Road; rung thence Southeasterly, along a line that forms an interior angle of 99 degrees 30 minutes with the Southeasterly side of Clairmont Road, one hundred fiftythree (153.00) feet to an iron pin found; run thence Southwesterly, at an interior angle of 87 degrees 40 minutes with the preceding course, eighty-five feet (85.00) to an iron pin found; run thence Northwesterly, at an interior angle of 92 degrees 50 minutes with the preceding course, one hundred sixty four and three tenths (164.30) feet to an iron pin found on the Southeasterly side of Clairmont Road; run thence Northeasterly, along an interior angle of 79 degrees 31 minutes with the preceding course, eightyeight (88.00) feet to an iron pin found, and being the Point of Beginning. Said tract of land being known


2022002306 DEED BOOK 30032 Pg 537 Debra DeBerry **Clerk of Superior Court** DeKalb County, Georgia

as Lot 19A, of the S. T. Sutton Property, as shown per Plat thereof recorded in Plat Book 12, Page 142, in the Dekalb County, Georgia Records, which Plat is incorporated herein and made a part hereto by reference; and being improved property being known as No. 1805 Clairmont Road, according to the present system of numbering in DeKalb County, Georgia.

Less and Except therefrom that portion of the property conveyed by William F. Richards to The State Highway Department of Georgia, dated January 19, 1963, Recorded January 23, 1963 in Deed Book 1738, Page 99, in the DeKalb County, Georgia Records.

The following Warranty Deeds state that Captioned Property is located in Land Lots 102 and 103. This is erroneous information. The correct Land Lots are Land Lots 103 and 104: This is the same Property as conveyed to William G. Richards by Warranty Deed from S. T. Sutton recorded in Deed Book 819, Page 497, in the DeKalb County, Georgia Records. Also being the same property conveyed by Warranty Deed from William G. Richards to Rebecca R. Furstnow, on July 13, 1979, recorded in Deed Book 4087, Page 162, in the aforesaid records. Also being the same property conveyed by Warranty Deed from Rebecca R. Furstnow to John P. Tarlton, dated May 20, 1983, recorded in Deed Book 4768, Page 420, in the DeKalb

Parcel ID: 18-103-03-017





BLACK & VEATCH

VIRAL SOLUTIONS / Clairmont Rd. CONCEPTUAL DESIGN PACKAGE

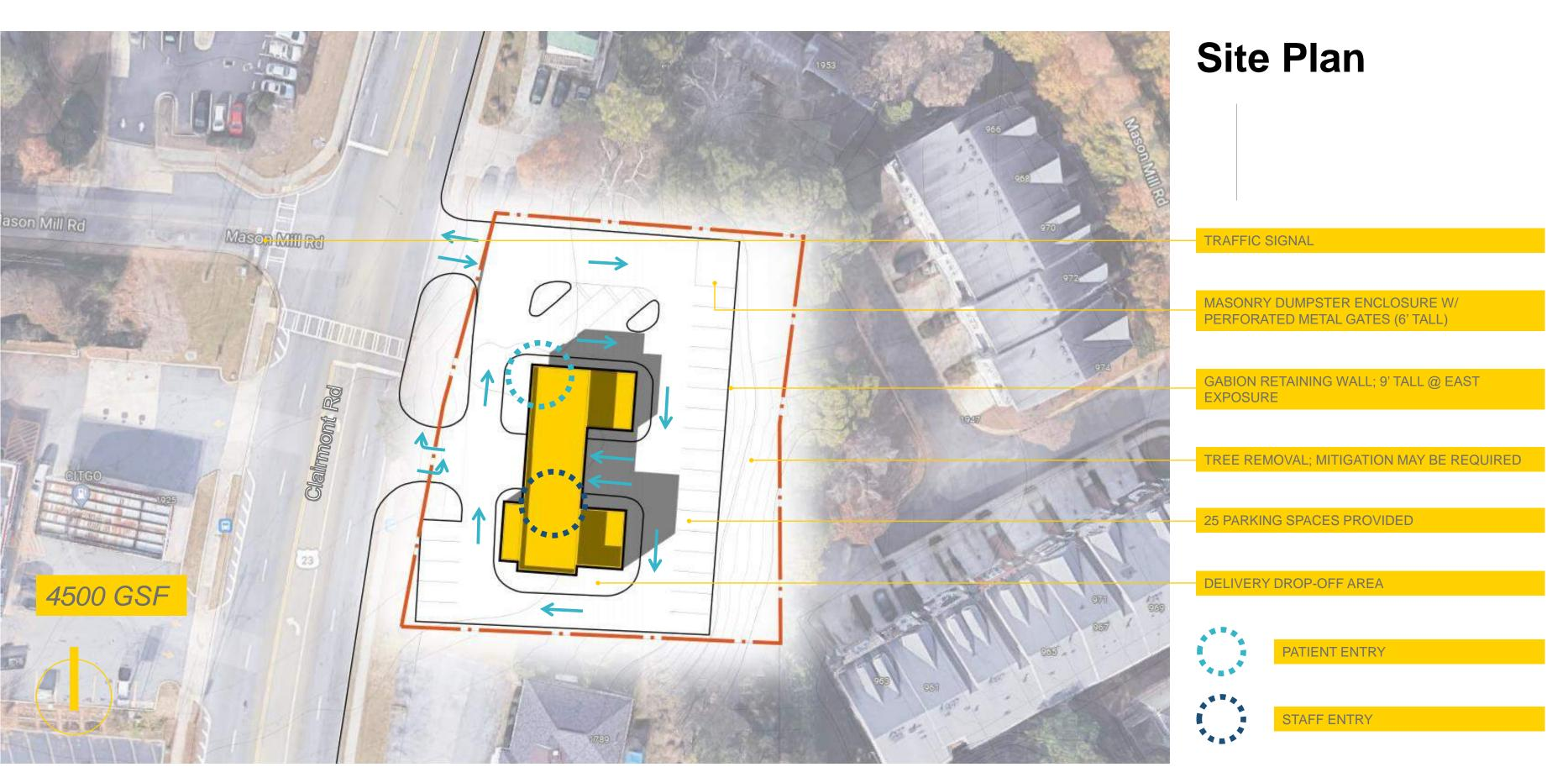


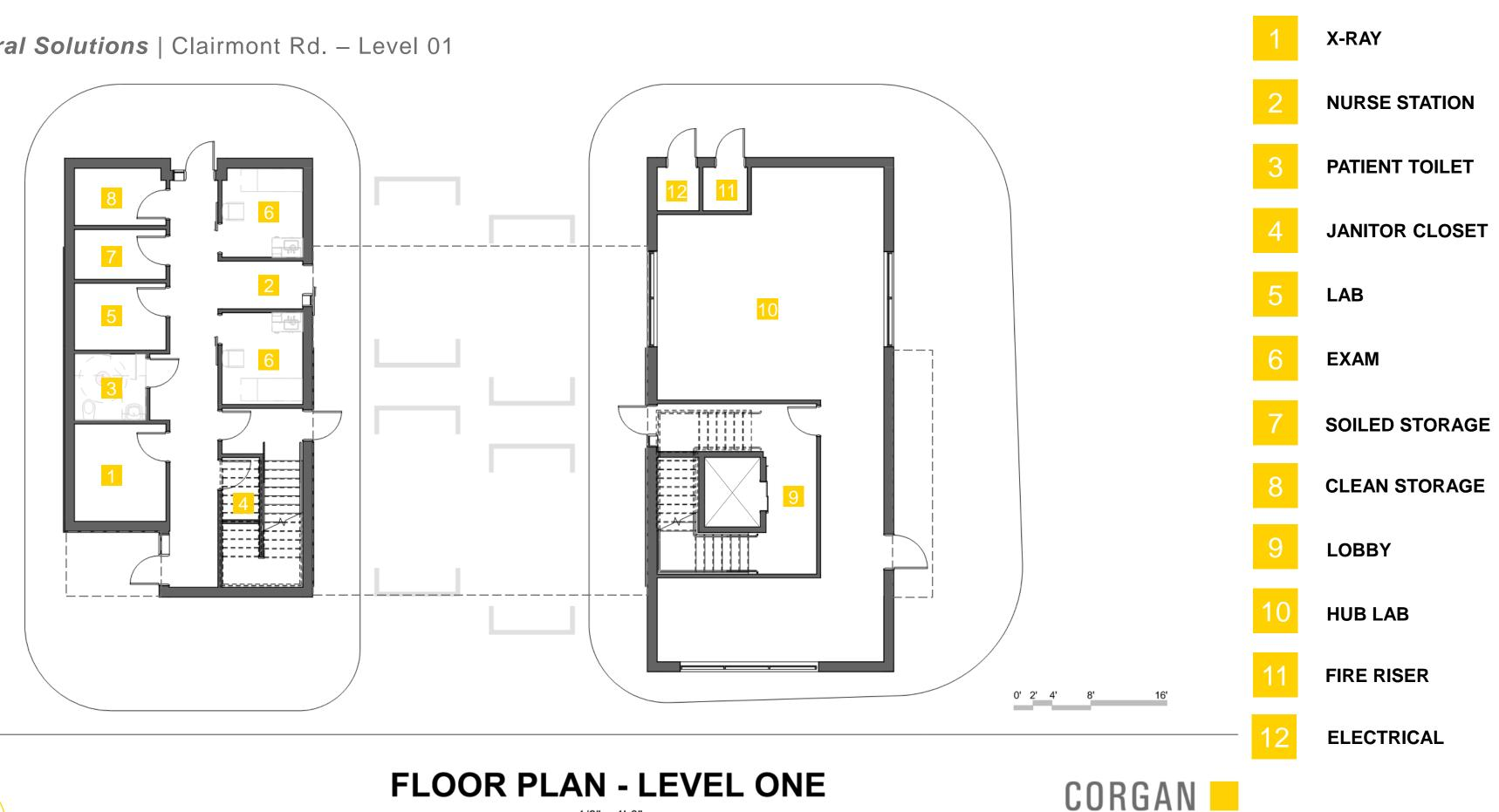




Viral Solutions | Clairmont Rd.

Viral Solutions | Clairmont Rd.





Viral Solutions | Clairmont Rd. – Level 01

FLOOR PLAN - LEVEL ONE

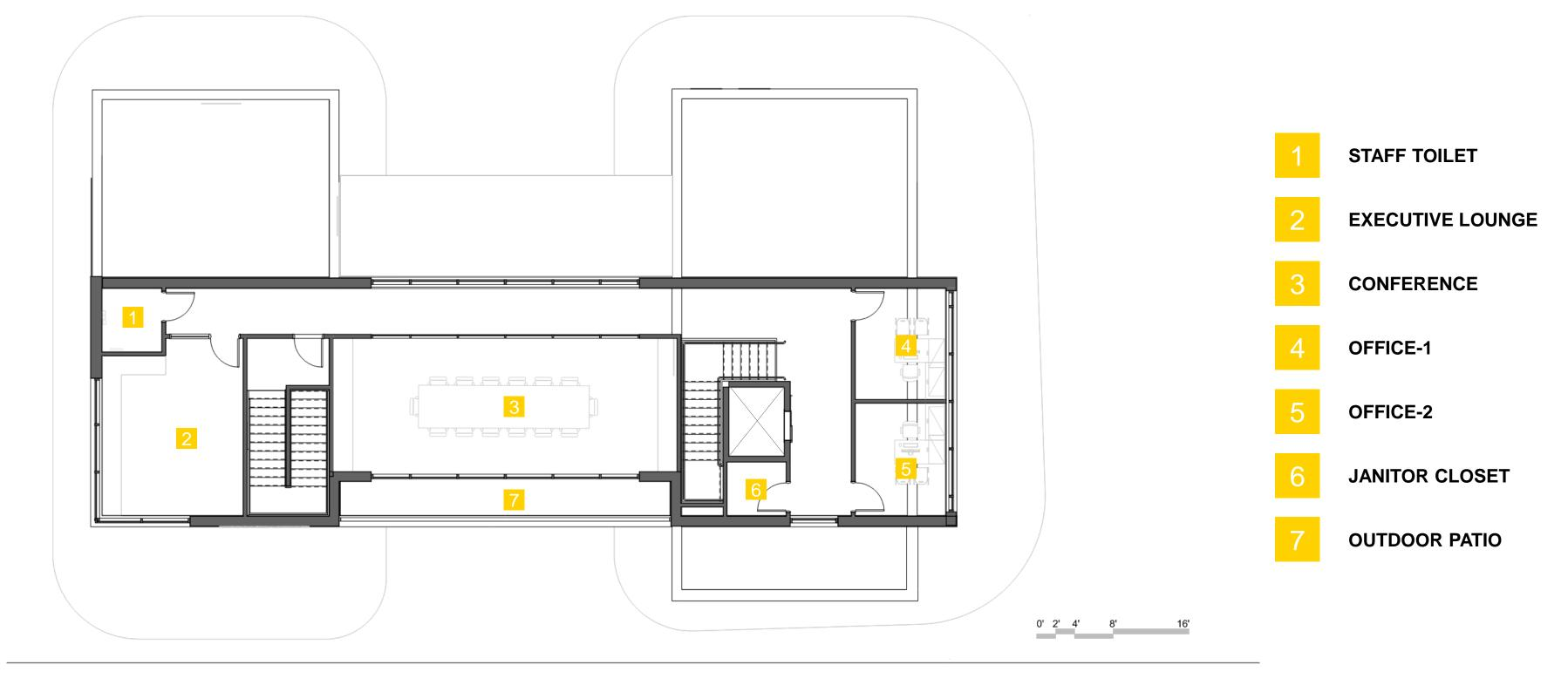


1/8" = 1'-0"



FLOOR PLAN - LEVEL TWO


1/8" = 1'-0"



Viral Solutions | Clairmont Rd. – Level 02



Viral Solutions | Clairmont Rd. – West Elevation



Vitro Solarban 67 (2) Azuria + Clear Glass

Equitone Linea LT20



COLORED GLASS



Glass with custom opaque coating on face 2 of insulated unit. Glass installed within storefront unit.

NORTH ELEVATION









404.371.2155 (o) 404.371.4556 (f) DeKalbCountyGa.gov

Chief Executive Officer Michael Thurmond **DEPARTMENT OF PLANNING & SUSTAINABILITY**

PRE-APPLICATION FORM

REZONE, SPECIAL LAND USE PERMIT, MODIFICATION, AND LAND USE (Required prior to filing application: signed copy of this form must be submitted at filing)

Rezoning: Yes _X____ No _____

Existing Zoning: O-I with zoning conditions Proposed Zoning: _NS _____ Square Footage/Number of Units:

Rezoning Request: __to allow medical office and drive-through clinic. Zoning ordinance does not have a land use category for "drive-throuh clinic", this will have to be reviewed on its merits when application submitted. NS does allow for medical office and health services clinics, and proposed NS district is one of the zoning districts that can be pursued under the Commercial Redevelopment Corridor (CRC) character area.

Land Use Plan Amendment: Yes NoX		
Existing Land Use: Proposed Land Use:	Consistent	Inconsistent
Special Land Use Permit: Yes_XNo Article Number(s) 27-		
Special Land Use Request(s)		
Major Modification:		
Existing Case Number(s):NA		
Condition(s) to be modified:		



DEPARTMENT OF PLANNING & SUSTAINABILITY

WHAT TO KNOW BEFORE YOU FILE YOUR APPLICATION

Pre-submittal Community Meeting: X Review Calendar Dates: X PC: 05/03/22 BOC:				
05/26/22 Letter of Intent:XImpact Analysis: _X Owner Authorization(s):X				
Campaign Disclosure: XZoning Conditions: _naCommunity Council Meeting:				
_04/12/22 Public Notice, Signs:X Tree Survey, Conservation: Land Disturbance				
Permit (LDP): Sketch Plat: Bldg. Permits:X Fire Inspection:X				
Business License: Lighting Plan: Tent Permit:				
Submittal Format: NO STAPLES, NO BINDERS PLEASE				
Last day to hold –pre-community digital meeting with 15 days notice to qualify for May 2022 agenda				
cycle is Feb 23 ^{rd,} 2022—applicant is holding community meeting on Feb 23				
Filing Deadline for application is Feb 24, 2022				

Review of Site Plan

Density: _na Density Bonuses: _na Mix of Uses: Open Space:X
Enhanced Open Space: XX Setbacks: front XX sides XX side corner X rear
Lot Size: XX Frontage: X Street Widths: XX Landscape Strips: X
Buffers: X Parking Lot Landscaping: X Parking - Auto: X Parking - Bicycle:
X Screening:X Streetscapes:X Sidewalks:XFencing/Walls:
Bldg. Height:X Bldg. Orientation: Bldg. Separation: Bldg. Materials: Roofs:
Fenestration:X Façade Design:X Garages:X Pedestrian Plan:X Perimeter
Landscape Strip:
Possible Variances:

Comments: _____ Zoning ordinance does not have a land use category for "drive-through clinic", this will have d:\1799 clairmont rd pre-app.docx 11/01/2018 MMA



DEPARTMENT OF PLANNING & SUSTAINABILITY

to be reviewed on its merits when application submitted. NS does allow for medical office and health services clinics, and proposed NS district is one of the zoning districts that can be pursued under the Commercial Redevelopment Corridor (CRC) character area. Planning Department will need to verify that proposed drive through clinic is a permitted land use in the proposed NS zoning. Applicant will need to apply for a Special Land Use Permit and provide justification as to how proposed rezone change is compatible with area and complies with zoning ordinance requirements including but not limited to transitional buffers, building materials, queing spaces, parking, building setback, drive-through supplemental regulations.

 Planner:_John Reid
 Date_02/17/22_____

Filing Fees

REZONING:	RE, RLG, R-100, R-85, R-75, R-60, MHP, RSM, MR-1 RNC, MR-2, HR-1, HR-2, HR-3, MU-1, MU-2, MU-3, MU-4, MU-5 OI, OD, OIT, NS, C1, C2, M, M2	\$500.00 \$750.00 \$750.00
LAND USE MAP AMENDMENT		\$500.00
SPECIAL LAND USE PERMIT		\$400.00



Notice of Rezoning Application Community Meeting

CHEN PETER C 1951 MASON MILL RD DECATUR , GA 30033

We are planning to apply for a Dekalb County Rezoning and Special Land Use Permit for

1799 & 1805 Clairmont Road to build a healthcare facility. Find out more about the project,

ask questions, and voice your opinion at the following community meeting:

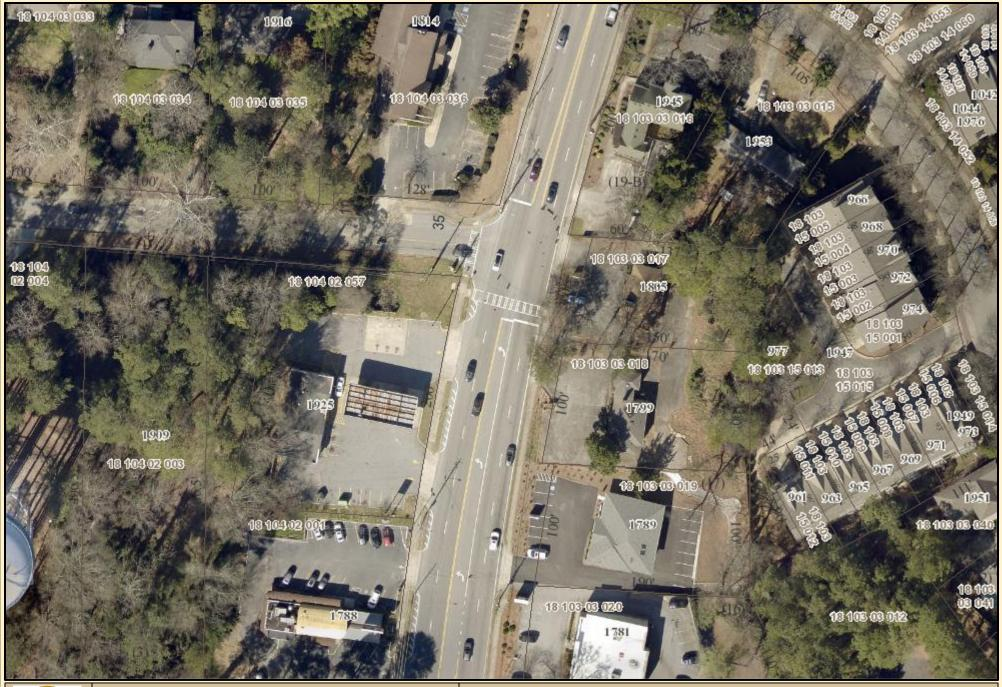
Date:	February 23, 2022
Time:	7:00pm Eastern Standard Time
Location:	Microsoft Teams meeting Join on your computer or mobile app <u>Click here to join the meeting</u> Or call in (audio only) +1 913-278-0791,,530509784# United States, Kansas City Phone Conference ID: 530 509 784# <u>Find a local number</u>

If you have any questions about the meeting, please call **913-458-2061** or e-mail **strouda@bv.com**. We look forward to seeing you there!

Sincerely,

BV Health Solutions

Meeting Summary	
Total Number of Participants	37
Meeting Title	Viral Solutions Community Meeting
Meeting Start Time	2/23/2022, 7:00 PM
Meeting End Time	2/23/2022, 8:00 PM
C C	
Full Name	Role
Shreve, Mark A.	Organizer
Tarun Bhatia	Presenter
Stroud, M. Ashley	Presenter
Ryan Jones	Presenter
Pant, Jeremiah	Presenter
Monica Miles	Presenter
Ben Lefkove (Guest)	Presenter
Bernard Coxton (Guest)	Presenter
Kevin Wood	Presenter
Jordan Gill	Presenter
Linda Tang	Presenter
lli Hidalgo-Nilsson	Attendee
Mary Hinkel (Guest)	Attendee
John Kisner (Guest)	Attendee
jacqueline desilva (Guest)	Attendee
Thom (Guest)	Attendee
Colleen Cousineau HOA Board Member (Guest)	Attendee
James Bowers (Guest)	Attendee
Thom (Guest)	Attendee
Leola Reis (Guest)	Attendee
Sally Hale (Guest)	Attendee
BARBARA ROSE (Guest)	Attendee
14049643309	Attendee
C	Attendee
14043159885	Attendee
13016138088	Attendee
14046448933	Attendee
14043128646	Attendee
Tony Miles	Attendee
14705838594	Attendee
C Lin (Guest)	Attendee
Alan L (Guest)	Attendee
elise ashpole (Guest)	Attendee
14047986104	Attendee
Fonts (Guest)	Attendee
Jennifer victor (Guest)	Attendee
Gary Knisely (Guest)	Attendee





DeKalb County GIS Disclaimer

Ν

The maps and data, contained on DeKab County's Geographic information System (GIS) are subject to constant change. While DeKab County strives to provide accurate and upbid ate information, the information is provided "as is" without warrarty, representation or guarantee of any kind as to the content, sequence, accuracy, timeliness or completeness of any of the database information is provided herein. DeKab County explicitly disclaims all representations and warrantes, including, without limitation, the implied warrantes of merchantability and fitness for a particular purpose. Inno event shall DeKab County be lable for any special, indirect, or consequential damages whatsoever resulting from loss of use, data, or profits, withether in an action of contract, negligence, or other actions, arising out of or in connection with the use of the maps and/or data herein provided. The maps and data are for illustration purposes only and should not be relied upon for any reason. The maps and data are not suitable for suite to surveying or engineering standards.











