# DeKalb County

## **DeKalb County Department of Planning & Sustainability**

# 178 Sams Street, Decatur, GA 30030

(404) 371-2155 / www.dekalbcountyga.gov/planning

### **Board of Commissioners Hearing Date: October 4, 2022**

### **STAFF ANALYSIS**

Case No.:	SLUP-22-1245857		Agenda #: N10	
Location/Address:	2336 Wesley Chapel Road		Commission Distric	t: 05 Super District: 07
Parcel ID(s):	15-131-02-009			
Request:	Special Land Use Permit to increase the size of an existing personal care home from six residents to seven residents.			
Property Owner(s):	David Foster			
Applicant/Agent:	Starleatha Denson			
Acreage:	0.47 acres			
Existing Land Use:	Residential/Institutional			
Surrounding Properties:	North: R-85 East: R-85 South: R-85 West: RSM			
Comprehensive Plan:	SUB	X Cor	nsistent	Inconsistent
		•		

**Staff Recommendation:** Withdrawal without prejudice.

The applicant received a special land use permit (SLUP) for the operation of a group, personal care home (maximum of 6 people) in 2018. She is now seeking to increase the number of permanent residents from six (6) to seven (7). A personal care home of seven (7) or more residents is classified as a "community, personal care home." Additionally, given the greater potential number of residents allowed, community, personal care homes are limited to moderate to high density residential districts, mixed-use districts, and commercial zoning districts. There is a companion rezoning from the R-85 (Residential Medium Lot-85) Zoning District to the RSM (Small Lot Residential Mix) Zoning District. The rezoning must be approved in order to consider this SLUP proposal.

The requested use is consistent with the *Comprehensive Plan* and *Zoning Ordinance*. The subject property is located in the Suburban (SUB) future land use character area, which includes assisted living and institutional uses as primary land uses (pg. 115). Additionally, the subject property has direct access to a major arterial road; is within proximity to the Wesley Chapel Town Center activity center; and it is not part of a cohesive residential subdivision. The proposal permits a use expansion of a desirable and necessary use and promotes a modest increase in residential density near an activity center with little to no significant impact on adjacent residential communities. The District 5 Community Council recommend approval of the request and no opposition has been raised thus far.

Although, the applicant does not propose any expansion of the existing building footprint, it is important to note that the subject property is served by septic tank (i.e., on-site sewage disposal system).

The County Health Department "regulations prohibit use of on-site sewage disposal systems for personal carhomes with more than six (6) clients." Upon receipt of this information, the applicant has requested a withdrawa of the application. Staff recommends withdrawal without prejudice.



NOTE: PLEASE RETURN ALL COMMENTS VIA EMAIL OR FAX TO EXPEDITE THE PROCESS TO MICHELLE ALEXANDER <a href="mmalexander@dekalbcountyga.gov">mmalexander@dekalbcountyga.gov</a> AND/OR LASONDRA HILL <a href="mailto:lahill@dekalbcountyga.gov">lahill@dekalbcountyga.gov</a>

# COMMENTS FORM: PUBLIC WORKS WATER AND SEWER

Case No.: Z-22-1245856 & SLUP-22-1245857	7
Parcel I.D. #: 15-131-02-009	
Address: 2336 Wesley Chapel Rd	
Decatur Ga 30035	
WATER:	
Size of existing water main: 8" DI	(adequate/inadequate)
Distance from property to nearest main: adjacent	
Size of line required, if inadequate: unknown	
SEWER:  Cobb Fowler Creek	
Outfall Servicing Project:  Is sewer adjacent to property: Yes ( ) No (x) If no. dist	tance to nearest line: ~175 ft. south on Wesley Chapel Rd
Water Treatment Facility: Snapfinger	() adequate ( ) inadequate
Sewage Capacity; 36 (MGPD)	Current Flow: 28.25 (MGPD)
COMMENTS:	
Will need sewer capacity approval.	

Signature:

### DEKALB COUNTY



# Board of Health

### 8/15/2022

To: Ms. Andrea Folgherait, Planning and Ms. LaShonda Hill

From: Ryan Cira, Director

Cc: Alan Gaines, Environmental Health Deputy Director

Re: Rezone Application Review

### General Comments:

DeKalb County Health Regulations prohibit use of on-site sewage disposal systems for

- multiple dwellings
- · food service establishments
- hotels and motels
- commercial laundries
- funeral homes
- schools
- nursing care facilities
- personal care homes with more than six (6) clients
- child or adult day care facilities with more than six (6) clients
- · residential facilities containing food service establishments

If proposal will use on-site sewage disposal, please contact the Land Use Section (404) 508-7900.

Any proposal, which will alter wastewater flow to an on-site sewage disposal system, must be reviewed by this office prior to construction.

This office must approve any proposed food service operation or swimming pool prior to starting construction.

Public health recommends the inclusion of sidewalks to continue a preexisting sidewalk network or begin a new sidewalk network. Sidewalks can provide safe and convenient pedestrian access to a community-oriented facility and access to adjacent facilities and neighborhoods.

For a public transportation route, there shall be a 5ft. sidewalk with a buffer between the sidewalk and the road. There shall be enough space next to sidewalk for bus shelter's concrete pad installation.

Since DeKalb County is classified as a Zone 1 radon county, this office recommends the use of radon resistant construction.

**DeKalb County Board of Health** 

# THE TO SERVE THE TO SERVE

# Board of Health

### **DeKalb County Board of Health**

404.508.7900 • www.dekalbhealth.net 8/15/2022

N.9 2022-1977 Z-22-1245856 15-131-02-009

2336 Wesley Chapel Road, Decatur, GA 30035

Amendment

- Please review general comments.
- Septic system installed on 12/22/1971. Maximum occupacy for property on septic is 6.
- DeKalb County Health Regulations prohibit use of on-site sewage disposal systems for personal care homes with more than six
   (6) clients
- Increase of clients for this project is not approved.

N.10 2022-1978 SLUP-22-1245857 15-131-02-009

2336 Wesley Chapel Road, Decatur, GA 30035

Amendment

- Please review general comments.
- DeKalb County Health Regulations prohibit use of on-site sewage disposal systems for personal care homes with more than six (6) clients.
- Increase of clients for this project is not approved.

N.11 2022-1979 Z-22-1245874 18-196-03-006, 18-196-03-008,18-196-03-010

3082 Briarcliff Road, Atlanta, GA 30329

Amendment

- Please review general comments.
- Septic system installed on several properties in the surrounding area.

all public infrastructure is within county right of way, whichever greater, an 11 foot travel lane with curb and gutter, a 6 foot sidewalk (Zoning Code) with a 4 foot bike lane (Land Development Code) OR a 10 foot shared multiuse path (preferred) located 5 feet from back of curb, Pedestrian Scale Street lighting required (Contact Street Light Engineer, Herman Fowler: <a href="hefowler@dekalbcountyga.gov">hefowler@dekalbcountyga.gov</a>). New local public streets have the following minimum requirements: Right of way dedication of 55 feet, 24 feet of pavement with curb and gutter, a 5 foot sidewalk (Zoning Code) located 6 feet from back of curb, Pedestrian Scale Street lighting required (Contact Street Light Engineer, Herman Fowler: <a href="hefowler@dekalbcountyga.gov">hefowler@dekalbcountyga.gov</a>). Please see separation of access points Land Development Code Section 14-200 (6) which applies to both sides of the street. If you are seeking a variance for anything is Code Section 14-200 from the Board of Commissioners, I suggest you do it as part of your zoning.

N8. Z-22-1245935 - Jordan Lane & Reverend D.L. Edwards Drive are classified as local streets have the following minimum requirements: Right of way dedication of 27.5 feet from centerline, 12 foot travel lane from Centerline with curb & gutter, a five foot planting strip and a 5 foot sidewalk (Zoning Code), Pedestrian Scale Street lighting required (Contact Street Light Engineer, Herman Fowler: <a href="mailto:hefowler@dekalbcountyga.gov">hefowler@dekalbcountyga.gov</a>). Developer required to pay to relocate traffic calming speed table away from proposed driveways. Driveways need to be at least 33 feet apart (edge of drive to edge of drive) from each other to fit the relocated speed table. May need to flip driveway location on corner lot to accommodate.

### N9 & N10. Z-22-1245856 & SLUP-22-1245857 - No comment.

N11. Z-22-1245874 - Clairmont Road is SR 155. GDOT review and approval needed prior to Land Development Permit. (MWilson@dot.ga.gov). Donate right of way necessary for GDOT's project at Clairmont Road project. Briarcliff Road is classified as a minor arterial. Where silent the following minimum infrastructure requirements must be met: Right of way dedication of 40 feet from centerline OR such that all public infrastructure is within county right of way, whichever greater, a 6 foot sidewalk (Zoning Code) with a 4 foot bike lane (Land Development Code) OR a 10 foot shared multiuse path (preferred) located 5 feet from back of curb, Pedestrian Scale Street lighting required (Contact Street Light Engineer, Herman Fowler: <a href="herowler@dekalbcountyga.gov">herowler@dekalbcountyga.gov</a>), 11 foot travel lanes with curb and gutter. Additional comments may be warranted after receipt of traffic study.

### N12. & N13. LP-22-1245937 & Z-22-1245875 - No comments.

N14. Z-22-1245876 - 1893, 1901 and 1909 are within the I-20 Overlay District, Tier 2. Please see the planner assigned to this district for infrastructure requirements- as the Overlay Districts trump the Zoning Code which trumps the Land Development Code. East Field Street, Glenvalley Dr & Northview Ave are classified as local streets. Improvements required on all frontages. Where the overlay district is silent the following minimum infrastructure requirements must be met: Right of way dedication of 27.5 feet from centerline, 12 foot travel lane from Centerline with curb & gutter, a five foot planting strip and a 5 foot sidewalk (Zoning Code), Pedestrian Scale Street lighting required (Contact Street Light Engineer, Herman Fowler: <a href="mailto:hefowler@dekalbcountyga.gov">hefowler@dekalbcountyga.gov</a>). Please note that the required right of way dedication may have significant impacts to your site plans. Please review.

**N15. SLUP-22-1245885** - Chamblee Tucker Road is classified a minor arterial. The following minimum infrastructure requirements must be met: Right of way dedication of 40 feet from centerline OR such that all public infrastructure is within county right of way, whichever greater, a 6 foot sidewalk (Zoning Code)



The following areas below may warrant comments from the Development Division. Please respond accordingly as the issues relate to the proposed request and the site plan enclosed as it relates to Chapter 14. You may address applicable disciplines.

#### **DEVELOPMENT ANALYSIS:**

#### • Storm Water Management

Compliance with the Georgia Stormwater Management Manual, DeKalb County Code of Ordinances 14-40 for Stormwater Management and 14-42 for Storm Water Quality Control (sections have been amended recently; please request the amended chapter), to include Runoff Reduction Volume where applicable is required as a condition of land development permit approval. Use Volume Three of the G.S.M.M. for best maintenance practices. Use the NOAA Atlas 14 Point Precipitation Data set specific to the site. Recommend Low Impact Development features/ Green Infrastructure be included in the proposed site design to protect as much as practicable the statewaters and special flood hazard areas.

### • Flood Hazard Area/Wetlands

The presence of FEMA Flood Hazard Area was not indicated in the County G.I.S. mapping records for the site; and should be noted in the plans at the time of any land development permit application. Encroachment of flood hazard areas require compliance with Article IV of Chapter 14 and FEMA floodplain regulations

### • Landscaping/Tree Preservation

Landscaping and tree preservation plans for any building, or parking lot must comply with DeKalb County Code of Ordinances 14-39 as well as Chapter 27 Article 5 and are subject to approval from the County Arborist.

### • Tributary Buffer

State water buffer was not reflected in the G.I.S. records for the site. Typical state waters buffer have a 75' undisturbed stream buffer and land development within the undisturbed creek buffer is prohibited without a variance per DeKalb County Code of Ordinances 14-44.1.





NOTE: PLEASE RETURN ALL COMMENTS VIA EMAIL OR FAX TO EXPEDITE THE PROCESS TO MADOLYN SPANN MISPANNA DEKALBCOUNTYGA.GOV OR JOHN REID JREID@DEKALBCOUNTYGA.GOV

# COMMENTS FORM: PUBLIC WORKS TRAFFIC ENGINEERING

Deca	tue, 64 30035 Adjacent R	adway (s):	
		<u> </u>	
	(classification)	(classification)	
	Capacity (TPD)  Latest Count (TPD)  Hourly Capacity (VPH)  Peak Hour. Volume (VPH)  Existing number of traffic lanes  Existing right of way width	Capacity (TPD)  Latest Count (TPD)  Hourly Capacity (VPH)  Peak Hour. Volume (VPH)  Existing number of traffic lanes  Existing right of way width	
according to studio enerate an averag actor. Based on the eith approximately	e of fifteen (15) vehicle trip end (VTE) per 1, 06 e above formula, thesquare foot place peak hour vehicle trip ends.	Proposed number of traffic lanes Proposed right of way width ement.  's (ITE) 6/7 <sup>TH</sup> Edition (whichever is applicable), churche 0 square feet of floor area, with an eight (8%) percent pe of worship building would generate vehicle trip e	peak hou p ends,
eccording to studio enerate an averag actor. Based on the lith approximately ingle Family resid eak hour factor. I maximum of ehicle trip end, an	Proposed right of way width	Proposed number of traffic lanes Proposed right of way width ement.  's (ITE) 6/7 <sup>TH</sup> Edition (whichever is applicable), churche 0 square feet of floor area, with an eight (8%) percent no	peak hou p ends, percent ch allows
according to studio enerate an averag actor. Based on the lith approximately ingle Family resid eak hour factor. I maximum of ehicle trip end, an	Proposed right of way width	Proposed number of traffic lanes Proposed right of way width ement.  It (ITE) 6/7 <sup>TH</sup> Edition (whichever is applicable), churched square feet of floor area, with an eight (8%) percent performed for worship building would generate vehicle trip to vehicle trip to vehicle trip to vehicle family Residential) District designation which exercise is approximately acres in land area, fracted with residential development of the parcel.	peak hou p ends, percent ch allows
according to studio enerate an averag actor. Based on the oth approximately ingle Family resid eak hour factor. I maximum of ehicle trip end, an	Proposed right of way width	Proposed number of traffic lanes Proposed right of way width ement.  It (ITE) 6/7 <sup>TH</sup> Edition (whichever is applicable), churched square feet of floor area, with an eight (8%) percent performed for worship building would generate vehicle trip to vehicle trip to vehicle trip to vehicle family Residential) District designation which exercise is approximately acres in land area, fracted with residential development of the parcel.	peak hou p ends, percent ch allows
according to studio enerate an averag actor. Based on the oth approximately ingle Family resid eak hour factor. I maximum of ehicle trip end, an	Proposed right of way width	Proposed number of traffic lanes Proposed right of way width ement.  It (ITE) 6/7 <sup>TH</sup> Edition (whichever is applicable), churched square feet of floor area, with an eight (8%) percent performed for worship building would generate vehicle trip to vehicle trip to vehicle trip to vehicle family Residential) District designation which exercise is approximately acres in land area, fracted with residential development of the parcel.	peak hou p ends, percent ch allows





NOTE: PLEASE RETURN ALL COMMENTS VIA EMAIL OR FAX TO EXPEDITE THE PROCESS TO MADOLYN SPANN MSPANN@DEKALBCOUNTYGA.GOV OR JOHN REID JREID@DEKALBCOUNTYGA.GOV

# COMMENTS FORM: PUBLIC WORKS TRAFFIC ENGINEERING

(classification)
(TPD)
unt (TPD)apacity (VPH)
ır. Volume (VPH)
number of traffic lanes right of way width
number of traffic lanes
right of way width
dition (whichever is applicable), churches floor area, with an eight (8%) percent peak hou ling would generate vehicle trip ends,  y per dwelling unit, with a ten (10%) percent ly Residential) District designation which allows ximately acres in land area, daily lential development of the parcel.
blem That
2

Signature: Jerry White



## **DEPARTMENT OF PLANNING & SUSTAINABILITY**

# Rezoning Application to Amend the Official Zoning Map of DeKalb County, Georgia

Date Received:	Application No: <u>Z-22-1245856</u>
Applicant Name: Startatha D  Applicant E-Mail Address: Stardenson  Applicant Mailing Address: 338 We  DCCALW, Ta 30035  Applicant Daytime Phone: 401-484-	nas hua MN. MM
Owner Name:  Owner Mailing Address: 2334 Wes  Owner Daytime Phone: 404-830-	ne owner, attach list of owners.  Hey Chapel Rd Decatur, Gau  -4432  30935
Address of Subject Property: 3330 U DCCG+UV, GQ 30035  Parcel ID#: 15-131-02-009  Acreage:	Destey, Clupet Rd 15-131-02-00 Commission District: 5 = 7
Proposed Zoning District:	<u></u>
Present Land Use Designation:	<u>B</u>
Proposed Land Use Designation (if applicable):	



4/20/22 11 AM

404.371.2155 (a) 404.371.4556 (f) DeKalbCountyGa.gov Clark Harrison Building 330 W. Ponce de Leon Ave Decatur, GA 30030

Chief Executive Officer
Michael Thurmond

DEPARTMENT OF PLANNING & SUSTAINABILITY

Director

Andrew A. Baker, AICP

# PRE-APPLICATION FORM REZONE, SPECIAL LAND USE PERMIT, MODIFICATION, AND LAND USE (Required prior to filing application: signed copy of this form must be submitted at filing)

404.371.2155 (o) 404.371.4556 (f) D±KalbCountyGa.gov

Clark Harrison Building 330 W. Ponce de Leon Ave Decatur, GA 30030

# DEPARTMENT OF PLANNING & SUSTAINABILITY

WHAT TO KNOW BEFORE YOU FILE YOUR APPLICATION
Pre-submittal Community Meeting: Review Calendar Dates: PC: BOC: PC:
Letter of Intent:Impact Analysis:Owner Authorization(s):Campaign Disclosure:
Zoning Conditions: Community Council Meeting: Public Notice, Signs:
Tree Survey, Conservation: Land Disturbance Permit (LDP): Sketch Plat:
Bldg. Permits: Fire Inspection: Business License: State License:
Lighting Plan: Tent Permit: Submittal Format: NO STAPLES, NO BINDERS PLEASE
Density: Density Bonuses: Mix of Uses: Open Space: Enhanced
Density: Density Bonuses: Mix of Uses: Open Space: Enhanced
Open Space: Setbacks: front sides side corner rear Lot Size:
Frontage: Street Widths: Landscape Strips: Buffers:
Parking Lot Landscaping: Parking - Auto: Parking - Bicycle: Screening:
Streetscapes: Sidewalks:Fencing/Walls: Bldg. Height: Bldg.
Orientation: Bldg. Separation: Bldg. Materials: Roofs: Fenestration:
Façade Design: Garages: Pedestrian Plan: Perimeter Landscape Strip:
Façade Design: Garages: Pedestrian Plan: Perimeter Landscape Strip: Possible Variances:
Possible Variances:
Possible Variances:
Possible Variances:
Comments:  2018 SLUP for PCH for 6 Wesidents (3WP-18-1235193)
Possible Variances:
Comments:  2018 SLUP for PCH for 6 Wesidents (3WP-18-1235193)
Possible Variances:  Comments:  2018 SLUP for PCH for 6 Wesidents (SLUP-18-1235193)  Planner:  Planner:  Planner:  Planner:  Planner:  Planner:  REZONING: RE, RLG, R-100, R-85, R-75, R-60, MHP, RSM, MR-1  \$500.00
Comments:
Comments:
Comments:

Heart to Heart Personal Care 2336 Wesley Chapel Rd Decatur, GA 30035

May 6, 2022

Dear Property Owner:

We would like to invite you to join our Zoom Video Meeting Sunday May 29, 2022 from 9:00am – 10:00am to discuss a proposed SLUP and Rezoning for the property located at 2336 Wesley Chapel rd, Decatur, Georgia 30035. Heart to Heart Personal Care is seeking to change conditions for the property to allow for an increase of 1 additional resident.

Below are the meeting instructions. There are multiple ways for you to join the meeting, including via your computer, tablet, or cell phone, with or without video. If you are unable to make it, but would like to learn please email <a href="mailto:heartpch@gmail.com">heartpch@gmail.com</a> and we'll send you a summary of the meeting.

Heart to Heart Personal Care is inviting you to a Zoom meeting.

Topic: SLUP and Rezoning

Time: May 29, 2022 09:00 AM Eastern Time (US and Canada)

Join Zoom Meeting

https://otago.zoom.us/join

Meeting ID: 726 9665 5738

Passcode: pSx231

Sincerely, Star Denson

### Zoom Step by Step Instructions

Go to <a href="https://otago.zoom.us/join">https://otago.zoom.us/join</a> and Enter the Meeting ID that you have been provided with in the appropriate field and click "Join" (the meeting ID will be a 9 digit or 10 digit number)

### If joining from a mobile Device

If you are joining from a mobile device (Android smartphone/tablet, Apple iPhone/iPad) then it will simply prompt you to download the Zoom Cloud Meeting app from the App/Play Store.

### If joining from a computer

When entering a Zoom meeting for the first time from a computer you may need to download a small application file. This process is easy to complete on all commonly used browsers. Google Chrome should automatically download the file.

Just before entering the meeting you will be prompted to enter a display name. This name is simply to identify you in the meeting.

### Join Audio via Computer

You will then be prompted how you wish to join your audio. If you wish to join audio via the telephone, follow the instructions further down, otherwise simply select Join Computer by Audio

### Join Audio via Telephone

Dial in as using the number provided, however after entering the Meeting ID, you will be prompted to enter your Participant ID/Password. Simply enter this number followed by # and the video audio will then be synchronized.

### Raising Your Hand

As the non-speaker if you wish to ask a question or make a point during the meeting it's good protocol to use the "Raise Hand" facility.

If the tool bar is not showing at the bottom of the Zoom window, place your cursor over the Zoom window so it appears and select the "Participants" icon.

A window listing other participants will appear, there is also a "Raise Hand" icon, click the icon to make it known to the Host that you would like to raise your hand.

If you wish to lower your hand, click the "Lower Hand" icon that will have replaced the "Raise Hand" icon

### **Leave Meeting**

To leave a meeting from Zoom on your desktop, select "End Meeting" then "Leave Meeting."

# **SIGN-IN SHEET**

NAME	ADDRESS OR AFFILIATION	PHONE#	EMAIL
V			
			4-34
			٨
		JIW	

Heart to Heart Personal Care 2336 Wesley Chapel rd Decatur, Ga 30035



To Whom It May Concern:

Heart to Heart Personal Care is a licensed Personal Care Home located at 2336 Wesley Chapel rd Decatur, Georgia 30035. This property is located in an R-85 (Residential Medium Lot 85) single-family residential neighborhood. We are applying for Special Land Use Permit and rezoning to RSM (Residential Small Lot Mix). The property was approved by BOC for 6 resident in 2018. Heart to Heart is currently licensed for 6 residents and we would like to increase the capacity to 1 additional resident. We are a small residential personal care home that provides care to elderly and disabled adults that requiring more personalized attention. Also for those residents who would thrive best in a small home setting and would like to live in the community close to family and friends.

The residents live at the home and it's operated 24-hours, 7 days per week (Although, we are a twenty-four (24) hour seven (7) day care provider, we enforce all zoning district regulations specific to hours of daily operation). I live at the home and I'm the primary caregiver. We have one PRN (as needed) caregiver who comes in to help out with residents. A registered nurse comes in approximately twice per month.

We currently have 4 bedrooms for residents (2 single private room, 1 double semi-private bedroom and 1 triple semi-private bedroom) and 3 full bathrooms in the home. Adequate parking is provided in the driveway. For floor area, height of building, etc. please see attached floor plan.

Sincerely, Starleatha Denson

Providing Care From The Heart

Heart to Heart Personal Care 2336 Wesley Chapel rd Decatur, Georgia 30035



### **IMPACT ANALYSIS**

A. Whether the zoning proposal is in conformity with the policy and intent of the ComprehensivePlan.

The proposal is consistent with the following policy of the 2035 comprehensive plan: Increase the availability of special needs housing to meet the growing population.

B. Whether the zoning proposal will permit a use that is suitable in view of the use and development of adjacent and nearby properties.

The personal care home will continue to function as a residence and as such will be compatible with the other residence on Wesley Chapel and in the surrounding area.

C. Whether the property to be affected by the zoning proposal has a reasonable economic use as currently zoned.

There are no affect by the zoning proposal. The subject property is a residential personal care home with current zoning and will continue to function as a residential personal care home.

D. Whether the zoning proposal will adversely affect the existing use of usability of adjacent or nearby properties.

The location is and will remain a residential property and is consistent with adjacent properties. Therefore zoning proposal will not adversely affect adjacent or nearby properties.

E. Whether there are other existing or changing conditions affecting the use and development of the property which give supporting grounds for either approval or disapproval of the zoning proposal.

There are no known existing zoning conditions on the property.

F. Whether the zoning proposal will adversely affect historic building, sites, districts, or archaeological resources.

There are no historical buildings, sites, districts, or archaeological resource are located on the property or in the surrounding area.

G. Whether the zoning proposal will result in a use which will or could cause excessive or burdensome use of existing streets, transportation facilities, utilities, or schools. An increase of one additional resident will not cause excessive or burdensome use of existing streets, transportation facilities, utilities, or schools.

H. Whether the zoning proposal adversely impacts the environment or surrounding natural resources.

The zoning proposal has no known adverse impacts to any identified environmental resource.

Providing Care From The Heart

### TO WHOM IT MAY CONCERN

Date: 5/4/2022

I David Foster hereby give total authorization to Ms. Starleatha Denson to utilize my property at 2336

Wesley Chapel Road in Decatur GA 30035. The Property will be used for home health, personal care or a group home. Any inquiry regarding this property, contact me at (404) 820-4432 or (404) 538 -8523.

Thank you for your cooperation.

**DAVID FOSTER** 

Y) P

Personally Known

Produced Identification

Type and # of ID

(Seal)

KENDALL GREY
NOTARY PUBLIC
GWINNett County
State of Georgia
My Samm. Expires Aug. 26, 2022

KFNINAH GOOD

(Name of Notary Typed, Stamped or Printed)

Notary Public, State of Georgia



### **DEPARTMENT OF PLANNING & SUSTAINABILITY**

## **DISCLOSURE OF CAMPAIGN CONTRIBUTION**

In accordance with the Conflict of Interest in Zoning Act, OCGA Chapter 36-67A, the following questions <u>must</u> be answered.
Have you, the applicant, made \$250.00 or more in campaign contribution to a local government official within two years immediately preceding the filling of this application?
Yes No*
If the answer is yes, you must file a disclosure report with the governing authority of DeKalb County showing:
The name and official position of the local government official to whom the campaign contribution was made.
<ol> <li>The dollar amount and description of each campaign contribution made during the two years immediately preceding the filing of this application and the date of each such contribution.</li> </ol>
The disclosure must be filed within 10 days after the application is first filed and must be submitted to the C.E.O. <u>and</u> to the Board of Commissioners of DeKalb County, 1300 Commerce Drive, Decatur, GA 30030.
S. Queson 5/6/3026
Notary Signature of Applicant /Date
Check one: Owner Agent_V
Expiration Date/ Seal
Expiration date/ Jeal

\*Notary seal not needed if answer is "no".



#### Plan Description:

Existing conditions survey for a personal care facility.

#### **General Notes:**

Building Suite Total Square Footage: Building Construction Type: Building Height & Stories: Floor Level: Occupancy Classification: Occupancy Load: 1,510/200= Sprinklered: 1,510 IV-B 8'5" 1st and Basement Residential (R4) Plumbing Fixture Calculation: Total Occupancy: 8

Total Occupancy; 8 8/2 Men: 4 occupants Women; 4 occupants Water Closels for men: 1 Laviatories for men; 1 Laviatories for women; 1 Laviatories for women; 1 Drinking Fourtain; 1 Sedden Sink; 1

#### **General Contractor Notes:**

G001; Cover Sheet & General Notes

A101: Existing/Proposed First Floor Plan A102: Existing/Proposed Basement Plan

A103: Life Safety Plan-First Floor

A104: Life Safety Plan-Basement

-All Dimensions are from Substrate,

-Do Not Scale Drawings

-All Work Shall Comply with State, Federal and Local Codes.

-All Necessary Licenses and Permits Shall be Obtained by the Contractor Unless Previously Obtained by the Owner.

-All Work Shall be Performed in a Finished Workmanlike Manner to the Entire Satisfaction of the Owner, and in Accordance with the Contract Drawings.

 -Any Wood in Contact with Concrete, Masonary or Soil, Shall be Pressure Treated.
 -All Pipes, Duct, etc., in Finish Areas Shall be Contained within Walls or Furring Unless otherwise Noted.

-Where Connections are not shown on the Drawings, Comply with Nating Schedule in the Building Code.

### Codes:

Index:

The Georgia State Minimum Standard Codes:

- International Building Code, 2012 Edition with 2014 & 2015 Georgia State Amendments

- International Mechanical Code, 2012 Edition with 2014 & 2015 Georgia State Amendments

- International Plumbing Code, 2012 Edition with 2014 & 2015 Georgia State Amendments, and IPC Appendix F

- International Fuel Gas Code, 2012 Edition with 2014 & 2015 Georgia State Amendments

- International Fire Code, 2012 Edition with 2014 & 2015 Georgia State Amendments

- NFPA National Electrical Code, 2017 Edition

- International Energy Conservation Code, 2009 Edition with 2011 & 2012 Georgia State Amendments

- International Existing Building Code, 2012 Edition with 2015 Georgia State Amendments

- International Residential Code for One & Two Family Dwellings, 2012 Edition with 2014 & 2015 Georgia State Amendments, and IRC Appendix F

- NFPA 101, Life Safety Code, Edition 2012 with 2014 & 2015 Georgia State Amendments



Site Map:



[ Tenued For Construction 04/04/2019]



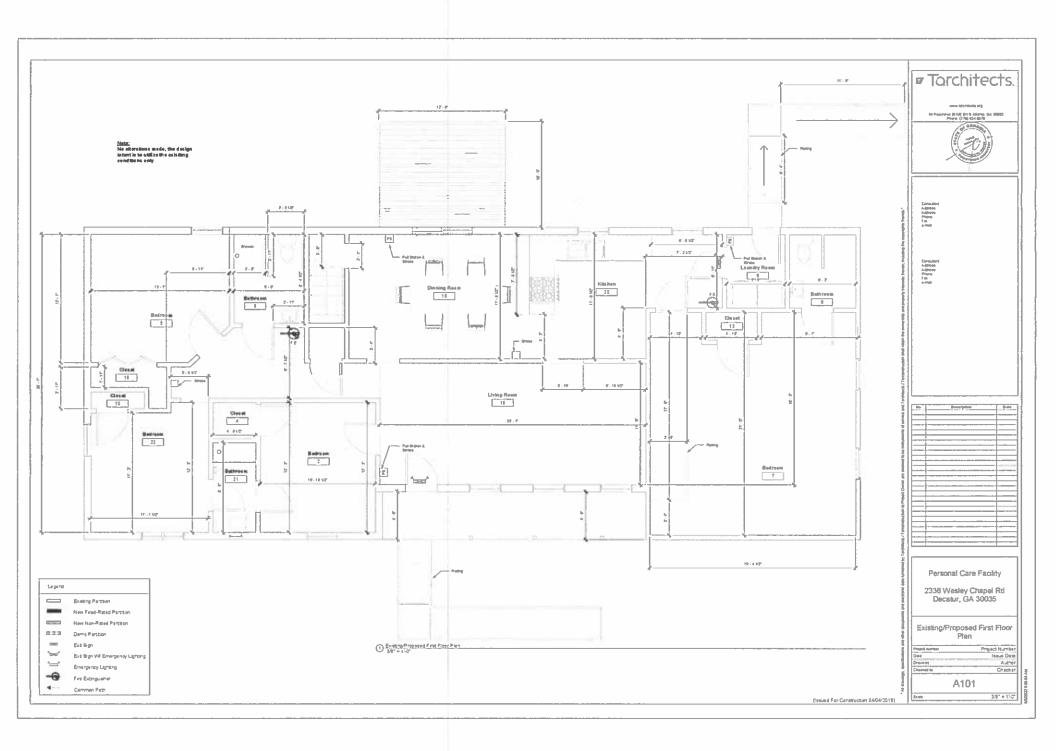


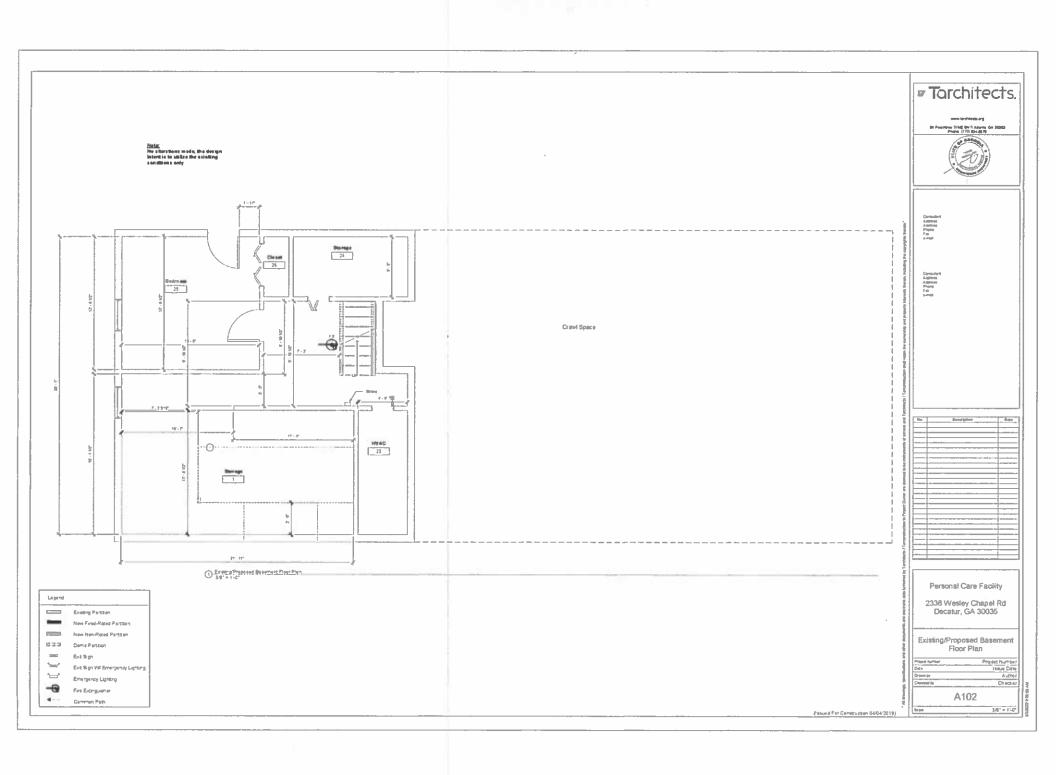
14 Feathers Striff Strift Allertin GA 20203 Flores (773) 414-8171 Personal Care Facility 2336 Wesley Chapel Rd Decatur, GA 30035

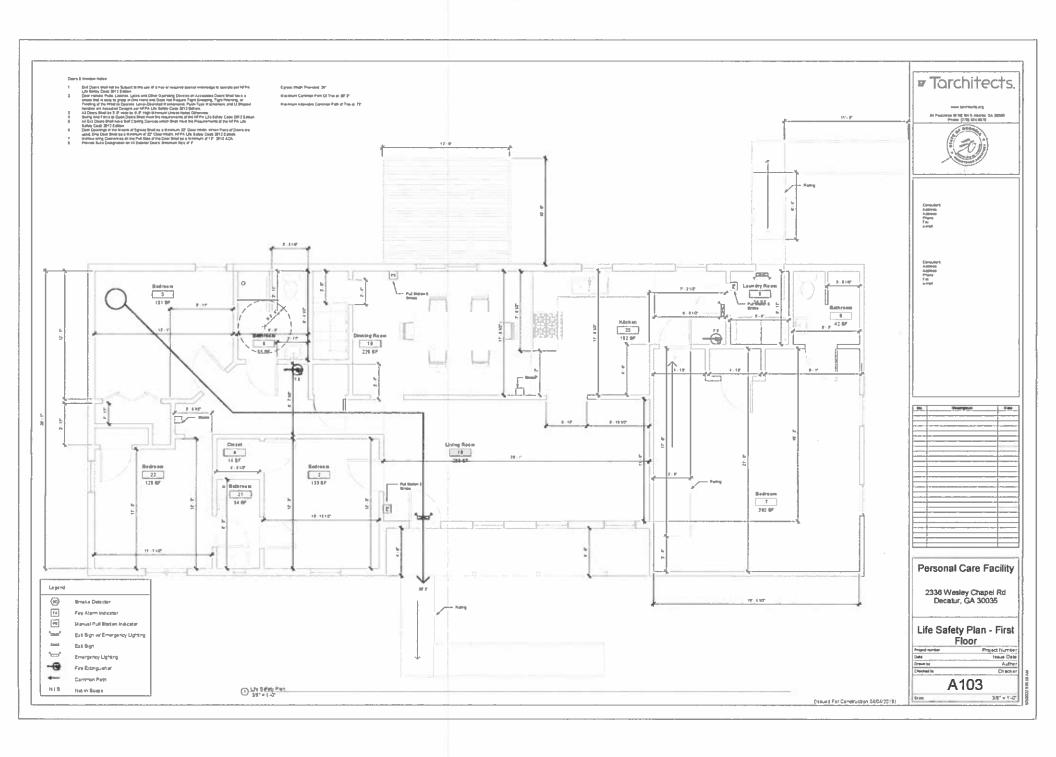
94	Denniples .	Det :
100		
		· ·

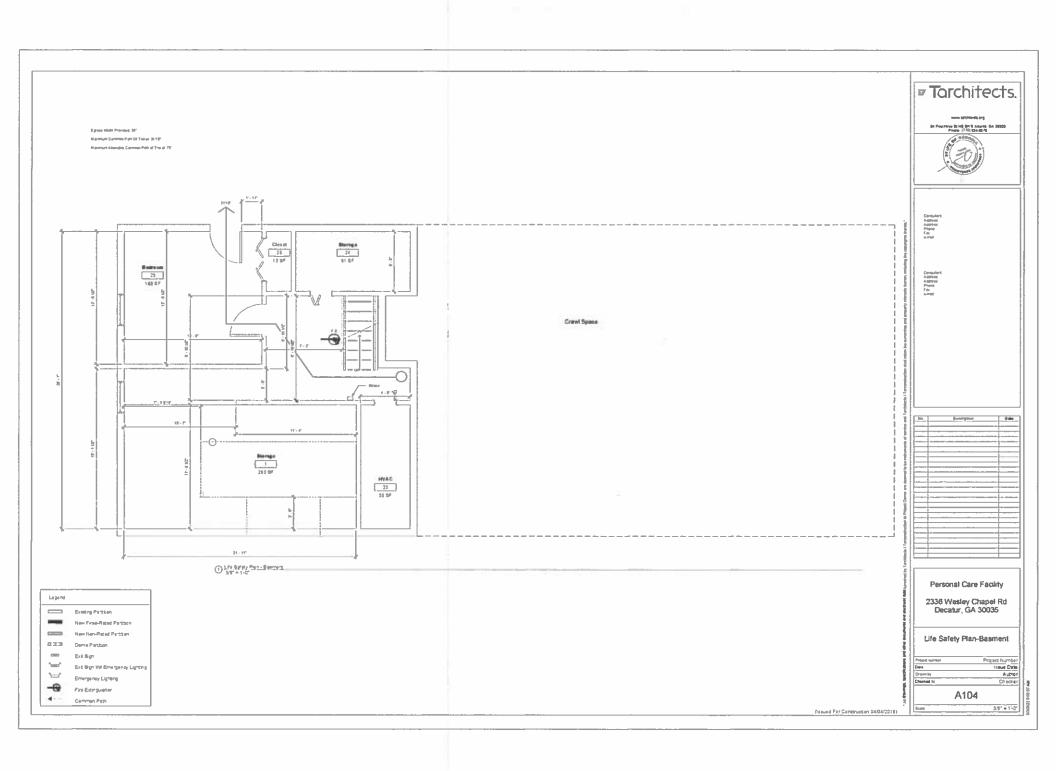
Cover Sheet & General Notes			
Print street	Papet lumer		
Des	Make Data	G001	
Show by	Author	Contra	
Checked by	Dece	Scale	

\$3/2822 9 ID 87 As









# EXHIBIT "A" LEGAL DESCRIPTION OF PROPERTY

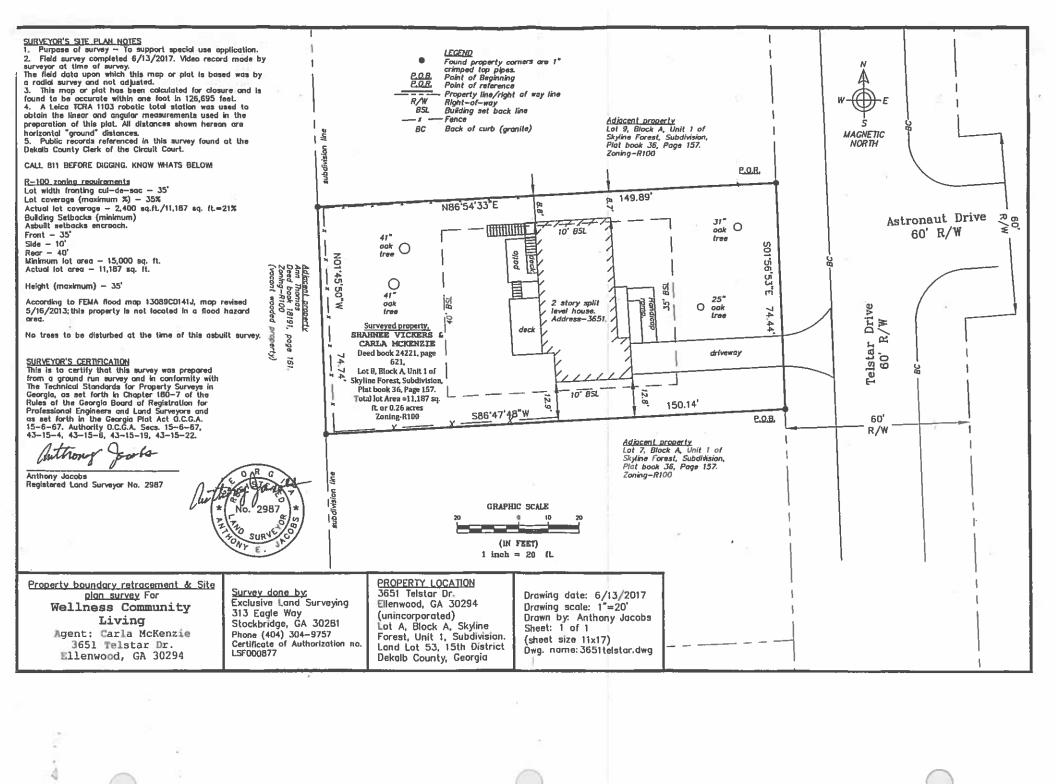
All that tract or parcel of land lying and being in Land Lot 131 of the 15<sup>th</sup> District of DeKalb County, Georgia and being more particularly described as follows:

Beginning at an iron pin on the easterly side of Wesley Chapel Road, four hundred sixty eight (468) feet northerly from the corner formed by the intersection of the easterly side of Wesley Chapel Road with the northerly side of South Hairston Road; said point of beginning also being at the northwest corner of Lot 13, Block A, property now or formerly owned by C. M. Ralston; running thence easterly along the northerly line of said Lot 13, Block "A", said Ralston property, that forms an interior angle of 90 degrees with the easterly side of Westerly Chapel Road, one hundred seventy seven (177) feet to an iron pin; running thence northerly at an interior angle of 91 degrees with the preceding course, ninety eight (98) feet to an iron pin and Lot 1, Block "E", Riverwood Subdivision, Unit #2; running thence northwesterly along the southwesterly line of said Lot 1 at an interior angle of 100 degrees with the preceding course, one hundred seventy and four tenths (170.4) feet to an iron pin and the southeasterly side of Wesley Chapel Road; running thence southwesterly along the southeasterly and easterly side of Wesley Chapel Road, one hundred thirty three (133) feet to the point of beginning; being improved property known as no. 2336 Wesley Chapel Road, according to the current system of numbering houses in DeKalb County, Georgia, and more particularly shown on survey prepared by A. S. Giometti Assoc., Inc., dated June 8, 1972.

Res 02/99

David Foster 0896931872

197.







0 0.0075 0.015 0.03 0.045 0.06 mi

Date Printed: 7/21/2022



The maps and data, contained on DeKab County's Geographic Information System (GIS) are subject to constant change. While DeKab County strives to provide accurate and up-brate information, the information is provided "as is" without warranty, representation or guarantee of any kind as to the content, sequence, accuracy, timeliness or completeness of any of the database information provided herein. DeKab County explicitly disclaims all representations and warrantes, including, without limitation, the implied warrantes of merchantability and fitness for a particular purpose. Inno event shall DeKab County be lable for any special, indirect, or consequential damages what soever resulting from loss of use, data, or profits, whether in an action of contract, negligence, or other actions, arising out of or in connection with the use of the maps and/or data herein provided. The maps and data are for illustration purposes only and should not be relied upon for any reason. The maps and data are not suitable for site-specific decision-making nor should it be construed or used as a legal description. The areas depicted by maps and data are approximate, and are not necessarily accurate to surveying reingineering standards.

