# DeKalb County

### **DeKalb County Department of Planning & Sustainability**

# 330 Ponce De Leon Avenue, Suite 300 Decatur, GA 30030

(404) 371-2155 / www.dekalbcountyga.gov/planning

Planning Commission Hearing Date: January 4, 2022 Board of Commissioners Hearing Date: January 27, 2022

### **STAFF ANALYSIS**

Case No.:	Z-22-1245331		Agenda #: N8
Location/Address:	4994 Rockbridge Road, Stone N	lountain, GA	Commission District: 4 Super District: 7
Parcel ID(s):	18 039 03 027; 18 039 03 029; 18 044; 18 039 03 110; 18 039 03 1	•	18 039 03 040; 18 039 03 041; 18 039 03
Request:			Medium Lot-100) to RSM (Small Lot of a single-family, detached residential
Property Owner(s):	Jessica Purdue, Hicks Investment Paul Bioust	Corporation,	Raymond and Denise Hicks, Fred Bioust, &
Applicant/Agent:	Kyle Williams		
Acreage:	40		
Surrounding Properties:	Surrounding properties to the e occupied by single-family, detacl		th, and north are zoned R-100 and are
Comprehensive Plan:	SUB (Suburban)	X	Consistent Inconsistent
Proposed Density: 4.03	units/acre	Existing Dens	sity: N.A.
Proposed Units: 161 sin	gle-family, detached units	Existing Units	s: None
Proposed Lot Coverage:	NA	Existing Lot C	Coverage: N.A.

**Zoning History:** Based on DeKalb County records, it appears that the R-100 zoning of the property has not changed since adoption of the first *Zoning Ordinance* and map in 1956.

#### **SITE AND PROJECT ANALYSIS**

The subject property comprises 40 acres on the north side of Rockbridge Road, the east terminus of Pepperwood Drive, and the east terminus of Hickory Hills drive, approximately 595 feet west of Sheppard Road Stone Mountain, Georgia. The site contains vacant land and is heavily wooded. The site slopes moderately upward from Rockbridge Road, then falls steeply in the middle of the site, and then rises moderately to the northern boundary of the site. The site currently has an abundance of mature trees and vegetation. A stream buffer traverses the middle of the site from northwest to southeast. The concept plan submitted by the applicant indicates there will be two subdivisions which will have a total of 161 lots at a density of 4.03 units per acre. The proposed subdivision on the south end of the site will have two access points onto Rockbridge Road, a two-lane Minor Arterial road with curb and gutter and no sidewalks. The other subdivision on the north side will have one access to Hickory Hills Drive, a local residential road with curb, gutter, and sidewalks. The subdivisions will incorporate 5,000 square foot lots, 12% open space, and common areas within the stream buffer and along the northwest property boundary. A detention pond is proposed adjacent to the stream buffer in the middle of the project site.

The RSM Zoning District allows a base maximum density of four (4) units per acre, with a maximum density up to eight (8) units per acre if certain community enhancements are provided. Since the proposed density is slightly above four (4) units per acre (4.03 units per acre proposed), a density bonus would be required. However, the plan does not provide any density bonuses and therefore, does not comply with the density requirements.

<u>Supplemental Requirements:</u> There are no supplemental regulations in the *Zoning Ordinance* for single-family conventional detached lots.

### **Compliance with District Standards:**

STANDARD	RSM REQUIREMENT	EXISTING/PROPOSED	COMPLIANCE
MAX DENSITY	4-8 units per acre (Densities above 4 units per acre require provision of density bonuses).	4.05 units per acre.	No. Densities above 4 units per acre require density bonuses. No density bonuses have been proposed.
LOT AREA	5,000 s.f.	5,000 s.f.	Yes
PERIMETER LOT COMPATIBILITY	Single-family detached lots along the perimeter must be at least 80% as large and 80% as wide as the abutting existing single-family lots.	Information not provided.	Undetermined. Information not provided. Non-compliance will necessitate variances from BZA.
MAX. LOT COVERAGE	50%	Information not provided	Undetermined. Information not provided. Non-compliance will necessitate variances from BZA.
FRONT SETBACK	20 ft	20 ft	Yes

REAR SETBACK	20 ft	20 ft	Yes
SIDE SETBACK	3 ft from p/l with min. 10 feet between buildings	5 feet from property line with min. 10 feet between buildings	Yes
MAX. BLDG. HEIGHT	35 feet	Information not provided.	Undetermined. Information not provided. Non-compliance will necessitate variances from BZA.
MIN/MAX UNIT SIZE	1,200 s.f.	Information not provided.	Undetermined. Information not provided. Non-compliance will necessitate variances from BZA.
MIN OPEN SPACE	20%	12%	No. Will necessitate variances from BZA.
TRANSITIONAL BUFFER	None required since single- family detached units are proposed along perimeter of site abutting single- family detached subdivisions	None provided.	Yes
STREETSCAPE IMPROVEMENTS	6 ft wide Landscape strip 5 ft wide sidewalk Street trees every 30 feet Street lights every 100 feet	Information not provided.	Undetermined. Information not provided. Non-compliance will necessitate variances from BZA.

### LAND USE AND ZONING ANALYSIS

Section 27-7.3.5 of the Zoning Ordinance, "Standards and factors governing review of proposed amendments to the official zoning map" states that the following standards and factors shall govern the review of all proposed amendments to the zoning maps.

### A. Whether the zoning proposal is in conformity with the policy and intent of the comprehensive plan:

The intent of the RSM Zoning District is to provide for the creation of residential neighborhoods that allow a mix of single-family attached and detached housing options and/or provide flexibility in design and product on the interior of new development while protecting surrounding neighborhoods. The proposed RSM zoning request is not providing a mix of housing options (only single-family detached lots are proposed) nor is it continuing an abutting RSM-zoned single-family detached residential development pattern. Therefore, it is not consistent with the policies and strategies of the Suburban Character Area and the 2035 Comprehensive Plan to utilize the zoning code to provide a variety of housing opportunities and choices to better accommodate the needs of residents (Chapter 6 Community Goals- Housing, Housing Variety and Access, pg. 55).

### B. Whether the zoning proposal will permit a use that is suitable in view of the use and development of adjacent and nearby properties:

The submitted site plan does not indicate compliance with the perimeter lot compatibility requirements of the *Zoning Ordinance* requiring that proposed lots along the external boundary of the site be at least 80% as large and 80% as wide as abutting single-family lots. Additionally, the *Zoning Code* requires a minimum of 20% open space, and the plan indicates only 12% open space is being provided. The *Zoning Ordinance* requires new streets to be designed to create an interconnected system of grid patterned roads (Section 5.2.3) to allow for adequate and convenient access for pedestrians and emergency vehicles (Section 5.1.1.B.2). The proposed plan's excessive number of cul-de-sacs along the north side of the property is not consistent with this objective. Since the proposed plan does not show compliance with abutting single-family lot sizes, required open space, and road layout, the request does not appear to be compatible with adjacent and surrounding properties.

### C. Whether the property to be affected by the zoning proposal has a reasonable economic use as currently zoned:

The property may have reasonable economic use with the current R-100 zoning, which allows single-family, detached residential development on minimum lot sizes of 15,000 square feet.

### D. Whether the zoning proposal will adversely affect the existing use or usability of adjacent or nearby property:

The submitted site plan does not indicate compliance with the perimeter lot compatibility requirements of the *Zoning Ordinance* requiring that proposed lots along the external boundary of the site be at least 80% as large and 80% as wide as abutting single-family lots. Additionally, the *Zoning Code* requires a minimum of 20% open space, and the plan indicates only 12% open space is being provided. The *Zoning Ordinance* requires new streets to be designed to create an interconnected system of grid patterned roads (Section 5.2.3) to allow for adequate and convenient access for pedestrians and emergency vehicles (Section 5.1.1.B.2). The proposed plan's excessive number of cul-de-sacs along the north side of the property is not consistent with this objective. Since the Plan does not show compliance with abutting single-family lot sizes, required open space, and road layout, the request may adversely impact the existing use or adjacent and nearby properties.

E. Whether there are other existing or changing conditions affecting the use and development of the property, which give supporting grounds for either approval or disapproval of the zoning proposal:

There do not appear to be other existing or changing conditions affecting the use and development of the property which give supporting grounds for approval or disapproval of the zoning proposal.

F. Whether the zoning proposal will adversely affect historic buildings, sites, districts, or archaeological resources:

Based on the submitted information, no historic buildings, sites, districts, or archaeological resources are located on the property or in the surrounding area.

G. Whether the zoning proposal will result in a use which will or could cause an excessive or burdensome use of existing streets, transportation facilities, utilities, or schools:

There has been no indication from reviewing departments and agencies that the proposal would cause excessive use of utilities. Comments received from the Board of Education indicate that impacts from this development on school capacity are expected to be minimal. The Department of Transportation is currently in review of the proposed plan to determine if any improvements are necessary for compliance with county transportation requirements. The applicant will need to obtain a sewer capacity letter from the Department of Watershed Management to verify if sewer capacity is available.

H. Whether the zoning proposal adversely impacts the environment or surrounding natural resources:

The proposed development would not impact the environment to a greater degree than what is expected for single-family, residential development of a wooded property. While there are floodplains and stream buffers on the project site, those environmental impacts will be addressed and mitigated during the land development permit review stage and beyond. The *DeKalb County Code of Ordinances* requires post-construction storm water run-off to be no greater than pre-construction storm water run-off and as required by the *Georgia Storm Water Management Manual*, subject to approval by the Division of Land Development. Furthermore, water quality must meet the minimum requirements of the *Georgia Stormwater Management Manual* or DeKalb County requirements.

### **STAFF RECOMMENDATION:** TWO CYCLE DEFERRAL (REVISED 01/11/22)

The intent of the RSM zoning district is to provide for the creation of residential neighborhoods that allow a mix of single-family attached and detached housing options. The proposed RSM request is not providing a mix of housing options (only single-family detached lots are proposed), nor is it continuing an abutting RSM-zoned single-family residential development pattern. Therefore, it is not consistent with the policies and strategies of the Suburban Character Area and the 2035 Comprehensive Plan to provide a variety of housing opportunities and choices to better accommodate the needs of residents (Chapter 6 Community Goals- Housing, Housing Variety and Access, pg. 55).

The submitted site plan does not indicate compliance with the perimeter lot compatibility requirements of the zoning ordinance requiring that proposed lots along the external boundary of the site be at least 80% as large and 80% as wide as abutting single-family lots. Additionally, the zoning code requires a minimum of 20% open space, and the plan indicates only 12% open space is being provided. The *Zoning Ordinance* requires new streets to be designed to create an interconnected system of grid patterned roads (Section 5.2.3) to allow for adequate and convenient access for pedestrians and emergency vehicles (Section 5.1.1.B.2). The proposed plan's excessive number of cul-de-sacs along the north side of the property is not consistent with this objective. Since the Plan does not show compliance with abutting single-family lot sizes, required open space, and road layout, the request

does not appear to be compatible with adjacent and surrounding properties (Sec 7.3.5.B). At the January 4<sup>th</sup> Planning Commission meeting the applicant requested, and the Planning Commission recommended, a two-cycle deferral to allow sufficient time for the applicant to meet with the community and consider revising the site plan to be more compatible with the surrounding area and more consistent with the goals and requirements of the RSM district and Comprehensive Plan. Therefore, it is the recommendation of the Planning & Sustainability Department that the application be "Deferred" for two-cycles.

#### **Attachments:**

- 1. Department and Division Comments
- 2. Board of Health Comments
- 3. Board of Education Comments
- 4. Application
- 5. Site Plan
- 6. Zoning Map
- 7. Land Use Plan Map
- 8. Aerial Photograph
- 9. Site Photographs

#### **NEXT STEPS**

Following an approval of this zoning action, one or several of the following may be required:



• Land Disturbance Permit (Required for of new building construction on non-residential properties, or land disturbance/improvement such as storm water detention, paving, digging, or landscaping.)



• **Building Permit** (New construction or renovation of a building (interior or exterior) may require full plan submittal or other documentation. Zoning, site development, watershed and health department standards will be checked for compliance.)



Certificate of Occupancy (Required prior to occupation of a commercial or residential space and for use of property for a business. Floor plans may be required for certain types of occupants.)



Plat Approval (Required if any parcel is being subdivided, re-parceled, or combined. Issued "administratively"; no public hearing required.)



- **Sketch Plat Approval** (Required for the subdivision of property into three lots or more. Requires a public hearing by the Planning Commission.)
- **Overlay Review** (Required review of development and building plans for all new construction or exterior modification of building(s) located within a designated overlay district.)
- **Historic Preservation** (A Certificate of Appropriateness is required for any proposed changes to building exteriors or improvements to land when located within the Druid Hills or the Soapstone Geological Historic Districts. Historic Preservation Committee public hearing may be required.)
- **Variance** (Required to seek relief from any development standards of the Zoning Ordinance. A public hearing and action by the Board of Appeals are required for most variances.)
- Minor Modification (Required if there are any proposed minor changes to zoning conditions that were approved by the Board of Commissioners. The review is administrative if the changes are determined to be minor as described by Zoning Code.)
- **Major Modification** (Required submittal of a complete zoning application for a public hearing if there are any proposed major changes to zoning conditions that were approved by the Board of Commissioner for a prior rezoning.)
- **Business License** (Required for any business or non-residential enterprise operating in Unincorporated DeKalb County, including in-home occupations).
- **Alcohol License** (Required permit to sell alcohol for consumption on-site or packaged for off-site consumption. Signed and sealed distance survey is required. Background checks will be performed.)

Each of the approvals and permits listed above requires submittal of application and supporting documents, and payment of fees. Please consult with the appropriate department/division.



### DEKALB COUNTY GOVERNMENT PLANNING DEPARTMENT DISTRIBUTION FORM

NOTE: PLEASE RETURN ALL COMMENTS VIA EMAIL OR FAX TO EXPEDITE THE PROCESS TO MICHELLE ALEXANDER <a href="mmalexander@dekalbcountyga.gov">mmalexander@dekalbcountyga.gov</a> AND/OR LASONDRA HILL <a href="mailto:lahill@dekalbcountyga.gov">lahill@dekalbcountyga.gov</a>

### COMMENTS FORM: PUBLIC WORKS WATER AND SEWER

7 22 1245221	
Case No.: Z-22-1245331  Parcel I.D. #: 18-039-03-027,18-039-03-029	
Address: 4946, 4960, 4962, 4964, 4972, 4994,	
4998, 5046 Rockbridge Road	
4953 Pepperwood Drive	
WATER:  16" & 8" adequate  Size of existing water main:  At street - adjacent  Distance from property to nearest main:	e/inadequate)
Size of line required, if inadequate:	
SEWER:  Outfall Servicing Project: Barbashela Creek  s sewer adjacent to property: Yes (X) No ( ) If no, distance to neares	41imo.
Snapfinger Plant	<del></del>
Sewage Capacity; 36 (MGPD)	() adequate ( ) inadequate  Current Flow:(MGPD)
COMMENTS:	
Sewer capacity request needed. May be capacity restricted.	

Signature:

#### **ZONING COMMENTS – DEC. 2021**

N1- No comment

N2. Please see chapter 5 of the zoning code and chapter 14-190 of the land development code for infrastructure requirements. Linecrest Rd is classified as a collector road. Infrastructure Requirements: 35 foot right of way dedication from centerline or such that all public infrastructure is within public right of way, whichever greater, 6 foot sidewalk, 4 foot bike lane (or 10 foot multiuse path in lieu of required bike lanes and 6 foot sidewalk), 10 foot landscape strip and street lights. Verify that the access point meets intersection and stopping sight distance based on AASHTO design guidelines when submitting for permitting. Interior roads require a 27.5 foot right of way dedication from the centerline or such that all public infrastructure is on county right of way. Requires a 6 foot landscape strip, 6 foot sidewalk and street lights. Code Section 14-200 (e): 79 lots require two access points. This will require a variance to the Land Development Code prior to land development permit approval from the Transportation Division at time of permitting.

N3. No Comment.

N4 & N5. Memorial Drive is a State Route. GDOT review and approval required prior to permitting at land development stage.

N6. No comment

N7. No comment

N8. Please see chapter 5 of the zoning code and chapter 14-190 of the land development code for infrastructure requirements. Rockbridge Rd is classified as a minor arterial. Infrastructure Requirements: 40 foot right of way dedication from centerline or such that all public infrastructure is within public right of way, whichever greater, 6 foot sidewalk, 4 foot bike lane (or 10 foot multiuse path in lieu of required bike lanes and 6 foot sidewalk), 10 foot landscape strip and street lights. Verify that the access point meets intersection and stopping sight distance based on AASHTO design guidelines when submitting for permitting. Interior roads require a 27.5 foot right of way dedication from the centerline or such that all public infrastructure is on county right of way. Requires a 6 foot landscape strip, 6 foot sidewalk and street lights. Please note that the top section appears to have more lots per access than the code allows (Code Section 14-200 (e)- more than 75 units requires 2 access points). If access is allowed on Pepperwood-then Pepperwood to Hickory Hills Trail and Hickory Hills Drive to Rockbridge should be resurfaced by the developer and sidewalks added to connect to the new sidewalks in the proposed neighborhood to offset impacts. I would prefer to see the sidewalks added all the way to Rockbridge via Hickory Hills Trail and Hickory Hills Drive to reduce impacts to the existing property owners, if the existing property owners so desire sidewalks, but, at a minimum, the one lot sidewalk gap on Pepperwood should be eliminated.

N9. No comment

### DEKALB COUNTY

### Board of Health

--

#### 12/20/2021

To: Ms. Madolyn Spann, Planning Manager

Mr. John Reid, Senior Planner

From: Ryan Cira, Environmental Health Manager Cc: Alan Gaines, Technical Sevices Manager

Re: Rezone Application Review

#### **General Comments:**

DeKalb County Health Regulations prohibit use of on-site sewage disposal systems for

- multiple dwellings
- food service establishments
- hotels and motels
- commercial laundries
- funeral homes
- schools
- nursing care facilities
- personal care homes with more than six (6) clients
- child or adult day care facilities with more than six (6) clients
- residential facilities containing food service establishments

If proposal will use on-site sewage disposal, please contact the Land Use Section (404) 508-7900.

Any proposal, which will alter wastewater flow to an on-site sewage disposal system, must be reviewed by this office prior to construction.

This office must approve any proposed food service operation or swimming pool prior to starting construction.

Public health recommends the inclusion of sidewalks to continue a preexisting sidewalk network or begin a new sidewalk network. Sidewalks can provide safe and convenient pedestrian access to a community-oriented facility and access to adjacent facilities and neighborhoods.

For a public transportation route, there shall be a 5ft. sidewalk with a buffer between the sidewalk and the road. There shall be enough space next to sidewalk for bus shelter's concrete pad installation.

Since DeKalb County is classified as a Zone 1 radon county, this office recommends the use of radon resistant construction.

### **DeKalb County Board of Health**

404.508.7900 • www.dekalbhealth.net 12/20/2021

N. 1	SLUP-22-1245307 2021-3515 16-059-01-227
2038 Mallard Way, Lithonia , GA 30058	
Amendment	
- Please review general comments	
N.2	
IN.Z	Z-22-1245310 2021-3516 15-009-01-001, 15-009-01-006, 15-009-01-008
2712 Whitfield Road, Ellenwood, GA 302	294
Amendment	
- Please review general comments.	
- Onsite Septic installed on surrounding 09/06/1973 on 09/06/1073.	property at 2241 Whitfiled Drive on 06/29/1972 and 2281 Whitfield Drive on
N.3	SLUP-22-1245311 2021-3517 18-091-01-063
971 North Road, Stone Mountain, GA 36	0083
Amendment	
- Please review general comments	
- Onsite septic system installed on prop	perty 754 North Hairston , Stone Mountain on 12/30/2003 (surrounding location).
N.4	CZ-22-1245311 2021-3518 15-217-04-024
2044 Manuarial Drive December 04 2000	0
3644 Memorial Drive, Decatur, GA 3003.  Amendment	2
- Please review general comments	

- Onsite septic system installed on property 3232 Memorial Drive on 4/21/1970 indication of possible system within surrounding property.

### **DeKalb County Board of Health**

404.508.7900 • www.dekalbhealth.net 12/20/2021

N.4	SLUP-22-1245321 2021-3519 15-217-04-024
3622 Memorial Drive, Decatur, GA 30032	
Amendment	
<ul> <li>Please review general comments.</li> <li>Onsite sentic system installed on property</li> </ul>	y 3232 Memorial Drive on 4/21/1970 indication of possible system within
surrounding property.	, o_o o.o o.o a.o.a.o o. pooddo o,o.o
N.6	
IV.O	SLUP-22-1245322 2021-3520 15-023-01-142
3956 Ambrose Ridge Ct. , Ellenwood, GA 3	0294
Amendment	
- Please review general comments.	
· ·	
N.7	SLUP-22-1245323 2021-3521 15-183-05-015
1691 Candle Road, Decatur, Ga 30032	
Amendment	
- Please review general comments.	
<ul> <li>Onsite septic system installed on property surrounding property.</li> </ul>	y 1888 Candler Road in 01/13/1959 indication of possible system within
N.8	Z-22-1245331 2021-3522 / 18-039-03-027, 18-039-03-029, 18-039-03-038,
	18-039-03-039, 18-039-03-040, 18-039-03-041, 18-039-03-044, 18-039-03- 110, 18-039-03-112,
400 D 11 11 D 10: 11 1/ 5: 5	2000
499 Rockbridge Road, Stone Moutain, GA 3	30083
Amendment	

- Please review general comments.
- Onsite septic system installed on property 4995 Rockbridge Road in 05/04/1964 indication of possible system within surrounding property.

### **DeKalb County Board of Health**

404.508.7900 • www.dekalbhealth.net 12/20/2021

N.9	SLUP-22-1245330 2021-3525 /15-061-02-062
3640 Platina Park Court, Decatur, GA 30034	1
Amendment	
- Please review general comments.	

### DeKalb County School District Development Review Comments

Submitted to: DeKalb County Case #: Z-22-1245331

Parcel #: 18-039-03-027/-029/-038/-040/-041/-044/-

Analysis Date:

12/20/2021

110/-112

Name of Development: 4994 Rockbridge Rd

Location: The north side of Rockbridge Road, the end Pepperwood Drive, and the end of Hickory Hills drive at

4946, 4960, 4962, 4964, 4972, 4994, 4998, 5046 Rockbridge Road and 4953 Pepperwood Dr.

**Description:** Single-family detatched development with 161 units

Impact of Development: When fully constructed, this development would be expected to generate 64 students: 19 at

Rockbridge Elementary, 5 at Stone Mountain Middle School, 9 at Stone Mountain High School, 19 at other DCSD schools, and 12 at private school. Enrollment at Stone Mountain HS is at capacity and

additional students may have a small impact.

Current Condition of Schools	Rockbridge Elementary	Stone Mountain Middle School	Stone Mountain High School	Other DCSD Schools	Private Schools	Total
Capacity	984	1,410	1,209			
Portables	0	0	0			
Enrollment (Oct. 2021)	946	1,067	1,222			
Seats Available	38	343	-13			
Utilization (%)	96.1%	75.7%	101.1%			
New students from development	19	5	9	19	12	64
New Enrollment	965	1,072	1,231	]		
New Seats Available	19	338	-22			
New Utilization	98.1%	76.0%	101.8%			

		Attend	Attend other		
		Home	DCSD	Private	
Yield Rates		School	School	School	Total
Elementary		0.1148	0.0362	0.0136	0.1647
Middle		0.0332	0.0322	0.0166	0.0821
High		0.0549	0.0514	0.0447	0.1509
Total		0.2029	0.1199	0.0749	0.3977
Student Calculations					
Proposed Units		161			
Unit Type		SF			
Cluster	Stone Mou	ntain High School			
		Attend	Attend other		
		Home	DCSD	Private	
Units x Yield		School	School	School	Total
Elementary		18.49	5.83	2.19	26.51
Middle		5.35	5.19	2.67	13.21
High		8.83	8.27	7.19	24.29
Total		32.67	19.29	12.05	64.01
		Attend	Attend other		
		Home	DCSD	Private	
Anticipated Stud	ents	School	School	School	Total
Rockbridge Elementary		19	6	2	27
Rockbridge Eleme	illaiy	. •	-		
Rockbridge Eleme Stone Mountain Middl		5	5	3	13
	e School	-	5 8 <b>19</b>	3 7 <b>12</b>	13 24 <b>64</b>



# DEKALB COUNTY GOVERNMENT PLANNING DEPARTMENT DISTRIBUTION FORM

The following areas below may warrant comments from the Development Division. Please respond accordingly as the issues relate to the proposed request and the site plan enclosed as it relates to Chapter 14. You may address applicable disciplines.

#### **DEVELOPMENT ANALYSIS:**

#### Transportation/Access/Row

Consult the Georgia DOT as well as the DeKalb County Transportation Department prior to land development permit. Verify widths from the centerline of the roadways to the property line for possible right-of-way dedication. Improvements within the right-of-way may be required as a condition for land development application review approval. Safe vehicular circulation is required. Paved off-street parking is required.

#### • Storm Water Management

Compliance with the Georgia Stormwater Management Manual, DeKalb County Code of Ordinances 14-40 for Stormwater Management and 14-42 for Storm Water Quality Control, to include Runoff Reduction Volume where applicable is required as a condition of land development permit approval. Use Volume Three of the G.S.M.M. for best maintenance practices. Use the NOAA Atlas 14 Point Precipitation Data set specific to the site. Recommend Low Impact Development features/ Green Infrastructure be included in the proposed site design to protect as much as practicable the statewaters and special flood hazard areas.

#### • Flood Hazard Area/Wetlands

The presence of FEMA Flood Hazard Area was indicated in the County G.I.S. mapping records for the site; and should be noted in the plans at the time of any land development permit application. Encroachment of flood hazard areas require compliance with Article IV of Chapter 14 and FEMA floodplain regulations.

#### • Landscaping/Tree Preservation

Landscaping and tree preservation plans for any building, or parking lot must comply with DeKalb County Code of Ordinances 14-39 as well as Chapter 27 Article 5 and are subject to approval from the County Arborist.

#### • Tributary Buffer

State water buffer was reflected in the G.I.S. records for the site. Typical state waters buffer have a 75' undisturbed stream buffer and land development within the undisturbed creek buffer is prohibited without a variance per DeKalb County Code of Ordinances 14-44.1.

#### • Fire Safety

<u>Plans for land development permit must comply with Chapter 12 DeKalb County Code for fire protection and prevention.</u>



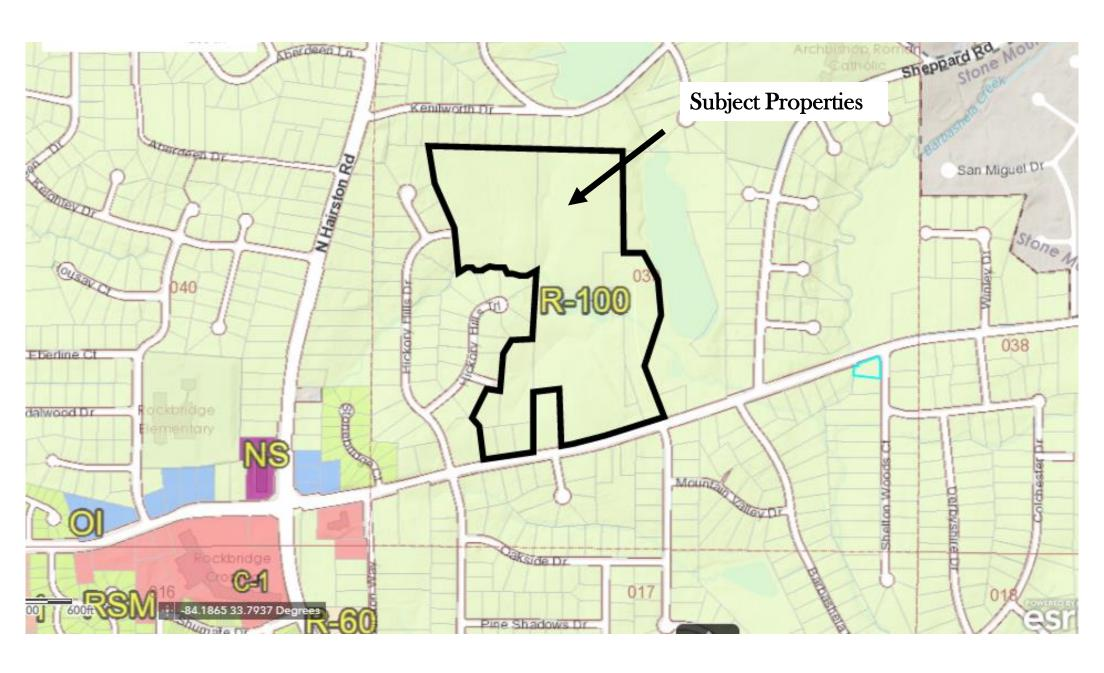


### DEKALB COUNTY GOVERNMENT PLANNING DEPARTMENT DISTRIBUTION FORM

NOTE: PLEASE RETURN ALL COMMENTS VIA EMAIL OR FAX TO EXPEDITE THE PROCESS TO MICHELLE ALEXANDER <a href="mmalexander@dekalbcountyga.gov">mmalexander@dekalbcountyga.gov</a> AND/OR LASONDRA HILL <a href="mailto:lahill@dekalbcountyga.gov">lahill@dekalbcountyga.gov</a>

### COMMENTS FORM: PUBLIC WORKS TRAFFIC ENGINEERING

Case No.: Z-22-/3	4833/ Parcel I.D. #: 18-	039-03-027	
Address: 4994			
- Kackba	1 dg & f.d		
S1N-W1	W. GA		
	•	(A)	
_	Adjacent Road	<u>way (s):</u>	
_	(classification)	(classification)	
	,	(,	
C	apacity (TPD)	Capacity (TPD)	
1	Latest Count (TPD)	Latest Count (TPD)	
H	lourly Capacity (VPH)	Hourly Capacity (VPH)	
P	eak Hour. Volume (VPH)	Peak Hour. Volume (VPH)	
E	xisting number of traffic lanesxisting right of way width	Existing number of traffic lanes Existing right of way width	
P P	roposed number of traffic lanes	Proposed number of traffic lanes	
P	roposed right of way width	Proposed right of way width	
According to studies condi- generate an average of fift factor. Based on the above	een (15) vehicle trip end (VTE) per 1, 000 se	(ITE) <u>6/7<sup>TH</sup></u> Edition (whichever is applicable), churches quare feet of floor area, with an eight (8%) percent peak ho worship building would generatevehicle trip ends,	) U
Single Family residence, o seak hour factor. Based o maximum ofunits p	n the other hand, would generate ten (10) \on the above referenced formula, the per acres, and the given fact that the project	TE's per day per dwelling unit, with a ten (10%) percent (Single Family Residential) District designation which allow t site is approximately acres in land area, daily led with residential development of the parcel.	WS
COMMENTS:			
Plant and	Pield REVIEWED.	Wothing found that wo on pattern.	
		C / DA - 1.1/s	
		I INTERNAL OF	



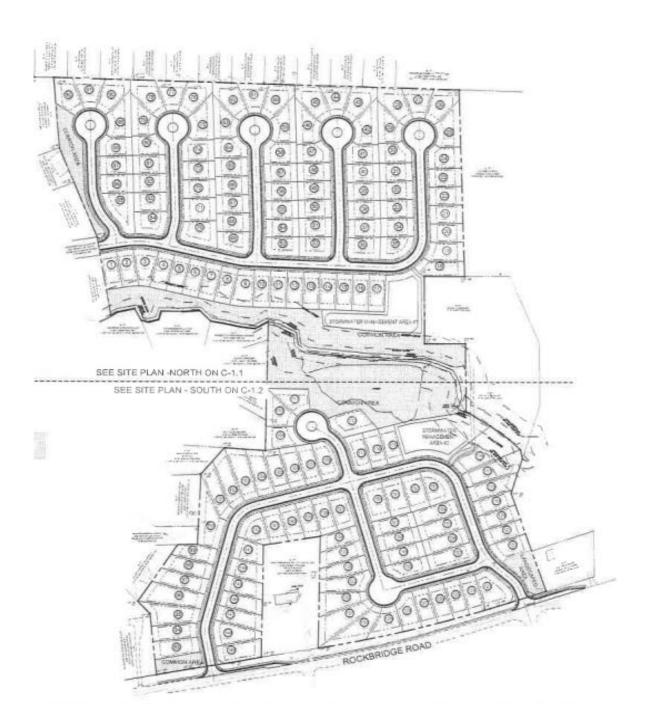
### **Future Land Use Map**



**Z 22 1245331** Aerial Map



Z 22 1245331 Site Plan



### **Conceptual Elevations**









### Rezoning Application to Amend the Official Zoning Map of DeKalb County, Georgia

Date Received;	Application No;			
Applicant Name: Kyle V	Villiams			
	kwilliams@williamsteusink.com			
Applicant Mailing Address	200 Common Street Dearty County 20020			
Applicant Daytime Phone:	(404) 373-9590 Fax: (404) 378-6049			
Owner Name: See attac	hment			
	if more than one owner, attach list of owners.			
Owner Mailing Address: _	c/o Kyle Williams, 309 Sycamore Street, Decatur, Georgia 30030			
Owner Daytime Phone:	c/o Kyle Williams, (404) 373-9590			
Address of Subject Proper	See attachment ty:			
See atta	chment			
Acreage: 39.726 acres				
Present Zoning District(s):	R-100			
	RSM			
Present Land Use Designa	ation: Suburban			
	nation (if applicable): Suburban			
P:Current Planning/Forms/Appl Form	ns 2018/Rezone 11/01/2018m			



Clark Harrison Building 330 W. Ponce de Leon Ave Decatur, GA 30030

Chief Executive Officer

### DEPARTMENT OF PLANNING & SUSTAINABILITY

Director

Michael Thurmond

Andrew A. Baker, AICP

#### REZONING APPLICATION CHECKLIST

INCOMPLETE APPLICATIONS WILL NOT BE ACCEPTED

K. Completed, signed Pre-application Form (Provided at pre-application meeting.)



### November 2, 2021

via Electric Submission and Filing

Andrew Baker, Director DeKalb County, Georgia Department of Planning and Sustainability 330 West Ponce de Leon Avenue, Decatur, Georgia 30030

### Re: APPLICATION TO AMEND OFFICIAL ZONING MAP

4946 Rockbridge Road SW, Stone Mountain, DeKalb County, Georgia 30088 Tax Parcel ID No. 18 039 03 041

4953 Pepperwood Drive SW, Stone Mountain, DeKalb County, Georgia 30088 Tax Parcel ID No. 18 039 03 044

4960 Rockbridge Road SW, Stone Mountain, DeKalb County, Georgia 30088 Tax Parcel ID No. 18 039 03 040

4962 Rockbridge Road SW, Stone Mountain, DeKalb County, Georgia 30088 Tax Parcel ID No. 18 039 03 038

4964 Rockbridge Road SW, Stone Mountain, DeKalb County, Georgia 30088 Tax Parcel ID No. 18 039 03 027

4972 Rockbridge Road SW, Stone Mountain, DeKalb County, Georgia 30088 Tax Parcel ID No. 18 039 03 039

4994 Rockbridge Road SW, Stone Mountain, DeKalb County, Georgia 30088 Tax Parcel ID No. 18 039 03029

4998 Rockbridge Road SW, Stone Mountain, DeKalb County, Georgia 30088 Tax Parcel ID No. 18 039 03 112

5046 Rockbridge Road SW, Stone Mountain, DeKalb County, Georgia 30088 Tax Parcel ID No. 18 039 03 110

#### Dear Director Baker:

I represent Jessica Perdue, Hicks Investment Corporation, Raymond Keith Hicks, Denise

Elaine Hicks, Fred Bioust, as Executor of the Estate of Runell S. Bioust, and Paul J. Bioust (collectively, "Applicant"). Ms. Perdue owns those certain real properties known as and located at 4946 Rockbridge Road SW, Stone Mountain, DeKalb County, Georgia 30088 (Tax Parcel Id No. 18 039 03 041); 4960 Rockbridge Road SW, Stone Mountain, DeKalb County, Georgia 30088 (Tax Parcel Id No. 18 039 03 040); and, 4972 Rockbridge Road SW, Stone Mountain, Stone Mountain, Georgia 30088 (Tax Parcel Id No. 18 039 03 039). Hicks Investment Corporation owns that certain real property known as and located at 4953 Pepperwood Drive, Stone Mountain, Stone Mountain, Georgia 30088 (Tax Parcel Id No. 18 039 03 044). Raymond Keith Hicks and Denise Elaine Hicks own those certain real properties located at and known as 4962 Rockbridge Road SW, Stone Mountain, DeKalb County, Georgia 30088 (Tax Parcel Id No. 18 039 03 038) and 4964 Rockbridge Road SW, Stone Mountain, DeKalb County, Georgia 30088 (Tax Parcel Id No. 18 039 03 038). The Estate of Runell S. Bioust owns those certain real properties located at and known as 4994 Rockbridge Road SW, Stone Mountain, DeKalb County, Georgia 30088 (Tax Parcel Id No. 18 039 03 029) and 4998 Rockbridge Road SW, Stone Mountain, DeKalb County, Georgia 30088 (Tax Parcel Id No. 18 039 03 112). Paul J. Bioust owns that certain real property located at and known as 5046 Rockbridge Road SW, Stone Mountain, DeKalb County, Georgia 30088 (Tax Parcel Id No. 18 039 03 110).

4946 Rockbridge Road SW, Stone Mountain, DeKalb County, Georgia 30088 (Tax Parcel ID No. 18 039 03 041); 4953 Pepperwood Drive, Stone Mountain, DeKalb County, Georgia 30088 (Tax Parcel ID No. 18 039 03 044); 4960 Rockbridge Road SW, Stone Mountain, DeKalb County, Georgia 30088 (Tax Parcel ID No. 18 039 03 040); 4962 Rockbridge Road SW, Stone Mountain, DeKalb County, Georgia 30088 (Tax Parcel ID No. 18 039 03 038); 4964 Rockbridge Road SW, Stone Mountain, DeKalb County, Georgia 30088 (Tax Parcel ID No. 18 039 03 027); 4972 Rockbridge Road SW, Stone Mountain, DeKalb County, Georgia 30088 (Tax Parcel ID No. 18 039 03 039); 4994 Rockbridge Road SW, Stone Mountain, DeKalb County, Georgia 30088 (Tax Parcel ID No. 18 039 03029); 4998 Rockbridge Road SW, Stone Mountain, DeKalb County, Georgia 30088 (Tax Parcel ID No. 18 039 03 112); and, 5046 Rockbridge Road SW, Stone Mountain, DeKalb County, Georgia 30088 (Tax Parcel ID No. 18 039 03 110) are collectively referred to as the "Property."

The Property consists of 39.726 acres / 1,730,520 square feet with 984.27' frontage along Rockbridge Road to west of the intersection of Rockbridge Road SW with N Hairston Road and S Hairston Road within the Greater Hidden Hills community. The Property is currently vacant and undeveloped.

The Property is zoned R-100 (Residential Medium Lot-100) District with an Existing Land Use classification as Suburban (SUB) based upon the 2035 Comprehensive Plan and Future Land Use Map (the "Comprehensive Land Use Map"). The Property is not within any Overlay District. The adjacent and adjoining properties on and along Rockbridge Road SW to the west and east are similarly zoned R-100 (Residential Medium Lot-100) District with Existing Land Use classifications as Suburban (SUB). The properties to the north and south are also similarly zoned R-100 (Residential Medium Lot-100) District with Existing Land Use classifications as Suburban (SUB). However, there is a cul-de-sac residential community to the west on Stonebridge Court

that is zoned RSM (Small Lot Residential Mix) District. Additionally, there are a mix of properties zoned OI (Office-Institutional) District, NS (Neighborhood Shopping) District, C-1 (Local Commercial) District, R-60 (Residential Small Lot-60) District, and RSM (Small Lot Residential Mix) District just to the west of the Property at the intersection of Rockbridge Road SW with N Hairston Road and S Hairston.

Captura Properties I, LLC is under contract to purchase the Property and intends to pursue the development as proposed and outlined in this Application.

### A. SUMMARY OF PROPOSED REZONING

Applicant requests rezoning of the Property from R-100 to RSM (Small Lot Residential Mix) District to allow for development and use of the Property as one hundred sixty-one single-family detached homes with community greenspace, common areas, pocket parks, and amenity areas as detailed and conditioned upon the plans submitted in support of this Application. The proposed density is 4.05 units per acre. The proposed rezoning is consistent with does not require an amendment to the to the Comprehensive Land Use Map classification of the Property as Suburban (SUB).

### B. COMMUNITY MEETINGS & PRE-APPLICATION REVIEW

On August 18, 2021, Applicant conducted a pre-application Community Meeting that was scheduled and facilitated by the Greater Hidden Hills CDC. Applicant conducted a second Community Meeting on October 6, 2021 to the greater community, including Community Councils 3 and 4. Applicant conducted a third pre-application Community Meeting on October 26, 2021 with surrounding neighborhood associations and residents within 100' feet of the Property.

A pre-application conference was held with Planning Staff on October 5, 2021.

### C. DOCUMENTED IMPACT ANALYSIS UNDER SEC. 27-7.3.5

### A. Whether the zoning proposal is in conformity with the policy and intent of the comprehensive plan.

The Property has an Existing Land Use classification as Suburban (SUB) based upon the Comprehensive Land Use Map. RSM (Small Lot Residential Mix) District is a Permitted Zoning in the Land Use classification of Suburban (SUB). The proposed rezoning and development does not require an amendment to the Comprehensive Land Use Map classification from Suburban (SUB). Additionally, the proposed density of 4.05 units per acre is well below the maximum density of up to 8.0 units per acre allowed within the Suburban (SUB) Land Use classification. Moreover, the proposed development also plans to include a community trail with public access, as well as community open space areas that would further qualify the proposed rezoning within RSM density requirements.

### B. Whether the zoning proposal will permit a use that is suitable in view of the use and development of adjacent and nearby property or properties.

The proposed rezoning of the Property will permit development of a higher density single family detached residences that is suitable in view of the use and development of adjacent and nearby properties.

The Property is less than one-half (1/2) mile from the commercial developments and uses at the intersection of Rockbridge Road SW with N Hairston Road and S Hairston Road within the Greater Hidden Hills community. The Property is also near Rockbridge Elementary and other community services.

There is a cul-de-sac residential community to the west on Stonebridge Court that is zoned RSM (Small Lot Residential Mix) District. Additionally, there are a mix of properties zoned OI (Office-Institutional) District, NS (Neighborhood Shopping) District, C-1 (Local Commercial) District, R-60 (Residential Small Lot-60) District, and RSM (Small Lot Residential Mix) District just to the west of the Property at the intersection of Rockbridge Road SW with N Hairston Road and S Hairston.

The proposed zoning and development allows for the residential development and use of the currently vacant and unimproved Property that is not connected to or a part of the Greater Hidden Hills community. The proposed development also allows for the preservation and protection of the stream, stream buffers, and small lake areas that traverse the Property and open up these areas as greenspace, trails, and amenities areas for the community.

### C. Whether the property to be affected by the zoning proposal has a reasonable economic use as currently zoned.

The Property is severely and negatively impacted by the stream, stream buffers, and small lake areas that traverse the Property. The Property is currently not serviced with public infrastructure such as public rights-of-way, sewer, water, stormwater, and other facilities. These site restrictions and development considerations are a substantial hardship to the development and economic use of the Property under the existing zoning as R-100 (Residential Medium Lot-100) District.

### D. Whether the zoning proposal will adversely affect the existing use or usability of adjacent or nearby property or properties.

As detailed in Sections A and B above, the proposed rezoning is consistent with and will not adversely affect the existing use or usability of adjacent and nearby properties. The proposed zoning and development of the Property presents an opportunity to connect the currently vacant and unimproved Property into the Greater Hidden Hills community. The proposed development also allows for the preservation and protection of the stream, stream buffers, and small lake areas

that traverse the Property and open up these areas as greenspace, trails, and amenities areas for the community.

# E. Whether there are other existing or changing conditions affecting the use and development of the property which give supporting grounds for either approval or disapproval of the zoning proposal.

The Property is less than one-half (1/2) mile from the commercial developments and uses at the intersection of Rockbridge Road SW with N Hairston Road and S Hairston Road within the Greater Hidden Hills community. The Property is also near Rockbridge Elementary and other community services.

There is a cul-de-sac residential community to the west on Stonebridge Court that is zone RSM (Small Lot Residential Mix) District. Additionally, there are a mix of properties zoned OI (Office-Institutional) District, NS (Neighborhood Shopping) District, C-1 (Local Commercial) District, R-60 (Residential Small Lot-60) District, and RSM (Small Lot Residential Mix) District just to the west of the Property at the intersection of Rockbridge Road SW with N Hairston Road and S Hairston.

### F. Whether the zoning proposal will adversely affect historic buildings, sites, districts, or archaeological resources.

The proposed rezoning will not adversely affect historic buildings, sites, districts, or archaeological resources. Instead, the proposed development is intentionally planned in such a manner to preserve and protect the stream, stream buffers, and small lake areas that traverse the Property and open up these areas as greenspace, trails, and amenities areas for the community.

# G. Whether the zoning proposal will result in a use which will or could cause an excessive or burdensome use of existing streets, transportation facilities, utilities, or schools.

The proposed rezoning will not result in a use which will or could cause an excessive or burdensome use of existing streets, transportation facilities, utilities, or schools. The Property is well served by existing streets, transportation facilities, and utilities within the immediate surrounding areas located at the intersection of Rockbridge Road SW and Hairston Road. The existing infrastructure is more than sufficient to support the proposed residential development.

### H. Whether the zoning proposal adversely impacts the environment or surrounding natural resources.

The proposed rezoning will not adversely impact the environment or surrounding natural resources. Instead, the proposed development is intentionally planned in such a manner to preserve and protect the stream, stream buffers, and small lake areas that traverse the Property and open up these areas as greenspace, trails, and amenities areas for the community.

### D. ADDITIONAL SUPPORTING DOCUMENTATION

Applicant includes as additional support for its Application the following:

- 1. Application to Amend Official Zoning Map;
- 2. Pre-submittal Community Meeting Notice, Proof of Mailing, and Sign-in/Attendance Sheet;
- 3. Notarized Authorization by Property Owner for Representation;
- 4. Campaign Disclosure Statement;
- 5. Listing of Subject Properties;
- 6. Boundary Survey of Rockbridge Road Assemblage prepared by Lowery & Associates Land Surveying, LLC, dated June 7, 2021 and June 16, 2021;
- 7. Overall Site Plan prepared by Crescent View Engineering, LLC dated August 24, 2021;
- 8. Written Legal Descriptions of Metes and Bounds of the Property;
- 9. Demonstrative Color Site Plan;
- 10. Floor Plans and Elevations prepared by Luis Matalon, AIA;
- 11. Conceptual Elevations of proposed Community; and,
- 12. Completed, Signed Pre-Application Form.

I appreciate consideration of this Application. Please do not hesitate to contact me with any questions or requests for additional information or documentation.

Sincerely,

R. Kyle Williams

Encl

RKW/saa



Clark Harrison Building 330 W. Ponce de Leon Ave Decatur, GA 30030

### DEPARTMENT OF PLANNING & SUSTAINABILITY

## Rezoning Application to Amend the Official Zoning Map of DeKalb County, Georgia

Date Received:	Application No:							
Applicant Name: Kyle V	/illiams							
Applicant E-Mail Address: kwilliams@williamsteusink.com								
Applicant Mailing Address:	000 0 01 1 D 1 00000							
Applicant Daytime Phone:	(404) 373-9590 Fax: (404) 378-6049							
Owner Name: See attac	hment							
	in the trial of the content attack her contents.							
Owner Mailing Address:	c/o Kyle Williams, 309 Sycamore Street, Decatur, Georgia 30030							
Owner Daytime Phone:	c/o Kyle Williams, (404) 373-9590							
See attachment  Address of Subject Property:								
See attac	hment							
	39.726 acres Commission District: 4 and 7							
Present Zoning District(s):	R-100							
Proposed Zoning District:	RSM							
Present Land Use Designa	tion: Suburban							
Proposed Land Use Design	nation (if applicable): Suburban							



Clark Harrison Building 330 W. Ponce de Leon Ave Decatur, GA 30030

#### DEPARTMENT OF PLANNING & SUSTAINABILITY

#### **IMPACT ANALYSIS**

(Please respond to the following standards and factors on a separate sheet.)

Section 27-7.3.5. The following standards and factors are found to be relevant to the exercise of the county's zoning powers and shall govern the review of all proposed amendments to the Official Zoning Map:

- A. Whether the zoning proposal is in conformity with the policy and intent of the Comprehensive Plan. See Attached
- B. Whether the zoning proposal will permit a use that is suitable in view of the use and development of adjacent and nearby properties. See Attached
- C. Whether the property to be affected by the zoning proposal has a reasonable economic use as currently zoned. See Attached
- D. Whether the zoning proposal will adversely affect the existing use of usability of adjacent or nearby properties. See Attached
- E. Whether there are other existing or changing conditions affecting the use and development of the property which give supporting grounds for either approval or disapproval of the zoning proposal. See Attached
- F. Whether the zoning proposal will adversely affect historic building, sites, districts, or archaeological resources. See Attached
- G. Whether the zoning proposal will result in a use which will or could cause excessive or burdensome use of existing streets, transportation facilities, utilities, or schools. See Attached
- H. Whether the zoning proposal adversely impacts the environment or surrounding natural resources. See Attached



Clark Harrison Building 330 W. Ponce de Leon Ave Decatur, GA 30030

Chief Executive Officer Michael Thurmond DEPARTMENT OF PLANNING & SUSTAINABILITY

Director Andrew A. Baker, AICP

### PRE-APPLICATION FORM REZONE, SPECIAL LAND USE PERMIT, MODIFICATION, AND LAND USE

(Required prior to filing application: signed copy of this form must be submitted at filing)

Applicant Name: Kyle Williams Phone: (404) 373-9351 kwilliams@williamsteusink.com
Property Address: See attachment
Tax Parcel ID: See attachment Comm. District(s): 4 and 7 Acreage: 39.726 acres
Existing Use: Suburban Proposed Use Suburban
Supplemental Regs: N/A Overlay District: N/A DRI: N/A
Rezoning: Yes X No No
Existing Zoning: R-100 Proposed Zoning: RSM Square Footage/Number of Units: 1,730,520 sq. ft./161 units
Rezoning Request: Rezone Property from R-100 to RSM.
Land Use Plan Amendment: YesNo_X_
Existing Land Use: SUB Proposed Land Use: SUB Consistent X Inconsistent
Special Land Use Permit: Yes No X Article Number(s) 27
Special Land Use Request(s)
Major Modification:
Existing Case Number(s): N/A
Condition(s) to be modified:
<del></del>

**SPECIAL LAND USE PERMIT** 

404.371.2155 (o)
404.371.4556 (f)

DeKalbCountyGa.gov

Clark Harrison Building
330 W. Ponce de Leon Ave
Decatur, GA 30030

### DEPARTMENT OF PLANNING & SUSTAINABILITY

### WHAT TO KNOW BEFORE YOU FILE YOUR APPLICATION Pre-submittal Community Meeting: \_\_\_\_\_ Review Calendar Dates: \_\_\_\_\_ PC: \_\_\_\_ BOC: \_\_\_\_

Letter of Intent:Impact Analysis:		Owner Authorization(s):_	Campaign Disclosure:						
Zoning Conc	litions: Community C	ouncil Meeting:	Public Notice, Signs:						
Tree Survey,	Conservation: Land D	isturbance Permit (LDP): _	Sketch Plat:						
Bldg. Permit	s: Fire Inspection:	State License:							
Lighting Plan	n: Tent Permit: S	ubmittal Format: NO STA	PLES, NO BINDERS PLEASE						
	I	Review of Site Plan							
Density:	Density Bonuses:	Mix of Uses:	Open Space: Enhanced						
Open Space:	Setbacks: front	sidesside corner	rear Lot Size:						
From	tage: Street Widths	s: Landscape Str	ips: Buffers:						
Parking Lot I	_andscaping:Parking -	Auto: Parking	g - Bicycle: Screening:						
	Streetscapes: Sidewall	ks:Fencing/Walls:	Bldg. Height: Bldg.						
Orientation:	Bldg. Separation: B	ldg. Materials: Roof	s: Fenestration:						
Façade Desig	n: Garages: Pede	strian Plan: Perim	eter Landscape Strip:						
Possible Vari	ances:								
Comments:									
=									
Planner: Dus	tin Jackson	Date_7/19/21							
		Filing Fees							
REZONING:	RE, RLG, R-100, R-85, R-75, R-60, N	ИНР, RSM, MR-1	\$500.00						
		C, MR-2, HR-1, HR-2, HR-3, MU-1, MU-2, MU-3, MU-4, MU-5							
	OI, OD, OIT, NS, C1, C2, M, M2		\$750.00						
LAND USE MA	AP AMENDMENT	\$500.00							

\$400.00



Name and Address of Sender Check type of mail or service U.S. POSTAGE PAID Adult Signature Required Priority Mail Exp Priority Mail Express Williams Teusin DECATUR, GA 30030 OCT 08 21 AMOUNT ☐ Certified Mail ☐ Return Receipt for ☐ Certified Mail Restricted Delivery Merchandise 0000 ☐ Collect on Delivery (COD) □ Signature Confirmation R2304M111927-31 ☐ Insured Mail ☐ Signature Confirmation Restricted Delivery Priority Mail USPS Tracking/Article Number Addressee (Name, Street, City, State, & ZIP Code™) Postage (Extra Handling Actual Value | Insured Due SC SCRD SH ASK TAONO if Registered Service) Charge Value Sender if Fee Fee Fee Fee Fee Fee Fee Fee COD 1. LEWIS PAMELA 435 HICKORY HILLS DR STONE MOUNTAIN GA 30083 UR 2. 4934 ROCKBRIDGE TRUST P O BOX 1983  $\subseteq$ LIEBURN GA 30048 1000 TATE WILLIAM BRADLEY 0520 3. 476 HICKORY HILLS DR Deliv STONE MOUNTAIN GA 30083 Reculinea Vest andhng 4 HOMEMASTER PROPERTIES LLC SING (eceipt 1000 PEACHTREE INDUSTRIAL BLVD STE 6 152 SUWANEE GA 30024 Signature 500 Register **BITHOW MACH** 5. estricte Special Signature 4868 OAKSIDE DR STONE MOUNTAIN GA-30088 Adult 13-6. CALDWELL JUDITH SIMS 448 HICKORY HILLS TRL dult alŝa STONE MOUNTAIN GA 30083 CH LEWIS RUSSEL K 7 409 ROCKBRIDGE CT dling STONE MOUNTAIN GA 30088 Tan-WILLIAMS MICHAEL 8. 4995 ROCKBRIDGE RD STONE MOUNTAIN GA 30088-Total Number of Pieces Total Number of Pieces Postmaster, Per (Name of receiving employee) Received at Post Office Listed by Sender



								31111110	, 200	IN I C	יו אני	cour	Iranic	2 IAIGIII	
Name and Address of Sender	Check type of mail or service  Adult Signature Required Priority Mail Express  Adult Signature Restricted Delivery Registered Mail  Certified Mail  Certified Mail Restricted Delivery Merchandise  Collect on Delivery (COD) Signature Confirmation  Insured Mail Signature Confirmation  Priority Mail Restricted Delivery	Affix Stamp Here (for additional copies of this receipt). Postmark with Date of Receipt.													
USPS Tracking/Article Number	Addressee (Name, Street, City, State, & ZIP Code™)	Postage	(Extra Service) Fee	Handling Charge	Actual Value if Registered		Due Sender if COD	ASR Fee	ASRD Fee	RD Fee	RR Fee	SC Fee	SCRD Fee	SH Fee	
1,	DINGWALL DANIELLE 4977 ROCKBRIDGE RD STONE MOUNTAIN GA 30088			en											
2.	THOMAS JANET H. 466 HICKORY HILLS DR STONE MOUNTAIN GA 30083			300 in va											
3.	HICKS RAYMOND KEITH 2501 SHORELINE PKWY VILLA RICA GA 30180			ver \$56,				ired	Deliver,						
4.	GREENWOOD DEBRA U 443 HICKORY HILLS DR STONE MOUNTAIN GA 30083			ed and o				ire Requ	estricted	Deliver	Receipt			tandling	
5.	HICKS INVESTMENT CORP 2501 SHORELINE PKWY VILLA RICA GA 30180			Registe				Signat	nature R	0.00	Return			Special	
6.	LUGONES MARIANELA CABRERA 417 MAPLECLIFF DR STONE MOUNTAIN GA 30088			arge - If				Adult	Adult Sig	24					
7.	SFR XII ATL OWNER 1 LP 4645 HAWTHORNE LN NW WASHINGTON DC 20016			dling Ch											
8,	PORTER DEWAYNE 4856 OAKSIDE DR STONE MOUNTAIN GA 30088			Han											
Total Number of Pieces Listed by Sender Total Number of Received at Pos										1	1				



Name and Address of Sender	Check type of mail or service					11111111111	anning	Duc		ו תנ	COUI	ILADIE	e Mail
	☐ Adult Signature Required ☐ Priority Mail Express ☐ Adult Signature Restricted Delivery ☐ Registered Mail												
	Cartified Mail	An (for	fix Stam	ip Here	of this receipt)								
	☐ Return Receipt for ☐ Certified Mail Restricted Delivery ☐ Merchandise	Po	stmark w	rith Date	of Receipt.								
	☐ Collect on Delivery (COD) ☐ Signature Confirmation												
	☐ Insured Mail ☐ Signature Confirmation												
NODO T. C. C. C.	☐ Priority Mail Restricted Delivery												
USPS Tracking/Article Number	Addressee (Name, Street, City, State, & ZIP Code™)	Postage	(Extra Service) Fee	Handling Charge	Actual Value if Registered	Due Sender if COD	ASR Fee	ASRD Fee	RD Fee	RR Fee	SC Fee	SCRD Fee	SH Fee
1.	CASSAR GAIL 457 WATSON BAY												
	STONE MOUNTAIN GA 30087												
				200									
2.	BIOUST RUNELLS MRS			3				-					
	857 TUFTHUNTER			,,> har- i ====									
	MACON GA 31210			0									
				3									
3.	BRIERE DENNIS R 459 HICKORY HILLS DR		1	929				5					
	STONE MOUNTAIN GA 30083						ngous	1 =					
				Š			Ž	Deliv					
4.	WOESTEMEYER RALPH			- 0			Required	ő	-	-bud			- O;
	4925 ROCKBRIDGE RD			2			Š	Q.					2000 2000 2000
	STONE MOUNTAIN GA 30088						2		Dei	2.03			
	1 **			<u> </u>			Aug.	Č.	A9A9908*	~			
5,	MARTIN RICHARD JOSEPH III 4836 OAKSIDE DR			) te		11			20	Som Som			Q.
	STONE MOUNTAIN GA 30088			120			57	nature		Return			Ö
				Register			Sand	75	9	ď			Special
6.	PERDUE JESSICA			V(1111) 1 v/1111			Adu	<u></u>	T.L.			===	
	535 LAKEWATER VIEW DR STONE MOUNTAIN GA 30087			3 45 4			¥	() ) -j/					
	STONE MIGGINTAIN GA 30007												
7	DENINETE DIAIGUE			<u></u>				1					
7.	BENNETT DWIGHT 4969 ROCKBRIDGE RD			0								21	
	STONE MOUNTAIN GA 30088			3									
8.	PUTNAM GLENDA VONDELLE CAPE			Ē									
	4828 OAKSIDE DR STONE MOUNTAIN GA 30088												
Total Number of Pieces Total Number of Pieces	Postmaster, Per (Name of receiving employee)							1					لـــــا
Listed by Sender Received at Post Office													



Name and Address of Sender	Check type of mail or service	_					1 11111 161	amme	, 500	JK I C	I AC	cour	rable	; wan
The state and additional state	Adult Signature Required Priority Mail Express  Adult Signature Restricted Delivery Registered Mail  Certified Mail Restricted Delivery Merchandise  Collect on Delivery (COD) Signature Confirmation  Insured Mail Signature Confirmation Restricted Delivery	(foi	fix Starr r addition: s <b>tmark</b> w	al copies (	of this receipt) of Receipt.	o I								
USPS Tracking/Article Number	Addressee (Name, Street, City, State, & ZIP Code™)	Postage	(Extra Service) Fee	Handling Charge	Actual Value if Registered			ASR Fee	ASRD Fee	RD Fee	RR Fee	SC Fee	SCRD Fee	SH Fee
1.	RAHMING BERNICE 4844 OAK SIDE DR STONE MOUNTAIN GA 30088		, 55	0			СОВ							
2.	BELFROM PHILIP I 451 HICKORY HILLS DR STONE MOUNTAIN GA 30083			Jug in val										
3.	COLE GEORGE J 437 HICKORY HILLS TRL STONE MOUNTAIN GA 30083			98 20%				****	Dewed					
4.	HERSE MARYAN A 459 HICKORY HILLS TRL STONE MOUNTAIN GA 30083							are Requ	estricted	Delive	Receipt	-		
5.	LAW FRED EST PERS REP AND HEIRS 1131 LYNBROOK DR CHARLOTTE NC 28211			Register				0	0 13	estricted	Redin			
6.	HTOO MIN NAW 470 HICKORY HILLS TRL STONE MOUNTAIN GA 30083							Add to	duit Sign	<u>a</u>				-V3
7.	MITCHELL ARTHUR 626 SCOTLAND CT STONE MOUNTAIN GA 30088													
8.	HICKS INVESTMENT CORP 2501 SHORELINE PKWY VILLA RICA GA 30180			Ť										
Total Number of Pieces Listed by Sender  Total Number of Pieces Received at Post 0			L		L				J	1				



Name and Address of Sender  USPS Tracking/Article Number	Check type of mail or service  Adult Signature Required Priority Mail Express  Adult Signature Restricted Delivery Registered Mail  Certifled Mail  Certifled Mail Restricted Delivery Merchandise  Collect on Delivery (COD) Signature Confirmation  Insured Mail Signature Confirmation  Restricted Delivery Restricted Delivery	(fo Po	stmark w	al copies o rith Date o	of this receipt) of Receipt.									
-	Addressee (Name, Street, City, State, & ZIP Code™)	Postage	(Extra Service) Fee	Handling Charge	Actual Value if Registered	Insured Value	Due Sender if COD	ASR Fee	ASRD Fee	RD Fee	RR Fee	SC Fee	SCRD Fee	SH Fee
1,	HICKS INVESTMENT CORP 2501 SHORELINE PKWY VILLA RIGA GA 30180			Sandy Sandy Sandy										
2.	PERDUE JESSICA 535 LAKEWATER VIEW DR STONE MOUNTAIN GA 38087													
3.				Ver \$50,				5	n n n n n n n n n n n n n n n n n n n					
4.				ed and				are Req.	estricted	Deliver	Receipt			2
5.				Regulation				\\\\\\\\\\\\\\\\\\\\\\\\\\\\\\\\\\\\\\		estricte				0000
6.				Charge - II				AG	No. III Sign	water				
7.				O ST										
8.				T.										
Total Number of Pieces Listed by Sender  Total Number of Pieces Received at Post Office	Postmaster, Per (Name of receiving employee)								1				!	

# PUBLIC NOTICE REQUEST FOR REZONING

FILED BY: Developer Captura Properties I, LLC

Applicant Kyle Williams / Williams Teusink

PROPERTY LOCATED: Approximately 38 acres located in the 4900 Block of Rockbridge

Road at 4946, 4960, 4962, 4964, 4972, 4994, 4998, and 5046 Rockbridge Road and 4953 Pepperwood Drive in Stone Mountain

**CURRENT ZONING:** R-100 (Residential Medium Lot – 100)

**CURRENT LAND USE:** Suburban

CURRENT USE: Vacant and Undeveloped

**PROPOSED ZONING:** RSM (Small Lot Residential Mix)

PROPOSED LAND USE: Suburban

**PROPOSED USE:** Development of a new residential subdivision consisting of single-

family detached homes with minimum 3 bed/3 bath and 2-car garages with preserved greenspace, trails, community amenities,

and infrastructure improvements

## VIRTUAL COMMUNITY MEETING TO TAKE PLACE AT VIA ZOOM:

Tuesday, October 26, 2020

7:00 p.m.

## Join via Zoom at the following link:

https://us02web.zoom.us/j/86150146950?pwd=NIVvbnA0NVc4Um9VT3pqVXZnMHRBUT09

## Join Telephonically by calling:

(301) 715-8592

Meeting ID: 861 5014 6950

Passcode: 714285

10/26/21
Pre-Submittal Community Meeting Attendance

Name (Original Name)	User Email	Total Duration (Minutes)	Guest
Joseph Brickman (Kyle Williams)	kwilliams@williamsteusink.com	45	No
14043450120		38	Yes
Linda Stooksbury (Linda Stooksbury)	bstooks357@gmail.com	34	Yes
raymond		32	Yes
Brenda		32	Yes
14042196736		31	Yes
Arthur		21	Yes
14043759885		6	Yes

## NOTARIZED AUTHORIZATION BY PROPERTY OWNER FOR REPRESENTATION

4946 Rockbridge Road, Stone Mountain, DeKalb County, Georgia 30088 Tax Parcel ID No. 18 039 03 041

4960 Rockbridge Road, Stone Mountain, DeKalb County, Georgia 30088 Tax Parcel ID No. 18 039 03 040

4972 Rockbridge Road, Stone Mountain, DeKalb County, Georgia 30088 Tax Parcel ID No. 18 039 03 039

I, JESSICA PERDUE, state that I am the current owner of those certain real properties located at 4946 Rockbridge Road, Stone Mountain, DeKalb County, Georgia 30088 (Tax Parcel ID No. 18 039 03 041), 4960 Rockbridge Road, Stone Mountain, DeKalb County, Georgia 30088 (Tax Parcel ID No. 18 039 03 040), and 4972 Rockbridge Road, Stone Mountain, DeKalb County, Georgia 30088 (Tax Parcel ID No. 18 039 03 039)(collectively, the "Property), which are the subject matter of the attached Application. I authorize the persons and firm named below to act as Applicant and my representative in pursuit of this Application, in all matters related to zoning, permitting, planning, building, and development.

Name of Applicant: R. Kyle Williams

Name of Firm:

Williams Teusink, LLC

Address:

The High House

309 Sycamore Street

Decatur, Georgia 30030

Telephone No.:

(404) 373-9590

Email:

kwilliams@williamsteusink.com

Sworn and subscribed

before me this 15 day of

Notary Public

100/100.9 618#

Commission Expiration Date: 69

99:91 1202/91/90

From:THE UPS STORE #6023

# NOTARIZED AUTHORIZATION BY PROPERTY OWNER FOR REPRESENTATION

4953 Pepperwood Drive, Stone Mountain, DeKalb County, Georgia 30088 Tax Parcel ID No. 18 039 03 044

I, HICKS INVESTMENT CORPORATION, state that I am the current owner of that certain real property located at 4953 Pepperwood Drive, Stone Mountain, DeKalb County, Georgia 30088 (Tax Parcel ID No. 18 039 03 044) (the "Property), which is the subject matter of the attached Application. I authorize the persons and firm named below to act as Applicant and my representative in pursuit of this Application, in all matters related to zoning, permitting, planning, building, and development.

Name of Applicant: R. Kyle Williams

Name of Firm:

Williams Teusink, LLC

Address:

The High House

309 Sycamore Street Decatur, Georgia 30030

Telephone No.:

(404) 373-9590

Email:

kwilliams a williamstensink.com

HICKS INVESTMENT CORPORATION

RAYMOND HICKS

Sworn and subscribed June 2021

un R. adamos

DAWN R. ADAMSON Commission Expires November 7, 2022

before me this 5 day of March, 2620.

(CORPORATE SEAL)

Commission Expiration Date: 11-7-2022

# NOTARIZED AUTHORIZATION BY PROPERTY OWNER FOR REPRESENTATION

4964 Rockbridge Road, Stone Mountain, DeKalb County, Georgia 30088
Tax Parcel ID No. 18 039 03 027

4962 Rockbridge Road, Stone Mountain, DeKalb County, Georgia 30088
Tax Parcel ID No. 18 039 03 038

WE, RAYMOND KEITH HICKS and DENISE ELAINE HICKS, state that we are the current owners of those certain real properties located at 4964 Rockbridge Road, Stone Mountain, DeKalb County, Georgia 30088 (Tax Parcel ID No. 18 039 03 027) and 4962 Rockbridge Road, Stone Mountain, DeKalb County, Georgia 30088 (Tax Parcel ID No. 18 039 03 038) (collectively, the "Property), which are the subject matter of the attached Application. I authorize the persons and firm named below to act as Applicant and my representative in pursuit of this Application, in all matters related to zoning, permitting, planning, building, and development.

Name of Applicant: R. Kyle Williams

Name of Firm:

Williams Teusink, LLC

Address:

The High House 309 Sycamore Street Decatur, Georgia 30030

Telephone No.:

(404) 373-9590

Email:

kwilliams@williamsteusink.com

RAYMOND KEITH HICKS

DAWN R. ADAMSON DeKalb County My Commission Expires November 7, 2022

mud Keith Hales

Vaint Nicks

Sworn and subscribed

before me this \ \ \ day of June, 2021.

Notary Public

Commission Expiration Date: 11-7-2-22

Sworn and subscribed

before me this 5 day of June, 2021.

Notary Public DENISE ELAINE HICKS

Commission Expiration Date: 11-7-2022

DAWN R. ADAMSON
DeKalb County
My Commission Expires
November 7, 2022

# NOTARIZED AUTHORIZATION BY PROPERTY OWNER FOR REPRESENTATION

4994 Rockbridge Road, Stone Mountain, DeKalb County, Georgia 30088

Tax Parcel ID No. 18 039 03029

4998 Rockbridge Road, Stone Mountain, DeKalb County, Georgia 30088

Tax Parcel ID No. 18 039 03 112

I, FRED BIOUST, state that I am the Executor of the Estate of Runell S. Bioust of certain real properties located at 4994 Rockbridge Road, Stone Mountain, DeKalb County, Georgia 30088 (Tax Parcel ID No. 18 039 03029) and 4998 Rockbridge Road, Stone Mountain, DeKalb County, Georgia 30088 (Tax Parcel ID No. 18 039 03 112) (collectively the "Property), which are the subject matter of the attached Application. I authorize the persons and firm named below to act as Applicant and my representative in pursuit of this Application, in all matters related to zoning, permitting, planning, building, and development.

Name of Applicant: R. Kyle Williams

Name of Firm: Williams Teusink, LLC

Address: The High House 309 Sycamore Street

Decatur, Georgia 30030

Telephone No.: (404) 373-9590

Email: kwilliams@williamsteusink.com

Biourt

FRED BIOUST

Sworn and subscribed

before me this 4 day of June, 2021.

Notary Public Congruession Backation Date: 00 25

April 6, 2025

EATINES

pr 996

T STAY

Authentisign ID: AB5B32AC-A8EE-401C-BB5F-57866B98FB27

# NOTARIZED AUTHORIZATION BY PROPERTY OWNER FOR REPRESENTATION

5046 Rockbridge Road, Stone Mountain, DeKalb County, Georgia 30088 Tax Parcel ID No. 18 039 03 110

I, PAUL J. BIOUST, state that I am the current owner of that certain real property located at 5046 Rockbridge Road, Stone Mountain, DeKalb County, Georgia 30088 (Tax Parcel ID No. 18 039 03 110) (the "Property), which is the subject matter of the attached Application. I authorize the persons and firm named below to act as Applicant and my representative in pursuit of this Application, in all matters related to zoning, permitting, planning, building, and development.

Name of Applicant:

R. Kyle Williams

Name of Firm:

Williams Teusink, LLC

Address:

The High House

309 Sycamore Street

Decatur, Georgia 30030

Telephone No.:

(404) 373-9590

Email:

kwilliams@williamsteusink.com

PAUL J. BIOUST

Sworn and subscribed

before me this Uttay of June, 2021.

Notary Public

Commission Expiration Date:



404.371.2155 (o) 404.371.4556 (f) DeKalbCountyGa.gov Clark Harrison Building 330 W. Ponce de Leon Ave Decatur, GA 30030

# DEPARTMENT OF PLANNING & SUSTAINABILITY

## DISCLOSURE OF CAMPAIGN CONTRIBUTION

In accordance with the Conflict of Interest in Zoning Act, OCGA Chapter 36-67A, the following questions <u>must</u> be answered.

Have you, the applicant, made \$250.00 or more in campaign contribution to a local government official within two years immediately preceding the filling of this application?

Yes	Х	No	*

If the answer is yes, you must file a disclosure report with the governing authority of DeKalb County showing:

- 1. The name and official position of the local government official to whom the campaign contribution was made.
- 2. The dollar amount and description of each campaign contribution made during the two years immediately preceding the filing of this application and the date of each such contribution.

The disclosure must be filed within 10 days after the application is first filed and must be submitted to the C.E.O. <u>and</u> to the Board of Commissioners of DeKalb County, 1300 Commerce Drive, Decatur, GA 30030.

8/5/21 Robert Patrick \$250

Notary

Signature of Applicant /Date

Check one: Owner\_\_\_\_\_ Agent\_X

Expiration Date/ Seal

1/21/23

<sup>\*</sup>Notary seal not needed if answer is "no".

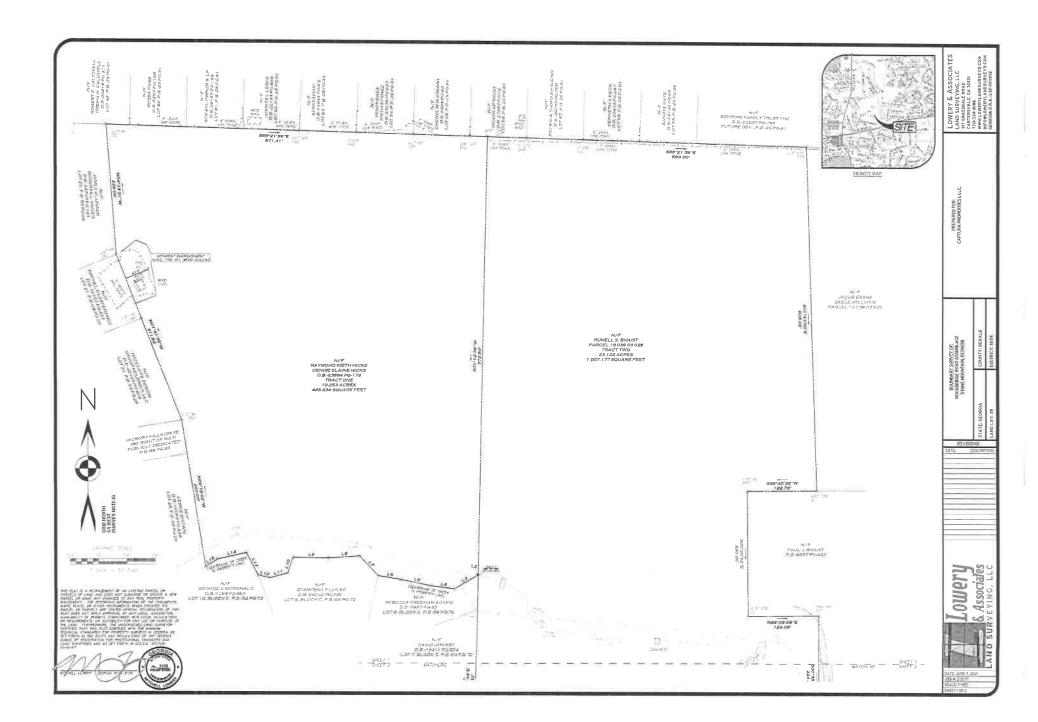
# **CAMPAIGN DISCLOSURE**

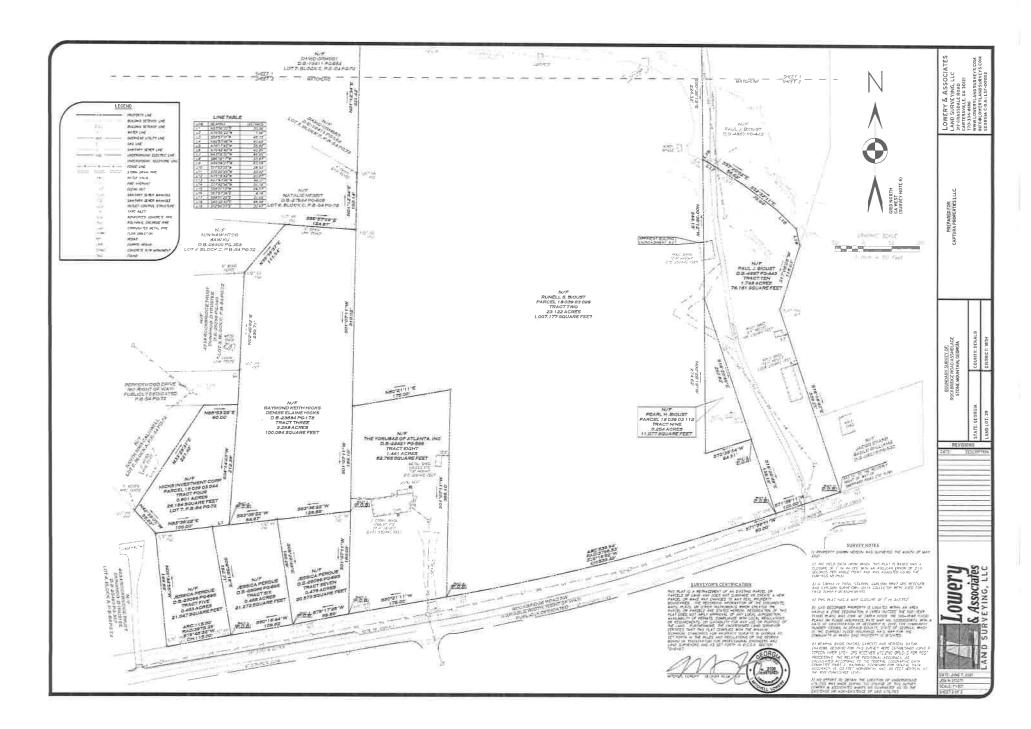
R. Kyle Williams and the law firm of WILLIAMS TEUSINK, LLC, have been retained to represent Applicant before DEKALB COUNTY, GEORGIA. Pursuant to the provisions of O.C.G.A. § 36-76A-3, please find below a list of the contributions made by the above-named individuals, or the law firm of WILLIAMS TEUSINK, LLC in the past two years, aggregating \$250.00 or more, to local government officials who may review this application.

Date	Government Official	Position	Description	Amount
8/27/2021	Larry Johnson	DeKalb County	Re-Election	\$500.00
		Commissioner	Campaign	
8/5/2021	Robert Patrick	DeKalb County	Re-Election	\$250.00
		Commissioner	Campaign	

# LISTING OF SUBJECT PROPERTIES

Property Address	Tax Parcel Identification Number	Owner(s)				
4946 Rockbridge Road Stone Mountain, Georgia 30088	Jessica Perdue					
4953 Pepperwood Drive Stone Mountain, Georgia 30088	18 039 03 044	Hicks Investment Corporation				
4960 Rockbridge Road Stone Mountain, Georgia 30088	18 039 03 040	Jessica Perdue				
4962 Rockbridge Road Stone Mountain, Georgia 30088	18 039 03 038	Raymond Keith Hicks and Denise Elaine Hicks				
4964 Rockbridge Road Stone Mountain, Georgia 30088	18 039 03 027	Raymond Keith Hicks and Denise Elaine Hicks				
4972 Rockbridge Road Stone Mountain, Georgia 30088	18 039 03 039	Jessica Perdue				
4994 Rockbridge Road Stone Mountain, Georgia 30088	18 039 03 029	Estate of Runell Bioust				
4998 Rockbridge Road Stone Mountain, Georgia 30088	18 039 03 112	Estate of Runell Bioust				
5046 Rockbridge Road Stone Mountain, Georgia 30088	18 039 03 110	Paul J. Bioust				





#### SITE NOTES:

- THE SITE CONTAINS: 1,730,520 SQ FT = 39.726 ACHES TOTAL DISTURBED ACREAGE: TBQ ACRES
- STE ADDRESS: 4962, 4964, 4994, 4998 AND 5046, ROCKBRIDGE ROAD, STONE MOUNTAIN, DEKALB COUNTY, GA 3008B,
- SUPPLY INCOMATION TAKES FROM SOFTE'S FESTIGNARD BY LONGRY & ASSOCIATES LAW SOFTE'S MALE WAS ASSOCIATED AND ALL AND ADMITTANCE AND ALL AND ADMITTANCE AND ALL A

RSM

TO THE BEST OF OUR KNOWLEDGE, THERE NO CEMETERES, ARCHITECTURAL OR ARCHITECTURAL CREATER CONTINUENCE OF THE PERCENT THAT THESE LANGUAGE OF THE PROPERTY OF THE PROPERTY OF THE PROPERTY FOR REVIEW AND AMERICANCE OF CONTRUCTION PLANS.

#### ZONING CONFORMANCE:

SITE ZONING:

MINIMUM LOT SIZE: 5,000 SF

LOT WIDTH: 50 FEET

BUILDING SETBACKS

FRONT SETBACK: 20 FEET

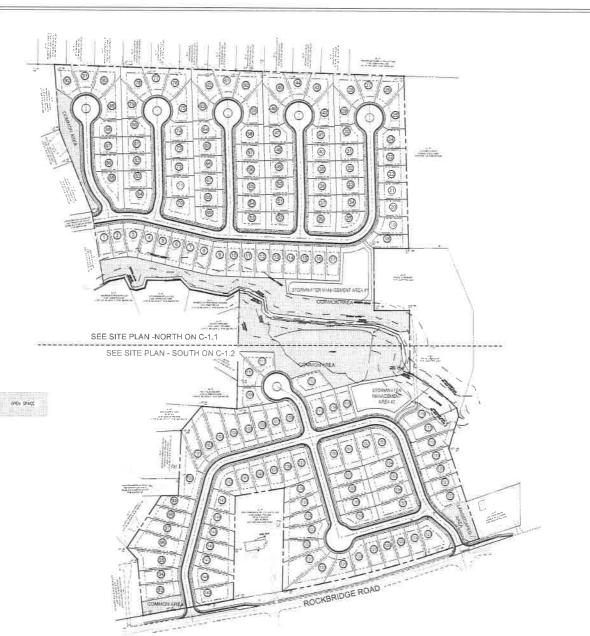
SIDE SETBACK: 5 FEET MIN. REAR SETBACK: 20 FEET

### OPEN SPACE CALCULATIONS:

- 1. TOTAL SITE AREA: 1,730,520 SQ FT = 39,726 ACRES
- 2. SPEN SPING SHOWN ON THE PLAN + 212,001 SQFT. + 4,561 KORS
- 3. PERCENT OPEN SPACE AREA = (4,887/39,726)\*100 = 12.30%

### DENSITY CALCULATION:

- 1 TOTAL SITE AREA: 1,730,520 SQ FT = 39,726 ACRES
- 5. MANGET OF PROPOSED LIMITS HET.
- 3. SITE DONSITY = (161/39.726) = 4.05 UNITS PER ACRE





S.F.H. LOTS - RSM NORTH: 92 LOTS SOUTH: 69 LOTS TOTAL: 161 LOTS



SITE PLAN

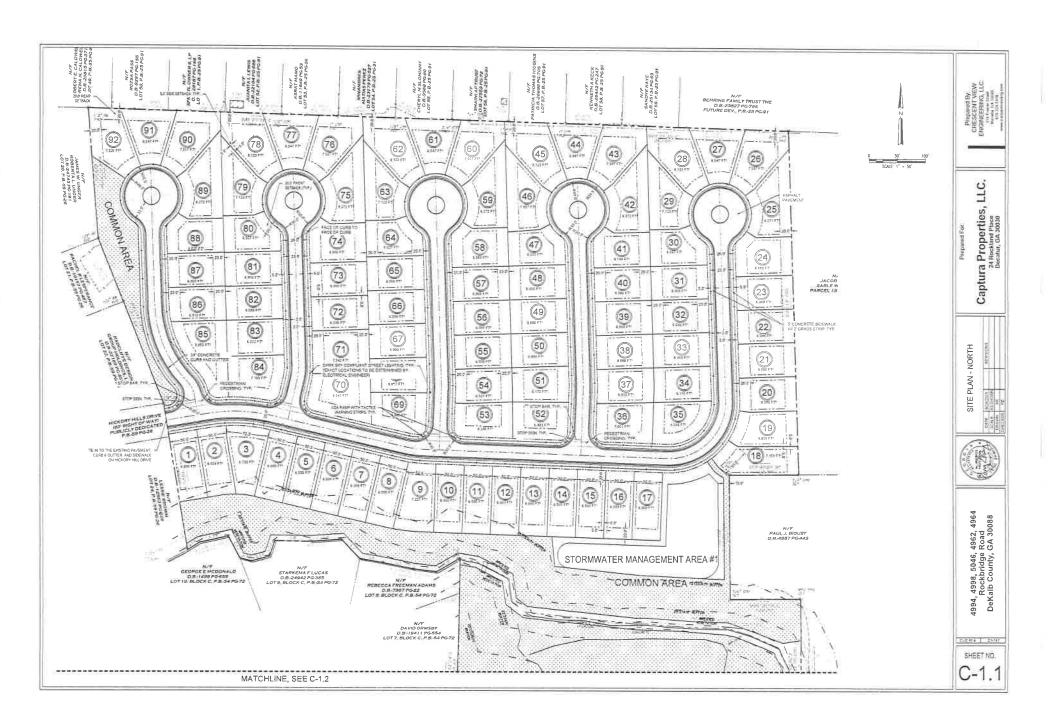
LLC.

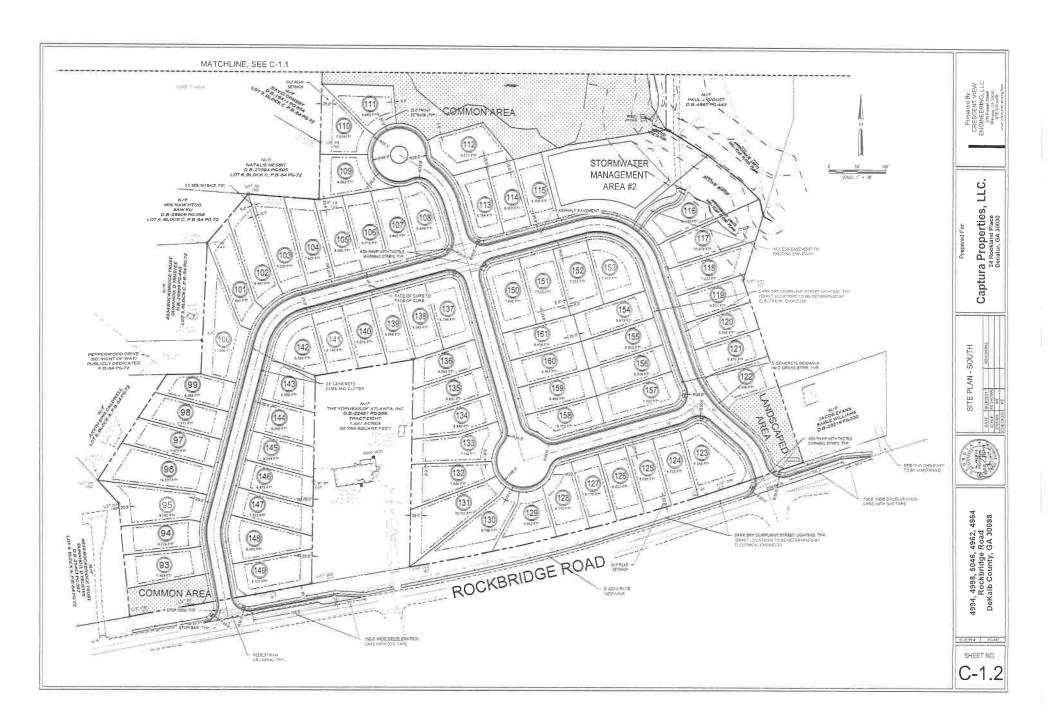
Captura Properties, 24 Rockfard Place. Decatur, GA 30030

4964 4994, 4998, 5046, 4962, 4964 Rockbridge Road DeKalb County, GA 30088

D45 H # . 1 214 SHEET NO.

C-1





BEGINNING at a point marked by an iron pin on the northwest side of Rockbridge Road, with a present right-of-way width of 100 feet, 504 feet northeasterly and along the northwest side of said Rockbridge Road from the east right-of-way line of Hickory Hills Drive, with a present right-of-way width of 60 feet, and running thence North 78 degrees 43 minutes east and along the northwest side of Rockbridge Road a distance of 175 feet to a point marked by an iron pin; thence North 00 degrees, 31 minutes West 365.1 feet to a point marked by an iron pin; thence South 78 degrees 43 minutes West 175 feet to a point marked by an iron pin; and thence South 00 degrees 31 minutes East 365.1 feet to a point marked by an iron pin; and thence South 00 degrees 31 minutes East Rockbridge Road and the point of beginning.

This being the same property conveyed to Alfred F. Bloust by deed recorded in Deed Book 4127, page 435, DeKalb County, Georgia Records.

DeXalb County, Georgia Real Estate Transfer Tax

aid \$ NONE

CLERK SUPERIOR COURT

Deputy Clark -

2021158123 DEED BOOK 29743 Pg 722 Debra DeBerry Clerk of Superior Court DeKalb County, Georgia

### EXHIBIT "A"

ALL THAT TRACT OR PARCEL OF LAND lying in and being located in Land Lot 39, District 18, Dekalb County, Georgia, and being more particularly described as follows:

Commencing at the intersection of the West right of way line of Sheppard Road (having a publicly dedicated 70 right of way) and the North right of way line of Rockbridge Road (having a publicly dedicated variable width right of way); thence leaving said West right of way line of Sheppard Road and along said North right of way line of Rockbridge Road 543.73 feet west to a 5/8 inch capped rebar set, said rebar being the TRUE POINT OF BEGINNING.

Thence continuing along said North right of way line of Rockbridge Road South 71 degrees 39 minutes 11 seconds West a distance of 120.00 feet to a 5/8 inch capped rebar set; thence leaving said North right of way line of Rockbridge Road North 18 degrees 20 minutes 49 seconds West a distance of 138.19 feet to a 5/8 inch capped rebar set; thence North 18 degrees 20 minutes 49 seconds West a distance of 262.82 feet to a 5/8 inch capped rebar set; thence North 00 degrees 38 minutes 12 seconds West a distance of 244.13 feet to a point in the centerline of a creek; thence continuing along the centerline of said creek the following courses and distances; South 67 degrees 57 minutes 36 seconds East a distance of 8.18 feet to a point; South 58 degrees 01 minutes 20 seconds East a distance of 21.65 feet to a point; South 57 degrees 20 minutes 02 seconds East a distance of 56.62 feet to a point; South 52 degrees 32 minutes 11 seconds East a distance of 72.64 feet to a point; South 45 degrees 32 minutes 43 seconds East a distance of 46.49 feet to a point; South 12 degrees 50 minutes 07 seconds East a distance of 30.47 feet to a point; thence leaving said centerline of creek South 17 degrees 08 minutes 29 seconds West a distance of 118.63 feet to a 5/8 inch capped rebar set; thence South 18 degrees 18 minutes 42 seconds East a distance of 339.25 feet to a 5/8 inch capped rebar set, said rebar being the TRUE POINT OF BEGINNING.

ALL THAT TRACT or parcel of land lying and being in Land Lot 39, of the 18th District, DeKalb County, Georgia, being 3 separate lots lying along Rockbridge Road being described on that certain Survey for Jessica Perdue dated January 8, 2020 and recorded in Plat Book 281, page 118, DeKalb County, Georgia records, which plat is made a part hereof and incorporated herein by reference, and said lots being known as Parcel No. 18 039 03 041 known as 4946 Rockbridge Road and Parcel No. 18 039 03 040 known as 4960 Rockbridge Road and Parcel No. 18 039 03 039 known as 4972 Rockbridge Road, according to the current system of numbering in DeKalb County. Said Lots also showing as Excluded in Block A on that certain Plat for Hickory Hills Estates recorded in Plat Book 54, Page 72, DeKalb County, Georgia Records.

ALL THAT TRACT or parcel of land lying and being in Land Lot 39, of the 18th District, DeKalb County, Georgia, being 3 separate lots lying along Rockbridge Road being described on that certain Survey for Jessica Perdue dated January 8, 2020 and recorded in Plat Book 281, page 118, DeKalb County, Georgia records, which plat is made a part hereof and Incorporated herein by reference, and said lots being known as Parcel No. 18 039 03 041 known as 4946 Rockbridge Road and Parcel No. 18 039 03 040 known as 4960 Rockbridge Road and Parcel No. 18 039 03 039 known as 4972 Rockbridge Road, according to the current system of numbering in DeKalb County. Said Lots also showing as Excluded in Block A on that certain Plat for Hickory Hills Estates recorded in Plat Book 54, Page 72, DeKalb County, Georgia Records.

# EXHIBIT A

ALL THAT TRACT OR PARCEL OF LAND lying and being in Land Lot 39 of the 18th District of Dekalb County, Georgia, and being more particularly described as follows:

TO ARRIVE AT THE TRUE POINT OF BEGINNING, begin at the corner formed by the intersection of the northwesterly side of Rockbridge Road (80 foot Right-of-Way) and the westerly side of Sheppard Road (70 foot Right-of-Way), thence southwesterly along the northwesterly side of Rockbridge Road 663.73 feet to an iron pin; thence north 18 degrees 00 minutes 47 seconds west 138.19 feet to the TRUE POINT OF BEGINNING and from said TRUE POINT OF BEGINNING, run thence north 18 degrees 00 minutes 47 seconds west 262.82 feet to an iron pin; thence north 00 degrees 18 minutes 10 seconds west 688.45 feet; thence south 90 degrees 00 minutes 00 seconds east 137.10 feet to a point in lake; thence south 22 degrees 14 minutes 56 seconds east 237.70 feet to a point in lake; thence south 00 degrees 02 minutes 09 seconds east 203.86 feet to a point in lake; thence south 17 degrees 28 minutes 59 seconds west 300.0 feet to an iron pin; thence south 17 degrees 58 minutes 12 seconds east 199.40 feet to an iron pin; thence south 71 degrees 11 minutes 50 seconds west 120.11 feet to the TRUE POINT OF DEGINNING, being Lot 6 as shown on plat of survey of the property of Paul J. Bioust and Alfred F. Bioust 111, made by Richard T. Conner, July 2, 1983 and revised December, 1983, and containing 3.7536 Acres.

#### EXHIBIT "A"

All that tract or parcel of land lying and being in Land Lot 125 of the 18th District of DeKalb County, Georgia, being more particularly described as follows:

BEGINNING at a 1" open top pipe found on the northerly right-of-way line of Central Drive (a 40-foot right-of-way) 463.0 feet westerly as measured along the northerly right-of-way line of Central Drive, if extended, from its intersection with the center line of Forest Avenue (also known as Forrest Avenue); running thence along the northerly right-of-way line of Central Drive north 89 degrees 40 minutes 35 seconds west 113.8 feet to a 1" open top pipe found; running thence north 09 degrees 15 minutes 00 seconds west 246.8 feet to a 1" crimp top pipe found; running thence south 58 degrees 24 minutes 00 seconds east 221.0 feet to a point; running thence south 26 degrees 53 minutes 00 seconds west 68.0 feet to a 1" open top pipe found; running thence south 03 degrees 23 minutes 00 seconds west 67.9 feet to the POINT OF BEGINNING; and being improved property known as 5204 Central Drive, according to the present system of numbering property in the City of Stone Mountain, DeKalb County, Georgia. The above-described property is more particularly shown and delineated on survey by The Carter Group, Inc., bearing the seal of James H. Carter, G.R.L.S. & 1999, dated May 4, 1994.

RDDW 8202 Bart 185

### Exhibit "A"

Parcel 1: All that tract or parcel of land lying and being in Land Lot 39 of the 18<sup>th</sup> District of DeKalb County, Georgia and being 2.5 acres, more or less, as more particularly shown on the map attached hereto as Exhibit A-1 and incorporated herein by this reference and being further identified as Map Parcel Number 18-39-3-38, 4962 Rockbridge Road, according to the tax records of the DeKalb County Tax Commissioner.

And

Parcel 2: All that tract or parcel of land lying and being in Land Lot 39 of the 18<sup>th</sup> District of DeKalb County, Georgia and being 10.1 acres, more or less, as more particularly shown on the map attached hereto as Exhibit A-1 and incorporated herein by this reference and being further identified as Map Parcel Number 18-39-3-27, 4964 Rockbridge Road, according to the tax records of the DeKalb County Tax Commissioner.

And

Parcel 3: All that tract or parcel land lying and being in Land Lot 39 of the 18<sup>th</sup> District of DeKalb County, Georgia together with all improvements thereon, as more particularly shown on the map attached hereto as Exhibit A-1 and incorporated herein by this reference and being further identified as Map Parcel Number 18-39-3-28, 4934 Rockbridge Road, according to the tax records of the DeKalb County Tax Commissioner.

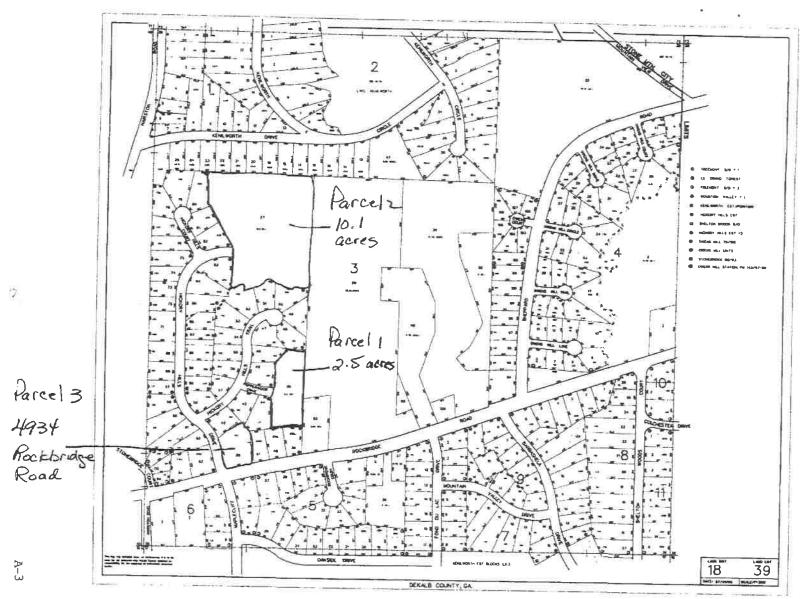
And

Parcel 4: All that tract or parcel of land lying and being in the City of Stone Mountain in Land Lot 89 of the 18<sup>th</sup> District of DeKalb County, Georgia being identified as Map Parcel Numbers 18-89-17-12 and 18-89-17-13 according to the tax records of the DeKalb County Tax Commissioner and described as follows:

ALL THAT TRACT OR PARCEL of land lying and being in Land Lot 89 of the 18th District, City of Stone Mountain, DeKalb County, Georgia, being more particularly described as follows:

TO FIND THE POINT OF BEGINNING, commence at an iron pin at the point of intersection of the easterly right of way line of Fourth Street (40 foot right of way), and the northerly right of way line of Venable Street (30 foot right of way); thence along the easterly right of way line of Fourth Street North 09 degrees 04 minutes 56 seconds West a distance of 504.00 feet to an iron pin and THE POINT OF BEGINNING.

FROM THE POINT OF BEGINNING THUS ESTABLISHED, thence continue along said easterly right of way line of Fourth Street North 07 degrees 46 minutes 03 seconds West a distance of 365.77 feet to a concrete monument; thence leaving said easterly right of way line of Fourth Street and proceed North 80 degrees 58 minutes 29 seconds East a distance of 327.09 feet to a concrete monument; thence South 09 degrees 25 minutes 42 seconds East a distance of 375.71 feet to a concrete monument; thence South 82 degrees 40 minutes 24 seconds West a distance of 337.91 feet to an iron pin on the easterly right of way line of Fourth Street and THE POINT OF BEGINNING: said property being shown as a 2.829 Acres (123,241 square feet), tract of land on a survey for AirTouch Cellular of Georgia prepared by Registered Land Surveyors, Inc., certified by Claude S. Brown, Georgia Registered Land Surveyor No. 2420, dated July 17, 1995, which certain survey is incorporated herein by this reference and made a part hereof.



8xh.b+ A-1

DEED BOOK 23684 Pal83
Debra Debarry
Clark of Superior Court
DeKalb Counts/ Georgia

BEGINNING at a point marked by an iron pin on the northwest side of Rockbridge Road, with a present right-of-way width of 100 feet, 504 feet northeasterly and along the northwest side of said Rockbridge Road from the east right-of-way line of Hickory Hills Drive, with a present right-of-way width of 60 feet, and running thence North 78 degrees 43 minutes east and along the northwest side of Rockbridge Road a distance of 175 feet to a point marked by an iron pin; thence North 00 degrees, 31 minutes West 365.1 feet to a point marked by an iron pin; thence South 78 degrees 43 minutes West 175 feet to a point marked by an iron pin; and thence South 00 degrees 31 minutes East 365.1 feet to a point marked by an iron pin on the northwest side of Rockbridge Road and the point of beginning, and as shown and delineated on that plat of survey by L. Mercer Brown, registered property surveyor, for ALFRED F. BIOUST dated August 22, 1979, and which is attached hereto, marked Exhibit "A", incorporated herein by reference and made a part of this description.

This being a portion of the property conveyed to Runell S. Bioust, S/P/A Runnell Broust, by deed recorded in Deed Book 664, page 455, and Deed Book 757, page 476, DeKalb County, Georgia Records.







UNIT A-INTERIOR - 6000 SF LOT

3 BED/ 3.5 BATH/ 2 CAR GARAGE
2475 TOTAL HEATED SF
SITE ZONING: RSM
36% LOT COVERAGE
20' FRONT SETBACK
20' REAR SETBACK
5' MIN .SIDE SETBACK



# FRONT ELEVATION

1/8" = 1'-0"



**REAR ELEVATION** 

1/8" = 1'-0"

SECOND FLOOR PLAN 1155 HEATED SF 1/8" = 1'-0"

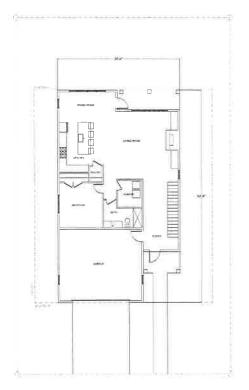


Prepared By: LUIS MATALON, AIA

> Captura Properties, LLC. 24 Reckland Place Decatur, 64 30030

.994, 4998, 5046, 4962, 4964 Rockbridge Road DeKalb County, GA 30088

A1



FIRST FLOOR PLAN 1240 HEATED SF

1/8" = 1'-0"



FRONT ELEVATION



REAR ELEVATION

1/8" = 1'-0"

1/8" = 1'-0"

SECOND FLOOR PLAN 1235 HEATED SF



Captura Properties, LLC. 24 Rockland Place Decatur, GA 30030

Prepared By: LUIS MATALON, AIA

4994, 4998, 5046, 4962, 4964 Rockbridge Road DeKalb County, GA 30088

UNIT B- INTERIOR - 6000 SF LOT 3 BED/ 3 BATH/ 2 CAR GARAGE 2475 TOTAL HEATED SF SITE ZONING: RSM 30% LOT COVERAGE 20' FRONT SETBACK 20' REAR SETBACK

5' MIN ,SIDE SETBACK





FRONT ELEVATION

1/8" = 1'-0"



Captura Properties, LLC. 24 Rockland Place Decaute, GA 30030



4994, 4998, 5046, 4962, 4964 Rockbridge Road DeKalb County, GA 30088



SECOND FLOOR PLAN 1050 HEATED SF

UNIT C- CORNER CUL-DE-SAC- 8372 SF LOT 3 BED/ 3.5 BATH/ 2 CAR GARAGE 2071 TOTAL HEATED SF SITE ZONING: RSM 25% LOT COVERAGE 20' FRONT SETBACK

20' REAR SETBACK 5' MIN .SIDE SETBACK 1/8" = 1'-0"



**REAR ELEVATION** 

1/8" = 1'-0"

EEE BES









