

DeKalb County Department of Planning & Sustainability

178 Sams Street,

Decatur, GA 30030

(404) 371-2155 / www.dekalbcountyga.gov/planning

Planning Commission Hearing Date: November 1, 2022 Board of Commissioners Hearing Date: November 17, 2022

STAFF ANALYSIS

Case No.:	Z-22-1246095	Agenda #: 2022-2264
Location/Address:	1602 Scott Boulevard & 2488 Blackmon Drive	Commission District: 02 Super District: 06
Parcel ID(s):	18-049-01-013, -012	
Request:	Rezone from the R-75 (Residential Medium Lo Density Residential-2) Zoning District to allow townhomes.	
Property Owner(s):	Alfred Sims Goldsmith	
Applicant/Agent:	Andrew Rutledge	
Acreage:	0.92 acres	
Existing Land Use:	Residential	
Surrounding Properties:	North: MR-1 East: C-2 & MU-5 South: MU-4 N	West: R-75
Comprehensive Plan:	TC X Consi	istent Inconsistent

<u>Staff Recommendation</u>: Full cycle deferral.

The applicant is requesting a rezoning from the R-75 (Residential Medium Lot-75) Zoning District to MR-2 (Medium Density Residential-2) Zoning District for development of a 15-unit townhome community. The requested rezoning to MR-2 is consistent with the *Comprehensive Plan*. The subject property is located in the Town Center (TC) future land use character area, which includes MR-2 as a permissible zoning district (pg. 93). Also, the subject property is located in Tier II of the *Medline LCI Plan* study area. Recommendations for Tier II include medium density residential uses, 2-4 story buildings, and a density range of 15-20 dwelling units per acre (15-20DUs/acre). The proposal is consistent with the small area plan.

The proposed zoning appears to be suitable based on its surroundings. The proposal provides an appropriate land use transition from more intense uses/zoning across Scott Boulevard to nearby single-family, detached residential uses west of the subject property. Moreover, the subject property abuts a condominium development to its north.

Initial regulatory findings include lack of details regarding proposed underground stormwater management. School impacts, at all levels, are estimated to be minimal.

Cursory zoning review of the proposed site plan revealed the following:

• The applicant is requesting a density bonus of 6 dwelling units per acre (6 DUs/acre) for a maximum density of 18 dwelling units per acre (18 DUs/acre). In exchange for the density bonus, the applicant proffers the installation of a pocket park and a pedestrian path as enhanced open space.

• It is unclear if the townhomes will be fee simple lots or condominiums. This declaration will directly affect the application of the appropriate front and rear setbacks.

• A 50-foot, Type C vegetated buffer is required adjacent to MR-1 and R-75 zoned properties. Variances will be required, based on the present design.

• Proposed parking is adequate.

Based upon review of Section 7.3.5. (D & H) of the *Zoning Ordinance*, staff recommends a full-cycle deferral to the December/January zoning cycle to allow for further consideration and refinement of this proposal.



DEKALB COUNTY GOVERNMENT PLANNING DEPARTMENT DISTRIBUTION FORM

NOTE: PLEASE RETURN ALL COMMENTS VIA EMAIL OR FAX TO EXPEDITE THE PROCESS TO MICHELLE ALEXANDER <u>mmalexander@dekalbcountyga.gov</u> AND/OR LASONDRA HILL <u>lahill@dekalbcountyga.gov</u>

COMMENTS FORM: PUBLIC WORKS WATER AND SEWER

Case No.: Z-22-1246095	
Parcel I.D. #:	
Address: 1602 SCOTT BLVD	
DECATUR, GA 30033	
WATER:	
Size of existing water main: <u>6"</u> Cl	(adequate/inadequate)
Distance from property to nearest main: <u>adjacent</u>	
Size of line required, if inadequate:	
SEWER:	
Outfall Servicing Project: South Fork Peachtree Cre	ek
Is sewer adjacent to property: Yes (x) No () If no, distan	ce to nearest line:
Water Treatment Facility: Atlanta	() adequate () inadequate
Sewage Capacity; <u>40</u> (MGPD)	Current Flow: <u>36</u> (MGPD)
COMMENTS:	

Signature: <u>Yola Lewis</u>

DEKALB COUNTY

Board of Health

-14 0,00

10/17/2022

To: Ms. Madolyn Spann, Planning Manager Mr. John Reid, Senior Planner
From: Ryan Cira, Environmental Health Manager
Cc: Alan Gaines, Technical Sevices Manager
Re: Rezone Application Review

General Comments:

DeKalb County Health Regulations prohibit use of on-site sewage disposal systems for

- multiple dwellings
- food service establishments
- hotels and motels
- commercial laundries
- funeral homes
- schools
- nursing care facilities
- personal care homes with more than six (6) clients
- child or adult day care facilities with more than six (6) clients
- residential facilities containing food service establishments

If proposal will use on-site sewage disposal, please contact the Land Use Section (404) 508-7900.

Any proposal, which will alter wastewater flow to an on-site sewage disposal system, must be reviewed by this office prior to construction.

This office must approve any proposed food service operation or swimming pool prior to starting construction.

Public health recommends the inclusion of sidewalks to continue a preexisting sidewalk network or begin a new sidewalk network. Sidewalks can provide safe and convenient pedestrian access to a community-oriented facility and access to adjacent facilities and neighborhoods.

For a public transportation route, there shall be a 5ft. sidewalk with a buffer between the sidewalk and the road. There shall be enough space next to sidewalk for bus shelter's concrete pad installation.

Since DeKalb County is classified as a Zone 1 radon county, this office recommends the use of radon resistant construction.

DeKalb County Board of Health

DeKalb County Board of Health

404.508.7900 • www.dekalbhealth.net

10/17/2022

N13 2022-2263 Z-22-1246093 18-267-01-004, 18-267-01-007, 18-267-01-008 3375 Northeast Expy, Chamblee, GA 30341 Amendment - Please review general comments. - Note: This property may be on septic. Based on our records several surrounding properties have septic system installed. Our office does not have records that indicates installation. N14 2022-2264 Z-22-1246095 18-049-01-012, 18-049-01-013 1620 Scott Blvd., Decatur, GA 30033 Amendment - Please review general comments. Note: This property may be on septic. Based on our records several surrounding properties have septic system installed. Our office does not have records that indicates installation. N15 2022 2265 Z22-1246096 15-248-09-015 2739 Craigie Ave., Decatur, GA 30030 Amendment - Please review general comments. N16 2022-2268 SLUP-22-1246099 15-224-09-062 1193 Sherrington Drive, Stone Mountain, GA 30083

Amendment

-

- Please review general comments.



Development Service Center 178 Sams Street Decatur, GA 30030 <u>www.dekalbcountyga.gov/planning</u> 404-371-2155 (o); 404-371-4556 (f)

T DEPARTMENT OF PLANNING & SUSTAINABILITY

Chief Executive Officer Michael Thurmond Director Andrew A. Baker, AICP

Zoning Comments – October 2022

- **N1.** No package to review.
- N2. 1845 Lawrenceville Hwy. Lawrencville Hwy is a state route. GDOT review and approval required prior to permitting. Lawrenceville Hwy is classified as a major arterial. Requires a right of way dedication of 50 feet from centerline OR such that all public infrastructure is within right of way, whichever greater. Add ADA Ramps and a pedestrian crossing across Jordan Lane. Requires a 5-foot landscape strip with a 10 foot multi-use path. No poles may remain within the limits of the path. Requires pedestrian scale streetlights. Jordan Lane is classified as a local road. Requires a right of way dedication of 27.5 feet from centerline OR such that all public infrastructure greater. Requires 12-foot travel lane from centerline with curb and gutter. Requires a 5-foot landscape strip with a 5-foot sidewalk. Requires pedestrian scale streetlights. No poles may remain within the limits of the sidewalk. Driveway on Jordan Lane cannot be relocated without Transportation approval- proposed location acceptable.
- N3. 1251 Robinwood Rd. Build 5 foot sidewalks in front of the subject property and extend to Lawrenceville Hwy within the current right of way. Robinwood Rd is classified as a local road. Requires a right of way dedication of 27.5 feet from centerline OR such that all public infrastructure is within right of way, whichever greater. Requires 12 foot travel lane from centerline with curb and gutter. Requires a 5 foot landscape strip with a 5 foot sidewalk on right of way. Requires pedestrian scale streetlights. Street parking within the right of way must be approved by Roads & Drainage prior to permitting. No poles may remain within the limits of the sidewalk. Interior streets/alleys must be private.
- N4. 3458 Mountain Drive. Mountain Drive is a state route and requires GDOT review and approval prior to permitting. Requires traffic study to determine required number of lanes and queue lengths at entrances. The study will also determine the need for left turn lanes into the development. Mountain Drive is classified as a collector road. Requires a right of way dedication of 35 from centerline OR such that all public infrastructure is within right of way, whichever greater. Requires a 5 foot landscape strip with a 10 foot multi-use path. No poles may remain within the limits of the path. Requires pedestrian scale streetlights. Speed Limit is 45 mph (per plans). Watch minimum driveway separation spacing in Sec 14-200(6). Speed Limits between 36 to 45mph requires 245 feet of separation between driveways. Developments with 151-300 residential units require 3 access points (Land development Code Sec 14-200(5).) Suggest that if you are seeking a variance that you do it within the zoning process. Interior street must be private.
- N5. 6168 Marbut Rd. No parking allowed on Marbut Road.
- N6/N7. 2179 Bouldercrest Road. Bouldercrest Road is classified as a major arterial. Requires a right of way dedication of 50 from centerline OR such that all public infrastructure is within right of way, whichever greater. Replace curbing along property frontage. Requires a 5 foot landscape strip with a 10 foot mulituse path. No poles may remain within the limits of the path. Requires pedestrian scale streetlights. No Parking allowed within the right of way.
- **N8. 3507 Memorial Drive.** Memorial Drive is a state route. GDOT review and approval required prior to permitting. No comment. Based on the plan, this site it interior to the property and not adjacent to a right of way.

- **N9. 311 South Howard St.** (They have the wrong address on the application. It is 211 South Howard Street.) Memorial Drive is a state route within the City of Atlanta. Both agencies will have to review and approve the requirements prior to permitting. For DeKalb: Memorial Drive requires a right of way dedication of 50 foot from centerline OR such that all public infrastructure is within right of way, whichever greater. Requires a 5 foot landscape strip with a 10 foot mulituse path. No poles may remain within the limits of the path. Requires pedestrian scale streetlights. DeKalb Transportation will defer to the City of Atlanta comments for right of way dedication of 35 feet from centerline OR such that all public infrastructure is a collector street. South Howard Street requires a right of way dedication of 35 feet from centerline OR such that all public infrastructure is within right of way, whichever greater. Requires a 5 foot landscape strip with a 10 foot mulituse path. No poles may remain within right of way, whichever greater. Requires a 5 foot landscape strip with a 10 foot mulituse path. No poles may remain within right of way, whichever greater. Requires a 5 foot landscape strip with a 10 foot mulituse path. No poles may remain within the limits of the path. Requires a 5 foot landscape strip with a 10 foot mulituse path. No poles may remain within the limits of the path. Requires a 5 foot landscape strip with a 10 foot mulituse path. No poles may remain within the limits of the path. Requires pedestrian scale streetlights. Access point must remain at the southern property line on South Howard St. Interior private alley (instead of a shared drive for permitting) must be private. Shared drives not allowed for 6 lots, private alley in this case is allowed.
- N10. 1347 Bermuda Road. By Code- shared driveways can only be for 2 lots. A variance will be necessary to have 6 lots on a shared driveway. Suggestion: widen to 24 feet and make it a private road. Bermuda Road is classified as a collector road. requires a right of way dedication of 35 from centerline OR such that all public infrastructure is within right of way, whichever greater. Requires a 5 foot landscape strip with a 10 foot mulituse path. No poles may remain within the limits of the path. Requires pedestrian scale streetlights. Watch minimum separation of drives/roads in section 14-200(6) based on the speed limit of the road.
- **N11. 8067** Rockbridge Road. No Access on The Trace. Rockbridge Road is classified as a major arterial. Requires a right of way dedication of 50 feet from centerline OR such that all public infrastructure is within right of way, whichever greater. Requires a 5 foot landscape strip with a 10 foot mulituse path. No poles may remain within the limits of the path. Requires pedestrian scale streetlights. The Trace is classified as a local road. Requires a right of way dedication of 27.5 feet from centerline OR such that all public infrastructure is within right of way, whichever greater. Requires a 5 foot landscape strip with a 5 foot sidewalk path. No poles may remain within the limits of the sidewalk. Requires pedestrian scale streetlights. This property is within the interior of a curve. Intersection sight distance exiting the property (based on AASHTO guidance and sealed by a professional engineer) must be met prior to permitting. Guardrail resign must also take place by a professional engineer along the Rockbridge frontage.
- N12. 1065 Fayetteville Rd. Fayetteville Road is classified as a collector road. Requires a right of way dedication of 35 feet from centerline OR such that all public infrastructure is within right of way, whichever greater. Requires a 5 foot landscape strip with a 10 foot mulituse path. No poles may remain within the limits of the path. Requires pedestrian scale streetlights. Graham Circle is classified as a local road. Requires a right of way dedication of 27.5 feet from centerline OR such that all public infrastructure is within right of way, whichever greater. Requires a 12 foot travel lane from centerline of road. Requires a 5 foot landscape strip with a 5 foot sidewalk path. No poles may remain within the limits of the sidewalk. Requires pedestrian scale streetlights. Interior streets are shown on site plan as private. If they become public: Requires a right of way dedication of 55 feet. Requires a 5 foot landscape strip with a 6 foot sidewalk. No poles may remain within the limits of the sidewalk. Requires a right of way dedication of 55 feet. Requires a 5 foot landscape strip with a 6 foot sidewalk. No poles may remain within the limits of the sidewalk. Requires pedestrian scale streetlights.
- **N13. 2255, 3375, 3395 Northeast Expressway.** All access is from GDOT right of way. GDOT review and permits required. Further discussions required around the Peachtree Greenway Trail connection. All public infrastructure must be on right of way.
- N14. 1602 Scott Blvd. Scott Blvd is a state route. GDOT review and approval required prior to permitting. Scott Blvd is classified as a major arterial. Requires a right of way dedication of 50 feet from centerline OR such that all public infrastructure is within right of way, whichever greater. Requires a 5 foot landscape strip with a 10 foot mulituse path. Extend Path to and along Blackmon Drive frontage. No poles may remain within the limits of the path. Requires pedestrian scale streetlights. All interior streets to be private. No access allowed on Blackmon Drive Right in right out only allowed on Scott Blvd- with proper design to prohibit restricted movements.
- N15. 2739 Craigie Ave. No comment.
- N16. 1259 Sheppard Ct. No comment.

N17/N18. Not in package to review.

N19. No comment.

DeKalb County School District Development Review Comments

Submitted to:	DeKalb County	Case #: Parcel #:	Z-22-1246095 18-049-01-012/-013
Name of Development: Location:	Scott Townhomes NW corner of Scott Blvd and Blackmon D	r	
Description:	Proposed 15 townhomes to replace 2 sing	gle family hom	es.

Impact of Development: When fully constructed, this development would be expected to generate 2 students: 0 at Fernbank Elementary School, 0 at Druid Hills Middle School, 0 at Druid Hills High School, 1 at other DCSD schools, and 1 at private school. All three neighborhood schools have capacity for additional students.

Current Condition of Schools	Fernbank Elementary School	Druid Hills Middle School	Druid Hills High School	Other DCSD Schools	Private Schools	Total
Capacity	984	1,170	1,395			
Portables	0	0	0			
Enrollment (Oct. 2022)	741	938	1,352			
Seats Available	243	232	43			
Utilization (%)	75.3%	80.2%	96.9%			
New students from development	0	0	0	1	1	2
New Enrollment	741	938	1,352			
New Seats Available	243	232	43			
New Utilization	75.3%	80.2%	96.9%			

		Attend	Attend other		
		Home	DCSD	Private	
Yield Rates		School	School	School	Total
Elementary		0.0156	0.0060	0.0311	0.0528
Middle		0.0143	0.0048	0.0013	0.0204
High		0.0145	0.0229	0.0013	0.0387
Total		0.0445	0.0337	0.0337	0.1119
Student Calculations					
Proposed Units		15]		
Unit Type		TH			
Cluster	Druid Hill	s High School			
		Attend	Attend other		
		Home	DCSD	Private	
Units x Yield		School	School	School	Total
Elementary		0.23	0.09	0.47	0.79
Middle		0.21	0.07	0.02	0.30
High		0.22	0.34	0.02	0.58
Total		0.66	0.50	0.51	1.67
		Attend	Attend other		
		Home	DCSD	Private	
Anticipated Stud	ents	School	School	School	Total
Fernbank Elementary	School	0	0	1	1
Druid Hills Middle S	chool	0	0	0	0
Druid Hills High So	chool	0	1	0	1
Total		0	1	1	2



DEKALB COUNTY GOVERNMENT PLANNING DEPARTMENT DISTRIBUTION FORM

<u>The following areas below may warrant comments from the Development Division. Please respond</u> accordingly as the issues relate to the proposed request and the site plan enclosed as it relates to Chapter 14. You may address applicable disciplines.

DEVELOPMENT ANALYSIS:

• Storm Water Management

Compliance with the Georgia Stormwater Management Manual, DeKalb County Code of Ordinances 14-40 for Stormwater Management and 14-42 for Storm Water Quality Control (sections have been amended recently; please request the amended chapter), to include Runoff Reduction Volume where applicable is required as a condition of land development permit approval. Use Volume Three of the G.S.M.M. for best maintenance practices. Use the NOAA Atlas 14 Point Precipitation Data set specific to the site. Recommend Low Impact Development features/ Green Infrastructure be included in the proposed site design to protect as much as practicable the statewaters and special flood hazard areas. Conceptual plan doesn't indicate the location of the stormwater management facility. Location of stormwater management shall be shown or compliance with the County stormwater management regulations shall be explained. Additional consideration must be given to the 10% downstream analysis. Runoff Reduction Volume shall be provided unless technical justification is provided regarding the unfeasibility. Strongly recommend investigating the site and identify location where RRv can be provided and re-design/revise the layout to comply with the RRv requirement. Per the County codes, the hydrology analysis must consider the site as wooded for

the pre-development conditions

Flood Hazard Area/Wetlands

The presence of FEMA Flood Hazard Area was not indicated in the County G.I.S. mapping records for the site; and should be noted in the plans at the time of any land development permit application. Encroachment of flood hazard areas require compliance with Article IV of Chapter 14 and FEMA floodplain regulations.

• Landscaping/Tree Preservation

Landscaping and tree preservation plans for any building, or parking lot must comply with DeKalb County Code of Ordinances 14-39 as well as Chapter 27 Article 5 and are subject to approval from the County Arborist.

• Tributary Buffer

State water buffer was not reflected in the G.I.S. records for the site. Typical state waters buffer have a 75' undisturbed stream buffer and land development within the undisturbed creek buffer is prohibited without a variance per DeKalb County Code of Ordinances 14-44.1



DEKALB COUNTY GOVERNMENT PLANNING DEPARTMENT DISTRIBUTION FORM

NOTE: PLEASE RETURN ALL COMMENTS VIA EMAIL OR FAX TO EXPEDITE THE PROCESS TO MADOLYN SPANN MISPANN® DEKALBCOUNTYGA.GOV OR JOHN REID JREID® DEKALBCOUNTYGA.GOV

COMMENTS FORM: PUBLIC WORKS TRAFFIC ENGINEERING

Parcel I.D. #: 18-049-01-012, 18-049-01-013

Case No .: Z-22-1246095 Address: 1602 Scott Boulevard

2488 BluckMON DR

Decature, GA 30030

Adjacent Roadway (s):

(classification)

(classification)

Capacity (TPD)

Latest Count (TPD)______ Hourly Capacity (VPH)_____ Peak Hour. Volume (VPH)_____ Existing number of traffic lanes_____ Existing right of way width Proposed number of traffic lanes_____ Proposed right of way width Capacity (TPD)_____ Latest Count (TPD) _____ Hourly Capacity (VPH) _____ Peak Hour. Volume (VPH) _____ Existing number of traffic lanes _____ Existing right of way width _____ Proposed number of traffic lanes _____ Proposed right of way width

Please provide additional information relating to the following statement.

According to studies conducted by the Institute of Traffic Engineers (ITE) <u>6/7TH</u> Edition (whichever is applicable), churches generate an average of fifteen (15) vehicle trip end (VTE) per 1, 000 square feet of floor area, with an eight (8%) percent peak hour factor. Based on the above formula, the ______square foot place of worship building would generate ______ vehicle trip ends, with approximately _____ peak hour vehicle trip ends.

Single Family residence, on the other hand, would generate ten (10) VTE's per day per dwelling unit, with a ten (10%) percent peak hour factor. Based on the above referenced formula, the ______ (Single Family Residential) District designation which allows a maximum of _____units per acres, and the given fact that the project site is approximately _____ acres in land area, _____ daily vehicle trip end, and ____ peak hour vehicle trip end would be generated with residential development of the parcel.

COMMENTS:

Plans and Field Reviewed. No problem Would Interfere with Traffic Flow.	That
Would InterFere with Traffie Flow.	

Signature: Jenny White



DEPARTMENT OF PLANNING & SUSTAINABILITY

Rezoning Application to Amend the Official Zoning Map of DeKalb County, Georgia

Date Received:	Application No:
Applicant Name: ANDR	EW RUTLEDGE, OFFICE OF DESIGN ARCHITECTS
	andrew@officeofdesignarch.com
Applicant Mailing Address:	619 EAST COLLEGE AVENUE, SUITE D1
	DECATUR, GA 30030
	678.428.4426 Fax:
Owner Name:	
	If more than one owner, attach list of owners.
Owner Mailing Address:	
Owner Daytime Phone:	
Address of Subject Propert	y:1602 SCOTT BLVD & 2488 BLACKMON DRIVE
	DECATUR, GA 30033
Parcel ID#: <u>18-049-01-01</u>	3 & 18-049-01-012
Acreage: .921 ACRES	Commission District: 2 & 6
Present Zoning District(s):	R-75
Proposed Zoning District: _	MR-2
Present Land Use Designation	
Proposed Land Use Design	nation (if applicable):TC [TOWN CENTER]



Chief Executive Officer

Michael Thurmond

Х

Х

DEPARTMENT OF PLANNING & SUSTAINABILITY

Director Andrew A. Baker, AICP

REZONING APPLICATION CHECKLIST

Submit 4 printed, collated sets of the complete application (no staples, no binders) and a PDF version on a flash drive

X 1. Schedule a mandatory Pre-Application Conference with Planning & Sustainability staff by appointment. Obtain Pre-Application form (to be completed in pre-application meeting). Please call 404-371-2155 for appointment.

2. Hold a <u>Pre-Submittal Community Meeting</u> with surrounding neighborhood associations and residents. Provide documentation of the meeting (meeting notice and sign in sheets). Letter(s) from homeowners association(s) may also be provided.

<u>X</u> 3. Submit Application (Submit 4 printed, collated sets and a PDF version on a flash drive. Please assemble materials in the following order.)

X A. Application form with name and address of applicant and owner, and address of subject property;

____B. Pre-submittal community meeting notice and sign-in sheet and other documentation of meeting, if any;

__C. Letter of application and impact analysis

- 1. Letter of application identifying a) the proposed zoning classification, b) the reason for the rezoning or special use or modification request, c) the existing and proposed use of the property, d) detailed characteristics of the proposed use (e.g. floor area, height of building(s), number of units, mix of unit types, number of employees, manner and hours of operation), d)(optional) statement of conditions discussed with the neighborhood or community, if any.
- 2. Impact analysis of the anticipated impact of the proposed use and rezoning on the surrounding properties in response to the standards and factors specified in Article 7.3 of the DeKalb County Zoning Ordinance, as attached. If a Major Modification, please include previously approved conditions and Board of Commissioner meeting minutes.

X
 D. Authorization Form, if applicant is not the owner. Must be signed by all owners of the subject property and notarized. Authorization must contain the mailing address and phone number of any applicant or agent who is authorized to represent the owner(s) of the subject property. Please include warranty deed, if property ownership is less than 2 years.
 X
 E. Campaign disclosure statement (required by State law).

F. Legal boundary survey of the subject property, (showing boundaries, structures, and improvements), prepared and sealed within the last year by a professional engineer or land surveyor registered in the State of Georgia. (*If survey shows property on opposite sides of a public street right-of-way, file a separate application for each property.*)

<u>X</u> G. Site Plan, printed to scale, folded, of any existing and or proposed development/redevelopment. For projects larger than 1 acre, site plan should be at least 1:50 scale. The site plan must include the following:

- ____a. complete boundaries of subject property;
- _____b. dimensioned access points and vehicular circulation drives;
- _____ c. location of all existing and proposed buildings, structures, setbacks and parking;
- _____ d. location of 100 year floodplain and any streams;
- _____e. notation of the total acreage or square footage of the subject property;
- _____f. landscaping, tree removal and replacement, buffer(s); and
- g. site plan notes of building square footages, heights, density calculations, lot coverage of impervious surfaces, parking ratios, open space calculations, and other applicable district standards.
- H. Reduced Site Plan, reduced to 8.5" x 11".

I. Written Legal Description of metes and bounds of the subject property (can be printed on site plan or survey).

X J. Building Form Information. Elevation (line drawing or rendering), or details of proposed materials, in compliance with Article 5 of the Zoning Ordinance.

K. Completed, signed Pre-application Form (Provided at pre-application meeting.)

INCOMPLETE APPLICATIONS WILL NOT BE ACCEPTED



DEPARTMENT OF PLANNING & SUSTAINABILITY

IMPACT ANALYSIS

(Please respond to the following standards and factors on a separate sheet.)

Section 27-7.3.5. The following standards and factors are found to be relevant to the exercise of the county's zoning powers and shall govern the review of all proposed amendments to the Official Zoning Map:

- A. Whether the zoning proposal is in conformity with the policy and intent of the Comprehensive Plan.
- B. Whether the zoning proposal will permit a use that is suitable in view of the use and development of adjacent and nearby properties.
- C. Whether the property to be affected by the zoning proposal has a reasonable economic use as currently zoned.
- D. Whether the zoning proposal will adversely affect the existing use of usability of adjacent or nearby properties.
- E. Whether there are other existing or changing conditions affecting the use and development of the property which give supporting grounds for either approval or disapproval of the zoning proposal.
- F. Whether the zoning proposal will adversely affect historic building, sites, districts, or archaeological resources.
- G. Whether the zoning proposal will result in a use which will or could cause excessive or burdensome use of existing streets, transportation facilities, utilities, or schools.
- H. Whether the zoning proposal adversely impacts the environment or surrounding natural resources.



IMPACT ANALYSIS 1602 SCOTT BLVD & 2488 BLACKMON DRIVE, DECATUR, GA 30033

(Please respond to the following standards and factors on a separate sheet.) Section 27-7.3.5. The following standards and factors are found to be relevant to the exercise of the county's zoning powers and shall govern the review of all proposed amendments to the Official Zoning Map:

A. Whether the zoning proposal is in conformity with the policy and intent of the Comprehensive Plan.

The proposed rezoning of this property from R-75 Single-family to MR-2 Single-family attached is in conformity to the intent of the Comprehensive Plan. The property is located in the "Town Center" which encourages Tier III density [3-4 story density] along the Scott Corridor.

B. Whether the zoning proposal will permit a use that is suitable in view of the use and development of adjacent and nearby properties.

The proposed rezoning of this property will encourage similar development along the Scott Corridor which is in keeping with the desire of the Comprehensive plan.

C. Whether the property to be affected by the zoning proposal has a reasonable economic use as currently zoned.

The current property is be under-utilized by 2 existing single-family homes which have become undesirable along the arterial 6-lane corridor of Scott Boulevard. The best economic use of the property is Multi-family and/or Commercial which is verified by the Comprehensive Plan and planning studies conducted by the County.

D. Whether the zoning proposal will adversely affect the existing use of usability of adjacent or nearby properties.



LISTEN. THINH. DESIGN.

The proposed rezoning will not adversely affect the existing use of either of the adjacent properties. The closest corner of our proposed development to the existing corner of Tuxworth Condominiums is 92' and located on obtuse angles from one another.

E. Whether there are other existing or changing conditions affecting the use and development of the property which give supporting grounds for either approval or disapproval of the zoning proposal.

The proposal follows all property use and development recommendations of the Comprehensive Plan created by Dekalb County which gives supporting grounds for the approval of this zoning proposal.

F. Whether the zoning proposal will adversely affect historic building, sites, districts, or archaeological resources.

There are no know historic building, sites, districts, or archaeological resources on the site or adjacent to the property and this proposal will not adversely affect any if they exist.

G. Whether the zoning proposal will result in a use which will or could cause excessive or burdensome use of existing streets, transportation facilities, utilities, or schools.

The proposal is for 15 attached single-family townhomes and will not cause excessive or burdensome use of existing streets, transportation facilities, utilities, or schools.

H. Whether the zoning proposal adversely impacts the environment or surrounding natural resources.

This development will reduce the water runoff, which occurs on the surrounding properties, through the new construction of a underground storm sewer retention system. Our landscape buffers and new tree planting will aid in screening and preserving the surrounding wooded habitats and should have no adverse impact on the environment or natural resources. y

DeKalb County

404.371.2155 (o) 404.371.4556 (f) DeKalbCountyGa.gov 178 Sams Street Floor Three Decatur, GA 30030

DEPARTMENT OF PLANNING & SUSTAINABILITY

DISCLOSURE OF CAMPAIGN CONTRIBUTION

In accordance with the Conflict of Interest in Zoning Act, OCGA Chapter 36-67A, the following questions <u>must</u> be answered.

Have you, the applicant, made \$250.00 or more in campaign contribution to a local government official within two years immediately preceding the filling of this application?

No X * Yes

If the answer is yes, you must file a disclosure report with the governing authority of DeKalb County showing:

- The name and official position of the local government official to whom the campaign contribution was made.
- The dollar amount and description of each campaign contribution made during the two years immediately preceding the filing of this application and the date of each such contribution.

The disclosure must be filed within 10 days after the application is first filed and must be submitted to the C.E.O. <u>and</u> to the Board of Commissioners of DeKalb County, 1300 Commerce Drive, Decatur, GA 30030.

Notary

Signature of Applicant /Date

Check one: Owner_L

Agent

Miranda Spain Notary Public Toyns County, Georgia Ballres: June 50, 3028

Expiration Date/ Sea

*Notary seal not needed if answer is "no".

DeKalb County	404.371.2155 (o) 178 Sams Street 404.371.4556 (f) Floor Three
	DeKalbCountyGa.gov Decatur, GA 30030
DEPARTMENT	OF PLANNING & SUSTAINABILITY
	AUTHORIZATION
The property owner should complete th who will file the application with the Co	is form or a similar signed and notarized form if the individual unty is not the property owner.
Date: 9-1-2022	
TO WHOM IT MAY CONCERN:	
(1) (WE) HImel Goldson th	
	Name of owner(s)
being (owner) (owners) of the subject pr authority to	roperty described below or attached hereby delegate
ANDREW RUTLEDGE, OFFICE	OF DESIGN ARCHITECTS
Na	
to file an application on (my) (our) behal	and a
to file an application on (my) (our) behal	f
to file an application on (my) (our) behal Min Min Min Min Min Min Min Min Min Min	f. wiery Pable were une so, sole Pall S. Atmethy March S. Atme
to file an application on (my) (our) behal Min Min Min Min Min Min Min Min Min Min	f. Mary Pake a Construction a Construction
to file an application on (my) (our) behal Min Muranda Apar Notary Public	f. and Spain according a according a specific according a spec
to file an application on (my) (our) behal Min More Apar Notary Public	f. Actor Pada a Construction a Construction
to file an application on (my) (our) behave Mutand Apar Notary Public Dotary Public	f. wary Pakis a construction of the second
to file an application on (my) (our) behave Mutand Apar Notary Public Dotary Public	f. Autor Padig a construction of the second of the secon
to file an application on (my) (our) behave Mutand Apar Notary Public Dotary Public	f. Autor Padig a construction of the second of the secon
to file an application on (my) (our) behave Mutanda Apar Notary Public Iotary Public	f. Autor Padig a construction of the second of the secon



DEPARTMENT OF PLANNING & SUSTAINABILITY

AUTHORIZATION

The property owner should complete this form or a similar signed and notarized form if the individual who will file the application with the County is not the property owner.

Date: 9-1-2022

TO WHOM IT MAY CONCERN:

(I) (WE)

Name of owner(s)

being (owner) (owners) of the subject property described below or attached hereby delegate authority to

ANDREW RUTLEDGE, OFFICE OF DESIGN ARCHITECTS

Name of Agent or Representative

to file an application on (my) (our) behalf.

Miranda Spain Notary Public na County, Geo res: Juna

Notary Public

Pull S. Jahmet

Notary Public

Owner

Notary Public

 Owner
steps show/M
1
a construction and a

Notary Public

Owner



DEPARTMENT OF PLANNING & SUSTAINABILITY

AUTHORIZATION

The property owner should complete this form or a similar signed and notarized form if the individual who will file the application with the County is not the property owner.

Date: Aug 31, 2022

TO WHOM IT MAY CONCERN:

(1) (WE) James W Goldsmit

Name of owner(s)

being (owner) (owners) of the subject property described below or attached hereby delegate authority to

ANDREW RUTLEDGE, OFFICE OF DESIGN ARCHITECTS

Name of Agent or Representative

to file an application on (my) (our) behalf. KAREN CAPURRO Notary Public, State of Florida Commission# GG 318957 My comm. expires Apr. 2, 202 Notary Public

Notary Public

Q-	MAD	1 1,6
Jowner G	1 jolo	lamy

Owner

Notary Public

Notary Public

Owner

Owner



DEPARTMENT OF PLANNING & SUSTAINABILITY

FILING FEES

At the time of submittal, a filing fee shall accompany each application as follows:

Rezoning	<u>FEE</u>
RE, RLG, R-100, R-85, R-75, R-60	<mark>\$500.00</mark>
MHP, RNC, RSM, MR-1 <mark>, MR-2</mark>	
	4
HR-1, HR-2, HR-3	\$750.00
MU-1, MU-2, MU-3, MU-4, MU-5	
O-I, OD, OIT, NS, C-1, C-2, M. M-2	
If the application is a request to regard to more than one zening	district the

If the application is a request to rezone to more than one zoning district, the higher fee will apply.

Applications for non-contiguous property (separated by a street) must be filed separately. A separate fee will be charged for each application. Applications deferred "full cycle" do not require additional fees. An application that is withdrawn and later re- filed will be treated as a new case and will require a new fee.

SULEMAN S JIWANI SALIMA S JIWANI 419 COMMONS PARK LN	1066
419 COMMONS PARK LN TUCKER GA 30084-8926	30 22 64-5/610 GA 282
Pay to the DEKELB COUNTY	Date
First Humpers 8-00	\$500-
Bank of America	Dollars Dellars
ACH R/T 061000052	~~~~~~~~~~~~~~~~~~~~~~~~~~~~~~~~~~~~~~~
For REZONING PERS	
:061000052: 334032066417#106	р <u>МР</u>

LQ.	
DeKalb County	

I

Clark Harrison Building 330 W. Ponce de Leon Ave Decatur, GA 30030

		TAINABILITY	Director
ichael Thurmond		And	drew A. Baker, AICP
	PRE-APPLICATION FO	ORM	
REZONE, SPE	CIAL LAND USE PERMIT, MOD		ND USE
(Required prio	or to filing application: signed copy of this		
		Kyle Anderson Sulman Tiwani	
Applicant Name(s):	Andrew Rutledge	Allman () Wan 1	
Phone: 6. 428	- 4426 Email: a		
Property Address:	<u>602 Scott Blvd. 22488 B</u> 19-01-013 2 9-01-612 Comm. District(s): 22	lackmon Dr., Dec	atus 3003
Existing Use: <u>Single</u>	e family homes Proposed Use 	Toremhomen - 15	units
Supplemental Regs:	10 Overlay District:		No m
Rezoning: Yes <u>K</u> N	No		
-			
Existing Zoning: <u>R</u>	- <u>75</u> Proposed Zoning: <u>MR-2</u> Squa	re Footage/Number of Units:	
			ownhomes
Rezoning Request:	lecone from R-75 to MI		ownhomes
	lecone from R-75 to MI		ownhomes
Rezoning Request:	lecone from R-75 to MI		ownhomes
Rezoning Request: _/	lecone from R-75 to MI		own homes
Rezoning Request: <u>Deusiby</u> 16 Land Use Plan Ameno Existing Land Use:	dment: YesNo K	2-2 to develop t	
Rezoning Request: <u>Deusiby</u> 16 Land Use Plan Ameno Existing Land Use:	diment: Yes No K_ TC Proposed Land Use: TC CENTER)	2-2 to develop t	
Rezoning Request: <u>Deusiby</u> 16 Land Use Plan Ameno Existing Land Use: (Tow Special Land Use Period	diment: Yes No K_ TC Proposed Land Use: TC CENTER)	2-2 to develop t	
Rezoning Request: <u>Deusiby</u> 16 Land Use Plan Ameno Existing Land Use: (Tow Special Land Use Period	decorre from R-75 to MA · 28 dement: Yes No <u>X</u> TC Proposed Land Use: m Certer) mit: Yes No <u>X</u>	2-2 to develop t	
Rezoning Request: <u>Deus i Jy</u> 16 Land Use Plan Ameno Existing Land Use: (Tow Special Land Use Reque	diment: YesNo K <u>TCProposed Land Use:</u> <u>mit: YesNo K</u> <u>n Certer</u>) <u>mit: YesNo K</u> <u>nest(s)</u>	2-2 to develop t	
Rezoning Request: <u>Deus iby</u> 16 Land Use Plan Ameno Existing Land Use: (Tow) Special Land Use Reque Major Modification: Y	Alecone from R-75 to MUR -28 dment: Yes No K TC Proposed Land Use: TC Proposed Land Use: _	2-2 to develop t	
Rezoning Request: <u>Deus i Jy</u> 16 Land Use Plan Ameno Existing Land Use: (Tow Special Land Use Reque Major Modification: Y Existing Case Number(letone from R-75 to MUR · 28 diment: YesNo _K	2-2 to develop t	
Rezoning Request: <u>Deus iby</u> 16 Land Use Plan Ameno Existing Land Use: (Tow) Special Land Use Reque Major Modification: Y	letone from R-75 to MUR · 28 diment: YesNo _K	2-2 to develop t	sistent
Rezoning Request: <u>Deus i Jy</u> 16 Land Use Plan Ameno Existing Land Use: (Tow Special Land Use Reque Major Modification: Y Existing Case Number(letone from R-75 to MUR · 28 diment: YesNo _K	2-2 to develop t	sistent

https://dekalb-my.sharepoint.com/personal/mlfurman_dekalbcountyga_gov/documents/z-drive - planning & development/application forms/application forms/pre application conference form.docx 11/01/2018 MMA



DEPARTMENT OF PLANNING & SUSTAINABILITY

WHAT TO KNOW BEFORE YOU FILE YOUR APPLICATION

Pre-submittal Community Meeting: Review Calendar Dates: PC: BOC:
Letter of Intent:Impact Analysis: Owner Authorization(s): Campaign Disclosure:
Zoning Conditions: Community Council Meeting: Public Notice, Signs:
Tree Survey, Conservation: Land Disturbance Permit (LDP): Sketch Plat:
Bldg. Permits: Fire Inspection: Business License: NA State License:A
Lighting Plan: <u>NA</u> Tent Permit: <u>AA</u> Submittal Format: NO STAPLES, NO BINDERS PLEASE

Review of Site Plan

Density: Density Bonuses: Mix of Uses: Open Space: Enhanced
Open Space: Setbacks: front sides side corner rear Lot Size:
Frontage: Bicycle Lanes: Landscape Strips: Buffers:
Parking Lot Landscaping: MA Parking - Auto: Parking - Bicycle: Screening:
Streetscapes: V Sidewalks: Fencing/Walls: Bldg. Height: Bldg.
Orientation:Bldg. Separation:Bldg. Materials:Roofs:Fenestration:
Façade Design: Garages: Pedestrian Plan: Perimeter Landscape Strip:A
Possible Variances: Trans Thional buffer veduction against adjoining MR-7
and R-75 of NE : We sides

Comments: Trausitional bafter can be used as open space, as per Sec 27-5.5.2(B)(1).

Planner: Millora Furnian

10/28/22 Date

Filing Fees

REZONING:	RE, RLG, R-100, R-85, R-75, R-60, MHP, RSM, MR-1	\$500.00
	RNC, MR-2, HR-1, HR-2, HR-3, MU-1, MU-2, MU-3, MU-4, MU-5	\$750.00
	OI, OD, OIT, NS, C1, C2, M, M2	\$750.00
LAND USE MA	AP AMENDMENT	\$500.00
SPECIAL LAN	ID USE PERMIT	\$400.00



9th August 2022

RE: Proposal to Rezone the properties at 1602 Scott Blvd & 2488 Blackmon Dr Decatur GA 30033

Dear Property Owner,

We would like for you to join our pre-submittal presentation to your community about our proposal to rezone the properties at 1602 Scott Blvd & 2488 Blackmon Dr Decatur GA 30033. We are seeking to rezone the property from R75 [Single-family Residential] to MR-2 [Multifamily Residential] to allow for a 15-unit townhome development.

The meeting will be held at North Decatur Presbyterian Church, 611 Medlock Rd, Decatur, GA 30033, in the Fellowship Hall [white building next to the parking lot] at 7pm on August 29th, 2022.

The meeting will also be available via GoTo for those who are unable to attend: Please join my meeting from your computer, tablet, or smartphone. <u>https://meet.goto.com/839521941</u>

You can also dial in using your phone. United States: +1 (872) 240-3212

Access Code: 839-521-941

Get the app now and be ready when your first meeting starts: <u>https://meet.goto.com/install</u>

Sincerely,

Suleman (

Suleman Jiwani (Sunny)

8/2- NONC-Neighborland Name mail Stan. 200/ Chotmail.co 2482 Blackmonth SAMERITU DON DINKEZ-PONDIOF BKLYNE GMAN. COM 2452 BLACKNON DRIVE Kare Russell 2426 BIACKNON Kate. R. RUSSELI @ AMOUT. COM 2461 Blackmon Dr. Décatin. GA Mike & Ruby 681 Medlock Rol Decatur Jo Ann + Charlie Young Chris Stim 2410 Blackmon Dr-Donnie Beneley 2448 Blackmon Dr 2453 Blackman Dr. T.J. Edward CM CREIGHTON 210 TUXWORAN CIRCLE SLOBODAN MITIC 2434 BLACKMON OR

IMMEDIATE NEIGHBORS MEETING 08/01/2022

NORTH DECATUR PRESBYTERIAN CHURCH / 7PM-8:45PM

PARTICIPANTS:

ANDREW RUTLEDGE / OFFICE OF DESIGN

KYLE ANDERSON / OFFICE OF DESIGN

SULEMAN JIWANI

GENE LOGAN / TUXWORTH

THERESA SAME / MANA

KIM KRITCH / TUXWORTH

SEE SIGN IN SHEET FOR OTHERS

GENERAL NOTES:

- RESIDENTS NOTED THAT MEDLOCK AREA COMPREHENSIVE PLAN SUGGESTS (2)-STORY DEVELOPMENT IN AREA
- MANY RESIDENTS CONCERNED THAT 1602 SCOTT WOULD BE USED TO CUT THROUGH ONTO BLACKMON DR AND CAUSE TRAFFIC ISSUES
 - RESIDENTS SUGGEST REMOVING SECOND EXIT FROM PROPERTY
 - OWNER AGREES TO REMOVE SECOND EXIT FROM PROPOSAL
- ROOF DECKS:
 - CONCERNS ABOUT VIEW FROM UPPER FLOORS OF TOWNHOMES INTO NEIGHBORING PROPERTY
 - CONCERNS ABOUT NOISE/FIREWORKS FROM ROOF DECKS.
- HOA:
 - MANY RESIDENTS EXPRESSED DESIRE THAT THE NEW HOA LIMIT OR PREVENT RENTALS
 - TUXWORTH CONDO ASSOCIATION LEADERS SUGGEST THAT THERE BE 6 MONTH MINIMUM RENTAL PERIODS
 - ALSO SUGGEST SOUND REGULATION FOR HOURS OF CONSTRUCTION/MAINTENANCE AS WELL AS FOR LOUD MUSIC. ETC.
 - DISCUSSED LIMITING PERCENTAGE OF TOWNHOMES AVAILABLE FOR RENT
 - OWNER EXPRESSED WILLINGNESS TO LIMIT RENTALS IN NEW HOA
- CONSTRUCTION SCHEDULE AND EXECUTION:
 - RESIDENTS EXPRESSED CONCERN ABOUT CONSTRUCTION WORKERS PARKING ON **BLACKMON DRIVE**
 - RESIDENTS EXPRESSED CONCERN ABOUT CONSTRUCTION NOISE AND DUST DURING PROCESS
- SITE SECURITY:
 - RESIDENTS ASK FOR SECURITY FENCE ALONG PROPERTY LINES

- RESIDENTS EXPRESS CONCERN ABOUT PUBLIC ACCESS TO POCKET PARK/PATH
- THERESA RECOMMENDS INCLUDING RESIDENTIAL ELEVATORS AS AN OPTION TO CREATE UNITS THAT ARE ACCESSIBLE FOR POTENTIAL OLDER HOMEBUYERS
- RESIDENTS EXPRESS CONCERN ABOUT TREE REMOVAL ON SITE
 - NOTED THAT DEAD OR DYING TREES ON PROPERTY LINE NEED REMOVAL/MAINTENANCE, ASKED FOR ARBORIST INPUT
 - O OTHERS EXPRESSED DESIRE TO SEE TREES REMAIN IF POSSIBLE
 - TUXWORTH EXPRESSES DESIRE TO BECOME BIRD SANCTUARY IN FUTURE

KEY NEIGHBOR CONCERNS:

- TRAFFIC CUT THROUGH ONTO BLACKMON NEEDS TO BE PREVENTED
- RENTALS NEED TO BE LIMITED OR PROHIBITED
- NOISE FROM PROPERTY NEEDS TO BE REGULATED
- SITE FENCING NEEDS TO BE PROVIDED TO PREVENT ACCESS TO OTHER PROPERTIES FROM 1602 SCOTT
- CONSTRUCTION WORKER PARKING ALONG BLACKMON NEEDS TO BE PREVENTED
- VIEWS FROM UPPER LEVELS CONCERNS ABOUT PRIVACY FOR SURROUNDING NEIGHBORS
 - MITIGATED THROUGH LANDSCAPE OR GRADING

SCOTT BOLLEVARD TOWNHOMES NEIGHBORHOOD MEETING 8/29/2022 7pm Address or Email Address Name Jeen hogan Tax jeans ogan & grail Com JOHN TURNER itat/travel e gradil.com eric. wallin Og mal con t_same@bellsauth.net Eric Wollow Theresa Same. ZOE Seiltr (pecaturist) zseiltre decaturish.com Becky Hodge bringen bhodge Oudel. edu Anne Dukes annedukes@msn.com Jane Lawson Jane.a. lawson @ att. net jeyoung 14 D bellsouth. net J. Ann Young Iom Jarrett + lijarre cemory.edu Betto Prestwood prestwood ce @bell south. net Robin Macleod robinnaclatineattinet (#902) Carol Bartlett carolbart 42 e gmail. com janlichtenwatterægmail.com Jan Sichtenwalter Mate fusseri Dar Kate, P. Russen @ amail. com DON DINKEL DONDIOF BKLYDE GMAL. COM Kencekirlin. & reneekirtin@gmall.com Kim CREIGHTON CMC 210 BEUSOUTH-NET +jedmond@gmail.com TJ. Edmond MIKE HOLLENDER MIKE_HOLLENDER O YAHOU. COM RUBY MOLLENDER RURY_HOLLENDER O YAHOLON RITU SHRIVASTAVA ZNI4 Q cdc. gn SAM TANDON Stan. 2001 @ hotmail. com



LISTEN. THINH. DESIGN.

1602 SCOTT TOWNS: Zoning Letter of Application

Suleman Jiwani: ZONING : PER CITY OF DEKALB COUNTY UDO

1602 SCOTT BLVD:

EXISTING FLU:

SITE AREA

DENSITY 12 UNITS [18 MAX W/ BONUS] PER ACRE BONUS AMENITY PROXIMITY BASE DENSITY: 11 UNITS % BONUS = 20% BASE X 20% = 11 X 20% = 2.2 UNITS

TOTAL: BASE 11 + (2.2 + 5.5) =

LOT COVERAGE REQUIREMENTS TOWNHOMES = 40,140 SF X .85 =

OPEN SPACE REQUIREMENTS

TOWNHOMES = 40,140 SF X .15 = **DESIGNED**

ENHANCED OPEN SPACE

REQUIRED 50% OF OPEN SPACE MIN 6,021 SF X .05 = **DESIGNED ENHANCED OPEN SPACE**

BONUS:

ADDITIONAL ENHANCED OPEN SPACE [20%] PROVIDED:

R-75 REZONE TO MR-2 TO PROVIDE [15] SINGLE-FAMILY ATTACHED TOWNHOMES TOWN CENTER 12-24 UNITS/ ACRE MEDIUM DENSITY RESIDENTIAL

.921 ACRES = 40,140 SF

.921 ACRES X 12 =11 UNITS ALLOWABLE

ADDITIONAL ENHANCED OPEN SPACE [20%] BASE DENSITY: 11 UNITS % BONUS = 50% BASE X 50% = 11 X 50% = 5.5 UNITS

18.7 UNITS TOTAL MAXIMUM DENSITY ALLOWED <u>REQUESTING 15 UNITS TOTAL</u>

85% OF LOT AREA MAX 34,119 SF COVERAGE ALLOWED 23,222 SF DESIGNED

15% OF LOT AREA MIN 6,021 SF OPEN SPACE MIN 23,222 SF LOT COVERAGE 16,918 SF OPEN SPACE

3,011 SF REQUIRED 11,560 SF PROVIDED

40,140 SF X .2 = <u>8,028 SF REO.</u> <u>8,645 SF POCKET PARK</u>



LISTEN. THINH. DESIGN.

SETBACKS

FRONT YARD = 10'-0" STREETSCAPE EXISTING ARTERIAL STREET: 16' [PER ARTICLE 5, TABLE 5.1] STREET ZONE= 4'-0" SIDEWALK= 6'-0" [8' MIN REQ] TREE ZONE= 6'-0" SIDE STREET = 3'-0" OR 7'-6" [RESIDENTIAL 5.2(a) EXCEPTION**] SIDE YARD = 3'-0" REAR YARD = 15'-0" OR 50' LANDSCAPE BUFFER ABUTTING MR-1 REQUESTING VARIANCE FROM 50' TO 20' LANDSCAPE BUFFER.

Building Height

3 STORIES AND 45' MAX

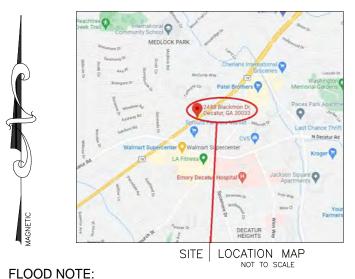
LOT REQUIREMENTS FOR SFA

REQUIRED TOWNHOME MIN LOT AREA REQUIRED TOTAL TOWNHOME SQ. FOOTAGE REQUIRED MINIMUM LOT WIDTH

1,000 SF LOT 1,000 SF 20' WIDE

PARKING REQUIREMENTS

REQUIRED TOWNHOME: TOTAL PARKING REQUIRED TOTAL PARKING PROVIDED BIKE PARKING 1/20 SPACE MIN 3 : 1.5 PER DWELLING + .25/UNIT GUEST PARKING 15 UNITS X 1.75 = 26.25 SPACES 35 SPACES [5 GUEST] 3 SPACES MIN

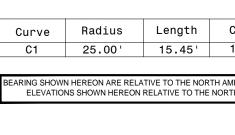


I HAVE THIS DATE, EXAMINED THE "FIA FLOOD HAZARD MAP" AND FOUND IN MY OPINION REFERENCED PARCEL IS NOT IN AN AREA HAVING SPECIAL FLOOD HAZARDS, WITHOUT AN ELEVATION CERTIFICATION SURVEYOR IS NOT RESPONSIBLE FOR ANY DAMAGE DUE ITS OPINION FOR SAID PARCEL MAP ID ___13089C0066K,_____ EFFECTIVE DATE: 08/15/2019_ ZONE: _X__. THE FLOOD INFORMATION ON THIS PLAT HAS BEEN DETERMINED AFTER REVIEW OF MAPS WHICH ONLY APPROXIMATE THE LOCATION OF THE APPLICABLE FLOOD HAZARD AREA A SECOND OPINION OR COMPREHENSIVE FLOOD EVALUATION STUDY IS SUGGESTED FOR MORE ACCURATE INFORMATION. FOR FURTHER INFORMATION CONTACT THE LOCAL DRAINAGE DEPARTMENT, CORPS OF ENGINEERS AND INSURANCE COMPANY OR AN APPRAISER.

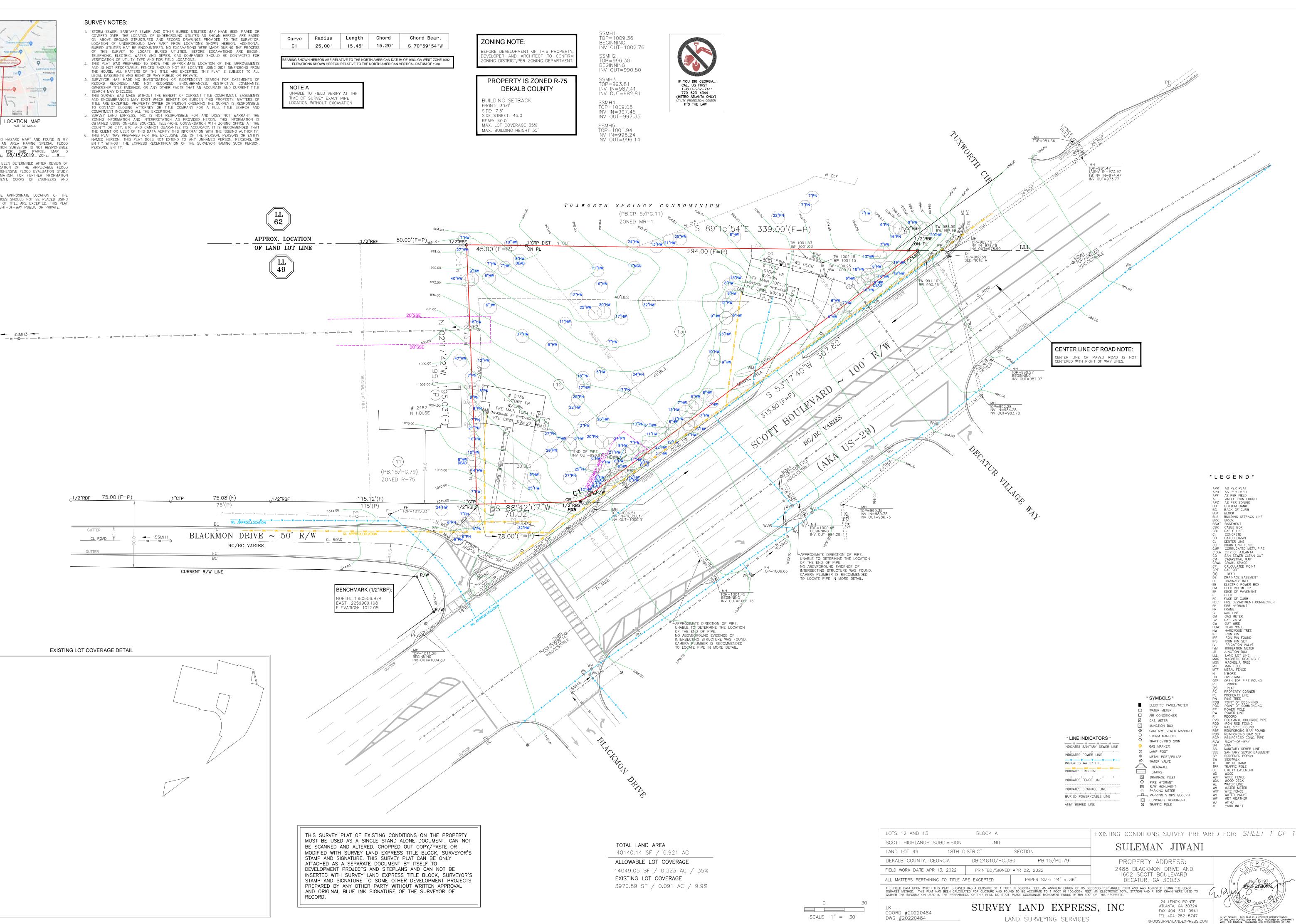
THIS PLAT WAS PREPARED TO SHOWN THE APPROXIMATE LOCATION OF THE IMPROVEMENTS AND IS NOT RECORDABLE. FENCES SHOULD NOT BE PLACED USING SIDE DIMENSIONS FROM HOUSE. ALL MATTERS OF TITLE ARE EXCEPTED. THIS PLAT IS SUBJECT TO ALL LEGAL EASEMENTS AND RIGHT-OF-WAY PUBLIC OR PRIVATE.

🗕 SSMH3 🗲

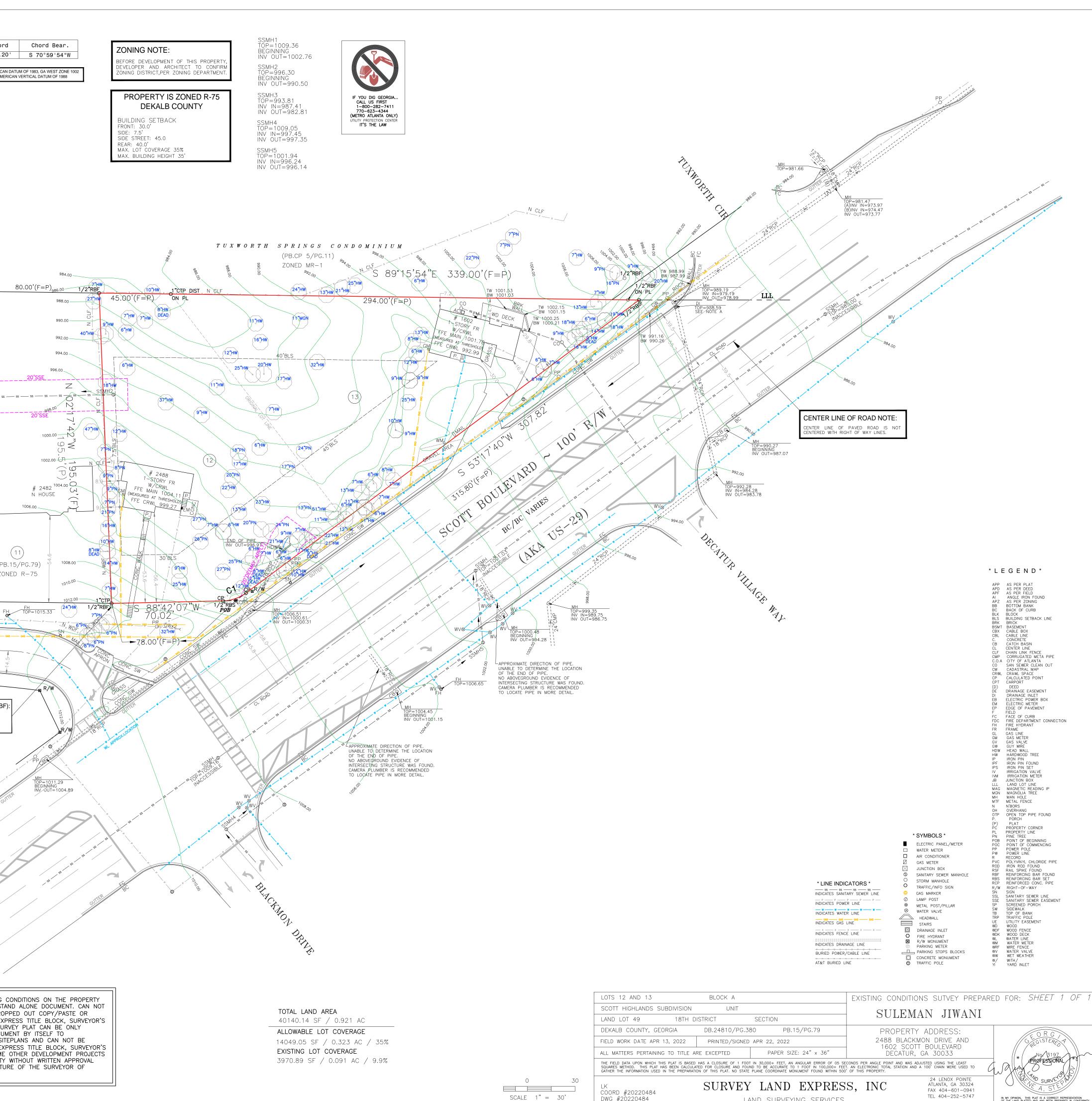
- PERSONS, ENTITY.



UNABLE TO FIELD VERIFY AT THE TIME OF SURVEY EXACT PIPE LOCATION WITHOUT EXCAVATION



EXISTING LOT COVERAGE DETAIL



DEE9-800K 24810 P 380 Debra DeBerry Clerk of Superior Court DeKalb County; Georgia

XHIBIT "A

AL DESCRIPTION

ALL THAT TRACT or parcel of land lying and being in Land Lot 49 of the 18th District of DeKalb County, Georgia, being Lot 12, Block A, Scott Highlands Subdivision, as per plat recorded in Plat Book 15, Page 79 of the DeKalb County, Georgia land records, and being known as 2488 Blackmon Drive, Decatur, DeKalb County, Georgia 30033; LESS AND BXCEPT the real property conveyed by Right of Way Basement to State Highway Department of Georgia, in a deed dated December 11, 1958, and recorded in Book 1411, Page 552 of the DeKalb County, Georgia land records.

TOGETHER WITH:

in any a chief

AU that train or pareal of land lytog and being in d Lot 40 of the 18th District of Defails Source, Coording to Lot South angla Source, antorning to plat of same by Tannar VI Pattornon,

of Scottsippliands, abbording to plat of same by lurner at according dates. April 1045, 1947, described as BENIRMING at a point on the northwest alds of Scott Boolevard by fast norther from the sorner fermed by the intersection of the northwest side of Scott Bo with the morth side of Blatham Drive (if extended to form in angle instand curve), at the worth side of Blatham Drive (if extended to form in angle instand of Scott Boolevard Store intersection of the northwest side of the merines of Scott Boolevard Store intersection of the lot line the souther by fact the south such as the point of heginning.

STATE OF GEORGIA, DEKALE COUNTY.

THIS INDENTURE, made this 27th day of June, in the year of our Lord One Thousand Nine Hundred FIFTY TWO between GROVER C. ABERCROMBIE of the State of GEORGIA and County of DEKALB of the first part and J. W. GOLDSMITH of the State of GEORGIA and County of DEKALB of the second part,

Ξ

the sum of Ten dollars and other valuable considerations --- in hand paid at and before WITNESSETH: That the said party of the first part, for and in consideration of

2

917-579

917 580

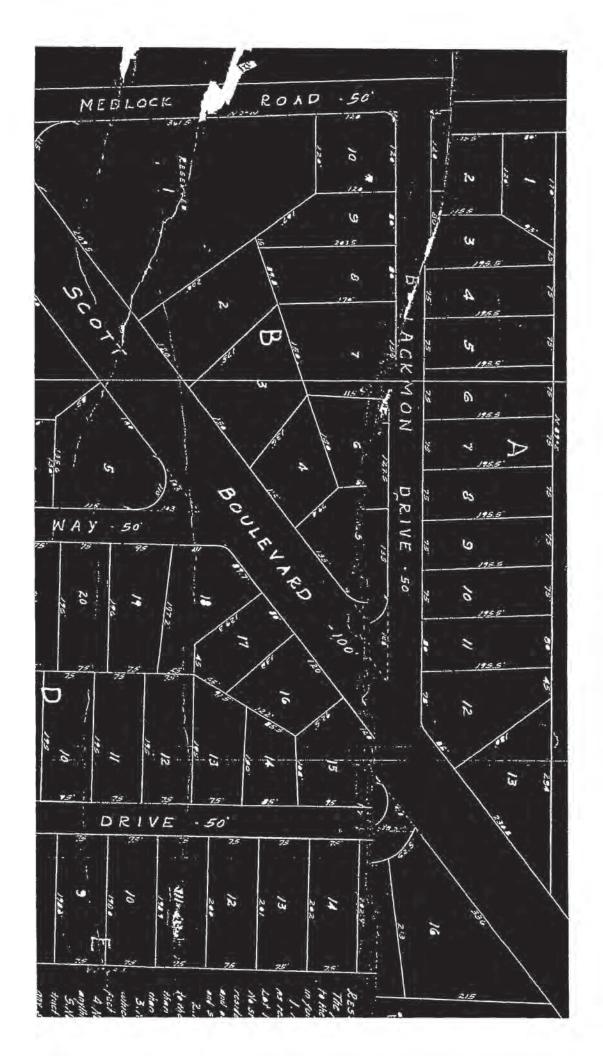
the sealing and delivery of these presents, the receipt whereof is hereby acknowledged has granted, bargained, sold and conveyed and by these presents does grant, bargain, sell and convey unto the said party of the second part, himself, his heirs and assigns, all that tract and parcel of land lying and being in Land Lot 49 of the 18th District of DeKalb County, Georgia, being Lot 13, Block A of Scott Highlands, according to plat of same by Turner W. Patterson, dated April 10th, 1947, described as: BEGINNING at a point on the northwest side of Scott Boulevard Eighty Five (85) feet northeast from the comer formed by the intersection of the northwest side of Scott Boulevard with the north side of Blackmon Drive (if extended to form an angle instead of a curve), at the northeast line of Lot 12; thence northeast along the northwest side of Scott Boulevard. Two Hundred Thirty and Eight Tenths (230.8) feet; thence west Two Hundred Nime ty Four (294) feet to lot 12; thence southeast One Hundred Eighty (180) feet to Scott Boulevard at the point of beginning.

TO HAVE AND TO HOLD the said bargained premises, together with all and singular the rights, members and appurtenances thereof, to the same being, belonging or in any wise appertaining, to the only proper use, benefit and behoof of him the said party of the second part his heirs and assigns forever, IN FEE SIMPLE.

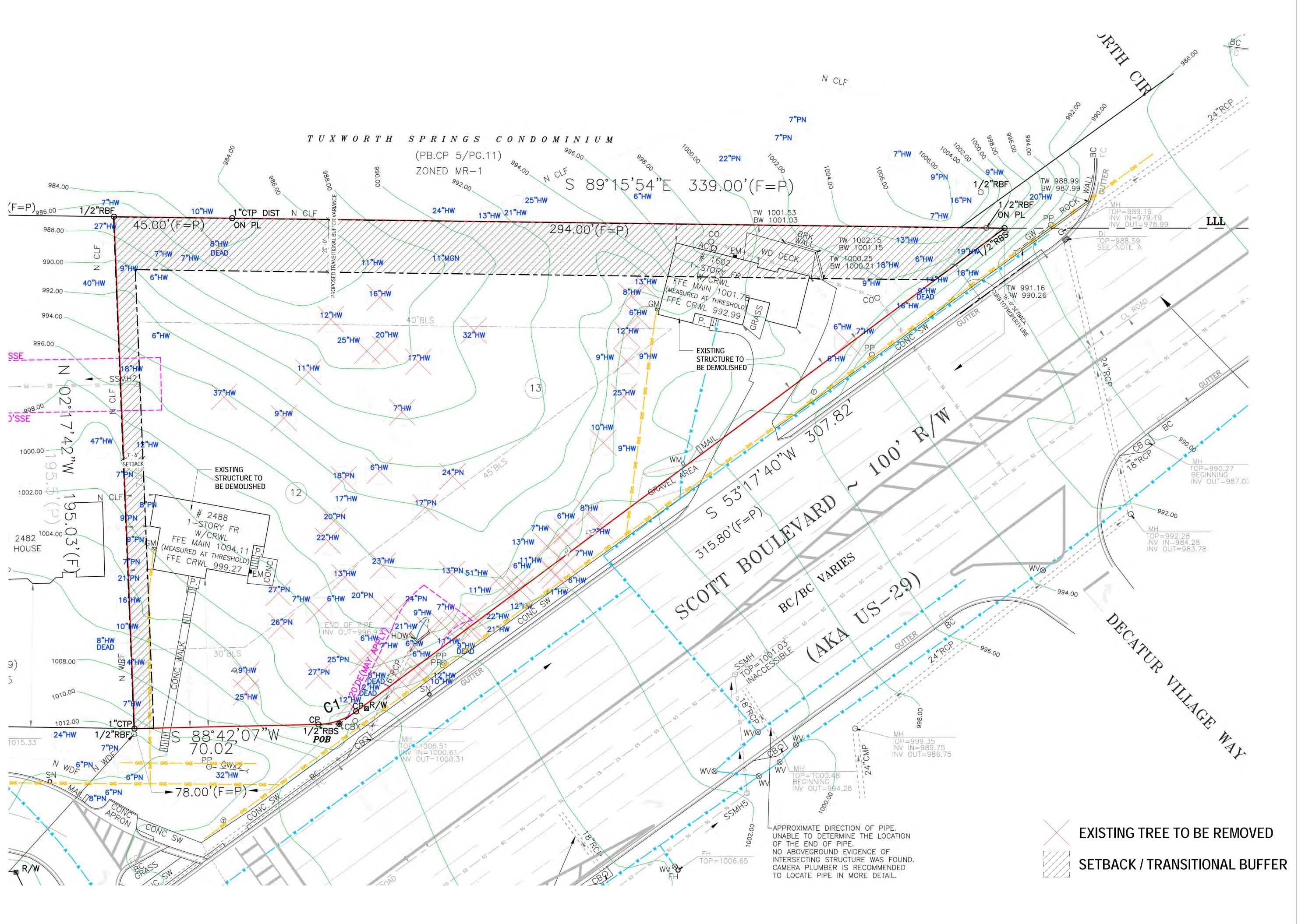
And the said party of the first part, for himself, his heirs, executors and administrators will warrant and forever defend the right and title to the above described property unto the said party of the second part, his heirs and assigns, against the lawful claims of all persons whomsoever.

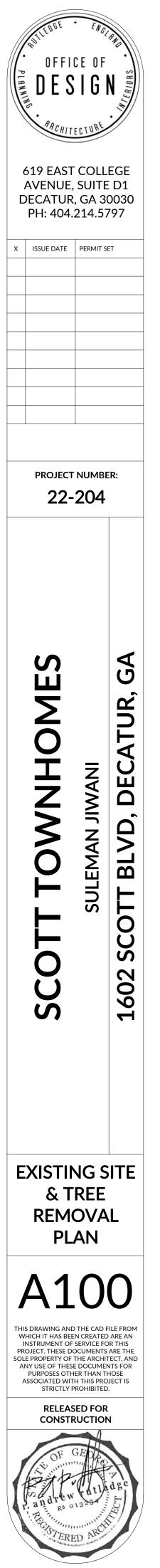
IN WITNESS WHEREOF, That the said party of the first part has hereunto set his hand and affixed his seal, the day and year above written.

Signed, sealed and delivered in the presence of	1	22:01
J. P. Hill	Grover C. Abercrombie	(Seal)
Gladys Brewer Notary Public, DeKalb Co. Ga.	0	
N.P. Seel I.R.Stamps \$ 6.60	0	
Filed for Record June 27, 1952	at 5 o'clock P.M. Ben B. Burger	CLERK

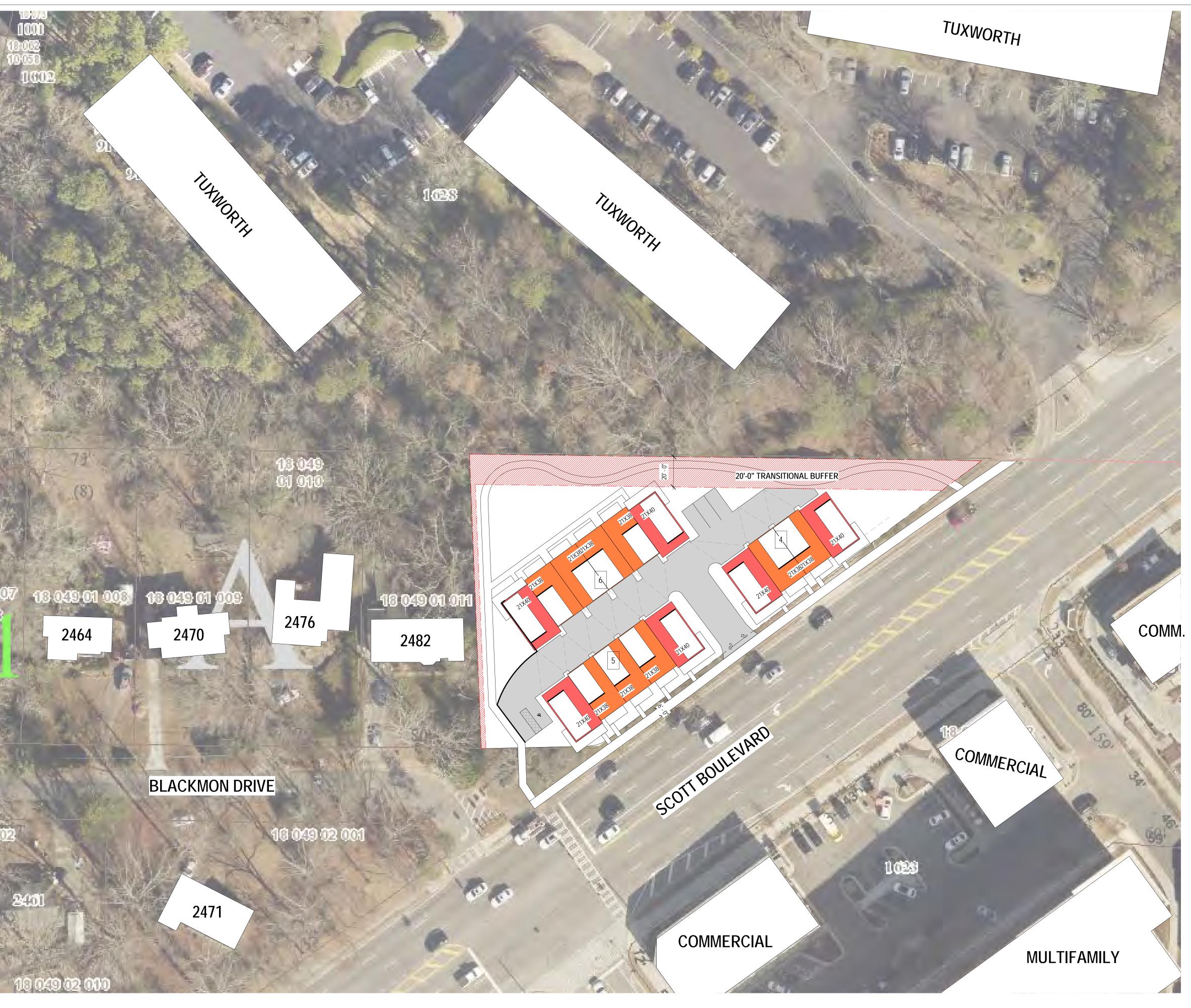








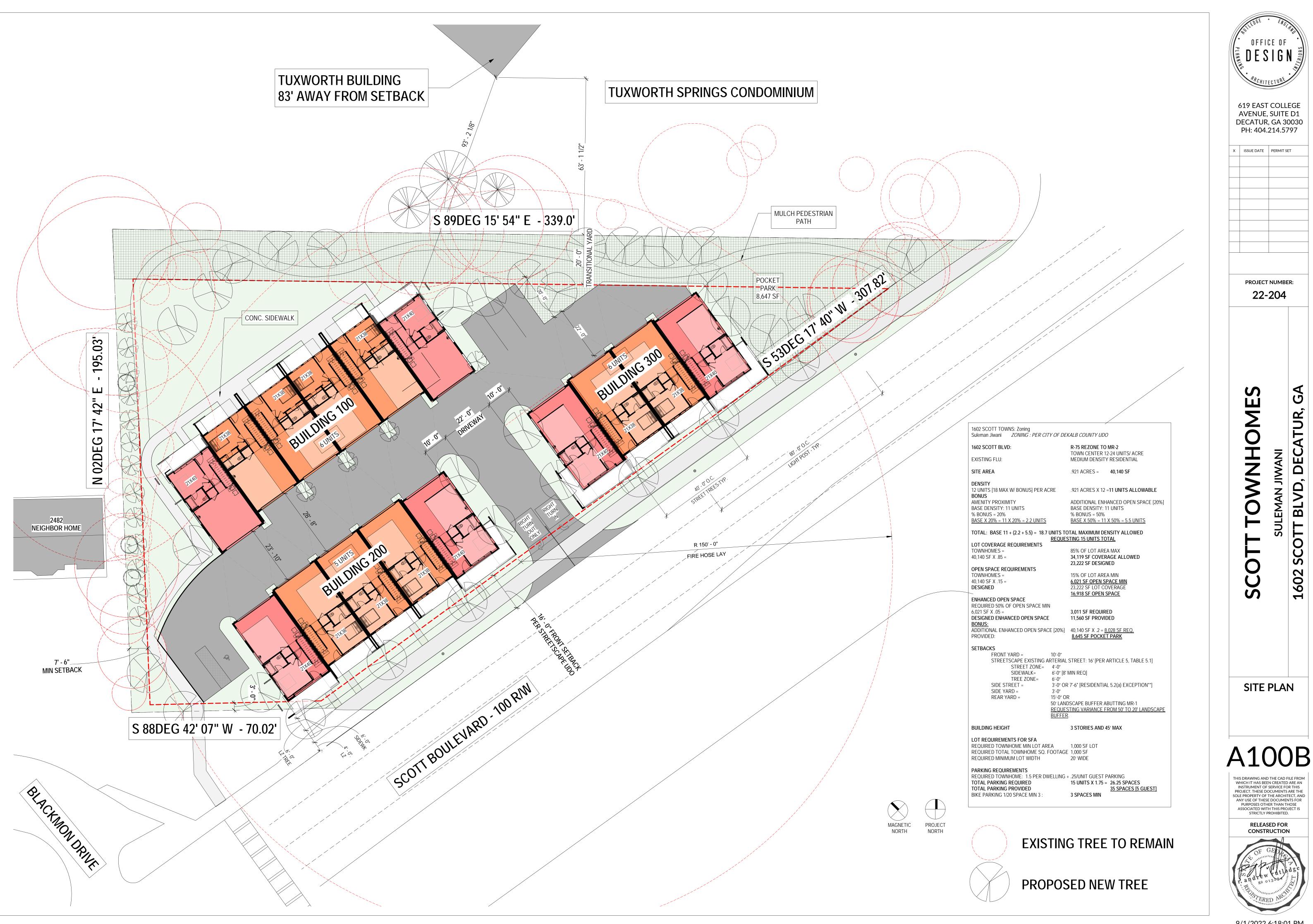
9/1/2022 6:17:28 PM



1 SITE PLAN ENLARGED WITH SURROUNDINGS

	ATTENSE OFFIN DES ARCHIT S19 EAST AVENUE, DECATUR PH: 404. ISSUE DATE	COLL SUITE , GA 30	• SHOIHJ • S		
	PROJECT NUMBER: 22-204				
	SCOTT TOWNHOMES	SULEMAN JIWANI	1602 SCOTT BLVD, DECATUR, GA		
	SITE	PLA	N		
W I PR SOL Al	S DRAWING AND HICH IT HAS BEE NSTRUMENT OF OJECT. THESE DC E PROPERTY OF 7 VY USE OF THESI PURPOSES OTH SSOCIATED WIT STRICTLY P	N CREATED SERVICE FC DCUMENTS THE ARCHIT E DOCUMEN ER THAN TI H THIS PRO ROHIBITED	ILE FROM ARE AN RT THIS ARE THE TECT, AND VTS FOR HOSE JECT IS		

9/1/2022 6:17:38 PM



9/1/2022 6:18:01 PM





GENERAL NOTES

1. ALL GYPSUM BOARD AT KITCHEN AND BATH AREAS SHALL BE WATER RESISTANT.

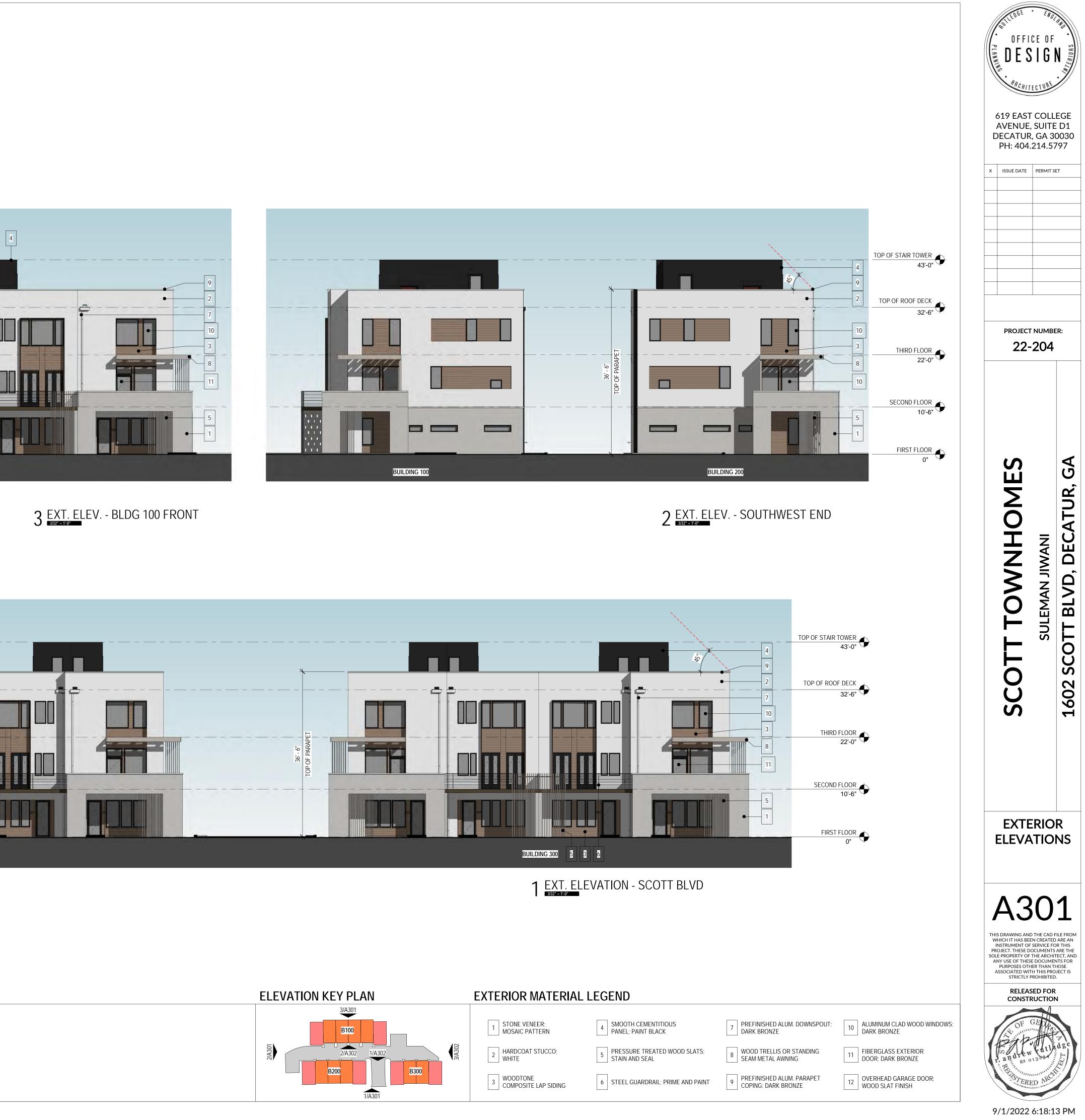
- 2. WOOD BASE SHALL BE 1X6 PAINT GRADE AT
- ALL UNIT WALLS UNLESS OTHERWISE NOTED.
- 3. INSTALL BLOCKING AT ALL BATHROOM
- ACCESSORIES, WALL CABINETS, AND SHELVING. 4. UNIT PLANS SHOW LOCATIONS OF LIGHT

FIXTURES ONLY, PROVIDE OUTLETS AS REQUIRED 8. CENTER VANITY LIGHTS OVER SINKS UNLESS BY BUILDING CODE.


DOORWAYS WHERE APPLICABLE UNLESS OTHERWISE NOTED.

6. DOORS ARE DIMENSIONED TO CENTER OF OPENING & DOORS TYPICALLY 6" OFF FACE OF JAMB TO WALL FRAMING UNLESS OTHERWISE NOTED.

7. WALLS ARE DIMENSIONED FROM FACE OF FRAMING UNLESS OTHERWISE NOTED. OTHERWISE NOTED.









GENERAL NOTES

BY BUILDING CODE.

1. ALL GYPSUM BOARD AT KITCHEN AND BATH

2. WOOD BASE SHALL BE 1X6 PAINT GRADE AT

ALL UNIT WALLS UNLESS OTHERWISE NOTED.

3. INSTALL BLOCKING AT ALL BATHROOM

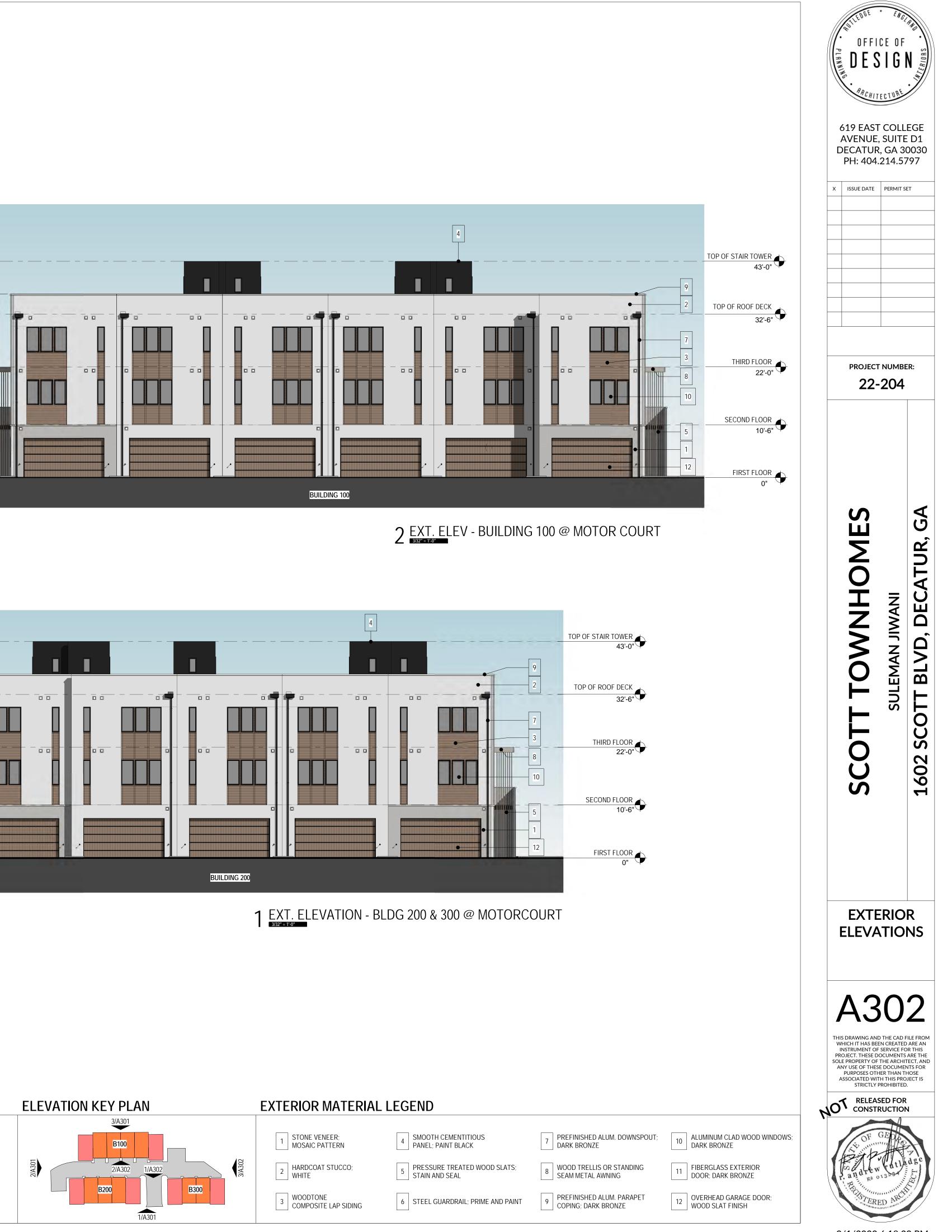
ACCESSORIES, WALL CABINETS, AND SHELVING. 4. UNIT PLANS SHOW LOCATIONS OF LIGHT

OPENING & DOORS TYPICALLY 6" OFF FACE OF JAMB TO WALL FRAMING UNLESS OTHERWISE NOTED.

7. WALLS ARE DIMENSIONED FROM FACE OF FRAMING UNLESS OTHERWISE NOTED. FIXTURES ONLY, PROVIDE OUTLETS AS REQUIRED 8. CENTER VANITY LIGHTS OVER SINKS UNLESS OTHERWISE NOTED.

11. INSULATION: R-13 WALLS, R-38 ROOF

12. STAIRS SHALL BE FIREBLOCKED @ TOP + BOTTOM OF EACH RUN



- 9/1/2022 6:18:29 PM

MAILING LIST FOR REZONING PROVIDED BY DEKALB COUNTY

SADRE ORAFAI JENNY R 2458 BLACKMON DR DECATUR GA 30033

STIRN CHRISTOPHER P 2470 BLACKMON DR DECATUR GA 30033

WF DECATUR CROSSING LLC 11440 SAN VICENTE BLVD STE 200 LOS ANGELES CA 90049

ALDI INC P.O. BOX 460049 DEPT 501 HOUSTON TX 77056

CPIF DECATUR OFFICE LLC 1910 FAIRVIEW AVE E STE 200 SEATTLE WA 98102

FREEMAN C SCOTT 120 TUXWORTH CIR DECATUR GA 30033

CASSINGHAM GUY H 124 TUXWORTH CIR DECATUR GA 30033

PARKER BRANDI 221 TUXWORTH CIR DECATUR GA 30033

MOBLEY MARTHA ANN 224 TUXWORTH CIR DECATUR GA 30033

MILLER KEITH M 909 TUXWORTH CIR DECATUR GA 30033 MERCADANTE LIZA N 911 TUXWORTH CIR DECATUR GA 30033

DUKES ANNE 1004 MCCLELEN WAY DECATUR GA 30033

OVERBY ROMVADEE C 1010 MCCLELEN WAY DECATUR GA 30033

MADDOX ANGIE 126 HURON ST DECATUR GA 30030

YAGHOUBIAN SARA 817 TUXWORTH CIR DECATUR GA 30033

CILIAX BRIAN J 806 TUXWORTH CIR DECATUR GA 30033

BENEDICT SAMUEL 431 LEONARDO AVE ATLANTA GA 30307

HALL JEWEL 311 TUXWORTH CIR DECATUR GA 30033

RHEE MINA 239 LOCUST ST NE ATLANTA GA 30317

WAGGENER WILLIAM G III 2464 BLACKMON DR DECATUR GA 30033 HAHN DAVID Y 2476 BLACKMON DR DECATUR GA 30033

NR DECATUR CROSSING PROPERTY OWNER 1057 E MORELAND ST CHARLOTTE NC 28294

SCOTT BOULEVARD SENIOR LP 1718 PEACHTREE ST NW STE 684 ATLANTA GA 30309

YOUNG JOANN EUBANKS 163 GARDEN LN DECATUR GA 30030

ROKOVICH D JURO VILLARAN 103 W 118TH ST # 5A NEW YORK NY 10026

GOSS SALLY J 122 TUXWORTH CIR DECATUR GA 30033

MEEKS H LAMAR 1912 BRANCH BND ATLANTA GA 30345

KERR GORDON H 1016 DREWRY ST ATLANTA GA 30306

DORNER TARIKA 905 TUXWORTH CIR DECATUR GA 30033

LEE ANJA 110 S COLUMBIA DR 9 DECATUR GA 30030 AYRES PAMELA J 1006 MCCLELEN WAY DECATUR GA 30033

RITCHIE ELIZABETH 2526 WHITEMARSH WAY SAVANNAH GA 31410

LOVE PHIL 811 TUXWORTH CIR DECATUR GA 30033

CARMICHAEL WILLIAM C II 3334 MONTREAL STA TUCKER GA 30084

KUMARASAMY MATHUMITHAN A 306 TUXWORTH CIR DECATUR GA 30033

LI YONGHUI 1065 WESTCROFT LN ROSWELL GA 30075

CHOW KASEY C 315 TUXWORTH CIR DECATUR GA 30033

PARKER DIANE M 3655 LONDON RD CHAMBLEE GA 30341

SHRIVASTAVA RITU 2482 BLACKMON DR DECATUR GA 30033

GOLDSMITH ALFRED SIMS 1269 CHESAPEAKE DR SW LILBURN GA 30047 HESS ACADEMY INC 1550 SCOTT BLVD DECATUR GA 30033

NORTH DECATUR PRESBYTERIAN CHURCH INC 611 MEDLOCK RD DECATUR GA 30033

ASBURY ATLANTA BM LLC 2905 PREMIERE PKWY 300 DULUTH GA 30097

DRAYTON WOODS PROPERTY LLC 415 SYCAMORE DR DECATUR GA 30030

HICKMAN MARY C 114 TUXWORTH CIR DECATUR GA 30033

HALL MARGARET KAY 220 TUXWORTH CIR DECATUR GA 30033

SKILLMAN JAMES DOUGLAS 214 TUXWORTH CIR DECATUR GA 30033

ROX PATRICK FITZGERALD 202 TUXWORTH CIR DECATUR GA 30033

FINK BENJAMIN 2488 CADILLAC DR ATLANTA GA 30345

KUCKUCK CHARLES L 11915 N HICKORY TRCE ALPHARETTA GA 30004 LITTLEFIELD HAROLD 270 N FARM DR ALPHARETTA GA 30004

CHEEMA WAQAS A 1052 GRAMERCY LANE LN ALPHARETTA GA 30004

VANCE MELANIE 308 TUXWORTH CIR DECATUR GA 30033

MAVURI VARAPRASAD R 313 TUXWORTH CIR DECATUR GA 30033

DINKEL DON L JR 2452 BLACKMON DR DECATUR GA 30033

WF DECATUR CROSSING LLC 11440 SAN VINCENTE BLVD LOS ANGELES CA 90049

MOUSSA AHMED 110 WILDWOOD AVE MONTCLAIR NJ 7043

FRANCIS JORDAN 1485 FAMA DR NE ATLANTA GA 30329

SMITH DINGLER JAMES ANTHONY 381 BROADWAY APT 2 CAMBRIDGE MA 2139

JAIN ANJALI RAO 205 TUXWORTH CIR DECATUR GA 30033 CHEEMA WAQAS 1052 GRAMERCY LANE ALPHARETTA GA 30004

PACES PLACE LLC 4591 STELLA DR NW ATLANTA GA 30327

TURNER JENNIFER A 916 TUXWORTH CIR DECATUR GA 30033

MACLEOD ROBERTA C 902 TUXWORTH CIR DECATUR GA 30033

JOINER DOROTHY M 521 RIVERSIDE DR LAGRANGE GA 30240

LAUGHERY JAMEY 821 TUXWORTH CIR DECATUR GA 30033

CROSS SHIRLEY S 822 TUXWORTH CIR DECATUR GA 30033

DOWNS STUART 816 TUXWORTH CIR DECATUR GA 30033

STEFANSSON STURLA 804 TUXWORTH CIR DECATUR GA 30033

TUXWORTH SPRINGS CONDO ASSOC 500 SUGAR MILL RD STE 200B ATLANTA GA 30350 PACHURA KIMBERLY J 2471 BLACKMON DR DECATUR GA 30033

ABRAMS MARSH LLC 856 STRATFORD RD AVONDALE ESTATES GA 30002

ASBURY ATLANTA BM LLC 2905 PREMIERE PKWY 300 DULUTH GA 30097

HUNTER MARCIA M NKA 110 TUXWORTH CIR DECATUR GA 30033

MP 121 TUXWORTH CIRCLE LLC 125 CLAIREMONT AVE STE 270 DECATUR GA 30030

LIGON SARA M 1677 FREMONT DR SW STONE MOUNTAIN GA 30087

BUTLER ELLIE CHRISTINE 218 TUXWORTH CIR UNIT 218 DECATUR GA 30033

KINNEY DEBORAH REVOCABLE TRUST 162 HARBOURSIDE CIR JUPITER FL 33477

COOPER JANE S 914 TUXWORTH CIR DECATUR GA 30033

TUXWORTH SPRINGS CONDO ASSOC 500 SUGAR MILL RD STE 200B ATLANTA GA 30350 DANIEL LEE GINA SUZANNE GUARDIAN 1804 MARLBROOK DR ATLANTA GA 30307

SAYERS DONNA L 820 TUXWORTH CIR DECATUR GA 30033

CHEPAITIS PATRICK STEPHEN 812 TUXWORTH CIR DECATUR GA 30033

MANCHESTER ADAM G 318 TUXWORTH CIR DECATUR GA 30033

WANG BI 323 TUXWORTH CIR DECATUR GA 30033

TUXWORTH SPRINGS CONDO ASSOC 500 SUGAR MILL RD STE 200B ATLANTA GA 30350

BURT GARLAND CLIFFORD 106 TUXWORTH CIR DECATUR GA 30033

DANIELS URSULA NICOLE 112 TUXWORTH CIR DECATUR GA 30033

SCHMIDT LORI ANN 111 TUXWORTH CIR CONDO 1 DECATUR GA 30033

TRUONG DINA 203 TUXWORTH CIR # 203 DECATUR GA 30033 TUCKER BRENT ANDREW 216 TUXWORTH CIR DECATUR GA 30033

PRIEST VIRGINIA 212 TUXWORTH CIR DECATUR GA 30033

LOWRY BARBARA KATHERINE 910 TUXWORTH CIR DECATUR GA 30033

CAMALO ROSE ANN 906 TUXWORTH CIR DECATUR GA 30033

EJAZ KIRAN 1005 MCCLELEN WAY DECATUR GA 30033

BUTSCHER JOHN J 810 TUXWORTH CIR DECATUR GA 30033

CARMICHAEL WILLIAM C II 3334 MONTREAL STA TUCKER GA 30084

GROUP W E LTD 1628 SCOTT BLVD # 1411 DECATUR GA 30033

HOLLENDER MICHAEL J 2461 BLACKMON DR DECATUR GA 30033

EDMOND MARY E B 2453 BLACKMON DR DECATUR GA 30033 KEMP JUDITH 102 TUXWORTH CIR DECATUR GA 30033

SOBON PATRICIA M 104 TUXWORTH CIR DECATUR GA 30033

GOGGINS MAURA A 105 TUXWORTH CIR DECATUR GA 30033

WILLIAMS GREGORY E 103 TUXWORTH CIR DECATUR GA 30033

CREIGHTON CORINNE MARIE 210 TUXWORTH CIR DECATUR GA 30033

REITER SAMUEL ALEXANDER 208 TUXWORTH CIR DECATUR GA 30033

CASTRO JUAN 3330 AMHURST COUORT CUMMING GA 30041

LAWSON JANE A 912 TUXWORTH CIR DECATUR GA 30033

COLBURN KATHRYN D 908 TUXWORTH CIR DECATUR GA 30033

CESTARO GEOFFREY 1007 MCCLELEN WAY DECATUR GA 30033 HAMILTON JAMES WARREN 1009 MCCLELEN WAY DECATUR GA 30033

JARAMILLO UNDERWOOD PAULA ALICIA 824 TUXWORTH CIR UNIT 824 DECATUR GA 30033

BUREL KANE LEGAL TRUST 3275 CASTLEBERRY VILLAGE DR CUMMING GA 30040

COOPER DEBORAH ANNE 808 TUXWORTH CIR DECATUR GA 30033

ADAMS JAN B 314 TUXWORTH CIR DECATUR GA 30033

NEWMAN JENNIFER A 310 TUXWORTH CIR DECATUR GA 30033

BENTLEY THOMAS D 2448 BLACKMON DR DECATUR GA 30033

GOLDSMITH ALFRED SIMS 1269 CHESAPEAKE DR SW LILBURN GA 30047

DEVELOPMENT AUTHORITY OF DEKALB COUN 558 E STONEWALL ST SUITE 120 CHARLOTTE NC 28202

TERRA INVESTMENTS V LTD 5200 BUFFINGTON RD ATLANTA GA 30349 DANIELS URSULA N 112 TUXWORTH CIR DECATUR GA 30033

MAVURI KRISHNAPRIY S 2423 PORTSMOUTH CT MARIETTA GA 30064 BROOKS FOURNIER REBECCA PO BOX 15437 ATLANTA GA 30333

STRICKLAND LEX W JR 317 TUXWORTH CIR DECATUR GA 30033

NEWSOME CONNIE M 211 TUXWORTH CIR DECATUR GA 30033

RUMMEL MARTHA S 222 TUXWORTH CIR DECATUR GA 30033

901 TUXWORTH CIRCLE LLC 5805 STATE BRIDGE RD G413 JOHNS CREEK GA 30097

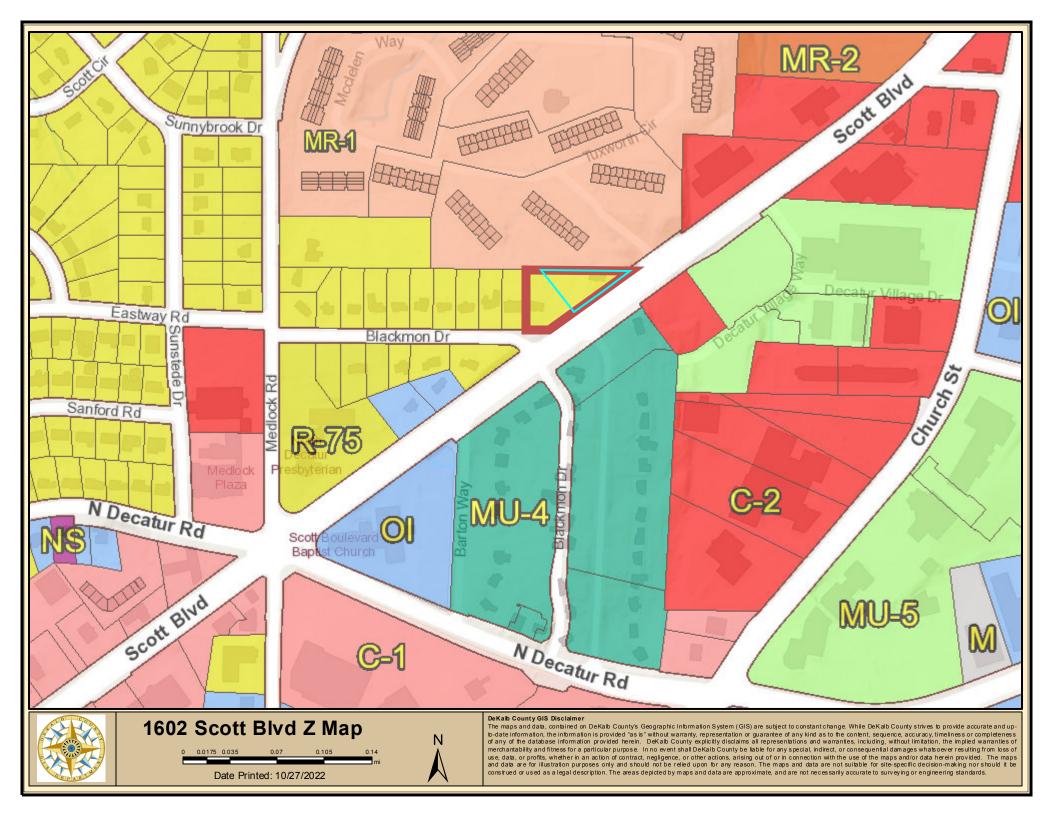
WALTON CHRISTOPHER 915 TUXWORTH CIR DECATUR GA 30033

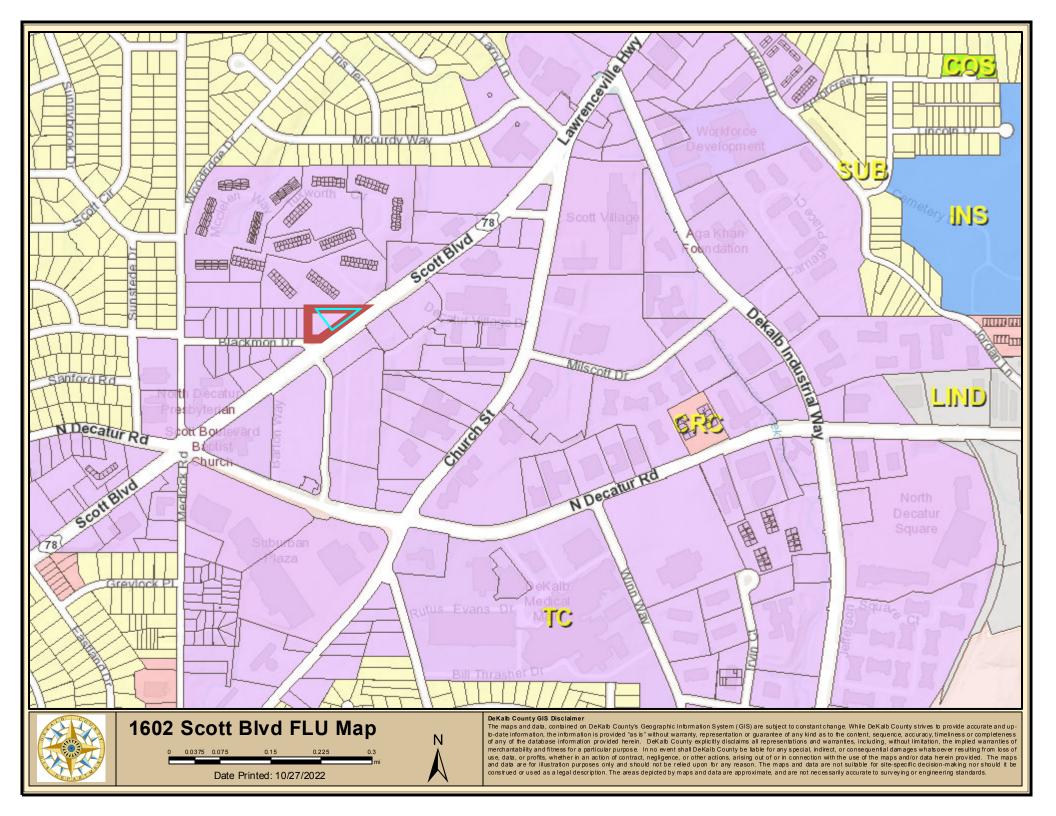
PUCKETT ARTHUR M 2983 GREENWILLOW DR ATLANTA GA 30345

RIVALSI DANIEL M 1001 MCCLELEN WAY DECATUR GA 30033

LYLES TOBY A 823 TUXWORTH CIR DECATUR GA 30033

MCHENRY LYNNE 802 TUXWORTH CIR DECATUR GA 30033







	1602 Scott Blvd	aeria	
	0 0.0075 0.015	0.03	0.
A R THE	Date Printed: 1	0/27/2	022

DeKalb County GIS Disclaimer

Ν

0.045

0.06

The maps and data, contained on DeKalb County's Geographic Information System (GIS) are subject to constant change. While DeKalb County strives to provide accurate and up-The maps and data, contained on Dekab Countys Geographic information system (GIS) are subject to constant change. While Dekab County strives to provide data if the biddle information is provided as if without warranty, representation or guarantee of any kind as to be content, sequence, accuracy, timelines or completeness of any of the database information is provided as if without warranty, representation or guarantee of any kind as to be content, sequence, accuracy, timelines or completeness of any of the database information provided herein. Dekab County explicitly disclaims all representations and warrantes, including, without limitation, the impled warrantes of merchantability and fitness for a particular purpose. In no event shall Dekab County be lable for any special, indirect, or consequential damages whatsoever resulting from loss of use, data, or profits, whether in an action of contract, negligence, or other actions, arising out of or in connection with the use of the maps and/or data herein provided. The maps and data are not suitable for site specific decision-making nor should it be ware and leave and data are not suitable for site specific decision-making nor should it be construed or used as a legal description. The areas depicted by maps and data are approximate, and are not necessarily accurate to surveying or engineering standards.