

DeKalb County Department of Planning & Sustainability 178 Sams Street, Decatur, GA 30030 (404) 371-2155 / <u>www.dekalbcountyga.gov/planning</u>

Planning Commission Hearing Date: November 1, 2022 Board of Commissioners Hearing Date: November 17, 2022

STAFF ANALYSIS

Case No.:	SLUP-22-1246099	Agenda #: 2022-2268	
Location/Address:	1193 Sherrington Drive	Commission District: 05 Super District: 07	
Parcel ID(s):	15-224-09-062		
Request:	Special Land Use Permit to operate a child caring institution for four (4) to six (6) children.		
Property Owner(s):	Monique Hardnett		
Applicant/Agent:	Monique Hardnett		
Acreage:	0.43 acres		
Existing Land Use:	Residential		
Surrounding Properties:	North: R-100 East: R-100 South: R-100 West: RSM		
Comprehensive Plan:	SUB X Con	nsistent Inconsistent	

Staff Recommendation: Deferral.

The applicant is seeking a special land use permit (SLUP) to establish a child caring institution (for four (4) to six (6) children). The requested use is consistent with the *Zoning Ordinance* and does not detract from the goals of the *Comprehensive Plan*. The subject property is located in the Suburban (SUB) future land use character area, which includes institutional use as a primary land use (pg. 115). The proposal permits a residential group home for "youths with developmental disabilities...[including intellectual disability, autism spectrum disorder, Down syndrome, and cerebral palsy]" that may serve the needs of its immediate residential community. However, the application materials indicate that residents up to age 21 may be permitted to stay. Child caring institutions are limited to children (age 17 or younger). Further consideration is recommended regarding the flexibility to extend residency to individuals age 18-21.

The site should be adequate for the proposed use in a residential setting. The provided floor plan shows three bedrooms and two bathrooms for the children. The adverse impacts based on the manner and time of operation should be minimal, and the driveway is sufficient to accommodate at least four vehicles. No expansion or exterior modification of the existing structure is proposed.

Therefore, upon review of Sections 7.4.6 and 4.2.41 of the *Zoning Ordinance*, staff recommends deferral of the special land use permit request to afford the applicant time to clarify the request.



DEKALB COUNTY GOVERNMENT PLANNING DEPARTMENT DISTRIBUTION FORM

NOTE: PLEASE RETURN ALL COMMENTS VIA EMAIL OR FAX TO EXPEDITE THE PROCESS TO MICHELLE ALEXANDER <u>mmalexander@dekalbcountyga.gov</u> AND/OR LASONDRA HILL <u>lahill@dekalbcountyga.gov</u>

COMMENTS FORM: PUBLIC WORKS WATER AND SEWER

Case No.: SLUP-22-1246099	
Parcel I.D. #:	
Address: 1193 SHERRINGTON D	R
STONE MOUNTAIN, GA 3	3008
WATER:	
Size of existing water main: 8"AC	(adequate/inadequate)
Distance from property to nearest main: _	Adjacent
Size of line required, if inadequate:	nown
SEWER:	
Outfall Servicing Project: Upper Snap	ofinger Creek
Is sewer adjacent to property: Yes (X)No (
Water Treatment Facility: SnapFinger	Treatment Plant () inadequate
Sewage Capacity; <u>36</u> (MGPD)	Current Flow: <u>28.2</u> (MGPD)
COMMENTS:	
Sewer Capacity is not required if the	e work is an addition
Sewer Capacity is required if the w	vork is a demo and rebuild
	Signature: Yola Lewis

DEKALB COUNTY

Board of Health

-14 0,00

10/17/2022

To: Ms. Madolyn Spann, Planning Manager Mr. John Reid, Senior Planner
From: Ryan Cira, Environmental Health Manager
Cc: Alan Gaines, Technical Sevices Manager
Re: Rezone Application Review

General Comments:

DeKalb County Health Regulations prohibit use of on-site sewage disposal systems for

- multiple dwellings
- food service establishments
- hotels and motels
- commercial laundries
- funeral homes
- schools
- nursing care facilities
- personal care homes with more than six (6) clients
- child or adult day care facilities with more than six (6) clients
- residential facilities containing food service establishments

If proposal will use on-site sewage disposal, please contact the Land Use Section (404) 508-7900.

Any proposal, which will alter wastewater flow to an on-site sewage disposal system, must be reviewed by this office prior to construction.

This office must approve any proposed food service operation or swimming pool prior to starting construction.

Public health recommends the inclusion of sidewalks to continue a preexisting sidewalk network or begin a new sidewalk network. Sidewalks can provide safe and convenient pedestrian access to a community-oriented facility and access to adjacent facilities and neighborhoods.

For a public transportation route, there shall be a 5ft. sidewalk with a buffer between the sidewalk and the road. There shall be enough space next to sidewalk for bus shelter's concrete pad installation.

Since DeKalb County is classified as a Zone 1 radon county, this office recommends the use of radon resistant construction.

DeKalb County Board of Health

DeKalb County Board of Health

404.508.7900 • www.dekalbhealth.net

10/17/2022

N13 2022-2263 Z-22-1246093 18-267-01-004, 18-267-01-007, 18-267-01-008 3375 Northeast Expy, Chamblee, GA 30341 Amendment - Please review general comments. - Note: This property may be on septic. Based on our records several surrounding properties have septic system installed. Our office does not have records that indicates installation. N14 2022-2264 Z-22-1246095 18-049-01-012, 18-049-01-013 1620 Scott Blvd., Decatur, GA 30033 Amendment - Please review general comments. Note: This property may be on septic. Based on our records several surrounding properties have septic system installed. Our office does not have records that indicates installation. N15 2022 2265 Z22-1246096 15-248-09-015 2739 Craigie Ave., Decatur, GA 30030 Amendment - Please review general comments. N16 2022-2268 SLUP-22-1246099 15-224-09-062 1193 Sherrington Drive, Stone Mountain, GA 30083

Amendment

-

- Please review general comments.



Development Service Center 178 Sams Street Decatur, GA 30030 <u>www.dekalbcountyga.gov/planning</u> 404-371-2155 (o); 404-371-4556 (f)

T DEPARTMENT OF PLANNING & SUSTAINABILITY

Chief Executive Officer Michael Thurmond Director Andrew A. Baker, AICP

Zoning Comments – October 2022

- **N1.** No package to review.
- N2. 1845 Lawrenceville Hwy. Lawrencville Hwy is a state route. GDOT review and approval required prior to permitting. Lawrenceville Hwy is classified as a major arterial. Requires a right of way dedication of 50 feet from centerline OR such that all public infrastructure is within right of way, whichever greater. Add ADA Ramps and a pedestrian crossing across Jordan Lane. Requires a 5-foot landscape strip with a 10 foot multi-use path. No poles may remain within the limits of the path. Requires pedestrian scale streetlights. Jordan Lane is classified as a local road. Requires a right of way dedication of 27.5 feet from centerline OR such that all public infrastructure greater. Requires 12-foot travel lane from centerline with curb and gutter. Requires a 5-foot landscape strip with a 5-foot sidewalk. Requires pedestrian scale streetlights. No poles may remain within the limits of the sidewalk. Driveway on Jordan Lane cannot be relocated without Transportation approval- proposed location acceptable.
- N3. 1251 Robinwood Rd. Build 5 foot sidewalks in front of the subject property and extend to Lawrenceville Hwy within the current right of way. Robinwood Rd is classified as a local road. Requires a right of way dedication of 27.5 feet from centerline OR such that all public infrastructure is within right of way, whichever greater. Requires 12 foot travel lane from centerline with curb and gutter. Requires a 5 foot landscape strip with a 5 foot sidewalk on right of way. Requires pedestrian scale streetlights. Street parking within the right of way must be approved by Roads & Drainage prior to permitting. No poles may remain within the limits of the sidewalk. Interior streets/alleys must be private.
- N4. 3458 Mountain Drive. Mountain Drive is a state route and requires GDOT review and approval prior to permitting. Requires traffic study to determine required number of lanes and queue lengths at entrances. The study will also determine the need for left turn lanes into the development. Mountain Drive is classified as a collector road. Requires a right of way dedication of 35 from centerline OR such that all public infrastructure is within right of way, whichever greater. Requires a 5 foot landscape strip with a 10 foot multi-use path. No poles may remain within the limits of the path. Requires pedestrian scale streetlights. Speed Limit is 45 mph (per plans). Watch minimum driveway separation spacing in Sec 14-200(6). Speed Limits between 36 to 45mph requires 245 feet of separation between driveways. Developments with 151-300 residential units require 3 access points (Land development Code Sec 14-200(5).) Suggest that if you are seeking a variance that you do it within the zoning process. Interior street must be private.
- N5. 6168 Marbut Rd. No parking allowed on Marbut Road.
- N6/N7. 2179 Bouldercrest Road. Bouldercrest Road is classified as a major arterial. Requires a right of way dedication of 50 from centerline OR such that all public infrastructure is within right of way, whichever greater. Replace curbing along property frontage. Requires a 5 foot landscape strip with a 10 foot mulituse path. No poles may remain within the limits of the path. Requires pedestrian scale streetlights. No Parking allowed within the right of way.
- **N8. 3507 Memorial Drive.** Memorial Drive is a state route. GDOT review and approval required prior to permitting. No comment. Based on the plan, this site it interior to the property and not adjacent to a right of way.

- **N9. 311 South Howard St.** (They have the wrong address on the application. It is 211 South Howard Street.) Memorial Drive is a state route within the City of Atlanta. Both agencies will have to review and approve the requirements prior to permitting. For DeKalb: Memorial Drive requires a right of way dedication of 50 foot from centerline OR such that all public infrastructure is within right of way, whichever greater. Requires a 5 foot landscape strip with a 10 foot mulituse path. No poles may remain within the limits of the path. Requires pedestrian scale streetlights. DeKalb Transportation will defer to the City of Atlanta comments for right of way dedication of 35 feet from centerline OR such that all public infrastructure is a collector street. South Howard Street requires a right of way dedication of 35 feet from centerline OR such that all public infrastructure is within right of way, whichever greater. Requires a 5 foot landscape strip with a 10 foot mulituse path. No poles may remain within right of way, whichever greater. Requires a 5 foot landscape strip with a 10 foot mulituse path. No poles may remain within right of way, whichever greater. Requires a 5 foot landscape strip with a 10 foot mulituse path. No poles may remain within the limits of the path. Requires a 5 foot landscape strip with a 10 foot mulituse path. No poles may remain within the limits of the path. Requires a 5 foot landscape strip with a 10 foot mulituse path. No poles may remain within the limits of the path. Requires pedestrian scale streetlights. Access point must remain at the southern property line on South Howard St. Interior private alley (instead of a shared drive for permitting) must be private. Shared drives not allowed for 6 lots, private alley in this case is allowed.
- N10. 1347 Bermuda Road. By Code- shared driveways can only be for 2 lots. A variance will be necessary to have 6 lots on a shared driveway. Suggestion: widen to 24 feet and make it a private road. Bermuda Road is classified as a collector road. requires a right of way dedication of 35 from centerline OR such that all public infrastructure is within right of way, whichever greater. Requires a 5 foot landscape strip with a 10 foot mulituse path. No poles may remain within the limits of the path. Requires pedestrian scale streetlights. Watch minimum separation of drives/roads in section 14-200(6) based on the speed limit of the road.
- **N11. 8067** Rockbridge Road. No Access on The Trace. Rockbridge Road is classified as a major arterial. Requires a right of way dedication of 50 feet from centerline OR such that all public infrastructure is within right of way, whichever greater. Requires a 5 foot landscape strip with a 10 foot mulituse path. No poles may remain within the limits of the path. Requires pedestrian scale streetlights. The Trace is classified as a local road. Requires a right of way dedication of 27.5 feet from centerline OR such that all public infrastructure is within right of way, whichever greater. Requires a 5 foot landscape strip with a 5 foot sidewalk path. No poles may remain within the limits of the sidewalk. Requires pedestrian scale streetlights. This property is within the interior of a curve. Intersection sight distance exiting the property (based on AASHTO guidance and sealed by a professional engineer) must be met prior to permitting. Guardrail resign must also take place by a professional engineer along the Rockbridge frontage.
- N12. 1065 Fayetteville Rd. Fayetteville Road is classified as a collector road. Requires a right of way dedication of 35 feet from centerline OR such that all public infrastructure is within right of way, whichever greater. Requires a 5 foot landscape strip with a 10 foot mulituse path. No poles may remain within the limits of the path. Requires pedestrian scale streetlights. Graham Circle is classified as a local road. Requires a right of way dedication of 27.5 feet from centerline OR such that all public infrastructure is within right of way, whichever greater. Requires a 12 foot travel lane from centerline of road. Requires a 5 foot landscape strip with a 5 foot sidewalk path. No poles may remain within the limits of the sidewalk. Requires pedestrian scale streetlights. Interior streets are shown on site plan as private. If they become public: Requires a right of way dedication of 55 feet. Requires a 5 foot landscape strip with a 6 foot sidewalk. No poles may remain within the limits of the sidewalk. Requires a right of way dedication of 55 feet. Requires a 5 foot landscape strip with a 6 foot sidewalk. No poles may remain within the limits of the sidewalk. Requires pedestrian scale streetlights.
- **N13. 2255, 3375, 3395 Northeast Expressway.** All access is from GDOT right of way. GDOT review and permits required. Further discussions required around the Peachtree Greenway Trail connection. All public infrastructure must be on right of way.
- N14. 1602 Scott Blvd. Scott Blvd is a state route. GDOT review and approval required prior to permitting. Scott Blvd is classified as a major arterial. Requires a right of way dedication of 50 feet from centerline OR such that all public infrastructure is within right of way, whichever greater. Requires a 5 foot landscape strip with a 10 foot mulituse path. Extend Path to and along Blackmon Drive frontage. No poles may remain within the limits of the path. Requires pedestrian scale streetlights. All interior streets to be private. No access allowed on Blackmon Drive Right in right out only allowed on Scott Blvd- with proper design to prohibit restricted movements.
- N15. 2739 Craigie Ave. No comment.
- N16. 1259 Sheppard Ct. No comment.

N17/N18. Not in package to review.

N19. No comment.



DEKALB COUNTY GOVERNMENT PLANNING DEPARTMENT DISTRIBUTION FORM

<u>The following areas below may warrant comments from the Development Division. Please respond</u> accordingly as the issues relate to the proposed request and the site plan enclosed as it relates to Chapter 14. You may address applicable disciplines.

DEVELOPMENT ANALYSIS:

• Storm Water Management

Compliance with the Georgia Stormwater Management Manual, DeKalb County Code of Ordinances 14-40 for Stormwater Management and 14-42 for Storm Water Quality Control (sections have been amended recently; please request the amended chapter), to include Runoff Reduction Volume where applicable is required as a condition of land development permit approval. Use Volume Three of the G.S.M.M. for best maintenance practices. Use the NOAA Atlas 14 Point Precipitation Data set specific to the site. Recommend Low Impact Development features/ Green Infrastructure be included in the proposed site design to protect as much as practicable the statewaters and special flood hazard areas.

• Flood Hazard Area/Wetlands

The presence of FEMA Flood Hazard Area was not indicated in the County G.I.S. mapping records for the site; and should be noted in the plans at the time of any land development permit application. Encroachment of flood hazard areas require compliance with Article IV of Chapter 14 and FEMA floodplain regulations

• Landscaping/Tree Preservation

Landscaping and tree preservation plans for any building, or parking lot must comply with DeKalb County Code of Ordinances 14-39 as well as Chapter 27 Article 5 and are subject to approval from the County Arborist.

• Tributary Buffer

State water buffer was reflected in the G.I.S. records for the site. Typical state waters buffer have a 75' undisturbed stream buffer and land development within the undisturbed creek buffer is prohibited without a variance per DeKalb County Code of Ordinances 14-44.1.



DEKALB COUNTY GOVERNMENT PLANNING DEPARTMENT DISTRIBUTION FORM

NOTE: PLEASE RETURN ALL COMMENTS VIA EMAIL OR FAX TO EXPEDITE THE PROCESS TO MICHELLE ALEXANDER <u>mmalexander@dekalbcountyga.gov</u> AND/OR LASONDRA HILL <u>lahill@dekalbcountyga.gov</u>

COMMENTS FORM: PUBLIC WORKS TRAFFIC ENGINEERING

Case No.: SUP-22-1246095	Parcel I.D. #:	15-224-09-	-062
Address: 193			
She Rainerod De.			
51N. M.T.N. GA 300 83)		

Adjacent Roadway (s):

(classification)

(classification)

Capacity (TPD)	Capacity (TPD)
Latest Count (TPD)	Latest Count (TPD)
Hourly Capacity (VPH)	Hourly Capacity (VPH)
Peak Hour. Volume (VPH)	Peak Hour. Volume (VPH)
Existing number of traffic lanes	Existing number of traffic lanes
Existing right of way width	Existing right of way width
Proposed number of traffic lanes	Proposed number of traffic lanes
Proposed right of way width	Proposed right of way width

Please provide additional information relating to the following statement.

According to studies conducted by the Institute of Traffic Engineers (ITE) <u>6/7TH</u> Edition (whichever is applicable), churches generate an average of fifteen (15) vehicle trip end (VTE) per I, 000 square feet of floor area, with an eight (8%) percent peak hour factor. Based on the above formula, the______square foot place of worship building would generate_____vehicle trip ends, with approximately_____peak hour vehicle trip ends.

Single Family residence, on the other hand, would generate ten (10) VTE's per day per dwelling unit, with a ten (10%) percent peak hour factor. Based on the above referenced formula, the _____(Single Family Residential) District designation which allows a maximum of _____units per acres, and the given fact that the project site is approximately _____acres in land area, _____daily vehicle trip end, and _____peak hour vehicle trip end would be generated with residential development of the parcel.

COMMENTS:

Field An CUMUPT	d planie Triottic	REVIEWED. PATTERNI.	Xto thing	fond	they would
		·····			
			Signature:	Sta	And M Rope

DeKalb County

404.371.2155 (o) 404.371.4556 (f) DeKalbCountyGa.gov 168 Sams Street Suite 3600 Decatur, GA 30030

DEPARTMENT OF PLANNING & SUSTAINABILITY

SPECIAL LAND USE PERMIT APPLICATION Amendments will not be accepted after 5 working days after the filing deadline.
Date Received: Application No:
APPLICANT NAME: Monique Hardnett
Daytime Phone: (404) 337-5611 E-Mail: Monique. Hordnett@fosterkidsrus.org
Mailing Address: 1259 Sheppord Court. Stone Mountain GA 30083
Owner Name:
Daytime Phone: E-Mail:
Mailing Address:
Stone Mountain DeKalb County, GA, 30083
Parcel ID: 15 224 04 062 Acreage or Square Feet: 3149 Commission Districts 5 \mathcal{E} 7 Existing Zoning: $\mathcal{R} = 100$ Proposed Special Land Use (SLUP) $(SLUP)$

I hereby authorize the staff of the Planning and Sustainable Department to inspect the property that is the subject of this application.

Owner: _____ Agent: _____ Signature of Applicant

Printed Name of Applicant: lonique dne Har Notary Signature and Seal: P:\Current_Planning\Forms\Application Forms 2018

Monique Hardnett 1193 Sherrington Drive, Stone Mountain GA 30083 <u>monique.hardnett@fosterkidsrus.org</u> Telephone # 404-337-5611

August 13, 2022

RE: A Proposed Rezoning Project for: <u>1193 Sherrington Drive,</u> <u>Stone Mountain GA 30083</u>

Dear Property Owners,

We would like for you to join our Zoom meeting on Tuesday August 30th, at 7.30 pm to 8.30 pm to discuss the rezoning of the property located at 1193 Sherrington Drive, Stone Mountain GA 30083. The main purpose of this rezoning is to operate a Child Caring Placement for special needs children.

If you are not able to attend but would like to contact us via email or phone please send you request to me directly to the contact information above.

Below are the meeting instructions.

YOU ARE INVITED TO A ZONING MEETING

Monique Hardnett is inviting you to a scheduled Zoom meeting. Topic: Monique Hardnett's Zoom Meeting Time: Aug 30, 2022 07:30 PM Eastern Time (US and Canada)



Join Zoom Meeting https://us04web.zoom.us/j/71376572913?pwd=iOdxRxzAiA7AsgjWUFvoxZgbLE aJQ8.1

> Meeting ID: 713 7657 2913 Passcode: fCwpz6

Sincerely,

Monique Hardnett

Zoom meeting invitation - Monique Hardnett's Zoom Meeting

From Monique Hardnett <monique.hardnett@fosterkidsrus.org>

To <lavern_mclendon@morganbay.org> Date 2022-08-13 3:02 pm

Part 1.3.ics (~726 B) Zoom-Meeting.ics (~709 B)

Monique Hardnett is inviting you to a scheduled Zoom meeting.

Topic: Monique Hardnett's Zoom Meeting Time: Aug 30, 2022 07:30 PM Eastern Time (US and Canada)

Join Zoom Meeting https://us04web.zoom.us/j/71376572913?pwd=iOdxRxzAiA7AsgjWUEvoxZgbLEaJQ8.1

Meeting ID: 713 7657 2913 Passcode: fCwpz6

Screen shot of HOA meeting yesterday

From Nikki <monique.hardnett@gmail.com>

Lavern Mclendon <lavern_mclendon@morganbay.org> То

Date 2022-08-31 8:58 am

Screenshot_20220830-193248_Zoom.jpg(~68 KB) Screenshot_20220830-193158_Zoom.jpg(~135 KB)

Screenshot_20220830-193330_Zoom.jpg(~168 KB) Screenshot_20220830-193216_Zoom.jpg(~393 KB)

~168 KB

Attached

Screenshot_20220830-193248_Zoom.jpg



~68 KB	Screenshot_202208	30-193158_Zoom).jpg	~135 KB
		Core Parenter (F)	#* 2, 14	
		A family		
		Manager Margaret	1.96	
		te en	L an	
		anne 🔁	4 pt	
		🔁 tate a layar	k m	
		Etmess	£ m	
		i rias	1 mi	
		And B W Association	9.00	1
		a Lawy SL	-	
			-	
		0.00 2	£()	

Screenshot_20220830-193330_Zoom.jpg

Concern Processing in the	* 1 a . 454
GE Service	
1210 -0.0	
Cis Hereinand	angle
T and	6. н
R	1.0
C satura	f m
Co man	1.0
C market	5.4
E here blant to	÷ =
ville	1 m
and to prove to	N
🚱 64- 75 Car	

168 KB	Screenshot_20220830-193216_Zoom.jpg	~393 KB
	More deal and the	
	A starter a	



1259 Sheppard Court, Stone Mountain. GA 30083 Telephone Contact: (404) 337-5611 Email: getinvolved@fosterkidsrus.org

Request for Rezoning Special land Use Permit for Child Caring Institution (CCI)


Program Overview

I Believe the Children are our Future Care Institution (CCI) is requesting a Special Land Use Permit to operate a CCI specialty care group home for youths between the ages of 14 years old and 21 years old. The demographic of youths in this program are described as youths with developmental disabilities. Among the most common are intellectual disability, autism spectrum disorder, Down syndrome, and cerebral palsy, this group also includes with high level behavioral management problems. The home will house 6 youths and will have 24/7 coverage for all youth. This will be provided with a two direct care staff, a director, and a Life coach. The Staff will work on a twelve rotation shift. They will be security camera for additional support and all the smoke detectors and fire alarm systems will be hardwire into law enforcement and the fire department. The home is required to have two (2) fire extinguisher and the staff are required to be trained in fire safety and CPR certified.

Purpose of the House: The house has 3 bedrooms on the 1st level which will be used to house six children (6) with 2 twin beds a dresser and a two(2) night stands in each room. On the lower level of the house will be the conference, staff quarters and the office for the business staff. Youths will not be allowed on the second level with out prior approval and will be supervised by two staff.

<u>**Parking**</u> – The location can hold up to four(4) cars in the parking space and two (2) including the garage. On each shift they will not be more than two cars parked in the parking space per day.

zoned with a capacity of six or more youths and young adults and must also obtain a residential care licensing (RCCL) for operation in the state of Georgia within all local counties and cities only. Ms. Hardnett must submit a copy of the zoning letter and the Fire Marshall inspection before she will be allowed to obtain licensing from RCCL and OPM. The average time frame to complete this process is twelve(12) months and therefore we would like to get approval for zoning so we can move forward with all the other prerequisites for the program application and paperwork submission. All contract from the Office of Provider Management (OPM) is given twice per year July/October of each current year. All application is accepted by Office of Provider Management (OPM) in November 2022 and February 2023.



Location Address: 1193 Sherrington Dr, Stone Mountain, GA 30083

Brick Home with five exits - Single Family Home with in Law suite

Parking Space for 4 to 6 Cars in front of House

4 bedrooms /3 ½ bathrooms Main Floor Total Sq ft : 1836 Basement Total Sq ft. 1313

Other relevant information regarding Re-zoning request:

- 1. **HOA Presence:** Home is in a voluntary HOA with no covenants or rules for homeowners.
- 2. <u>Notification of intent Letter</u>: After this pre-application meeting letters will be sent homeowners in the community advising of the company's intent to rezone for a CCI group home.
- 3. <u>Meeting Held August 30th @ 7.30 pm</u> No opposition to move forward with plan for HOA or homeowners

Company requesting the Special Land Use Permit

I Believe the Children are our Future Inc. Address : 1259 Sheppard Court, Stone Mountain. GA 30083 Telephone Contact: (404) 337-5611 Email: getinvolved@fosterkidsrus.org

STATEMENT OF CONDITIONS DISCUSSED WITH THE NEIGHBORHOOD

The rezoning discussion was held via Zoom on August 30th @ 7:30 pm. There was an overall 95% approval from the HOA members, however about 5% of the homeowners were concerned with property value going down and insurance rates going up.

Ms. Hardnett was able to explain to the group that this was only for a special land use permit and that it would not impact property value or insurance rate of the properties. Ms. Hardnett told the group that she also lives in the community and was fully vested in the property value and community safety. Ms. Hardnett assured them that they will always be full supervision at the home and that the youths are not considered high risk for crime or any other serious offences. These were children with special needs who need care and supervision and did not pose a threat to themselves or the community.

Ms. Hardnett told the group she was a product of the foster care system and her passion and goal in life is now to give back to this group.

This program will provide room, board and watchful oversight for youths special needs children and youth adults within the DFCS system for the long term and will provide twenty four hours service for long term care. The children age ranges from 4 years old to 18 years old and will be in her care until they aged out at 18 years old or can stay in extended care until 21 years old.

Traffic:

The neighborhood will have minimal impact by the operation of this group home since the youths will be supervised 24/7 by the direct staff and program director. Because of the nature of the program traffic flow will not be impacted in no way by the staffing at the home. Only two staff will be at the location at all times. All offsite appointments will be managed by the staff so they will not be no drop off and pick up of youths at the location.

Garbage Storage:

Garbage will be stored in two covered containers in the garage until pick up date. This house will be service in a homelike environment and does not expect to have any overflow in this area

Impact on Community and Environment:

The impact of this location on the community and environment will be minimal if any. During the remodeling and setup phase no trees or plants will be remove. The home will not be using any additional electric and storing more than two cars at the home.

The home will not be remodeled to change any building structure or physical appearance of the home to conflict the current community style. No signs or plaque will be displayed on the front of back of the house. No trees or plants will be removed. No pool or water feature will be installed. The master plan of the home will not be changed in any shape or form to accommodate the operation of this home. Based on the requirements for a special use permit this home does satisfies those requirements as stated in the regulations.

Prepared by: Monique Hardnett

Date : 08/31/222



DeKalb County	404.371.2155 (o) 168 Sams Street 404.371.4556 (f) Suite 3600 DeKalbCountyGagov Decatur, GA 30030
DEPARTMENT OF PLANNIN	G & SUSTAINABILITY
AUTHORI	ZATION
The property owner should complete this form or a sin who will file the application with the County is not the	milar signed and notarized form if the individual property owner.
Date:	
TO WHOM IT MAY CONCERN:	
(I), (WE)Name of owners(s) (If more than one	
Being (owner) (owners) of the subject property description	
to file an application on (my), (our) behalf.	presentative
Notary Public	Owner
See Warranty	Deed attached.

P:\Current_Planning\Forms\Application Forms 2018\SPECIAL LAND USE PERMIT (SLUP).docx

Certified to be a true copy of the original document

Record and Return to: Lueder, Larkin & Hunter, LLC 4500 Hugh Howell Road, Suite 350 Tucker, GA 30084 File No.: GA-TK-22-0400-PUR

LIMITED WARRANTY DEED

STATE OF GEORGIA COUNTY OF DEKALB APN/Parcel ID: 15 224 09 062

THIS INDENTURE, made this 29th day of June, 2022, between

Lee Powell and Shushanah Poweli

as party or parties of the first part, hereinafter called Grantor, and

Monique Hardnett

as party or parties of the second part, hereinafter called Grantee (the words "Grantor" and "Grantee" to include their respective heirs, successors and assigns where the context requires or permits).

WITNESSETH: That Grantor, for and in consideration of the sum of TEN AND 00/100'S (\$10.00) Dollars and other good and valuable consideration in hand paid at and before the sealing and delivery of these presents, the receipt whereof is hereby acknowledged, has granted, bargained, sold, aliened, conveyed and confirmed, and by these presents does grant, bargain, sell, alien, convey and confirm unto the said Grantee, the following described property, to wit:

All that certain parcel of land eituated in Land Lot 224 of the 15th District of DeKalb County, Georgia being known as Lot 15, Block A of Sherrington Subdivision, Unit One, as per plat recorded in Plat Book 51, Page 160, DeKalb County, Georgia Records, to which reference is hereby made for the purpose of incorporating the same herein.

Subject to all easements and restrictions of record.

TO HAVE AND TO HOLD the said tract or parcel of land, with all and singular the rights, members and appurtenances thereof, the same being, belonging, or in anywise appertaining, to the only proper use, benefit and behoof of the said Grantee, forever in FEE SIMPLE.

Loan Number: 5005003194

MIN: 100602370002387469

WITNESS THE HAND(S) AND SEAL(S) OF THE UNDERSIGNED.

ł Monique Hardgett

(Seal) -Borrower

(Seal) -Borrower (Sign Orlginal Only)

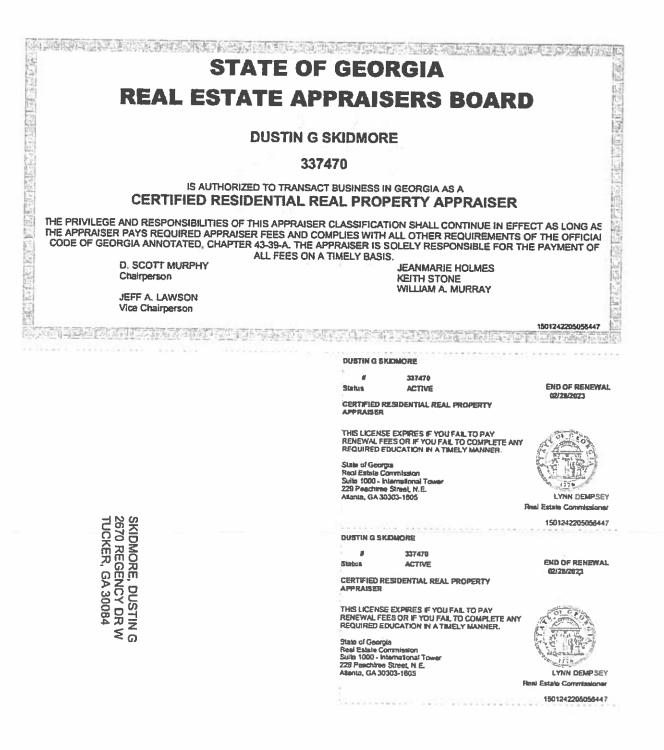
Loan originator (Organization): Northpointe Bank; NMLS #: 447490 Loan originator (Individual): Kerry Langley; NMLS #: 506632

IDS, Inc. - 59589

Page 3 of 3

1/2015-Ь

License

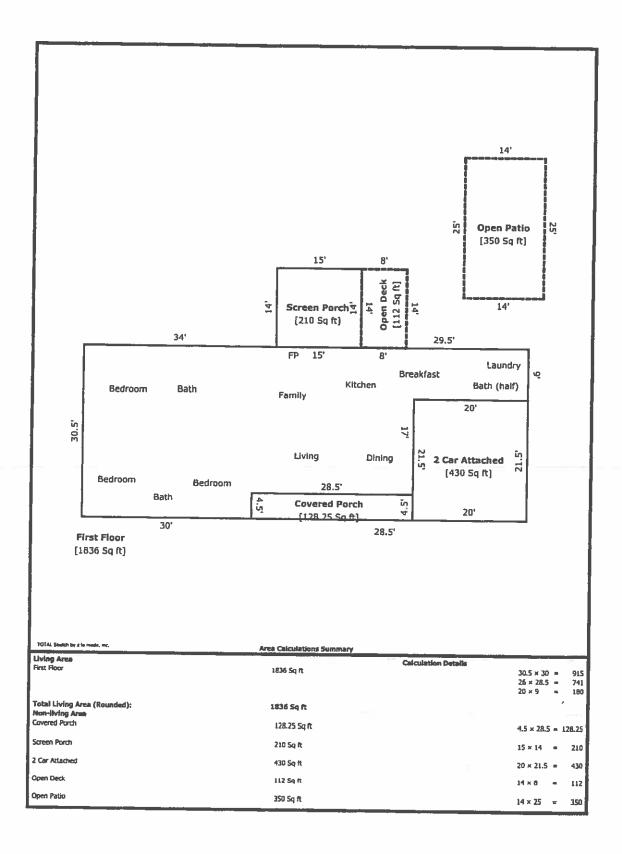


THREE BORNESS AND THE PARTY AND

Borrower	Monique Hardnett							
Property Address	1193 Sherrington Dr							
City	Stone Mountain	County	Dekalb	State	GA	Zip Code	30083	2
Lender/Client	Northpointe Bank					10 00	00000	1.00

ALL THAT CERTAIN PARCEL OF LAND SITUATED in Land Lot 224 of the 15th District of DeKalb County, Georgia being known as Lot 15, Block A of SHERRINGTON SUBDIVISION, UNIT ONE, as per plat recorded in Plat Book 51, Page 160, DeKalb County, Georgia records, to which reference is hereby made for the purpose of incorporating the same herein.

		allocali	(i uBe - 1)			
Borrower Property Address	Monique Hardnett 1193 Sherrington Dr	5	a 3			
City	Stone Mountain	County Dekalb	St	GA GA	Zip Code 300	
Lender/Client	Northpointe Bank			0/	300	03

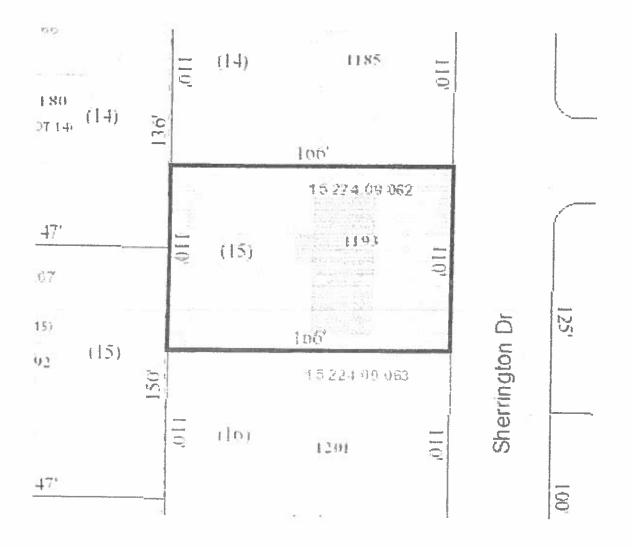


Building Sketch (Page - 1)

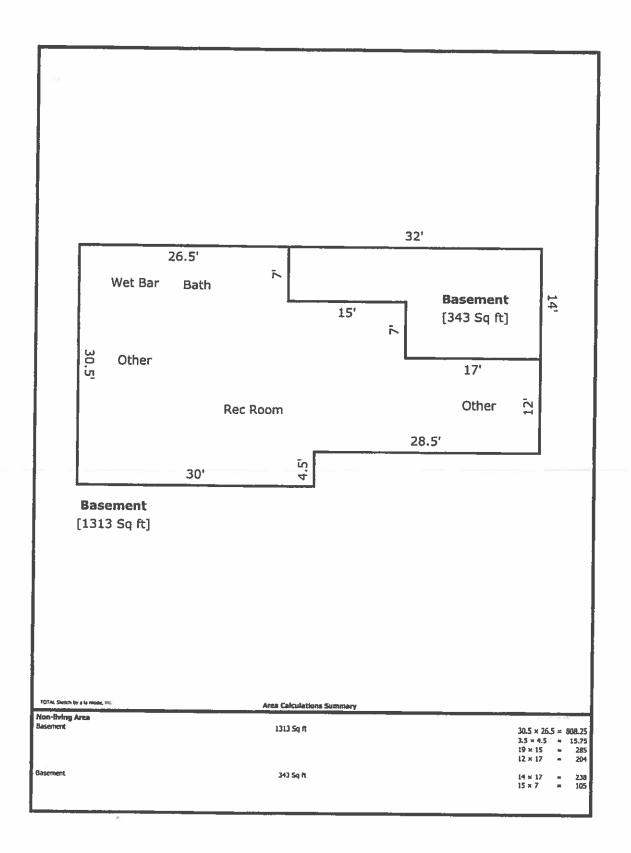
i,

		F	Plat Ma	p						
Borrower Property Address	Monique Hardnett 1193 Sherrington Dr						0 433	643	5423	
Cay Lender/Client	Stone Mountain Northpointe Bank	County	Dekalb		State	GA	Zip Code	30083		_ 5

1



		a contracting of	weren (r alle - 2)					
Borrower	Monique Hardnett							
Property Address	1193 Sherrington Dr							-
City	Stone Mountain	County	Dekalb	State	GA	Zip Codu	20000	
Lender/Client	Northpointe Bank		00000		GA	the costs	30083	



ł.

	Market Conditions A	ddendum to the An	praisal Report		105-437	
The purpose of this addendum is to provide the lender/client	with a clear and accurate understand	to al the market brends and condition	ana prevalent in the subject	File No.	22R-101	O AA
reignoorhood. This is a required addendum for all appraisal i	reports with an effective date on or alte	er April 1, 2009.				
Property Address 1193 Sherrington Dr		City Stone Mo	untain	Sizte GA	ZIP Code	0000
Bonswer Monique Hardnett						50043
instructions: The appraiser must use the information required	d on this form as the basis for bis/her o	conclusions, and must provide sup	port for those conclusions, rega	pring	. <u>19</u> 1	
housing trands and overall market conditions as reported in to	te Neighborhood section of the apprais	sal report form. The appraises must	i fill in all the information to the	extent		
It is available and reliable and must provide analysis as indice	ited below. If any required data is unav	ediable or is considered saveliable, i	Die appropriser must provide an			
explanation. It is recognized that not all data sources will be a	ble to provide data for the shaded area	is below; if it is available, however,	the appraiser must include the	data		
in the analysis. If data sources provide the required information	on as an average instead of the median	, the appraser should report the av	allable figure and identify it as a	Ld .		
average. Sales and listings must be properties that compete v	with the subject property, determined b	y applying the orders. But would be	e used by a prospective hover o	if the		
subject property. The sopraiser must explain any anomalies in	the data, such as seasonal markets, i	new construction, foreclasures, etc.				
Inventory Analysis	Prior 7-12 Months	Prior 4-6 Marths	Current - 3 Months		Overall Tren	
Total # of Comparable Sales (Settled)	8	2	2	Increasing	Statie	V Decknerg
Absorption Rate (Tetal Sales/Months)	1.33	0.67	0.67	increasing	. Stable	X Decimang
Total # of Comparable Active Listings	8	3	1	Oct Deckning	Stable	Increasing
Months of Housing Supply (Total Listings/Ab.Rate)	6.0	4.5	1.5	DC Decksing	Stable	
Hection Sale & List Prize, DOIII, Sale/List %	Prior 7-12 Months	Phor 4-6 Months	Current - 3 Months		Overall Trend	
Median Comparable Sale Price	301,000	306.000	311.000	× Increasing	. Stable	Deckning
Median Comparable Sales Days on Market	11	15	12	Declaring	X Stable	i Increasing
Median Comparable List Price	299,000	305,000	309,000	M Increasing	Stable	Deciming
Nectan Comparable Listings Days on Market	11	15	12	Dectioning	State	
Median Sale Price as % of List Price	100%	100%	100%	Increasing	X Stable	Dectmag
Seller-(developer, builder, etc.)paid linancial assistance prevail	eni? X Yes	No		Deckning	X Stable	Increasing
Explain in detail the seller concessions lirends for the past 12 r	months (e.g., seller contributions incre	ased from 3% to 5%. Increasing us	e of buydowns, closing costs of	conda	10	
	ers are paying closing c				and adjusts	utola a
noted.	and paying adding a	osis up to 476. Miyuli	ing inglier is conside	red excessive	and adjustri	ionis are
						(-44) (E.F.)
				10 P. 10 P.		1 2 2
Ve foreclosure sales (RED sales) a factor # the market?	X Yes N	0 If yes, exclaim (incluicate th	e trends in listings and sales of	interfact of concerning).		
Foreclosures are not impacting this ma				encourses propercess.		
	SINGL.					
						1.2
Ite data sources for above information.	WLS					
FR.					· · · · · ·	
n analysis of pending sales anti/or expired and withdrawn lists	ons in the Neighborhood section of the lags. to formulate your conclusions, pr	wide both an explanation and supp	ort for your conclusions.		Supurimete	1/2% per
n analysis of pending sales and/or expired and withdrawn lists There is currently a limited supply of av	ons in the Neighborhood section of the lags to formulate your conclusions, pr vailable homes leading t	ovids both an explanation and page o a 3% increase in val	ort for your conclusions. I USS OVER the last 6		approximate	: 1/2% per
n analysis of pending sales and/or expired and withdrawn lists There is currently a limited supply of av	ons in the Neighborhood section of the lags to formulate your conclusions, pr vailable homes leading t	ovids both an explanation and page o a 3% increase in val	ort for your conclusions. I USS OVER the last 6		approximate	: 1/2% per
n analysis of pending sales and/or expired and withdrawn lists There is currently a limited supply of av	ons in the Neighborhood section of the lags to formulate your conclusions, pr vailable homes leading t	ovids both an explanation and page o a 3% increase in val	ort for your conclusions. I USS OVER the last 6		approximate	: 1/2% per
n analysis of pending sales and/or expired and withdrawn lists There is currently a limited supply of av	ons in the Neighborhood section of the lags to formulate your conclusions, pr vailable homes leading t	ovids both an explanation and page o a 3% increase in val	ort for your conclusions. I USS OVER the last 6		approximate	: 1/2% per
n analysis of pending sales and/or expired and withdrawn lists There is currently a limited supply of av	ons in the Neighborhood section of the lags to formulate your conclusions, pr vailable homes leading t	ovids both an explanation and page o a 3% increase in val	ort for your conclusions. I USS OVER the last 6		approximate	: 1/2% per
n analysis of pending sales and/or expired and withdrawn lists There is currently a limited supply of av	ons in the Neighborhood section of the lags to formulate your conclusions, pr vailable homes leading t	ovids both an explanation and page o a 3% increase in val	ort for your conclusions. I USS OVER the last 6		approximate	: 1/2% per
n analysis of pending sales and for expred and withdrawn fists There is currently a limited supply of av month time of sale adjustment noted fo	ons in the Neghborhood section of the legs to formulate your conclusions, pr vailable homes leading t or Comparables with con	ovids both an explanation and page o a 3% increase in val	ort for your conclusions. I USS OVER the last 6		approximate	: 1/2% per
n analysis of pending sales and 'or expred and withdrawn fists There is currently a Nimited supply of av month time of sale adjustment noted fo month time of sale adjustment noted fo	ons in the Neghborhood section of the legs to formulate your conclusions, pr vailable homes leading t or Comparables with con	ovids both an explanation and page o a 3% increase in val	ort for your conclusions. I USS OVER the last 6	months, or an	approximate	: 1/2% per
n analysis of pending sales and repred and withdrawn fists There is currently a limited supply of av month time of sale adjustment noted fo min subject is a unit is a candominum or cooperative project , dyject Project Ozca	ons in the Neghborhood section of the legs to formulate your conclusions, pr vailable homes leading t or Comparables with con	ovids both an explanation and page o a 3% increase in val	wrthr your condusions. lues over the last 6 onths.	months, or an	approximate Overall Trend	: 1/2% per
n analysis of pending sales and very express and webshave sis There is currently a limited supply of av- month time of sale adjustment noted for the subject is a set is a concommum or cooperative project, or dipict Project Ozia cal # of Comparable Sales (Sction)	ons in the Neghborhood section of the legs to formulate your conclusions, pr vailable homes leading t or Comparables with con complete the following:	ovie both an explanation and supp o a 3% increase in va tracts outside of 3 mo	writer your condusions. Ilues over the last 6 onths. Project Na	months, or an		: 1/2% per
n analysis of pending sales and very express and webshave Sist There is currently a limited supply of av- month time of sale adjustment noted for the subject is a well is a contaminum or cooperative project, a depict Project Dza tal # of Cemparable Sales (SetSen) storstom Rate (Total Sales (SetSen)	ons in the Neghborhood section of the legs to formulate your conclusions, pr vailable homes leading t or Comparables with con complete the following:	ovie both an explanation and supp o a 3% increase in va tracts outside of 3 mo	writer your condusions. Ilues over the last 6 onths. Project Na	months, or an	Dvetall Trend	2 1
n analysis of pending sales and very express and webshave fists There is currently a limited supply of av- month time of sale adjustment noted for the subject is a unit is a contaminum or cooperative project, or Ayect Project Oza tai # of Cercearable Sales (Section) storation Rate (Total Sales/Aturths) cal # of Active Cemparable Listings	ons in the Neghborhood section of the legs to formulate your conclusions, pr vailable homes leading t or Comparables with con complete the following:	ovie both an explanation and supp o a 3% increase in va tracts outside of 3 mo	writer your condusions. Ilues over the last 6 onths. Project Na	months, or an	Overall Trend	Deckrang
n analysis of pending sales and ver expred and webdrawn fists There is currently a limited supply of av- month time of sale adjustment noted for the subject is a well is a contaminum or cooperative project of algorithm project Ozca tai # of Comparable Sales (SetSen) storptom Rate (Total Sales/Norms) tai # of Active Comparable Listings profile of Listops/(Total Listings/Ab.Rate)	ons in the Neghborhood section of the legs to formulate your conclusions, pr vailable homes leading t or Comparables with con complete the following:	ovie both an explanation and supp o a 3% increase in va tracts outside of 3 mo	writer your condusions. Ilues over the last 6 onths. Project Na	months, or an	Overall Trend Stable Stable	Decknarg
n analysis of pending sales and veri expred and withdrawn fists There is currently a limited supply of av- month time of sale adjustment noted for the subject is a unit is a contaminum or cooperative project, or dysci Project Ozta tal # of Comparable Sales (SetSen) Signatum Ret (food Sales/Alexatus) tal # of Active Comparable Listings pricts of Lint Supply (fool Listings/Ab.Rate) a fonctosare sales (RED sales) a lactor in the project?	ons in the Neghborhood section of the legs to formulate your conclusions, pr vailable homes leading t or Comparables with con complete the following:	ovide both an explanation and supp o a 3% increase in va htracts outside of 3 mo	writer your condusions. Ilues over the last 6 onths. Project Na	months, or an	Overall Trend Stable Stable Stable	Deckning Deckning
n analysis of pending sales and veri expred and withdrawn fists There is currently a limited supply of av- month time of sale adjustment noted for the subject is a unit is a contaminum or cooperative project, or dysci Project Ozta tal # of Comparable Sales (SetSen) Signatum Ret (food Sales/Alexatus) tal # of Active Comparable Listings pricts of Lint Supply (fool Listings/Ab.Rate) a fonctosare sales (RED sales) a lactor in the project?	ens in the Neyhborhood section of the legs. to formulate your conclusions, pr valitable hornes leading to pr Comparables with con complete the following:	ovide both an explanation and supp o a 3% increase in va htracts outside of 3 mo	out for your conductors. Ilues over the last 6 onths. Project Na Current - 3 Months	months, or an	Overall Trend Stable Stable Stable	Deckning Deckning
n analysis of pending sales and veri expred and withdrawn fists There is currently a limited supply of av- month time of sale adjustment noted for the subject is a unit is a contaminum or cooperative project, or dysci Project Ozta tal # of Comparable Sales (SetSen) Signatum Ret (food Sales/Alexatus) tal # of Active Comparable Listings pricts of Lint Supply (fool Listings/Ab.Rate) a fonctosare sales (RED sales) a lactor in the project?	ens in the Neyhborhood section of the legs. to formulate your conclusions, pr valitable hornes leading to pr Comparables with con complete the following:	ovide both an explanation and supp o a 3% increase in va htracts outside of 3 mo	out for your conductors. Ilues over the last 6 onths. Project Na Current - 3 Months	months, or an	Overall Trend Stable Stable Stable	Deckning Deckning
n analysis of pending sales and very express and webshawn fists There is currently a limited supply of av- month time of sale adjustment noted for the subject is a unit is a contaminum or cooperative project, or dysci Project Ozta tal # of Comparable Sales (SetSent) somether Ref (road Sales/Alextha) tal # of Active Comparable Listings protes of Lint Supply (rolal Listings/Ab.Rate) # Inneclosare sales (RED sales) a tactor in the project?	ens in the Neyhborhood section of the legs. to formulate your conclusions, pr valitable hornes leading to pr Comparables with con complete the following:	ovide both an explanation and supp o a 3% increase in va htracts outside of 3 mo	out for your conductors. Ilues over the last 6 onths. Project Na Current - 3 Months	months, or an	Overall Trend Stable Stable Stable	Dechring Deckning I Deckning
n analysis of pending sales and very express and webshawn fists There is currently a limited supply of av- month time of sale adjustment noted for the subject is a unit is a contaminum or cooperative project, or dysci Project Ozta tal # of Comparable Sales (SetSent) somether Ref (road Sales/Alextha) tal # of Active Comparable Listings protes of Lint Supply (rolal Listings/Ab.Rate) # Inneclosare sales (RED sales) a tactor in the project?	ens in the Neyhborhood section of the legs. to formulate your conclusions, pr valitable hornes leading to pr Comparables with con complete the following:	ovide both an explanation and supp o a 3% increase in va htracts outside of 3 mo	out for your conductors. Ilues over the last 6 onths. Project Na Current - 3 Months	months, or an	Overall Trend Stable Stable Stable	Dechring Deckning I Deckning
n analysis of pending sales and very express and webshawn fists There is currently a limited supply of av- month time of sale adjustment noted for the subject is a well is a contaminum or cooperative project, or dyect Project Oza fail # of Cemparate Sales (Setted) isomonon Ref (road Sales/Alextha) cal # of Active Comparate Listings protes of Unit Supply (rolal Listings/Ab.Rate) # Invectorse sales (RED sales) a tactor in the project?	ens in the Neyhborhood section of the legs. to formulate your conclusions, pr valitable hornes leading to pr Comparables with con complete the following:	ovide both an explanation and supp o a 3% increase in va htracts outside of 3 mo	out for your conductors. Ilues over the last 6 onths. Project Na Current - 3 Months	months, or an	Overall Trend Stable Stable Stable	Dechring Deckning I Deckning
n analysis of pending sales and very express and webshawn fists There is currently a limited supply of av- month time of sale adjustment noted for the subject is a well is a contaminum or cooperative project, or dyect Project Oza fail # of Cemparate Sales (Setted) isomonon Ref (road Sales/Alextha) cal # of Active Comparate Listings protes of Unit Supply (rolal Listings/Ab.Rate) # Invectorse sales (RED sales) a tactor in the project?	ens in the Neyhborhood section of the legs. to formulate your conclusions, pr valitable hornes leading to pr Comparables with con complete the following:	ovide both an explanation and supp o a 3% increase in va htracts outside of 3 mo	out for your conductors. Ilues over the last 6 onths. Project Na Current - 3 Months	months, or an	Overall Trend Stable Stable Stable	Dechring Deckning I Deckning
n analysis of pending sales and very express and webshawn fists There is currentity a limited supply of av- month time of sale adjustment noted for the subject is a well is a contaminum or cooperative project, algorit Project Oza at # of Comparable Sales (SetSect) somether Ref (road Sales/Alemts) tol # of Active Comparable Listings prote of Lint Supply (road Listings/Ab.Rate) is fornetosare sales (RED sales) a tactor in the project? reclosed properties.	ens in the Neghborhood section of the ings: to formulate your conclusions, or raillable homes leading t or Comparables with con- complete the following: Phor 7–12 Marths Yes No	ovide both an explanation and supp o a 3% increase in va htracts outside of 3 mo	out for your conductors. Ilues over the last 6 onths. Project Na Current - 3 Months	months, or an	Overall Trend Stable Stable Stable	Dechring Deckning I Deckning
n analysis of pending sales and very express and webshawn fists There is currentity a limited supply of av- month time of sale adjustment noted for the subject is a well is a contaminum or cooperative project, algorit Project Oza at # of Comparable Sales (SetSect) somether Ref (road Sales/Alemts) tol # of Active Comparable Listings prote of Lint Supply (road Listings/Ab.Rate) is fornetosare sales (RED sales) a tactor in the project? reclosed properties.	ens in the Neghborhood section of the ings: to formulate your conclusions, or raillable homes leading t or Comparables with con- complete the following: Phor 7–12 Marths Yes No	ovide both an explanation and supp o a 3% increase in va htracts outside of 3 mo	out for your conductors. Ilues over the last 6 onths. Project Na Current - 3 Months	months, or an	Overall Trend Stable Stable Stable	Deckning Deckning
n analysis of pending sales and very express and webshave lists There is currently a limited supply of av- month time of sale adjustment noted for the subject is a well is a contaminum or cooperative project (all of Comparable Sales (Settern) something (fold Sales/Norms) tal # of Active Comparable Ustings mitts of Unit Supply (fold Ustings/Ab Rate) is fonctosare sales (RED sales) a tactor in the project? reclosed properties.	ens in the Neghborhood section of the ings: to formulate your conclusions, or raillable homes leading t or Comparables with con- complete the following: Phor 7–12 Marths Yes No	ovide both an explanation and supp o a 3% increase in va htracts outside of 3 mo	out for your conductors. Ilues over the last 6 onths. Project Na Current - 3 Months	months, or an	Overall Trend Stable Stable Stable	Deckning Deckning
n analysis of pending sales and very express and webshawn fists There is currentity a limited supply of av- month time of sale adjustment noted for the subject is a well is a contaminum or cooperative project, algorit Project Oza at # of Comparable Sales (SetSect) somether Ref (road Sales/Alemts) tol # of Active Comparable Listings prote of Lint Supply (road Listings/Ab.Rate) is fornetosare sales (RED sales) a tactor in the project? reclosed properties.	ens in the Neghborhood section of the ings: to formulate your conclusions, or raillable homes leading t or Comparables with con- complete the following: Phor 7–12 Marths Yes No	ovide both an explanation and supp o a 3% increase in va htracts outside of 3 mo	out for your conductors. Ilues over the last 6 onths. Project Na Current - 3 Months	months, or an	Overall Trend Stable Stable Stable	Deckning Deckning
n analysis of pending sales and very express and webshawn fists There is currentity a limited supply of av- month time of sale adjustment noted for the subject is a well is a contaminum or cooperative project, algorit Project Oza at # of Comparable Sales (SetSect) somether Ref (road Sales/Alemts) tol # of Active Comparable Listings prote of Lint Supply (road Listings/Ab.Rate) is fornetosare sales (RED sales) a tactor in the project? reclosed properties.	ens in the Neghborhood section of the ings: to formulate your conclusions, or raillable homes leading t or Comparables with con- complete the following: Phor 7–12 Marths Yes No	ovide both an explanation and supp o a 3% increase in va htracts outside of 3 mo	out for your conductors. Ilues over the last 6 onths. Project Na Current - 3 Months	months, or an	Overall Trend Stable Stable Stable	Deckning Deckning
n analysis of pending sales and very express and webshawn fists There is currently a limited supply of av- month time of sale adjustment noted for the subject is a well is a contaminum or cooperative project, a dependent of the subject of the subject of the subject of the dependent of the subject of the subject of the subject of the subject Project Ozca the subject of the	ens in the Neghborhood section of the ings: to formulate your conclusions, or raillable homes leading t or Comparables with con- complete the following: Phor 7–12 Marths Yes No	ovide both an explanation and supp o a 3% increase in va htracts outside of 3 mo	out for your conductors. Ilues over the last 6 onths. Project Na Current - 3 Months	months, or an	Overall Trend Stable Stable Stable	Deckning Deckning
n analysis of pending sales and very express and webshawn fists There is currently a limited supply of av- month time of sale adjustment noted for the subject is a well is a contaminum or cooperative project, a dependent of the subject of the subject of the subject of the dependent of the subject of the subject of the subject of the subject Project Ozca the subject of the	ens in the Neghborhood section of the ings: to formulate your conclusions, or raillable homes leading t or Comparables with con- complete the following: Phor 7–12 Marths Yes No	ovide both an explanation and supp o a 3% increase in va htracts outside of 3 mo	out for your conductors. Ilues over the last 6 onths. Project Na Current - 3 Months	months, or an	Overall Trend Stable Stable Stable	Deckning Deckning
n analysis of pending sales and very express and webshawn fists There is currently a limited supply of av- month time of sale adjustment noted for the subject is a well is a contaminum or cooperative project, a dependent of the subject of the subject of the subject of the dependent of the subject of the subject of the subject of the subject Project Ozca the subject of the	ens in the Neghborhood section of the ings: to formulate your conclusions, or raillable homes leading t or Comparables with con- complete the following: Phor 7–12 Marths Yes No	ovide both an explanation and supp o a 3% increase in va htracts outside of 3 mo	out for your conductors. Ilues over the last 6 onths. Project Na Current - 3 Months	months, or an	Overall Trend Stable Stable Stable	Dechring Deckning I Deckning
n analysis of pending sales and very express and webshawn fists There is currently a limited supply of av- month time of sale adjustment noted for the subject is a well is a contaminum or cooperative project, a dependent of the subject of the subject of the subject of the dependent of the subject of the subject of the subject of the subject Project Ozca the subject of the	ens in the Neghborhood section of the ings: to formulate your conclusions, or raillable homes leading t or Comparables with con- complete the following: Phor 7–12 Marths Yes No	ovide both an explanation and supp o a 3% increase in va htracts outside of 3 mo	out for your conductors. Ilues over the last 6 onths. Project Na Current - 3 Months	months, or an	Overall Trend Stable Stable Stable	Deckning Deckning
n analysis of pending sales and/or expred and withdrawn fists There is currently a limited supply of av- month time of sale adjustment noted for the subject is a unit is a contonnoun or cooperative project , dependences of the subject of the	ens in the Neghborhood section of the ings: to formulate your conclusions, or raillable homes leading t or Comparables with con- complete the following: Phor 7–12 Marths Yes No	ovide both an explanation and supp o a 3% increase in va htracts outside of 3 mo	out for your conductors. Ilues over the last 6 onths. Project Na Current - 3 Months	months, or an	Overall Trend Stable Stable Stable	Dechring Deckning I Deckning
n analysis of pending sales and ver expred and withdrawn fists There is currently a limited supply of av- month time of sale adjustment noted for the subject is a unit is a contaminum or cooperative project, a diget Project Ozca tail # of Comparable Sales (SetSect) biometrics of Unit Supply (foul Listings partice of the show trends and address the impact on the sub- rendered properties.	ens in the Neghborhood section of the ings: to formulate your conclusions, or raillable homes leading t or Comparables with con- complete the following: Phor 7–12 Marths Yes No	ovide both an explanation and supp O & 3% increase in Val Itracts outside of 3 mo	And for your conductors. Ilues over the last 6 onths. Project No Current - 3 Months If REO listings and explain the b	months, or an	Overall Trend Stable Stable Stable	Dechring Deckning I Deckning
n analysis of pending sales and verepred and withdrawn fists There is currently a limited supply of av month time of sale adjustment noted fo the subject is a unit is a contaminum or cooperative project , dependent of a contaminum or cooperative project , depen	ens in the Neghborhood section of the ings: to formulate your conclusions, or railitable horness leading f for Comparables with con- complete the following: Phor 7–12 Months Ves No Yes No	vide both an explanation and supp O & 3% increase in Val Itracts outside of 3 mo	And for your conductors. Ilues over the last 6 onths. Project No Current - 3 Months If REO listings and explain the b	months, or an	Overall Trend Stable Stable Stable	Deckning Deckning
n analysis of pending sales and we expeed and webshawn fast There is currently a limited supply of av- month time of sale adjustment noted for the subject is a unit is a condomisium or cooperative project, or ubject Project Data that if of Comparable Sales (SetSet) beforehen Rate (Total Sales/Aurths) total if of Active Comparable Listings ments of Unit Supply (Total Listings/Ab.Rate) is ionclosure sales (RED sales) a factor in the project? reclosed properties.	ens in the Neghborhood section of the mps: to formulate your conclusions, or railitable horness leading f for Comparables with con- complete the following: Phor 7–12 Months Ves No Yes No eccl unit and project.	vide both an explanation and supp O & 3% increase in val itracts outside of 3 mo	And for your conductors. Ilues over the last 6 onths. Project No Current - 3 Months If REO listings and explain the b	months, or an	Overall Trend Stable Stable Stable	Deckning Deckning
n analysis of pending sales and ver expend and withdrawn fists There is currently a limited supply of av month time of sale adjustment noted fo the subject is a unit is a contaminum or cooperative project, a tail of of Comparable Sales (SetSen) tail of of Active Comparable Sales (SetSen) tain of a diverse sales (RED sales) a tactor in the project? reclosed properties. Termanze the above trends and address the impact on the sub pressure praster Name Dustin Skidmore The Appraisal Group, R 2488 Landeau Cir, Ti	ens in the Neghborhood section of the mps: to formulate your conclusions, or railitable horness leading f for Comparables with con- complete the following: Phor 7–12 Months Ves No Yes No eccl unit and project.	vide both an explanation and supp 0 & 3% increase in val thracts outside of 3 mo Pror 4-6 Months Nor 4-6 Months Nor 4-6 Months Nor 4-6 Months Nor 4-6 Months Supervisory Appres Supervisory Appres Company Name	ant for your conductors. Iwes over the last 6 project for Current - 3 Mentits I RED listings and explain the to ser Name	months, or an	Overall Trend Stable Stable Stable	Deckning Deckning
Ampany Name The Appraisal Group, R 2488 Landeau Cir, Tu	ens in the Neghborhood section of the mps. to formulate your conclusions, or raillable horness leading to complete the future complete the future Phor 7–12 Manths Yes No Yes No yes Inc. ucker, GA 30084 Saze GA	vide both an explanation and supp o a 3% increase in val thracts outside of 3 mo Prior 4-6 Months	ant for your conductors. Iwes over the last 6 project for Current - 3 Mentits I RED listings and explain the to ser Name	months, or an	Dvezali Terzd	Deckning

ě;



÷

404.371.2155 (o) 404.371.4556 (f) DeKalbCountyGa.gov

Chief Executive Officer Michael Thurmond DEPARTMENT OF PLANNING & SUSTAINABILITY

Director Andrew A. Baker, AICP

PRE-APPLICATION FORM REZONE, SPECIAL LAND USE PERMIT, MODIFICATION, AND LAND USE

(Required prior to filing application: signed copy of this form must be submitted at filing)

Applicant Name: _ Monique Hardnett Phone: : (404) 337 5611 Email: monique.hardnett@fosterkidsrus.org
Property Address: _1193 Sherrington
Tax Parcel ID: <u>15 224 09 062</u> Comm. District(s): <u>5 & 7</u> Acreage: .43
Existing Use: Single-Family home Proposed Use Child Care Institution for 6 individuals
Supplemental Regs: _YES Sec 4.2.41.D & E Overlay District: _NA DRI:NA
Rezoning : Yes No X
Existing Zoning:R-100 (Residential Medium Lot) Proposed Zoning: _NA Square Footage/Number of Units:NA
Rezoning Request: <u>For Use of a CCI Home For youth 4-76 year 070</u> Land Use Plan Amendment: YcsNoX_
Existing Land Use: _SUB (Suburban) Proposed Land Use:NA Consistent Inconsistent
Special Land Use Permit: Yes_XNo Article Number(s) 27-
Major Modification:
Existing Case Number(s):NA
Condition(s) to be modified:



DEPARTMENT OF PLANNING & SUSTAINABILITY

WHAT TO KNOW BEFORE YOU FILE YOUR APPLICATION

Pre-submittal Community Meeting: X_____ Review Calendar Dates: X____ PC: 11/01/22*____ BOC: ____11/17/22** ____ Letter of Intent: __X __Impact Analysis: X ___ Owner Authorization(s): X Campaign Disclosure: X Zoning Conditions: X Community Council Meeting: _10/10/22* ____ Public Notice, Signs: ___X (Applicant must pick up and post and/or will be done by Staff) _____ Tree Survey, Conservation: _____ Land Disturbance Permit (LDP): X_____Sketch Plat: ______Bldg. Permits: __X____Fire Inspection: __X____Business License: _X____State License: __X____Lighting Plan: ____ Tent Permit: _____Submittal Format: NO STAPLES, NO BINDERS PLEASE

* if November agenda cap of 20 cases is hit then may have to go to January 2023 agenda.

**Filing Deadline for rezone application for November agenda cycle is 09/01/22

*Deadline for hosting pre-community meeting with 15 days notice for November 2022 agenda cycle is 08/31/22

Review of Site Plan

ensity:NA Density Bonuses:NA Mix of Uses: Open Space:
nhanced Open Space: Setbacks: frontX sidesX side corner rearX
ot Size: X Frontage: X Street Widths: X Landscape Strips:
uffers: Parking Lot Landscaping: Parking - Auto:X Parking - Bicycle:
Screening: Streetscapes: Sidewalks: _X Fencing/Walls: Bldg.
eight: XBldg. Orientation:Bldg. Separation:Bldg. Materials: XRoofs: X
enestration: Façade Design: Garages: Pedestrian Plan: Perimeter Landscape
rip:

Possible Variances: Applicant will need to show compliance with Child Caring Institution Supplemental Regulations of 4.2.41 D & E and R-100 zoning requirements.

This only a preliminary review and is not a complete list of zoning requirements, a final and complete review will be done upon official submission of a rezoning application and concept plan. IF SLUP



ł

404.371.2155 (o)
404.371.4556 (f)Clark Harrison Building
330 W. Ponce de Leon Ave
Decatur, GA 30030

DEPARTMENT OF PLANNING & SUSTAINABILITY

APPLICATION IS APPROVED, THEN THE APPLICANT WILL HAVE TO SUBMIT APPLICATIONS FOR CERTIFICATE OCCUPANCY AND COUNTY BUSINESS LICENSE AND COMPLY WITH BUILDING CODE AND BUSINESS LICENSE REQUIREMENTS.

Moni	que Hordnett. 9/01/2	022
Planner:Jol	hn Reid Date_08/03/	22
	Filing Fees	
REZONING:	RE, RLG, R-100, R-85, R-75, R-60, MHP, RSM, MR-1 RNC, MR-2, HR-1, HR-2, HR-3, MU-1, MU-2, MU-3, MU-4, MU-5 OI, OD, OIT, NS, C1, C2, M, M2	\$500.00 \$750.00 \$750.00
	AP AMENDMENT ID USE PERMIT	\$500.00

