

#### **DeKalb County Department of Planning & Sustainability**

330 Ponce De Leon Avenue, Suite 300 Decatur, GA 30030 (404) 371-2155 / <u>www.dekalbcountyga.gov/planning</u>

### Planning Commission Hearing Date: November 1, 2022 Board of Commissioners Hearing Date: November 17, 2022

#### **STAFF ANALYSIS**

Case No.:	SLUP-22-1246038	Agenda #: N2
Location/Address:	The southeast quadrant of Lawrenceville Highway and Jordan Lane, approximately 415feet north of DeKalb Industrial Way at 1849 Lawrenceville Highway in Decatur, Georgia.	<b>Commission District:</b> 4 <b>Super District:</b> 6
Parcel ID(s):	18 063 03 027	
Request:	To request a Special Land Use Permit (SLUP) to the C-1 (Local Commercial) zoning district.	o allow a drive-through car wash facility in
Property Owner(s):	Karimshah Inc, Sadruddin Ashiq Ali	
Applicant/Agent:	ModWash LLC c/o Battle Law P.C.	
Acreage:	1.28	
Surrounding Properties:	Surrounding properties include an auto-broke Jordan Lane to the north; single-family detach Lawrenceville Highway; wholesale and medica a vacant property to the east; and retail and re Lawrenceville Highway.	ned homes to the northwest across al office uses to the south; a parking lot and
Comprehensive Plan:	Town Center (TC) Consistent	Inconsistent X

Proposed Density: NA	Existing Density: N.A.
Proposed Units: Drive-through Car Wash	Existing Units: Vacant building
Proposed Lot Coverage: NA	Existing Lot Coverage: N.A.

#### STAFF RECOMMENDATION: DENIAL

The applicant is requesting a Special Land Use Permit (SLUP) to allow a drive-through car wash facility in the C-1 zoning district. There is a companion case to modify the current zoning conditions which restrict the use to retail and office to allow a drive-through car wash facility (See CZ 22 1245934).

The site is located within a Town Center (TC) Character Area designated by the DeKalb County 2035 Comprehensive Plan. Moreover, the subject property is included in the Medline LCI Plan study area, but it doesn't provide a definitive recommendation regarding use of the site. A drive-through car wash does not meet the intent and vision of the TC Character Area calling for a pedestrian community focused within a high density mix of residential, office, and commercial uses. Additionally, the proposed auto-oriented drive-through is not consistent with the following policies and strategies of the TC Character Area of the 2035 Comprehensive Plan: 1. Promote new and redevelopment at or near activity centers as a means of reducing vehicle miles traveled (VMT) (TC Land Use "VMT" Policy, page 94); and 2. Design shall be pedestrian oriented with walkable connections between different uses (site plan shows one row of parking in front of the building (TC Land Use "Pedestrian Oriented Design" Policy, page 94). Additionally, more information is needed to verify compliance with stormwater management as the conceptual plan does not indicate location of stormwater facilities (see attached interdepartmental comments from Land Development Division of Public Works). Car wash cleaning chemicals can potentially run off into nearby storm drains and degrade water quality. The applicant has not provided documentation showing compliance with Section 4.2.13.B (Supplemental Regulations for Car Washes) of the Zoning Ordinance which requires that wastewater from all auto wash services shall be pre-treated in accordance with watershed maintenance standards prior to being drained into public sanitary sewer or into any stormwater structure as may be approved by DeKalb County Watershed Management Department. Therefore, it is the recommendation of the Planning and Sustainability Department that the SLUP request to allow a drive-through car wash on the subject site be, respectfully, "Denied".



#### DEKALB COUNTY GOVERNMENT PLANNING DEPARTMENT DISTRIBUTION FORM

#### *NOTE*: PLEASE RETURN ALL COMMENTS VIA EMAIL OR FAX TO EXPEDITE THE PROCESS TO MICHELLE ALEXANDER <u>mmalexander@dekalbcountyga.gov</u> AND/OR LASONDRA HILL <u>lahill@dekalbcountyga.gov</u>

#### COMMENTS FORM: PUBLIC WORKS WATER AND SEWER

Case No.: SLUP-22-1246038	
Parcel I.D. #:	
Address:1849 LAWRENCEVILLE HWY	
DECATUR, GA 30033	
WATER:	
Size of existing water main: <u>12</u> " DI	(adequate/inadequate)
Distance from property to nearest main: _adjacent	
Size of line required, if inadequate: unknown	
Outfall Servicing Project: <u>South Fork Peachtree</u> Is sewer adjacent to property: Yes (X) No () If no, dis Water Treatment Facility: <u>Atlanta</u>	
Sewage Capacity;(MGPD)	Current Flow: <u>36</u> (MGPD)
COMMENTS:	

Signature: Yola Lewis

#### DEKALB COUNTY

### Board of Health

-14 0,00

10/17/2022

To: Ms. Madolyn Spann, Planning Manager Mr. John Reid, Senior Planner
From: Ryan Cira, Environmental Health Manager
Cc: Alan Gaines, Technical Sevices Manager
Re: Rezone Application Review

General Comments:

DeKalb County Health Regulations prohibit use of on-site sewage disposal systems for

- multiple dwellings
- food service establishments
- · hotels and motels
- commercial laundries
- funeral homes
- schools
- nursing care facilities
- personal care homes with more than six (6) clients
- child or adult day care facilities with more than six (6) clients
- residential facilities containing food service establishments

If proposal will use on-site sewage disposal, please contact the Land Use Section (404) 508-7900.

Any proposal, which will alter wastewater flow to an on-site sewage disposal system, must be reviewed by this office prior to construction.

This office must approve any proposed food service operation or swimming pool prior to starting construction.

Public health recommends the inclusion of sidewalks to continue a preexisting sidewalk network or begin a new sidewalk network. Sidewalks can provide safe and convenient pedestrian access to a community-oriented facility and access to adjacent facilities and neighborhoods.

For a public transportation route, there shall be a 5ft. sidewalk with a buffer between the sidewalk and the road. There shall be enough space next to sidewalk for bus shelter's concrete pad installation.

Since DeKalb County is classified as a Zone 1 radon county, this office recommends the use of radon resistant construction.

**DeKalb County Board of Health** 

#### **DeKalb County Board of Health**

404.508.7900 • www.dekalbhealth.net

10/17/2022

N1 2022-2326 TA-22-124621 County-wide Amendment - Please review general comments. N2 2022-2252 SLUP-22-1246038 18-063-03-027 1849 Lawrenceville Hwy, Decatur, GA 30033 Amendment - Please review general comments. N3 2022-2253 Z-22-1245936 18-116-04-008 1251 Robinwood Road, Decatur, GA 30033 Amendment - Please review general comments. N4 2022-2254 CZ-22-1246039 15-251-01-028 3458,3468, & 3478 Mountain Drive, Decatur, GA 30032 Amendment

- Please review general comments



Development Service Center 178 Sams Street Decatur, GA 30030 <u>www.dekalbcountyga.gov/planning</u> 404-371-2155 (o); 404-371-4556 (f)

**T** DEPARTMENT OF PLANNING & SUSTAINABILITY

Chief Executive Officer Michael Thurmond Director Andrew A. Baker, AICP

#### **Zoning Comments – October 2022**

- **N1.** No package to review.
- N2. 1845 Lawrenceville Hwy. Lawrencville Hwy is a state route. GDOT review and approval required prior to permitting. Lawrenceville Hwy is classified as a major arterial. Requires a right of way dedication of 50 feet from centerline OR such that all public infrastructure is within right of way, whichever greater. Add ADA Ramps and a pedestrian crossing across Jordan Lane. Requires a 5-foot landscape strip with a 10 foot multi-use path. No poles may remain within the limits of the path. Requires pedestrian scale streetlights. Jordan Lane is classified as a local road. Requires a right of way dedication of 27.5 feet from centerline OR such that all public infrastructure greater. Requires 12-foot travel lane from centerline with curb and gutter. Requires a 5-foot landscape strip with a 5-foot sidewalk. Requires pedestrian scale streetlights. No poles may remain within the limits of the sidewalk. Driveway on Jordan Lane cannot be relocated without Transportation approval- proposed location acceptable.
- N3. 1251 Robinwood Rd. Build 5 foot sidewalks in front of the subject property and extend to Lawrenceville Hwy within the current right of way. Robinwood Rd is classified as a local road. Requires a right of way dedication of 27.5 feet from centerline OR such that all public infrastructure is within right of way, whichever greater. Requires 12 foot travel lane from centerline with curb and gutter. Requires a 5 foot landscape strip with a 5 foot sidewalk on right of way. Requires pedestrian scale streetlights. Street parking within the right of way must be approved by Roads & Drainage prior to permitting. No poles may remain within the limits of the sidewalk. Interior streets/alleys must be private.
- N4. 3458 Mountain Drive. Mountain Drive is a state route and requires GDOT review and approval prior to permitting. Requires traffic study to determine required number of lanes and queue lengths at entrances. The study will also determine the need for left turn lanes into the development. Mountain Drive is classified as a collector road. Requires a right of way dedication of 35 from centerline OR such that all public infrastructure is within right of way, whichever greater. Requires a 5 foot landscape strip with a 10 foot multi-use path. No poles may remain within the limits of the path. Requires pedestrian scale streetlights. Speed Limit is 45 mph (per plans). Watch minimum driveway separation spacing in Sec 14-200(6). Speed Limits between 36 to 45mph requires 245 feet of separation between driveways. Developments with 151-300 residential units require 3 access points (Land development Code Sec 14-200(5).) Suggest that if you are seeking a variance that you do it within the zoning process. Interior street must be private.
- N5. 6168 Marbut Rd. No parking allowed on Marbut Road.
- N6/N7. 2179 Bouldercrest Road. Bouldercrest Road is classified as a major arterial. Requires a right of way dedication of 50 from centerline OR such that all public infrastructure is within right of way, whichever greater. Replace curbing along property frontage. Requires a 5 foot landscape strip with a 10 foot mulituse path. No poles may remain within the limits of the path. Requires pedestrian scale streetlights. No Parking allowed within the right of way.
- **N8. 3507 Memorial Drive.** Memorial Drive is a state route. GDOT review and approval required prior to permitting. No comment. Based on the plan, this site it interior to the property and not adjacent to a right of way.

- **N9. 311 South Howard St.** (They have the wrong address on the application. It is 211 South Howard Street.) Memorial Drive is a state route within the City of Atlanta. Both agencies will have to review and approve the requirements prior to permitting. For DeKalb: Memorial Drive requires a right of way dedication of 50 foot from centerline OR such that all public infrastructure is within right of way, whichever greater. Requires a 5 foot landscape strip with a 10 foot mulituse path. No poles may remain within the limits of the path. Requires pedestrian scale streetlights. DeKalb Transportation will defer to the City of Atlanta comments for right of way dedication of 35 feet from centerline OR such that all public infrastructure is a collector street. South Howard Street requires a right of way dedication of 35 feet from centerline OR such that all public infrastructure is within right of way, whichever greater. Requires a 5 foot landscape strip with a 10 foot mulituse path. No poles may remain within right of way, whichever greater. Requires a 5 foot landscape strip with a 10 foot mulituse path. No poles may remain within right of way, whichever greater. Requires a 5 foot landscape strip with a 10 foot mulituse path. No poles may remain within the limits of the path. Requires a 5 foot landscape strip with a 10 foot mulituse path. No poles may remain within the limits of the path. Requires a 5 foot landscape strip with a 10 foot mulituse path. No poles may remain within the limits of the path. Requires pedestrian scale streetlights. Access point must remain at the southern property line on South Howard St. Interior private alley (instead of a shared drive for permitting) must be private. Shared drives not allowed for 6 lots, private alley in this case is allowed.
- N10. 1347 Bermuda Road. By Code- shared driveways can only be for 2 lots. A variance will be necessary to have 6 lots on a shared driveway. Suggestion: widen to 24 feet and make it a private road. Bermuda Road is classified as a collector road. requires a right of way dedication of 35 from centerline OR such that all public infrastructure is within right of way, whichever greater. Requires a 5 foot landscape strip with a 10 foot mulituse path. No poles may remain within the limits of the path. Requires pedestrian scale streetlights. Watch minimum separation of drives/roads in section 14-200(6) based on the speed limit of the road.
- **N11. 8067** Rockbridge Road. No Access on The Trace. Rockbridge Road is classified as a major arterial. Requires a right of way dedication of 50 feet from centerline OR such that all public infrastructure is within right of way, whichever greater. Requires a 5 foot landscape strip with a 10 foot mulituse path. No poles may remain within the limits of the path. Requires pedestrian scale streetlights. The Trace is classified as a local road. Requires a right of way dedication of 27.5 feet from centerline OR such that all public infrastructure is within right of way, whichever greater. Requires a 5 foot landscape strip with a 5 foot sidewalk path. No poles may remain within the limits of the sidewalk. Requires pedestrian scale streetlights. This property is within the interior of a curve. Intersection sight distance exiting the property (based on AASHTO guidance and sealed by a professional engineer) must be met prior to permitting. Guardrail resign must also take place by a professional engineer along the Rockbridge frontage.
- N12. 1065 Fayetteville Rd. Fayetteville Road is classified as a collector road. Requires a right of way dedication of 35 feet from centerline OR such that all public infrastructure is within right of way, whichever greater. Requires a 5 foot landscape strip with a 10 foot mulituse path. No poles may remain within the limits of the path. Requires pedestrian scale streetlights. Graham Circle is classified as a local road. Requires a right of way dedication of 27.5 feet from centerline OR such that all public infrastructure is within right of way, whichever greater. Requires a 12 foot travel lane from centerline of road. Requires a 5 foot landscape strip with a 5 foot sidewalk path. No poles may remain within the limits of the sidewalk. Requires pedestrian scale streetlights. Interior streets are shown on site plan as private. If they become public: Requires a right of way dedication of 55 feet. Requires a 5 foot landscape strip with a 6 foot sidewalk. No poles may remain within the limits of the sidewalk. Requires a right of way dedication of 55 feet. Requires a 5 foot landscape strip with a 6 foot sidewalk. No poles may remain within the limits of the sidewalk. Requires pedestrian scale streetlights.
- **N13. 2255, 3375, 3395 Northeast Expressway.** All access is from GDOT right of way. GDOT review and permits required. Further discussions required around the Peachtree Greenway Trail connection. All public infrastructure must be on right of way.
- N14. 1602 Scott Blvd. Scott Blvd is a state route. GDOT review and approval required prior to permitting. Scott Blvd is classified as a major arterial. Requires a right of way dedication of 50 feet from centerline OR such that all public infrastructure is within right of way, whichever greater. Requires a 5 foot landscape strip with a 10 foot mulituse path. Extend Path to and along Blackmon Drive frontage. No poles may remain within the limits of the path. Requires pedestrian scale streetlights. All interior streets to be private. No access allowed on Blackmon Drive Right in right out only allowed on Scott Blvd- with proper design to prohibit restricted movements.
- N15. 2739 Craigie Ave. No comment.
- N16. 1259 Sheppard Ct. No comment.

#### **N17/N18**. Not in package to review.

#### N19. No comment.



#### DEKALB COUNTY GOVERNMENT PLANNING DEPARTMENT DISTRIBUTION FORM

The following areas below may warrant comments from the Development Division. Please respond accordingly as the issues relate to the proposed request and the site plan enclosed as it relates to Chapter 14. You may address applicable disciplines.

#### **DEVELOPMENT ANALYSIS:**

• Storm Water Management

Compliance with the Georgia Stormwater Management Manual, DeKalb County Code of Ordinances 14-40 for Stormwater Management and 14-42 for Storm Water Quality Control (sections have been amended recently; please request the amended chapter), to include Runoff Reduction Volume where applicable is required as a condition of land development permit approval. Use Volume Three of the G.S.M.M. for best maintenance practices. Use the NOAA Atlas 14 Point Precipitation Data set specific to the site. Recommend Low Impact Development features/ Green Infrastructure be included in the proposed site design to protect as much as practicable the statewaters and special flood hazard areas. Conceptual plan doesn't indicate the location of the stormwater management facility. Location of stormwater management shall be shown or compliance with the County stormwater management regulations shall be addressed. The county codes require the hydrology study to model the existing conditions as wooded. Additional consideration must be given to the 10% downstream analysis. The proposed development seems to be for a carwash; carwash is considered to be a

stormwater hotspot

Flood Hazard Area/Wetlands

The presence of FEMA Flood Hazard Area was not indicated in the County G.I.S. mapping records for the site; and should be noted in the plans at the time of any land development permit application. Encroachment of flood hazard areas require compliance with Article IV of Chapter 14 and FEMA floodplain regulations

#### • Landscaping/Tree Preservation

Landscaping and tree preservation plans for any building, or parking lot must comply with DeKalb County Code of Ordinances 14-39 as well as Chapter 27 Article 5 and are subject to approval from the County Arborist.

#### • Tributary Buffer

State water buffer was not reflected in the G.I.S. records for the site. Typical state waters buffer have a 75' undisturbed stream buffer and land development within the undisturbed creek buffer is prohibited without a variance per DeKalb County Code of Ordinances 14-44.1.



#### DEKALB COUNTY GOVERNMENT PLANNING DEPARTMENT DISTRIBUTION FORM

#### *NOTE*: PLEASE RETURN ALL COMMENTS VIA EMAIL OR FAX TO EXPEDITE THE PROCESS TO MICHELLE ALEXANDER <u>mmalexander@dekalbcountyga.gov</u> AND/OR LASONDRA HILL <u>lahill@dekalbcountyga.gov</u>

#### COMMENTS FORM: PUBLIC WORKS TRAFFIC ENGINEERING

Case No .: SLUP- 22-1246038 Parcel I.D. #: 18	-063-03-027
Address: 1849	
DECATING GA 30033	
J	
Adjacent Ros	<u>adway (s):</u>
(classification)	(classification)
Capacity (TPD)	Capacity (TPD)
Latest Count (TPD) Hourly Capacity (VPH)	Latest Count (TPD) Hourly Capacity (VPH)

 Capacity (1PD)
 Capacity (1PD)

 Latest Count (TPD)
 Latest Count (TPD)

 Hourly Capacity (VPH)
 Hourly Capacity (VPH)

 Peak Hour. Volume (VPH)
 Peak Hour. Volume (VPH)

 Existing number of traffic lanes
 Existing number of traffic lanes

 Existing right of way width
 Existing right of way width

 Proposed number of traffic lanes
 Proposed number of traffic lanes

 Proposed right of way width
 Proposed right of way width

Please provide additional information relating to the following statement.

According to studies conducted by the Institute of Traffic Engineers (ITE) <u>6/7<sup>TH</sup></u> Edition (whichever is applicable), churches generate an average of fifteen (15) vehicle trip end (VTE) per 1, 000 square feet of floor area, with an eight (8%) percent peak hour factor. Based on the above formula, the\_\_\_\_\_\_square foot place of worship building would generate\_\_\_\_\_vehicle trip ends, with approximately\_\_\_\_\_peak hour vehicle trip ends.

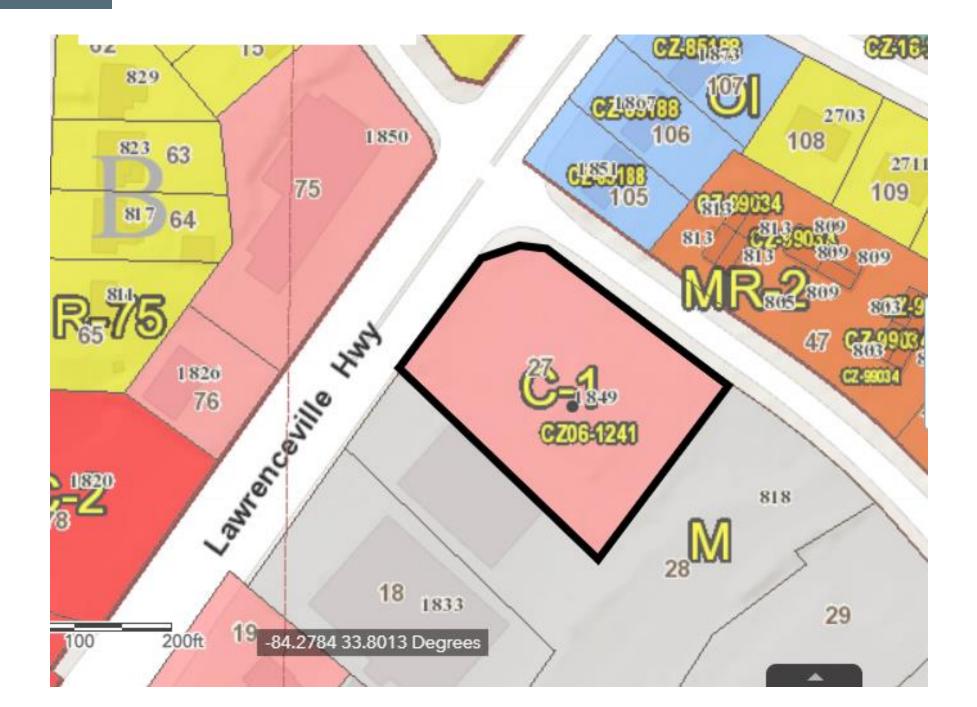
Single Family residence, on the other hand, would generate ten (10) VTE's per day per dwelling unit, with a ten (10%) percent peak hour factor. Based on the above referenced formula, the \_\_\_\_\_(Single Family Residential) District designation which allows a maximum of \_\_\_\_\_units per acres, and the given fact that the project site is approximately \_\_\_\_\_acres in land area, \_\_\_\_\_daily vehicle trip end, and \_\_\_\_peak hour vehicle trip end would be generated with residential development of the parcel.

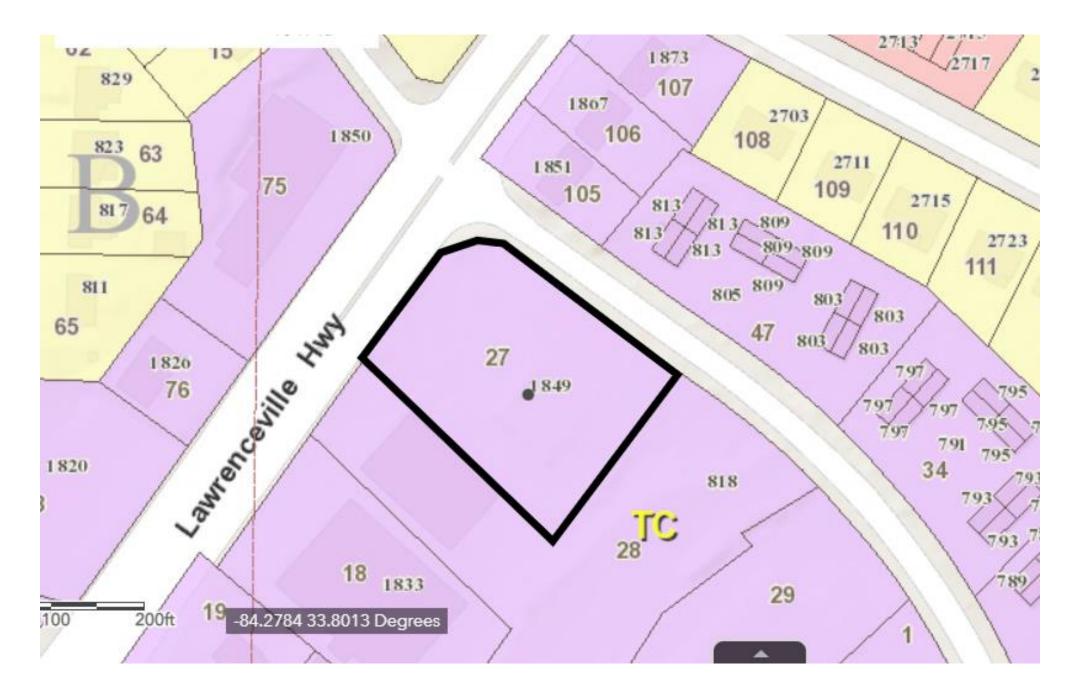
COMMENTS:


RENEWEd DAVID M/Cos Signature:

### CZ 22 1245934

### **ZONING MAP**

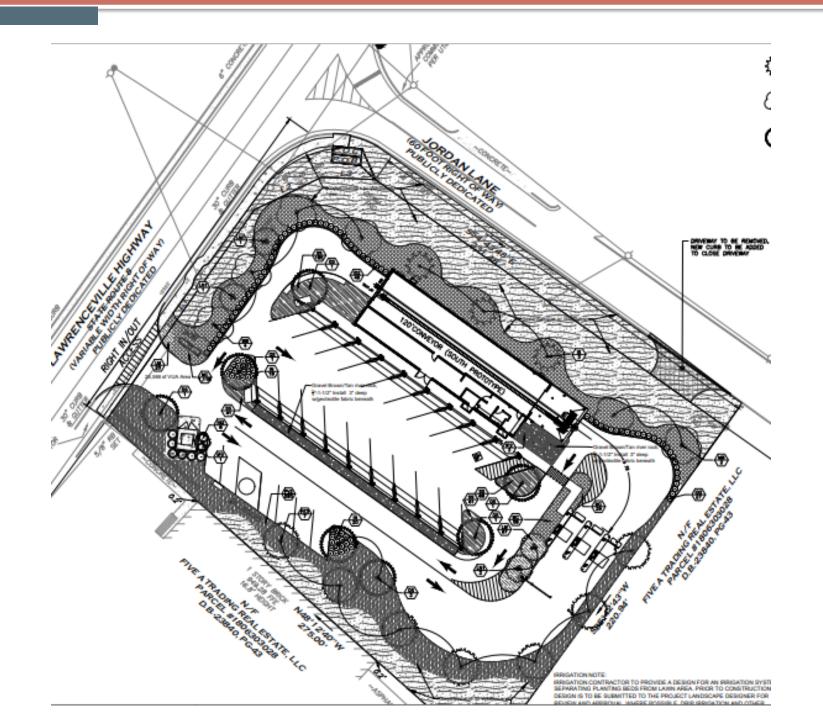






CZ 22 1245934

**Concept Plan** 





#### DEPARTMENT OF PLANNING & SUSTAINABILITY

SPECIAL LAND USE PERMIT APPLICATION Amendments will not be accepted after 5 working days after the filing date.	
Date Received: Application No.:	
APPLICANT NAME: ModWash, LLC c/o Battle Law, P.C.	
Daytime Phone #:404.601.7616 Fax #:404.745.0045	
Mailing Address: 3562 Habersham at Northlake Building J, Suite 100 Tucker, Georgia 30084	
E-mail:	
OWNER NAME: Karimshah Inc. Sadruddin Ashiq Ali (I more than one owner, attach contact information for each owner)	lf
Daytime Phone #: Fax #:	
Mailing Address: 1845 Lawrenceville Highway, Decatur, Georgia 30033	
E-mail:	
SUBJECT PROPERTY ADDRESS OR LOCATION: 1849 Lawrenceville Highway	
Decatur, DeKalb County, GA, 30033	
District(s): <u>18</u> Land Lot(s): <u>063</u> Block(s): <u>03</u> Parcel(s): <u>18 063 03 027</u>	
Acreage or Square Feet: <u>1.28</u> Commission District(s): <u>4.8.6</u> Existing Zoning: <u>C-1</u>	
Proposed Special Land Use (SLUP): Drive Thru	
I hereby authorize the staff of the Planning and Development Department to inspect the property that is the subject of this application.	
Subject of this application.         Owner:      Agent:       XSignature of Applicant:	
Printed Name of Applicant: ModWash, LLC c/o Battle Law, P.C.	
Notary Signature and Seal: Addth Cadher Caller STATE OF TENNESSEE NOTARY PUBLIC	

C	
DeKalb County	

404.371.2155 (o) 404.371.4556 (f) DeKalbCountyGa.gov

178 Sams Street Decatur, GA 30030

#### DEPARTMENT OF PLANNING & SUSTAINABILITY

#### SPECIAL LAND USE PERMIT APPLICATION AUTHORIZATION

The property owner should complete this form or a similar, signed and notarized form if the individual who will file the application with the County is not the property owner.

Date:	
TO WHOM IT MAY CONCERN:	
(I) (WE),	Karimshah Inc. Name of Owner(s)
being (owner) (owners) of the subject property ModWas	described below or attached hereby delegate and the strain of the strain of Applicant or Agent
Notary Public	Owner



404.371.2155 (o) 404.371.4556 (f) DeKalbCountyGa.gov

Chief Executive Officer Michael Thurmond **DEPARTMENT OF PLANNING & SUSTAINABILITY** 

Director Andrew A. Baker, AICP

#### **PRE-APPLICATION FORM**

### **REZONE, SPECIAL LAND USE PERMIT, MODIFICATION, AND LAND USE** (Required prior to filing application: signed copy of this form must be submitted at filing)

Applicant Name: _ Battle Law Phone: : 404-601-7616 ext 6 Email: mlb@Battlelawpc.com
Property Address: _1849 Lawrenceville Hwy
Tax Parcel ID:18 063 03 027 Comm. District(s): _4 & 6 Acreage: 1.26
Existing Use: _vacant lot Proposed Use Car Wash (fancy express car wash)
Supplemental Regs: _X Sec 4.2.13 Overlay District: _NA DRI:NA
<b>Rezoning</b> : Yes NoX
Existing Zoning:C-1 with conditions per CZ-06-1241 Proposed Zoning: _NA Square Footage/Number of Units:
Rezoning Request: _NA
Land Use Plan Amendment: Yes No _X         Existing Land Use: _SUB Proposed Land Use:CRC Consistent         Inconsistent
Special Land Use Permit: Yes No _X Article Number(s) 27-
Special Land Use Request(s)
Major Modification:           Existing Case Number(s):         CZ-06-1241
Condition(s) to be modified:

\_\_\_\_\_Condition #1 pertaining to limit use to office and retail so can operate a car wash. Condition #5 require that access to Jordan Road to be closed but it never was...applicant would like to remain open.



#### **DEPARTMENT OF PLANNING & SUSTAINABILITY**

#### WHAT TO KNOW BEFORE YOU FILE YOUR APPLICATION

Pre-submittal Community Meeting:X Review Calendar Dates:X PC: 09/01/22*
BOC: _09/29/22** Letter of Intent:XImpact Analysis: _X Owner Authorization(s):X
Campaign Disclosure:X Zoning Conditions: _X Community Council Meeting: _08/16/22
Public Notice, Signs:X_(Applicant must pick up and post and/or will be done by Staff) Tree
Survey, Conservation: Land Disturbance Permit (LDP):X Sketch Plat:X
Bldg. Permits:X Fire Inspection:X Business License:X State License:
Lighting Plan: Tent Permit: Submittal Format: NO STAPLES, NO BINDERS

#### PLEASE

\*Land Use Amendment applications only heard in March and September and take priority over other cases; if cap is hit then may have to go to November agenda.

\*Deadline for hosting pre-community meeting with 15 days notice for September 2022 agenda cycle would be 06/29/22

\*\*Filing Deadline for application is 06/30/22

#### **Review of Site Plan**

Density:X Density Bonuses:X Mix of Uses: Open Space:X
Chhanced Open Space: _X Setbacks: frontX sidesX side corner rearX
ot Size: XX Frontage: XX Street Widths: XX Landscape Strips: X
Buffers: Parking Lot Landscaping: Parking - Auto:X Parking - Bicycle:
XScreening:XStreetscapes:XSidewalks: _XFencing/Walls:X
Bldg. Height:XBldg. Orientation:Bldg. Separation:Bldg. Materials: _XRoofs:
X Fenestration:X Façade Design:X Garages:X Pedestrian Plan:X
erimeter Landscape Strip:
Possible Variances:



#### **DEPARTMENT OF PLANNING & SUSTAINABILITY**

Comments: \_\_\_\_\_ Applicant will need to justify how the proposed modification to zoning conditions to allow a car wash is consistent with pedestrian-oriented use and connectivity policies of the Town Center (TC) Character Area as well as consistent with adjacent and surrounding uses. Applicant will need to demonstrate compliance with C-1 zoning requirements and the Supplemental Regulations for car washes (Sec 4.2.13). Show compliance with C-1 requirements, including but not limited to required parking, transitional buffers, minimum open space, maximum building height, streetscape improvements, and required density bonus provisions (if applicable), etc. The applicant is encouraged to discuss possible transportation improvements that may be required (if the rezoning is approved by the Board of Commissioners) with the county Transportation Department. The applicant is encouraged to contact Land Development Division of Public Works regarding required storm water management, floodplain, and stream buffer issues.

This only a preliminary review and is not a complete list of zoning requirements, a final and complete review will be done upon official submission of a rezoning application and concept plan.

 Planner: \_\_John Reid \_\_\_\_\_\_
 \_\_\_\_\_\_Date\_05/05/22\_\_\_\_\_\_

 Filing Fees
 Filing Fees

 REZONING:
 RE, RLG, R-100, R-85, R-75, R-60, MHP, RSM, MR-1
 \$500.00

 RNC, MR-2, HR-1, HR-2, HR-3, MU-1, MU-2, MU-3, MU-4, MU-5
 \$750.00

 OI, OD, OIT, NS, C1, C2, M, M2
 \$750.00

 LAND USE MAP AMENDMENT
 \$500.00

 SPECIAL LAND USE PERMIT
 \$400.00



3562 Habersham at Northlake, Bldg. J, Ste 100 Tucker, Georgia 30084

Zoom Instructions:

Go to <u>https://www.battlelawpc.com</u>. On the Home page, please click on "Projects", then choose "Dekalb County". Scroll down to the correct "Project Title" and click on "Join Meeting" under the correct meeting date. To join by phone, please dial (646) 558-8656 and enter the Meeting ID and Passcode provided on the website.

We encourage you to come out and participate! \*\*Please Note: This meeting is hosted solely by Battle Law, P.C.\*\*

> For More Information Contact Brittney Butler at: Phone: 404-601-7616 ext. 7 Fax: 404-745-0045 Email: btb@battlelawpc.com

CHANGE OF APPROVED CONDITIONS TO ALLOW FOR THE DEVELOPMENT OF AN AUTOMATED CAR WASH

You are invited to a Zoom meeting. **Project Title: 1849 Lawrenceville Highway** When: Tuesday, May 24, 2022

Time: 6:00 PM Eastern (US and Canada)

Register in advance for this meeting: https://www.battlelawpc.com



**PROPOSED LOCATION(S):** 

1849 Lawrenceville Highway Decatur, Georgia 30033 Parcel Number





3562 Habersham at Northlake, Bldg. J, Ste 100 Tucker, Georgia 30084

> «Name» «Address» «City», «State» «Zip»

2022064867 DEED BOOK 30283 Pg 359 Filed and Recorded: 4/21/2022 4:54:00 PM Recording Fee: \$25.00 Prepared By: 0774331956 7067927936

After recording please return to: Zain N. Kapadia, Esq. Kapadia & Naik, Attorney at Law, LLC 7000 Central Pkwy, Suite 1100 Atlanta, Georgia 30328 DeKalb County Tax Parcel ID: 18 063 03 027

#### STATE OF GEORGIA

#### **COUNTY OF GWINNETT**

#### **EXECUTOR'S DEED**

THIS INDENTURE is made this 13th day of April, 2022, by and between AYAZ ALI, not individually, but as Independent Executor under the Last Will and Testament of Ashiq Ali Vansi a/k/a Ashiq Ali Sadruddin, late of Gwinnett County, Georgia (hereinafter referred to as the "Deceased"), (the aforesaid, as party of the first part, hereinafter called "Grantor"), and AYAZ ALI, a Georgia resident, as party of the second part, hereinafter called Grantee (the terms, "Grantor" and "Grantee" to include their respective heirs, successors, successors-in-title, heirs, executors, administrators, legal representatives, and assigns where the context requires or permits).

#### WITNESSESTH:

Grantor, acting under and by virtue of the power and authority contained in the will of the Deceased, it having been duly probated in solemn form on October 26, 2021, in Gwinnett County, Georgia, and subsequently amended to correct the omission of the Deceased's previous surname, and recorded as part of the records of the Probate Court of Gwinnett County, Georgia, on November 3, 2021, FOR AND IN CONSIDERATION of the sum of Ten Dollars (\$10.00) in hand paid to Grantor by Grantee at and before the execution, sealing and delivery hereof, and other good and valuable consideration, the receipt and sufficiency of which are hereby acknowledged, Grantor has granted, bargained, sold, aliened, conveyed and confirmed, and by these presents does grant, bargain, sell, alien, convey and confirm unto Grantee, and the successors, legal representatives and assigns of Grantee, all that certain real property lying and being in DeKalb County, Georgia, being more particularly described on Exhibit "A", attached hereto and incorporated herein by reference, subject only to those matters set forth on Exhibit "B".

TO HAVE AND TO HOLD the said tract or parcel of land unto the said Grantee, its successors and assigns, so that neither the said Grantor nor its heirs, successors or assigns, nor any person claiming under it shall at any time, claim or demand any right, title or interest to the aforesaid described tract or parcel of land or its appurtenances.

#### **{SIGNATURE APPEARS ON THE FOLLOWING PAGE}**

**IN WITNESS WHEREOF**, Grantor has signed and sealed this Executor's Deed as of the day and year first above written.


Signed, sealed and delivered in the presence of:

Munra Witness Pring Name: Munua Goawalla. Notary Public

Commission Expires: 2/16/2025 (AFFIX NOTARY SEAL)

(SEAL)

AYAZ ALI, not Individually, but as Independent Executor under the Last Will and Testament of Ashiq Ali Vansi a/k/a Ashiq Ali Sadruddin



#### EXHIBIT "A" LEGAL DESCRIPTION

All That Tract of parcel of land lying and being in Land Lot 63 of the 18<sup>th</sup> District, Dekalb County, Georgia, being more particularly described as follows:

Beginning at a concrete right-of-way monument found at the intersection of the easterly right-ofway (100 feet from centerline) of Lawrenceville Highway and the southerly right-of-way (30 feet from centerline) of Scottdale Road; thence South 54 degrees 25 minutes 09 seconds East 231.28 feet along the southerly right-of-way of Scottdale Road to a 1/2" rebar set; thence South 35 degrees 56 minutes 27 seconds West 220.94 feet to a 1/2" rebar set; thence North 47 degrees 58 minutes 56 seconds West 275.00 feet to a 1/2" rebar set on the easterly right-of-way (56 feet from centerline) of Lawrenceville Highway; thence North 35 degrees 28 minutes 57 seconds East 130.61 feet along said right-of-way to a concrete right-of-way monument (56 feet from centerline); thence continuing along the easterly right-of-way of Lawrenceville Highway North 64 degrees 19 minutes 14 seconds East 40.27 feet to a concrete right-of-way monument found at (75 feet from centerline of Lawrenceville Highway); thence continuing along the southeasterly right-of way of Lawrenceville Highway South 85 degrees 06 minutes 28 seconds East 29.17 feet to the Point of Beginning; said tract containing 1.27 acres, all according to a plat of survey prepared by Donald W. Harkleroad & Associates, Inc. dated July 21, 1984.

LESS AND EXCEPT SO MUCH OF SAID PROPERTY AS HAS BEEN USED IN WIDENING ANY RIGHT-OF-WAY OF TAKEN BY CONDEMNATION OR CONVEYED BY DEED.

2022064867 DEED BOOK 30283 Pg 362 Debra DeBerry Clerk of Superior Court DeKalb County, Georgia

#### **EXHIBIT "B"**

#### TITLE EXCEPTIONS

1. Ad valorem real property taxes for the year 2022 not due and payable.

2. Present and future zoning laws, ordinances, resolutions, orders and regulations of all municipal, county, state or federal governments having jurisdiction over the Property and the use of improvements thereon (including any violations thereof).

3. The lien of any unpaid water charges and sewer rents for the year 2022.

4. The lien of all unpaid assessments encumbering the Property on the date hereof.

5. The lien of all unpaid assessments which first encumber the Property subsequent to the date hereof, and installments thereof.

6. All liens and encumbrances resulting from the investigations by and activities of Grantee or its representatives upon the Property prior to the date hereof.

7. Building codes heretofore or hereafter adopted by any public agency (including any violations thereof).

8. All casements, restrictions, and other matters of record.

9. All matters which would be disclosed by an accurate and current survey and inspection of the Property.

10. That certain billboard lease affecting a portion of the Property dated July 22, 1999, with Lamar Companies as tenant.

2022065885 DEED BOOK 30284 Pg 624 Filed and Recorded: 4/22/2022 11:22:00 AM Recording Fee: \$25.00 Prepared By: 0774331956 7067927936

After recording please return to: Zain N. Kapadia, Esq. Kapadia & Naik, Attorney at Law, LLC 7000 Central Pkwy, Suite 1100 Atlanta, Georgia 30328 DeKalb County Tax Parcel ID: 18 063 03 027

#### STATE OF GEORGIA

#### **COUNTY OF GWINNETT**

#### LIMITED WARRANTY DEED

**THIS INDENTURE** is made this 13th day of April, 2022, by and between **AYAZ ALI**, a Georgia resident, (the aforesaid, as party of the first part, hereinafter called "Grantor"), and **KARIMSHAH**, **INC.**, a Georgia corporation, as party of the second part, hereinafter called Grantee (the terms, "Grantor" and "Grantee" to include their respective heirs, successors, successors-in-title, heirs, executors, administrators, legal representatives, and assigns where the context requires or permits).

#### WITNESSESTH:

**FOR AND IN CONSIDERATION** of the sum of Ten Dollars (\$10.00) in hand paid to Grantor by Grantee at and before the execution, sealing and delivery hereof, and other good and valuable consideration, the receipt and sufficiency of which are hereby acknowledged, Grantor has granted, bargained, sold, aliened, conveyed and confirmed, and by these presents does grant, bargain, sell, alien, convey and confirm unto Grantee, and the successors and assigns of Grantee that certain property located in DeKalb County, Georgia, more particularly described on <u>Exhibit "A"</u> attached hereto and incorporated herein by reference (the "**Property**").

TO HAVE AND TO HOLD said Property, together with any and all of the rights, members and appurtenances thereof to the same being, belonging or in anywise appertaining to the only proper use, benefit and behalf of Grantee forever, in fee simple, subject only to those matters set forth on Exhibit "B"; and

**GRANTOR SHALL WARRANT** and forever defend the right and title to said Property unto Grantee, and the successors and assigns of Grantee, against the claims of all persons whomsoever, claiming by, through or under Grantor, but not otherwise.

**IN WITNESS WHEREOF**, Grantor has executed and sealed this indenture, and delivered this indenture to Grantee, the day and year first written above.

#### **{SIGNATURE APPEARS ON THE FOLLOWING PAGE}**

IN WITNESS WHEREOF, Grantor has signed and sealed this Limited Warranty Deed as of the day and year first above written.

Signed, sealed and delivered in the presence of:

#### **GRANTOR:**

Murila


Unofficial Witness

Public tary

My Commission Expires: 2/16/2025

(NOTARIAL SEAL)

AYAZ ALI, a Georgia resident (SEAL) By Name: Ayaz Ali



#### EXHIBIT "A" LEGAL DESCRIPTION

All That Tract of parcel of land lying and being in Land Lot 63 of the 18<sup>th</sup> District, Dekalb County, Georgia, being more particularly described as follows:

Beginning at a concrete right-of-way monument found at the intersection of the easterly right-ofway (100 feet from centerline) of Lawrenceville Highway and the southerly right-of-way (30 feet from centerline) of Scottdale Road; thence South 54 degrees 25 minutes 09 seconds East 231.28 feet along the southerly right-of-way of Scottdale Road to a 1/2" rebar set; thence South 35 degrees 56 minutes 27 seconds West 220.94 feet to a 1/2" rebar set; thence North 47 degrees 58 minutes 56 seconds West 275.00 feet to a 1/2" rebar set on the easterly right-of-way (56 feet from centerline) of Lawrenceville Highway; thence North 35 degrees 28 minutes 57 seconds East 130.61 feet along said right-of-way to a concrete right-of-way monument (56 feet from centerline); thence continuing along the easterly right-of-way of Lawrenceville Highway North 64 degrees 19 minutes 14 seconds East 40.27 feet to a concrete right-of-way monument found at (75 feet from centerline of Lawrenceville Highway); thence continuing along the southeasterly right-of way of Lawrenceville Highway South 85 degrees 06 minutes 28 seconds East 29.17 feet to the Point of Beginning; said tract containing 1.27 acres, all according to a plat of survey prepared by Donald W. Harkleroad & Associates, Inc. dated July 21, 1984.

LESS AND EXCEPT SO MUCH OF SAID PROPERTY AS HAS BEEN USED IN WIDENING ANY RIGHT-OF-WAY OF TAKEN BY CONDEMNATION OR CONVEYED BY DEED.

2022065885 DEED BOOK 30284 Pg 627 Debra DeBerry Clerk of Superior Court DeKalb County, Georgia

#### **EXHIBIT "B"**

#### TITLE EXCEPTIONS

1. Ad valorem real property taxes for the year 2022 not due and payable.

2. Present and future zoning laws, ordinances, resolutions, orders and regulations of all municipal, county, state or federal governments having jurisdiction over the Property and the use of improvements thereon (including any violations thereof).

3. The lien of any unpaid water charges and sewer rents for the year 2022.

4. The lien of all unpaid assessments encumbering the Property on the date hereof.

5. The lien of all unpaid assessments which first encumber the Property subsequent to the date hereof, and installments thereof.

6. All liens and encumbrances resulting from the investigations by and activities of Grantee or its representatives upon the Property prior to the date hereof.

7. Building codes heretofore or hereafter adopted by any public agency (including any violations thereof).

8. All casements, restrictions, and other matters of record.

9. All matters which would be disclosed by an accurate and current survey and inspection of the Property.

10. That certain billboard lease affecting a portion of the Property dated July 22, 1999, with Lamar Companies as tenant.

#### TITLE EXCEPTIONS

PROPERTY

FIDELITY NATIONAL TITLE INSURANCE COMPANY COMMITMENT NO. 2–41637

EFFECTIVE DATE OF COMMITMENT: MAY 24, 2022 AT 5:00 P.M. 3. SPECIAL EXCEPTIONS:

(g) EASEMENT FROM ED S. COOK TO GEORGIA POWER COMPANY, FILED FOR RECORD JANUARY 9, 1947 AT 12:00 NOON, RECORDED IN DEED BOOK 668, PAGE 419, AFORESAID RECORDS.

SAID DOCUMENT DESCRIBES A RIGHT OF WAY FOR AN ELECTRIC TRANSMISSION LINE. SAID RIGHT OF WAY DOES NOT AFFECT THE SUBJECT PROPERTY.

(h) RIGHT-OF-WAY DEED FROM E. S. COOK TO DEKALB COUNTY, GEORGIA, DATED OCTOBER 17, 1950, FILED FOR RECORD OCTOBER 23, 1950 AT 9:00 A.M., RECORDED IN DEED BOOK 846, PAGE 47, AFORESAID RECORDS.

SAID DOCUMENT DESCRIBES A CONVEYANCE OF PROPERTY FOR THE RIGHT OF WAY OF DEKALB INDUSTRIAL WAY. SAID CONVEYANCE DOES NOT AFFECT THE SUBJECT PROPERTY. (i) EASEMENT FOR RIGHT-OF-WAY FROM E. S. COOK TO

GEORGIA POWER COMPANY, A CORPORATION, DATED OCTOBER 30, 1951, FILED FOR RECORD NOVEMBER 26, 1951 AT 9:00 A.M., RECORDED IN DEED BOOK 902, PAGE 553, AFORESAID RECORDS. SAID DOCUMENT DESCRIBES A RIGHT OF WAY FOR AN ELECTRIC

TRANSMISSION LINE. SAID RIGHT OF WAY DOES NOT AFFECT THE SUBJECT PROPERTY.

(j) PERMIT FOR ANCHORS, GUY POLES AND WIRES FROM DEKALB APARTMENTS INC. TO GEORGIA POWER COMPANY, A CORPORATION, DATED APRIL 20, 1959, FILED FOR RECORD MAY 5, 1959 AT 3:00 P.M., RECORDED IN DEED BOOK 1423, PAGE 241, AFORESAID RECORDS. SAID DOCUMENT DESCRIBES AN EASEMENT FOR 2 ANCHORS OR

GUY POLES. SAID EASEMENT MAY AFFECT THE SUBJECT PROPERTY; DESCRIPTION TOO VAGUE TO DETERMINE RELATIONSHIP.

(k) EASEMENT FROM DEKALB APARTMENTS INC. TO GEORGIA POWER COMPANY, DATED DECEMBER 2, 1960, FILED FOR RECORD DECEMBER 15, 1960 AT 2:00 P.M., RECORDED IN DEED BOOK 1546, PAGE 433, AFORESAID RECORDS. SAID DOCUMENT DESCRIBES AN EASEMENT FOR AN ELECTRIC LINE. SAID EASEMENT MAY AFFECT THE SUBJECT PROPERTY;

DESCRIPTION TOO VAGUE TO DETERMINE RELATIONSHIP. (I) RIGHT-OF-WAY EASEMENT FROM DEKALB APARTMENTS INC. TO GEORGIA POWER COMPANY, DATED DECEMBER 7, 1961, FILED FOR RECORD JANUARY 9, 1962 AT 4:06 P.M., RECORDED IN DEED BOOK 1634, PAGE 373, AFORESAID RECORDS.

SAID DOCUMENT DESCRIBES AN EASEMENT FOR AN ELECTRIC LINE. SAID EASEMENT DOES NOT AFFECT THE SUBJECT PROPERTY.

(m) RIGHT-OF-WAY EASEMENT FROM DEKALB APARTMENTS INC. TO GEORGIA POWER COMPANY, DATED DECEMBER 7, 1961, FILED FOR RECORD JANUARY 9, 1962 AT 4:06 P.M., RECORDED IN DEED BOOK 1634, PAGE 375, AFORESAID RECORDS. SAID DOCUMENT DESCRIBES AN EASEMENT FOR AN ELECTRIC LINE. SAID EASEMENT DOES NOT AFFECT THE SUBJECT PROPERTY.

(n) RIGHT-OF-WAY EASEMENT FROM DEKALB APARTMENTS INC. TO GEORGIA POWER COMPANY, DATED SEPTEMBER 16, 1963, FILED FOR RECORD SEPTEMBER 24, 1963 AT 11:10 A.M., RECORDED IN DEED BOOK 1812, PAGE 239, AFORESAID RECORDS.

SAID DOCUMENT DESCRIBES AN EASEMENT FOR AN ELECTRIC LINE. SAID EASEMENT DOES NOT AFFECT THE SUBJECT PROPERTY.

#### LEGAL DESCRIPTION

ALL THAT TRACT OR PARCEL OF LAND LYING AND BEING IN LAND LOT 63, IN THE 18TH DISTRICT, IN DEKALB COUNTY, GEORGIA AND BEING MORE PARTICULARLY DESCRIBED AS FOLLOWS:

COMMENCING AT A CONCRETE RIGHT OF WAY MONUMENT AT THE INTERSECTION OF THE EASTERLY RIGHT OF WAY OF LAWRENCEVILLE HIGHWAY (HAVING A VARIABLE WIDTH, PUBLICLY DEDICATED RIGHT OF WAY) AND THE SOUTHERLY RIGHT OF WAY OF JORDAN LANE (HAVING A 60 FOOT, PUBLICLY DEDICATED RIGHT OF WAY), SAID CONCRETE RIGHT OF WAY MONUMENT BEING THE TRUE POINT OF BEGINNING.

THENCE LEAVING SAID RIGHT OF WAY OF LAWRENCEVILLE HIGHWAY AND CONTINUING ALONG SAID RIGHT OF WAY OF JORDAN LANE SOUTH 54 DEGREES 43 MINUTES 48 SECONDS EAST A DISTANCE OF 231.48 FEET TO A 1/2-INCH REBAR FOUND; THENCE LEAVING SAID RIGHT OF WAY OF JORDAN LANE SOUTH 35 DEGREES 42 MINUTES 43 SECONDS WEST A DISTANCE OF 220.94 FEET TO A 1/2-INCH REBAR FOUND; THENCE NORTH 48 DEGREES 12 MINUTES 40 SECONDS WEST A DISTANCE OF 275.00 FEET TO A 5/8-INCH CAPPED REBAR SET ON THE EASTERLY RIGHT OF WAY OF LAWRENCEVILLE HIGHWAY; THENCE CONTINUING ALONG SAID RIGHT OF WAY OF LAWRENCEVILLE HIGHWAY THE FOLLOWING COURSES AND DISTANCES: NORTH 35 DEGREES 05 MINUTES 25 SECONDS EAST A DISTANCE OF 138.59 FEET TO A CONCRETE RIGHT OF WAY MONUMENT FOUND; NORTH 64 DEGREES 02 MINUTES 20 SECONDS EAST A DISTANCE OF 40.27 FEET TO A 5/8-INCH CAPPED REBAR SET; SOUTH 87 DEGREES 35 MINUTES 26 SECONDS EAST A DISTANCE OF 29.17 FEET TO A CONCRETE RIGHT OF WAY MONUMENT FOUND, SAID CONCRETE RIGHT OF WAY MONUMENT BEING THE TRUE POINT OF BEGINNING. SAID TRACT OR PARCEL OF LAND CONTAINING 1.274 ACRES (55,497 SQUARE FEET).

#### SURVEYOR'S CERTIFICATION

THIS PLAT IS A RETRACEMENT OF AN EXISTING PARCEL OR PARCELS OF LAND AND DOES NOT SUBDIVIDE OR CREATE A NEW PARCEL OR MAKE ANY CHANGES TO ANY REAL PROPERTY BOUNDARIES. THE RECORDING INFORMATION OF THE DOCUMENTS, MAPS, PLATS, OR OTHER INSTRUMENTS WHICH CREATED THE PARCEL OR PARCELS ARE STATED HEREON. RECORDATION OF THIS PLAT DOES NOT IMPLY APPROVAL OF ANY LOCAL JURISDICTION, AVAILABILITY OF PERMITS, COMPLIANCE WITH LOCAL REGULATIONS OR REQUIREMENTS, OR SUITABILITY FOR ANY USE OR PURPOSE OF THE LAND. FURTHERMORE, THE UNDERSIGNED LAND SURVEYOR

CERTIFIES THAT THIS PLAT COMPLIES WITH THE MINIMUM TECHNICAL STANDARDS FOR PROPERTY SURVEYS IN GEORGIA AS SET FORTH IN THE RULES AND REGULATIONS OF THE GEORGIA BOARD OF REGISTRATION FOR PROFESSIONAL ENGINEERS AND LAND SURVEYORS AND AS SET FORTH IN O.C.G.A. SECTION 15-6-67.

TO MODWASH, LLC, A DELAWARE LIMITED LIABILITY COMPANY AND FIDELITY NATIONAL TITLE INSURANCE COMPANY:

THIS IS TO CERTIFY THAT THIS MAP OR PLAT AND THE SURVEY ON WHICH IT IS BASED WERE MADE IN ACCORDANCE WITH THE 2021 MINIMUM STANDARD DETAIL REQUIREMENTS FOR ALTA/NSPS LAND TITLE SURVEYS, JOINTLY ESTABLISHED AND ADOPTED BY ALTA AND NSPS, AND INCLUDES ITEMS 1–6(A), 8–9, 11(A), 13, 16–17, AND 19 OF TABLE A THEREOF. THE FIELD WORK WAS



(o) PERMIT FOR ANCHORS, GUY POLES AND WIRES FROM DEKALB APARTMENTS INC. TO GEORGIA POWER COMPANY, A CORPORATION, DATED MARCH 18, 1965, FILED FOR RECORD APRIL 27, 1965 AT 3: 30 P.M., RECORDED IN DEED BOOK 1981, PAGE 775, AFORESAID RECORDS. SAID DOCUMENT DESCRIBES AN EASEMENT FOR 3 ANCHORS OR GUY POLES. SAID EASEMENT DOES NOT AFFECT THE SUBJECT

(p) RIGHT OF WAY DEED FROM DEKALB APARTMENTS INC. TO STATE HIGHWAY DEPARTMENT OF GEORGIA, DATED APRIL 1, 1966, FILED FOR RECORD APRIL 5, 1966 AT 9:30 A.M., RECORDED IN DEED BOOK 2090, PAGE 20, AFORESAID

RECORDS. SAID DOCUMENT DESCRIBES A CONVEYANCE OF PROPERTY FOR THE RIGHT OF WAY OF STATE ROUTE 8. ALSO INCLUDES EASEMENTS FOR SLOPES AND UTILITIES. SAID CONVEYANCE DOES NOT AFFECT THE SUBJECT PROPERTY. SAID EASEMENT DOES AFFECT THE SUBJECT PROPERTY AS SHOWN.

(q) RIGHT OF WAY DEED FROM DEKALB APARTMENTS INC. TO STATE HIGHWAY DEPARTMENT OF GEORGIA, DATED MAY 13, 1966, FILED FOR RECORD MAY 16, 1966 AT 10:00 A.M., RECORDED IN DEED BOOK 2100, PAGE 539, AFORESAID RECORDS.

SAID DOCUMENT DESCRIBES A CONVEYANCE OF PROPERTY FOR THE RIGHT OF WAY OF STATE ROUTE 8. ALSO INCLUDES EASEMENTS FOR SLOPES AND UTILITIES. SAID CONVEYANCE AND EASEMENT DO NOT AFFECT THE SUBJECT PROPERTY.

(r) RIGHT-OF-WAY EASEMENT FROM DEKALB APARTMENTS, INC. TO GEORGIA POWER COMPANY, DATED FEBRUARY 22, 1980, FILED FOR RECORD JULY 2, 1980 AT 1:19 P.M., RECORDED IN DEED BOOK 4292, PAGE 226, AFORESAID RECORDS. SAID DOCUMENT DESCRIBES AN EASEMENT FOR AN ELECTRIC LINE. SAID EASEMENT DOES AFFECT THE SUBJECT PROPERTY AND IS BLANKET IN NATURE; UNABLE TO PLOT.

(s) CONVEYANCE OF ACCESS RIGHTS FROM J.E.M. ENTERPRISES, INC. TO DEPARTMENT OF TRANSPORTATION, STATE OF GEORGIA, DATED JANUARY 24, 1985, FILED FOR RECORD APRIL 23, 1985 AT 8:30 A.M., RECORDED IN DEED BOOK 5195, PAGE 184, AFORESAID RECORDS. SAID DOCUMENT DESCRIBES A CONVEYANCE OF ACCESS RIGHTS ALONG THE RIGHT OF WAY OF STATE ROUTE 8. SAID CONVEYANCE MAY AFFECT THE SUBJECT PROPERTY, UNABLE TO

DETERMINE RELATIONSHIP DUE TO MISSING DESCRIPTION. (t) EASEMENT FROM ATLANTA BIG BOY MANAGEMENT TO GEORGIA POWER COMPANY, DATED MARCH 19, 1985, RECORDED JUNE 3, 1985, RECORDED IN DEED BOOK 5221, PAGE 739, AFORESAID RECORDS.

SAID DOCUMENT DESCRIBES AN EASEMENT FOR AN ELECTRIC LINE. SAID EASEMENT DOES AFFECT THE SUBJECT PROPERTY AND IS BLANKET IN NATURE; UNABLE TO PLOT.

(u) UNRECORDED BILLBOARD LEASE WITH LAMAR COMPANIES ("TENANT"), DATED JULY 22, 1999. SAID LEASE NOT PROVIDED; UNABLE TO DETERMINE

(v) ALL THOSE MATTERS AS DISCLOSED BY THAT CERTAIN
(v) ALL THOSE MATTERS AS DISCLOSED BY THAT CERTAIN

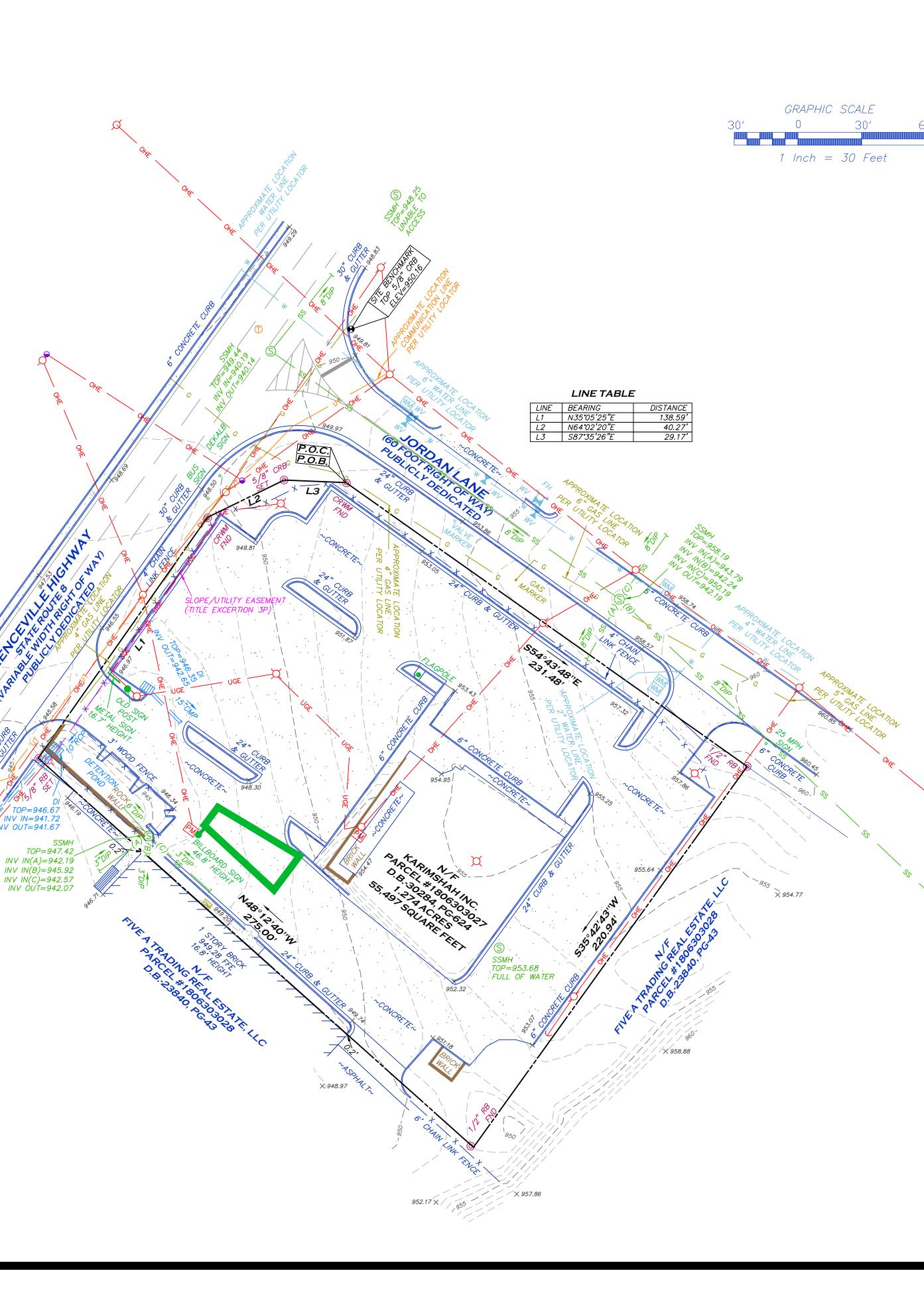
PLAT RECORDED IN PLAT BOOK 17, PAGE 94–A, AFORESAID RECORDS. SAID PLAT CONTAINS NO ADDITIONAL MATTERS THAT AFFECT THE SUBJECT PROPERTY.

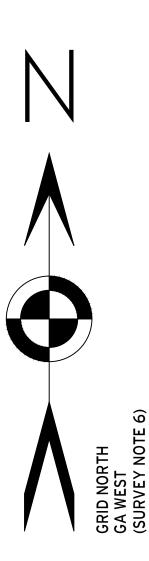
(w) ALL THOSE MATTERS AS DISCLOSED BY THAT CERTAIN PLAT RECORDED IN PLAT BOOK 22, PAGE 84, AFORESAID RECORDS.

SAID PLAT CONTAINS NO ADDITIONAL MATTERS THAT AFFECT THE SUBJECT PROPERTY.

#### ZONING

PER ITEMS 6(A) AND 6(B) OF THE 2021 ALTA/NSPS LAND TITLE SURVEY MINIMUM STANDARD DETAIL REQUIREMENTS, SETBACKS AND OTHER ZONING RESTRICTIONS/REQUIREMENTS CANNOT BE LISTED UNLESS A ZONING REPORT OR LETTER STATING SAID RESTRICTIONS/REQUIREMENTS IS PROVIDED.





### UTILITY CONTACTS

<u>WATER</u> DEKALB COUNTY WATER 404–731–3562 <u>GAS</u> ATLANTA GAS LIGHT

470–259–1672

<u>POWER</u> GEORGIA POWER 404–506–6539

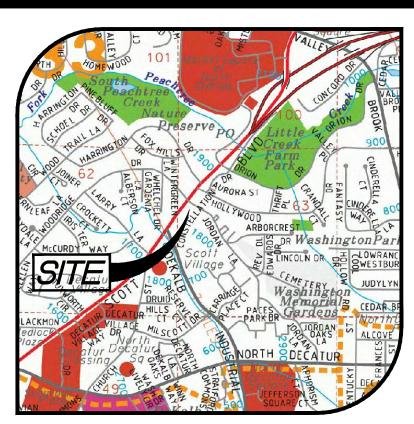
<u>COMMUNICATION</u> ATT / D

305–409–1542 COMCAST

#### 912–402–8531 DEKALB COUNTY TRAFFIC

404–297–3947 VERIZION BUSINESS (MCI FACILITIES) 800–624–9675

ZAYO FIBER SOLUTIONS 470–249–5124



VICINITY MAP

SURVEY NOTES

 PROPERTY SHOWN HEREON WAS SURVEYED JUNE 16, 2022.
 THE FIELD DATA UPON WHICH THIS PLAT IS BASED HAS A CLOSURE OF 1' IN 42,734' WITH AN ANGULAR ERROR OF 3.21 SECONDS PER ANGLE POINT AND WAS ADJUSTED USING THE LEAST SQUARES METHOD.

3) A SOKKIA IX TOTAL STATION, CARLSON BRX7 GPS RECEIVER, AND CARLSON SURVEYOR+ DATA COLLECTOR WERE USED FOR FIELD SURVEY MEASUREMENTS.

4) THIS PLAT HAS A MAP CLOSURE OF 1' IN 199,058'.

5) SAID DESCRIBED PROPERTY IS LOCATED WITHIN AN AREA HAVING A ZONE DESIGNATION X ON FLOOD INSURANCE RATE MAP NO. 13089C0067K, WITH A DATE OF IDENTIFICATION OF AUGUST 15, 2019, FOR COMMUNITY NUMBER 130065, IN DEKALB COUNTY UNINCORPORATED, STATE OF GEORGIA, WHICH IS THE CURRENT FLOOD INSURANCE RATE MAP FOR THE COMMUNITY IN WHICH SAID PROPERTY IS SITUATED.

6) CONTROL AND BEARING BASIS FOR THIS SURVEY WERE ESTABLISHED USING A CARLSON BRX7 GPS RECEIVER UTILIZING OPUS-S FOR POST PROCESSING. THE RELATIVE POSITIONAL ACCURACY, AS CALCULATED ACCORDING TO THE FEDERAL GEOGRAPHIC DATA COMMITTEE PART 3: NATIONAL STANDARD FOR SPATIAL DATA ACCURACY, IS .03 FEET HORIZONTAL AND .05 FEET VERTICAL AT THE 95% CONFIDENCE LEVEL.

7) UTILITIES SHOWN PER MARKINGS PLACED BY UTILITY-MARKING, L.L.C.. UTILITIES OTHER THAN THOSE SHOWN HEREON MAY EXIST. LOWERY & ASSOCIATES MAKES NO GUARANTEE AS TO THE EXISTENCE OR NON-EXISTENCE OF SAID UTILITIES.

8) NO OBSERVED EVIDENCE OF CEMETERIES, GRAVESITES, AND/OR BURIAL GROUNDS AT TIME OF SURVEY.

9) PROPERTY SHOWN HEREON LIES WITHIN THE RECORD DESCRIPTION AS STATED IN GENERAL WARRANTY DEED RECORDED IN DEED BOOK 30284, PAGE 624, DEKALB COUNTY RECORDS.

10) THIS DESCRIBES THE SAME PROPERTY AS DESCRIBED IN FIDELITY NATIONAL TITLE INSURANCE COMPANY COMMITMENT NO: 2–41637, DATED MAY 24, 2022, AT 5:00PM.

11) NO ENCROACHMENTS OTHER THAN THOSE SHOWN HEREON WERE OBSERVABLE AT TIME OF SURVEY.

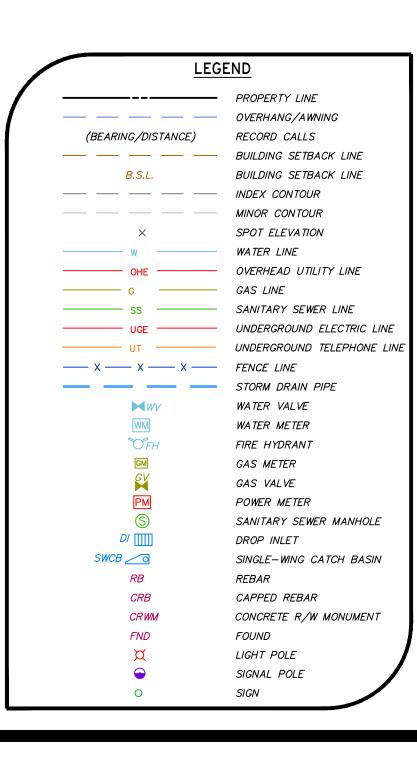
12) AT THE TIME OF THE SURVEY, THERE WAS NO OBSERVABLE EVIDENCE OF EARTH MOVING WORK, BUILDING CONSTRUCTION OR BUILDING ADDITIONS.

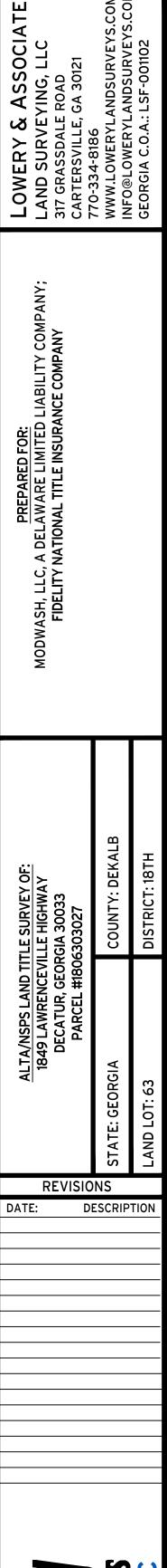
13) AT THE TIME OF THE SURVEY THERE WERE NO PROPOSED CHANGES IN STREET RIGHT OF WAY LINES OR OBSERVABLE EVIDENCE OF STREET OR SIDEWALK REPAIRS.


14) AT THE TIME OF THE SURVEY, THERE WAS NO OBSERVABLE EVIDENCE OF THE SITE BEING USED AS A SOLID WASTE DUMP, SUMP OR SANITARY LANDFILL.

15) SUBJECT PROPERTY HAS DIRECT ACCESS TO LAWRENCEVILLE HIGHWAY & JORDAN LANE, BEING A PUBLICLY DEDICATED RIGHT OF WAY.

16) SUBJECT PROPERTY IS CONTIGUOUS TO ALL ADJACENT PROPERTIES AND RIGHTS OF WAY. NO GAPS, GORES, OR OVERLAPS ARE KNOWN TO EXISTS.

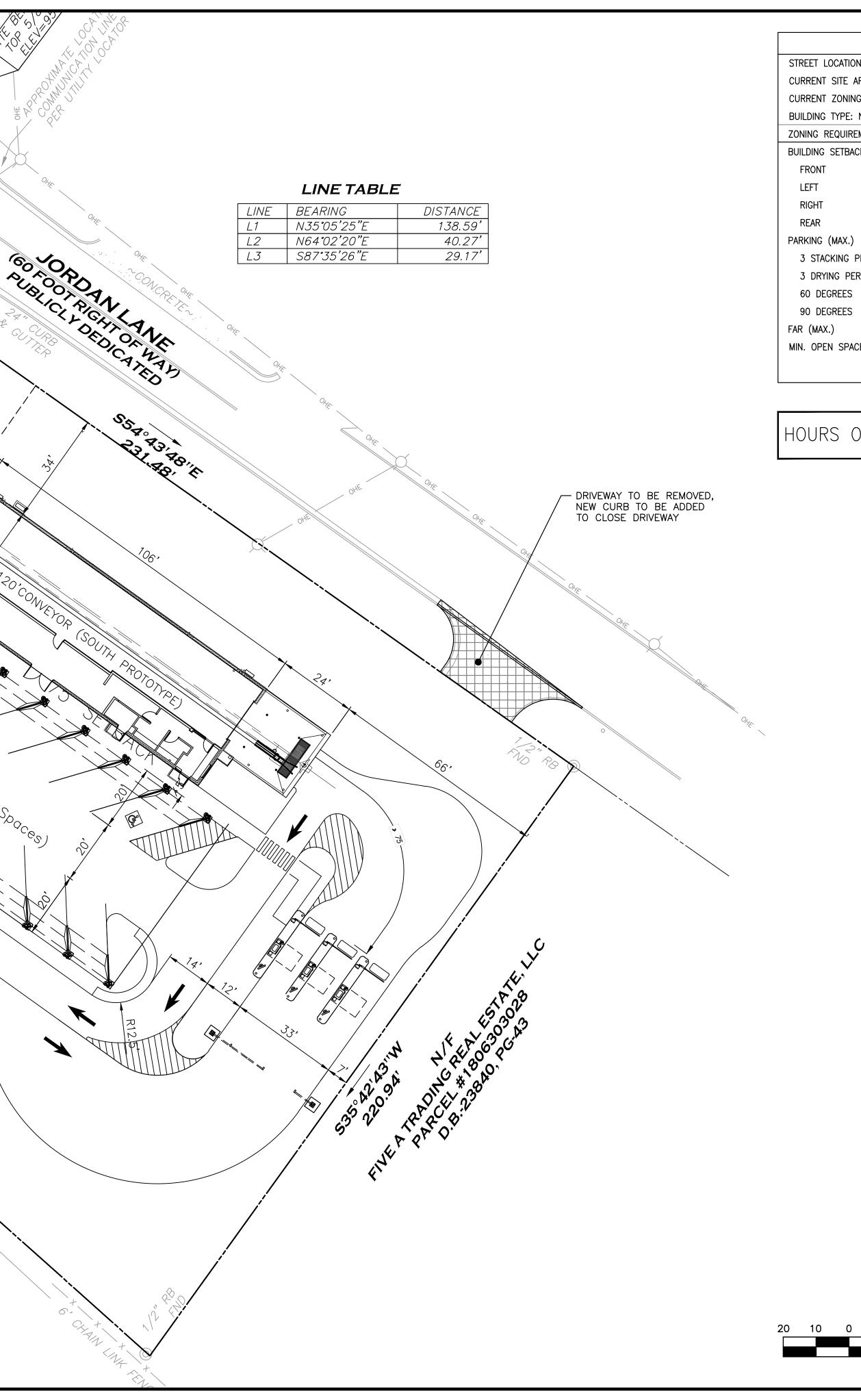







CALE: 1"=30'

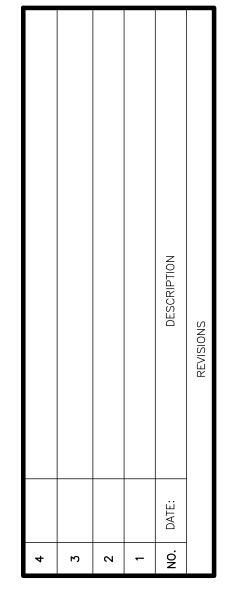
DRAWN BY: H. FISHER



	SITE DATA	
TION: 1849 LAWRENCEV	ILLE HWY, DECATUR, GEORGIA	
E AREA: 1.28 A.C. TOTA	L	
NING: C-1 LOCAL COMM	IERCIAL (FLUM: TC)	
E: NEW 120' CONVEYO	۲	
IIREMENTS	REQUIRED	PROPOSED
BACKS		
	20'	>20'
	15'	>15'
	30'	>30'
	20'	>20'
<b>(</b> .)		
G PER LANE	TBD	18 VAC
PER LANE		7 REGULAR
ES	9'x17' (14' AISLE)	12'x20'
ES	9'x18' (24' AISLE)	-
	90%	8.2%
PACE	15%	34% (0.44 AC.)

## HOURS OF OPERATION 8AM TO 8PM








DRAWING TITLE: SITE PLAN	PROJECT NAME: MODWASH 1849 LAWRENCEVILLE HWY, DECATUR, GEORGIA	CLIENT: HUTTON 736 CHERRY STREET, CHATTANOOGA, TENNESSEE 37402
--------------------------	--	--

PROJECT NO.:	PROJ. MGR.:			
	LW			
DATE:	DRWN. BY:			
06.07.22	LW			
SCALE:	CHKD. BY:			
AS NOTED	LW			
DRAWING SERIES:				
SITE				
SHEET NO.				
C-2.0				



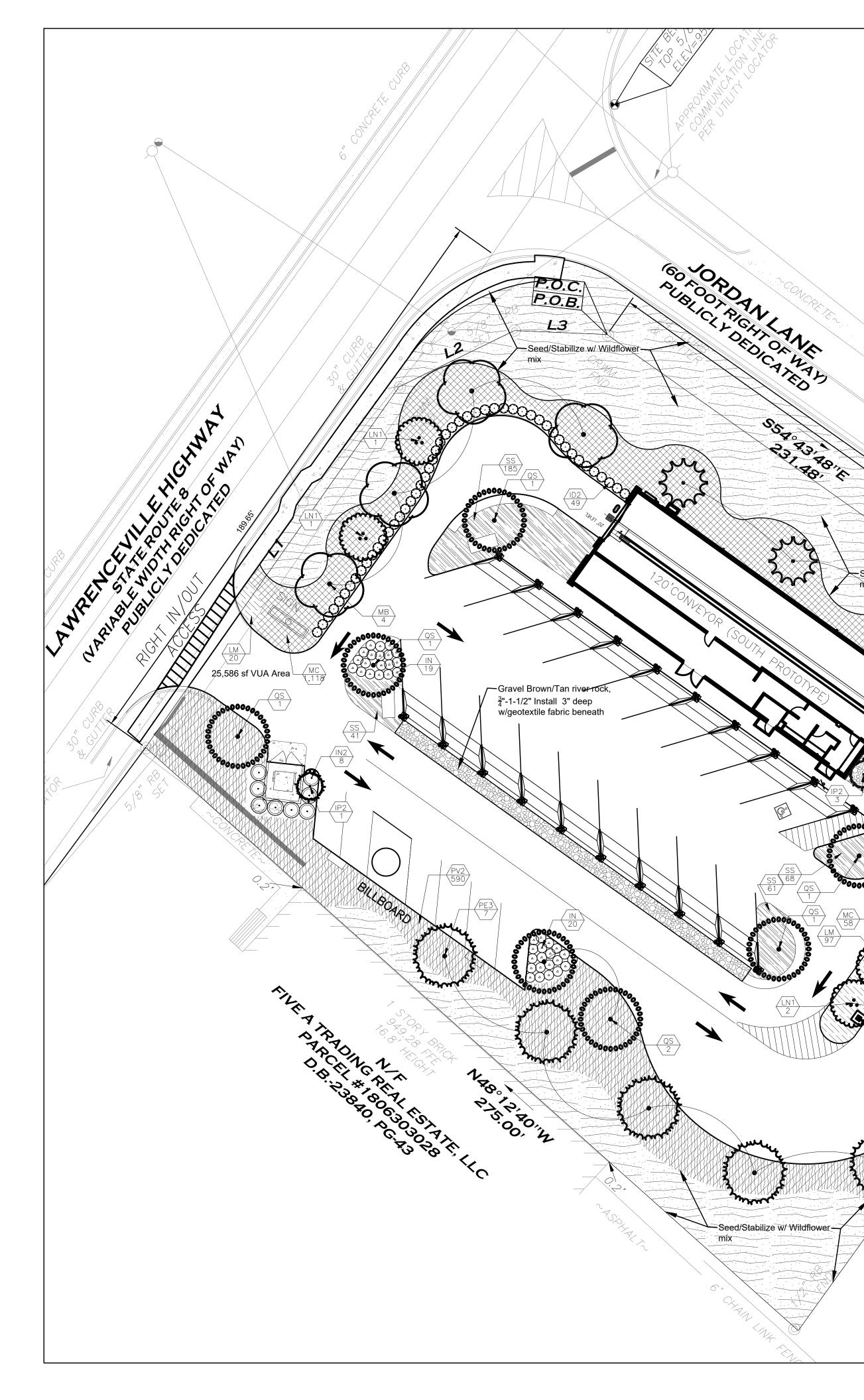


20

SCALE IN FEET

40

60



## PLANT\_SCHEDULE

		_	
TREES	<u>CODE</u>	QTY	<u>botanical / common</u>
Ū.	IP2	4	llex vomitoria 'Pendula 7——8' ht. x 4'—5', 1
· ~	IS	3	llex x attenuata 'Savc 10'—12; ht. x 4'—6' :
()	LN1	4	LAGERSTROEMIA INDICA 6'Ht. 3 – 5 STEMS,
·	MB	6	Magnolia grandiflora ' 12'—14'ht,x 6'—8'sr
$\bigcirc$	PE3	7	PINUS ELLIOTTI / SLA 12' – 14' HEIGHT, 5'
·)	QS	7	Quercus shumardii / 14'-16; ht. x 5'-7' :
<u>SHRUBS</u>	<u>CODE</u>	QTY	BOTANICAL / COMMON
$\bigcirc$	ID2	76	llex cornuta 'Dwarf B 18"—24" ht. x 12"—1
	IN	39	llex vomitoria 'Nana' 12"—16" ht. x 14"—1
$\odot$	IN2	8	llex x 'Nellie R Steven 4'-6' ht, x 3'-4' sp
GROUND COVERS	<u>CODE</u>	<u>QTY</u>	BOTANICAL / COMMON
	LM	117	Lantana camara 'Golc Full 1 gallon pots
	МС	1,205	Muhlenbergia capillaris 12" — 14" ht. x 10"·
	PV2	590	Panicum virgatum / Full 1 gallon pots
	SS	355	Schizachyrium scopari Full 1 gallon pots
$\sim$			

Wildflower Seed Georgia Wildflower mix available at Eaden Brothers, 2099 Brevard Road, Arden, N.C. Seed @ 1 Ib./12000 s.f.

-All trees planted to meet tree canopy replacement requirements shall meet ANSI Z60.1 Standards for Nursery Stock and all planting shall be done in accordance with current ANSI A300 Standards for Tree Care Operations, ANSI Z133 Safety Standards and industry best management practices, as well as the administrative standards that accompany this Section. - Mulch all beds with tan/brown River rock 3/4" x 1-1/2". Install river rock 3 " thick with geotextile cloth beneath.

### Modwash - Decatur **Parking lot tree canopy**

								Coverage	Coverage
Code	Qty.	Botanical/Co	mmon			Remarks		Ea.	Total
IP2	4			' / Weeping Yaupo	on Holly	78' ht. x 4'-5'	, 1-1/2" CAL., 30 gal	150	600
	•			ICA `NATCHEZ` /				07 450	200
LN1 QS	2 7	NATCHEZ CR Quercus shur					EMS, 1" CAL. MIN., 3 LARGE -7' spd. 4" cal min.	ST 150 1600	300 11200
		QUEICUS SIIUI				14-10, III. × 3	- <i>i</i> spu. <del>-</del> cai iiiii.	1000	11200
								TOTAL	12100
VUA	A GR	EEN			TREE	COVER			
			05 50			00121			
VU			25,58	6 SF	VUA		25,586 SF		
%G	REE	EN			<u>%RE0</u>	QUIRED	<u>x 45%</u>		
RE	QUIF	RED	x 10	<u>)%</u>	-COV	ERAGE			
-RE	EQUI	RED SF	2,55	58 SF	REQL	JIRED	11,514 SF		
-PR	ROVI	DED SF		'3 SF	-COV	ERAGE			
	-		- , -			/IDED	12,100 SF		
							,		
TR	EES	REQUIRE	Đ				ſ		
PF	RIMF	ETER TRE	FS						
				Required	Provided				
Nor	th W	/est 190 lf/	40=	5 trees	5 trees				
Nor	th Ea	ast_231 lf/	40=	6 trees	6 trees				
ΙΝΤ	FRI	OR TREES	S						
				_	_				

VUA	25,586 SF
%GREEN	
REQUIRED	<u>x 10%</u>
-REQUIRED SF	2,558 SF
-PROVIDED SF	5,073 SF

							Coverage	Coverage
Code Qty	. Bo	otanical/Common			Remarks		Ea.	Total
IP2 4		ex vomitoria 'Pendula' AGERSTROEMIA INDIO		-	78' ht. x 4'-5'	, 1-1/2" CAL., 30 gal	150	600
LN1 2	NA	ATCHEZ CRAPE MYRT	<b>LE</b>		6` Ht. 3 - 5 ST	EMS, 1" CAL. MIN., 3 LARG	EST 150	300
QS 7	Qu	uercus shumardii / Shu	umard Oak		14'-16; ht. x 5'	-7' spd. 4" cal min.	1600	11200
							TOTAL	12100
VUA G	REE	EN		TREE	COVER			
VUA		25,586	3 SF	VUA		25,586 SF		
%GRE	FN	,			QUIRED	x 45%		
REQU		D x 10	%		ERAGE	<u> </u>		
-REQU					JIRED	11,514 SF		
-		,				11,014 01		
-PROV	יוטב	ED SF 5,073	) JF	PROV	ERAGE /IDED	12,100 SF		
TREES	s re	EQUIRED						
PERIM	IETE	ER TREES	Required	Provided				
North V	Nes	st 190 lf/40=	5 trees	5 trees				
		t 231 lf/40=	6 trees	6 trees				
			0 11005	0 11005				
	_	RTREES						
PARKI	NG	SPACES 24/8	= 3 trees	9 trees				

1	DRIVEWAY TO BE REMOVED
	NEW CURB TO BE ADDED
	TO CLOSE DRIVEWAY

### w/geotextile tabric beneath

### **IRRIGATION NOTE:**

Seed/Stabilize w/ Wildflower-

IRRIGATION CONTRACTOR TO PROVIDE A DESIGN FOR AN IRRIGATION SYSTEM SEPARATING PLANTING BEDS FROM LAWN AREA. PRIOR TO CONSTRUCTION, DESIGN IS TO BE SUBMITTED TO THE PROJECT LANDSCAPE DESIGNER FOR REVIEW AND APPROVAL. WHERE POSSIBLE, DRIP IRRIGATION AND OTHER WATER CONSERVATION TECHNIQUES SUCH AS RAIN SENSORS SHALL BE IMPLEMENTED. CONTRACTOR TO VERIFY MAXIMUM ON SITE DYNAMIC WATER PRESSURE AVAILABLE MEASURED IN PSI. PRESSURE REDUCING DEVICES OR BOOSTER PUMPS SHALL BE PROVIDED TO MEET SYSTEM PRESSURE REQUIREMENTS. DESIGN TO SHOW ALL VALVES, PIPING, HEADS, BACKFLOW PREVENTION, METERS, CONTROLLERS, AND SLEEVES WITHIN HARDSCAPE AREAS.

ION NAME ıla' / Weeping Yaupon Holly 1-1/2" CAL., 30 gal avannah' / Savannah Holly 'spd. 3'c.t. 2" cal min. ICA 'NATCHEZ' / NATCHEZ CRAPE MYRTLE IS, 1" CAL. MIN., 3 LARGEST CANES, 30 GAL. 'Brackens Brown Beauty' / Bracken's Beauty Southern Magnolia spd. 3" cal. \_ASH\_PINE 5' SPREAD MIN., 3" CAL., B & B ′ Shumard Oak spd. 4" cal min. ION NAME <u>SPACING</u> Burford' / Dwarf Burford Holly36" o.c. -18" spd., 3 gal. '/ Dwarf Yaupon Holly 36" o.c. 16" spd., 3 gal. vens' / Nellie Stevens Holly 60" o.c. spd. full specimine I<u>on name</u> <u>spacing</u> old Mound' / Gold Mound Lantana 24" o.c. aris / Pink Muhly Grass 24" o.c. 0"—14" spd., 1 gallon Switch Grass 36" o.c.


arium 'Standing Ovation' / Standing Ovation Little Bluestem 24" o.c.

SF


SF

DATE

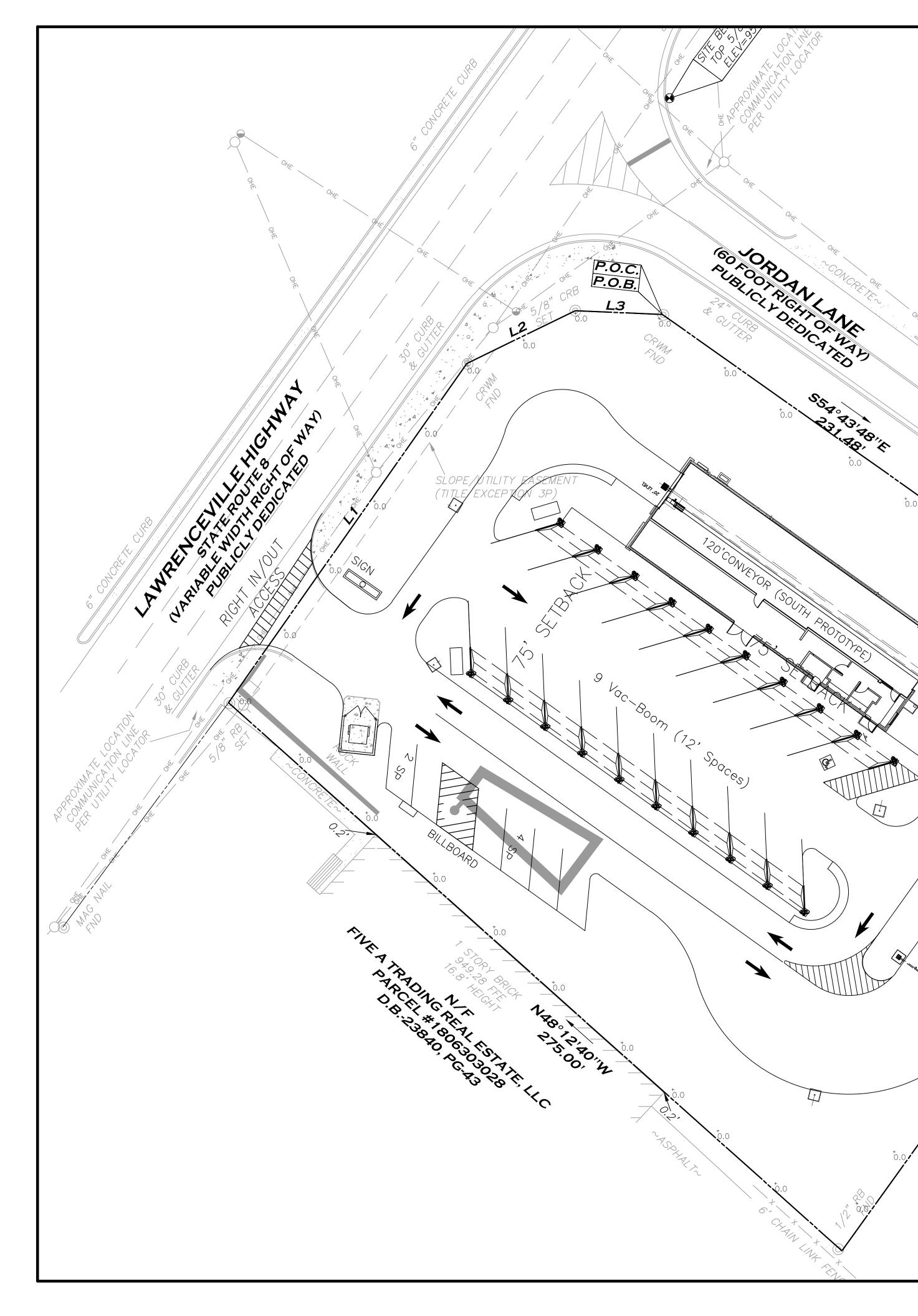




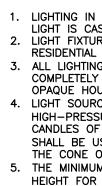




	LW	
DATE:	DRWN. BY:	
06.29.22	JDV	
SCALE:	CHKD. BY:	
AS NOTED	LW	
DRAWING SERIES:		
SHEET NO.		



LIGHTING NOTES:



Location or Type of <mark>L</mark>
Non-residential parki
Multifamily residentia
Walkways, access driv
Landscaped areas

	LINE TABLE	5
LINE	BEARING	DISTANCE
L1	N35°05'25"E	1 <i>38.59</i> '
L2	N64°02'20"E	40.27'
L3	S87°35'26"E	29.17'
L	1	1

5540 F3, 40, 11 23, 43, 40, 11 150, 11

# /-- 0.0 FOOTCANDLES OF LIGHT AT THE PROPERTY LINES

, V

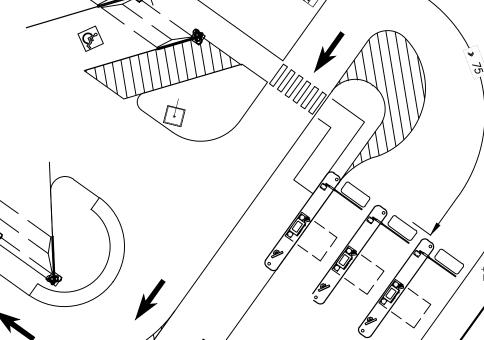
5 020

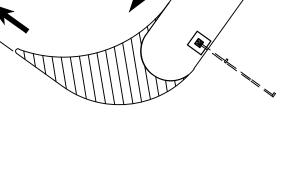
**0**,

TRADICE \* 1000

S.S.

FINE







20 10 0

LIGHTING IN ALL ZONING DISTRICTS SHALL BE ESTABLISHED IN SUCH A WAY THAT NO DIRECT LIGHT IS CAST UPON OR ADVERSELY AFFECTS ADJACENT PROPERTIES AND ROADWAYS.
 LIGHT FIXTURES SHALL INCLUDE GLARE SHIELDS TO LIMIT DIRECT RAYS ONTO ADJACENT RESIDENTIAL PROPERTIES.
 ALL LIGHTING FIXTURES (LUMINARIES) SHALL BE CUTOFF LUMINARIES WHOSE SOURCE IS COMPLETELY CONCEALED WITH AN OPAQUE HOUSING. FIXTURES SHALL BE RECESSED IN THE OPAQUE HOUSING. DROP DISH REFRACTORS ARE PROHIBITED.
 LIGHT SOURCE SHALL BE LIGHT EMITTING DIODES (LED), METAL HALIDE, OR COLOR CORRECTED HIGH-PRESSURE SODIUM NOT EXCEEDING AN AVERAGE OF FOUR AND ONE-HALF (4.5) FOOT CANDLES OF LIGHT OUTPUT THROUGHOUT THE PARKING AREA. A SINGLE LIGHT SOURCE TYPE SHALL BE USED FOR ANY ONE (1) SITE. FIXTURES MUST BE MOUNTED IN SUCH A MANNER THAT THE CONE OF THE LIGHT IS NOT DIRECTED AT ANY PROPERTY LINE OF SITE.
 THE MINIMUM MOUNTING HEIGHT FOR A POLE IS TWELVE (12) FEET. THE MAXIMUM MOUNTING HEIGHT FOR A POLE IS TWENTY-FIVE (25) FEET EXCLUDING A THREE-FOOT BASE.

#### DEKALB COUNTY REQUIRED LIGHTING LEVELS:

ighting	Minimum Level	Average Level	Maximum Level
ng lots	0.6	2.40	10.0
l parking Lots	0.2	1.50	10.0
es and loading/unloading areas	0.2	2.00	10.0
	0.0	0.50	5.0

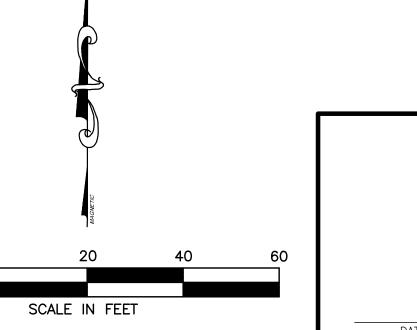




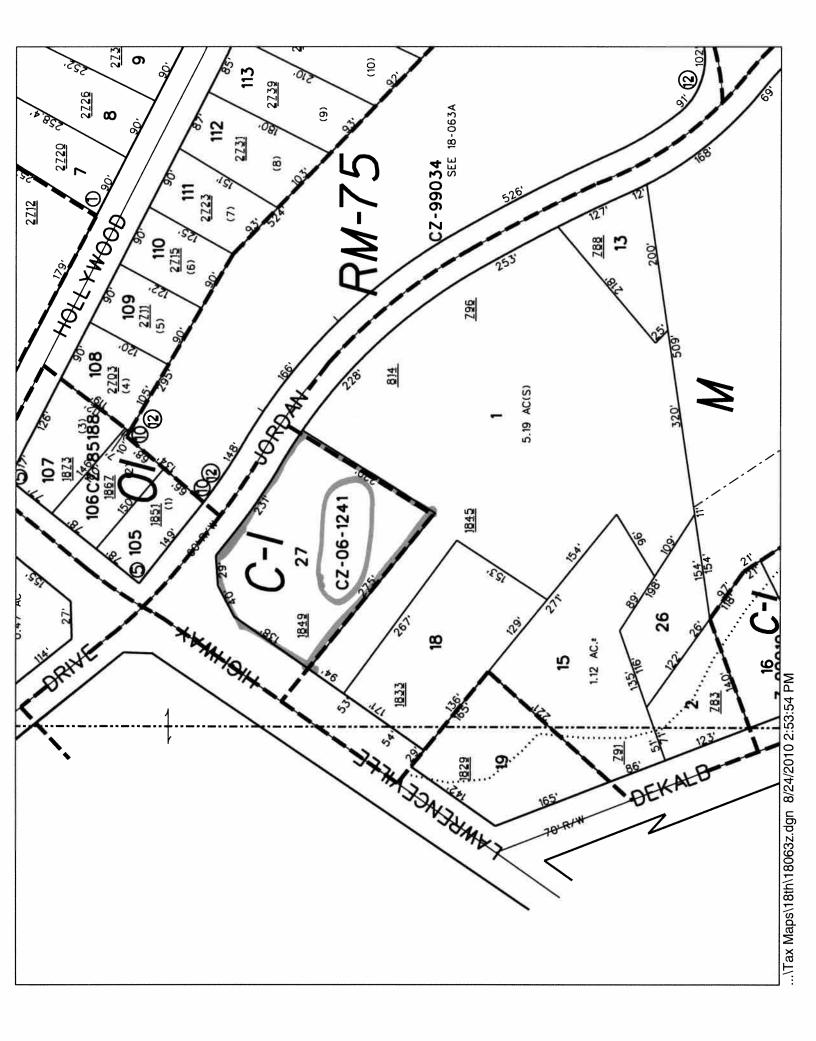


DRAWING TITLE: LIGHTING PLAN	PROJECT NAME: MODWASH 1849 LAWRENCEVILLE HWY, DECATUR, GEORGIA	CLIENT: HUTTON 736 CHERRY STREET, CHATTANOOGA, TENNESSEE 37402
PROJECT NO.	:	proj. mgr.: LW

	LW	
DATE:	DRWN. BY:	
06.07.22	LW	
SCALE:	CHKD. BY:	
AS NOTED	LW	
DRAWING SERIES:		
LIGHTING		
SHEET NO.		
C-5.0		



DATE



#### **DEKALB COUNTY**

#### **BOARD OF COMMISSIONERS**

HEARING TYPE PUBLIC HEARING ZONING AGENDA / MINUTES MEETING DATE: June 27, 2006 ITEM NO.

ACTION TYPE ORDINANCE

SUBJECT: Rezone – Chung C. Chang

#### COMMISSION DISTRICTS: 4 & 6

DEPARTMENT: Planning	PUBLIC HEARING: ✓ YES □ NO
ATTACHMENT: ✓ YES □ No	INFORMATION Patrick Ejike/Kevin Hunter CONTACT:
PAGES: 19	PHONE NUMBER: (404) 371-2155

Deferred from 5/23/06 for a public hearing.

### PURPOSE: 7 06 1241

#### Z-06-1241

Application of Chung C. Chang to rezone property from M to C-1. The property is located on the southeast corner of Lawrenceville Highway and Jordan Lane. The property has approximately 178 feet of frontage on Lawrenceville Highway and approximately 260 feet of frontage on Jordan Lane and contains 1.27 acres.

Subject Property: 18-063

**RECOMMENDATION(S):** 

#### **PLANNNG DEPARTMENT**:

APPROVAL. Based on the submitted information as well as field investigation of the project site, it appears that the

proposed zoning amendment meets the minimum requirements of the zoning ordinance for approval of the zoning proposal. It should be noted that the submitted site plan depicts building setbacks that do not meet building requirements of the zoning ordinance. Therefore, approval cannot be conditioned on the submitted site plan. In any event, it is the recommendation of the Planning and Development Department that this application be "Approved".

PLANNING COMMISSION: Denial.

COMMUNITY COUNCIL: Other (No Quorum)

Page 2

### FOR USE BY COMMISSION OFFICE/CLERK ONLY

### ACTION: H21

MOTION was made by Commissioner Gannon, seconded by Commissioner Ellis, and passed 5-0-0-1, to approve with conditions and site plan submitted by Commissioner Gannon for the record, the rezoning application of Chung C. Chang. Commissioner Johnson was out of the room and not voting.

JUN 2 7 2095 ADOPTED:	CERTIFIED:, JUN 2 7 2006			
Burrel Tel	An In			
PRESIDING OFFICER DEKALB COUNTY BOARD OF COMMISSIONERS	CLERK, 5 DEKALB COUNTY BOARD OF COMMISSIONERS			
FOR USE BY CHIEF EXECUTIVE OFFICER ONLY				
Vana Opin	ETOED:			
	CHIEF EXECUTIVE OFFICER DEKALB COUNTY			
VETO STATEMENT ATTACHED:				


#### MINUTES:

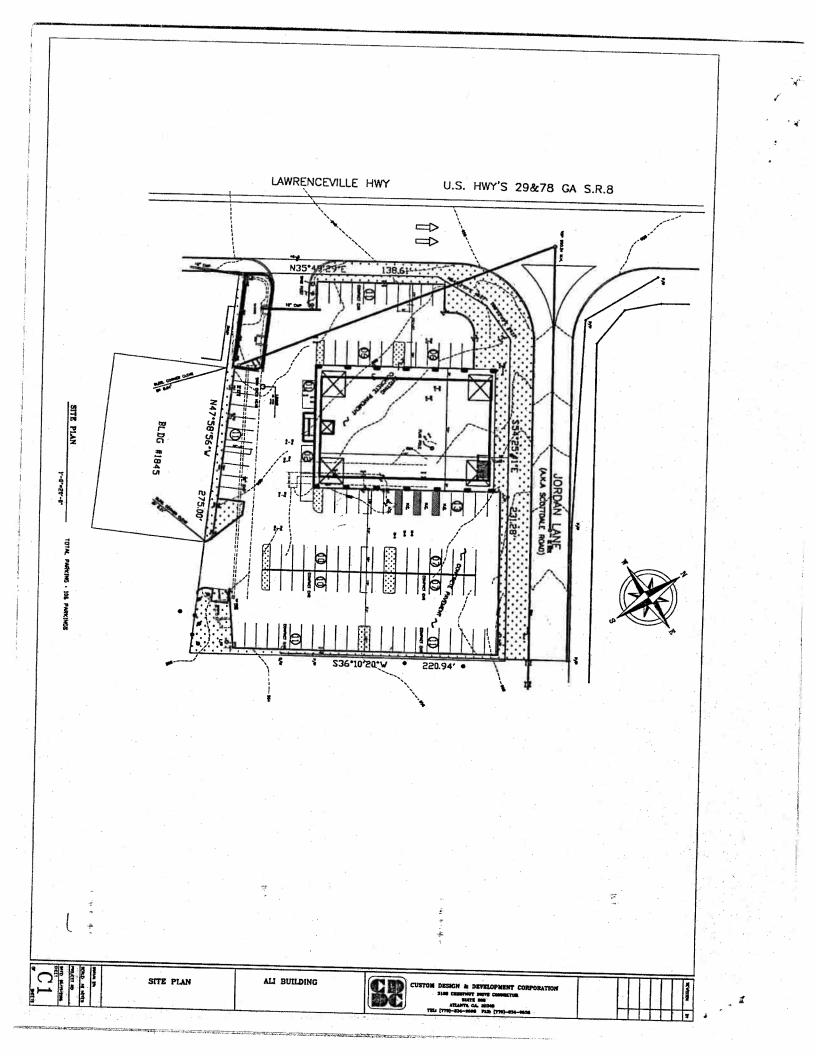
Charles Chang, 11020 Black Brook Drive, Duluth, Ga. 30097 and Wanda Moore, 23 Hampton Street, McDonough, Ga. 30252, spoke in support of the application.

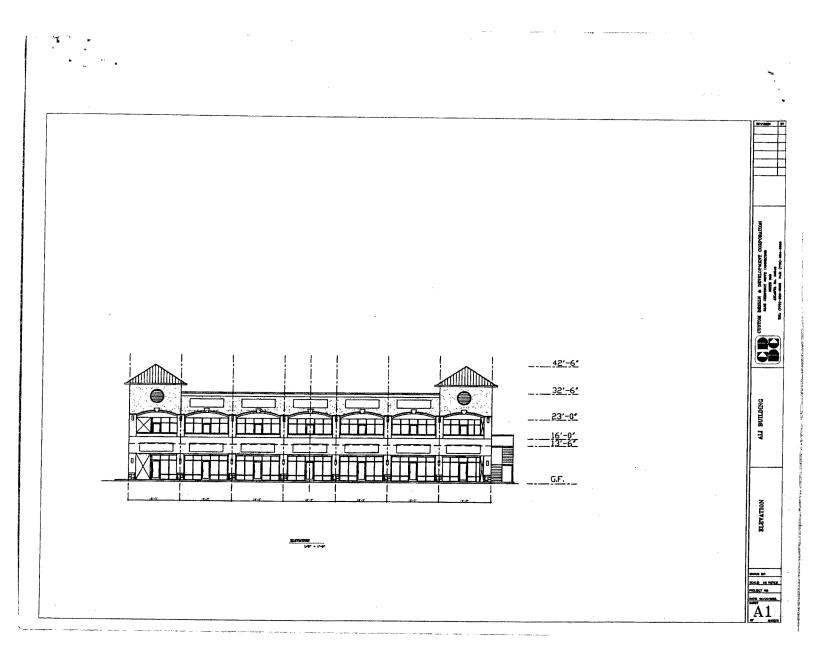
No one spoke in opposition of the application.

	FOR	AGAINST	ABSTAIN	ABSENT
DISTRICT 1 - ELAINE BOYER	Х			
DISTRICT 2 - GALE WALLDORFF	X			·····
DISTRICT 3 - LARRY JOHNSON				X
DISTRICT 4 – BURRELL ELLIS	X			
DISTRICT 6 – KATHIE GANNON	X			
DISTRICT 7 – CONNIE STOKES	X			

Z-06-1241 Chang/Ali  $M \rightarrow C1$ District 4 – 6 To: MR. Chara TEM NO. #-21 6 1271 01 **Approve with conditions:** LERK'S OFFICE the the 1. Conditioned to office and retail uses only. 2. No drive-thru restaurants or liquor/package stores. 3. Building to be set back in line with adjacent property 4. Parking lot to include as many trees as code allows. Public Leaning M. 10:30 Public Leaning M. 10:30 Mart about que plan Alant you ge Q1 5. Use existing curb cut on Lawrenceville Highway for ingress and egress and close access on Jordan Lane. MR Chang These are the condition proposed for Mr Alip regoning from M to C-1 on the morning of June 27\* Please me Know if questions Commission









404.371.2155 (o) 404.371.4556 (f) DeKalbCountyGa.gov Clark Harrison Building 330 W. Ponce de Leon Ave Decatur, GA 30030

DEPARTMENT OF PLANNING & SUSTAINABILITY

#### DISCLOSURE OF CAMPAIGN CONTRIBUTION

In accordance with the Conflict of Interest in Zoning Act, OCGA Chapter 36-67A, the following questions <u>must</u> be answered.

Have you, the applicant, made \$250.00 or more in campaign contribution to a local government official within two years immediately preceding the filling of this application?

Yes\_\_\_\_No\_\_X\*

If the answer is yes, you must file a disclosure report with the governing authority of DeKalb County showing:

- The name and official position of the local government official to whom the campaign contribution was made.
- 2. The dollar amount and description of each campaign contribution made during the two years immediately preceding the filing of this application and the date of each such contribution.

The disclosure must be filed within 10 days after the application is first filed and must be submitted to the C.E.O. <u>and</u> to the Board of Commissioners of DeKalb County, 1300 Commerce Drive, Decatur, GA 30030.

Notary

ED

ModWash, LLC

By:

Check one: Owner\_\_\_\_\_ Agent\_ X

Expiration Date/ Seal

\*Notary seal not needed if answer is "no".

Signature of Applicant /Date



404.371.2155 (o) 404.371.4556 (f) DeKalbCountyGa.gov Clark Harrison Building 330 W. Ponce de Leon Ave Decatur, GA 30030

DEPARTMENT OF PLANNING & SUSTAINABILITY

### DISCLOSURE OF CAMPAIGN CONTRIBUTION

In accordance with the Conflict of Interest in Zoning Act, OCGA Chapter 36-67A, the following questions <u>must</u> be answered.

Have you, the applicant, made \$250.00 or more in campaign contribution to a local government official within two years immediately preceding the filling of this application?

Yes NOF

If the answer is yes, you must file a disclosure report with the governing authority of DeKalb County showing:

- 1. The name and official position of the local government official to whom the campaign contribution was made.
- 2. The dollar amount and description of each campaign contribution made during the two years immediately preceding the filing of this application and the date of each such contribution.

The disclosure must be filed within 10 days after the application is first filed and must be submitted to the C.E.O. and to the Board of Commissioners of DeKalb County, 1300 Commerce Drive, Decatur, GA 30030.

llengh Expiration Date/ Seal

Karimshah-Inc By:

Signature of Applicant /Date

Check one: Owner\_X Agent

\*Notary seal not needed if answer is "no".



Clark Harrison Building 330 W. Ponce de Leon Ave Decatur, GA 30030

**DEPARTMENT OF PLANNING & SUSTAINABILITY** 

### DISCLOSURE OF CAMPAIGN CONTRIBUTION

In accordance with the Conflict of Interest in Zoning Act, OCGA Chapter 36-67A, the following questions <u>must</u> be answered.


Have you, the applicant, made \$250.00 or more in campaign contribution to a local government official within two years immediately preceding the filling of this application?

Yes No

If the answer is yes, you must file a disclosure report with the governing authority of DeKalb County showing:

- 1. The name and official position of the local government official to whom the campaign contribution was made.
- 2. The dollar amount and description of each campaign contribution made during the two years immediately preceding the filing of this application and the date of each such contribution.

The disclosure must be filed within 10 days after the application is first filed and must be submitted to the C.E.O. <u>and</u> to the Board of Commissioners of DeKalb County, 1300 Commerce Drive, Decatur, GA 30030.



Signature of Applicant /Date

Check one: Owner\_\_\_\_\_ Agent\_\_X

Expiration Date/ Sea

\*Notary seal not needed if answer is "no".

### Campaign Contribution Disclosure Statements Last Updated 6/17/2022

### **CAMPAIGN CONTRIBUTIONS DISCLOSURE STATEMENT**

Pursuant to the provisions of 36 O.C.G.A. 67(A), please find below a list of those contributions made by Michèle L Battle or Battle Law, P.C. in the past two years, aggregating \$250.00 or more, to local government officials who will consider this application.

NAME OF GOV'T OFFICIAL	OFFICIAL POSITION	AMOUNT OF CONTRIBUTION
Ted Terry	Commissioner	\$500
Mereda Davis Johnson	Commissioner	\$250
Lorraine Cochran-Johnson	Commissioner	\$750

B Printed Name Michele L Battle

# ModWash CarWash

# PINE TOWNSHIP WEXFORD, PA



SNOW RANGE

8″ x 4"x 16″ CMU INTERGRAL COLORED OYSTER RANGE

F

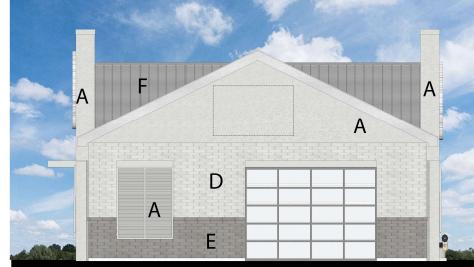
METAL ROOFING PREWEATHEERED GALVALUME

S

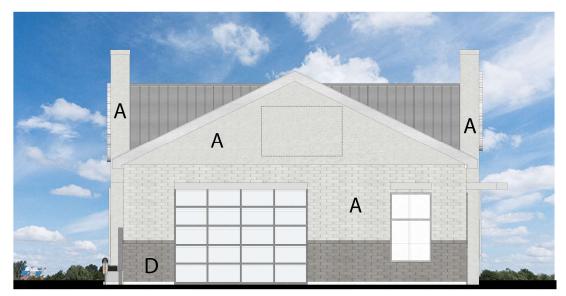
1111 CAMBRIDGE SQUARE, SUITE C ALPHARETTA, GEORGIA 30009 PHONE: (678) 395-4920







EXIT ELEVATION





TUNNEL ELEVATION



VACUUM ELEVATION

### **ENTRY ELEVATION**



### **STATEMENT OF INTENT**

and

Other Material Required by DeKalb County Zoning Ordinance For A Special Land Use Permit for a Drive-Thru Facility

of

### MODWASH, LLC. c/o Battle Law, P.C.

for

+/-1.26 Acres of Land Being 1849 Lawrenceville Highway DeKalb County, Georgia and Parcel Nos. 18 063 03 027

Submitted for Applicant by:

Michèle L. Battle, Esq. Battle Law, P.C. Habersham at Northlake, Building J, Suite 100 Tucker, Georgia 300384 (404) 601-7616 Phone (404) 745-0045 Facsimile <u>mlb@battlelawpc.com</u>

3562 Habersham at Northlake • Building J, Suite 100 • Tucker, Georgia 30084 • Ph: 404.601.7616



ModWash, LLC. (the "Applicant") is seeking to develop on +/- 1.26 of land being Tax Parcel No. 18 063 03 027 having frontage on 1849 Lawrenceville Highway (the "Subject Property") with a luxury drive-thru car wash facility. The Applicant is seeking a Special Land Use Permit for the Subject Property to allow for the Drive-Thru Facility.

This document serves as a statement of intent, analysis of the criteria under the DeKalb County Zoning Ordinance and contains notice of constitutional allegations as a reservation of the Applicant's rights.

### II. SPECIAL LAND USE PERMIT CRITERIA

A. Adequacy of the size of the site for use contemplated and whether or not adequate land area is available for the proposed use including provision of all required yards, open space, off-street parking, transitional buffer zones, and all other applicable requirements of the zoning district in which the use is proposed to be located.

The size of the site is adequate for the contemplated use and for the inclusion of all required yards, open space, off-street parking, and all other applicable requirements of the zoning district in which the use is proposed to be located. The site plan submitted with this application satisfies all zoning requirements under the existing C-1 zoning district and comfortably fits the proposed drive-thru car wash along with the required off-street parking, landscape strips and plantings. Therefore, the size of the site is adequate for the contemplated use.

B. Compatibility of the proposed use with adjacent properties and land use and other properties and land uses in the district, and whether the proposed use will create adverse impacts upon any adjoining land use by reason of traffic volume/congestion, noise, smoke, odor, dust, or vibration generated by the proposed use.

The zoning proposal will permit a use that is suitable in view of the use and development of adjacent and nearby properties. The Subject Property is immediately abutted by properties zoned for commercial and industrial uses. So, the nearest neighbors to the Subject Property will be used for similar uses. Across Jordan Lane, there are some residential uses. The community members have indicated that luxury express car wash may be a use they can support so long as there is a suitable lighting package that does not shine light across the street onto their homes, that the ingress/egress onto Jordan Lane be closed, and that the operation wraps up at a reasonable hour so as not to disturb them late into the evening. The Applicant has agreed to these stipulations and has agreed to plant trees between the proposed car wash and the residential uses in the landscape strip. The trees would serve to screen the use from the residential use. Therefore, the zoning proposal will permit a use that is suitable in view of the adjacent and nearby properties.

The proposed use will not create adverse impacts upon any adjoining land use by reason of noise, smoke, odor, dust, or vibration generated by the proposed use.



## *C. Adequacy of public services, public or private facilities, public or private streets (including consideration of traffic- carrying capacity), and utilities to serve the use contemplated.*

The zoning proposal will not result in a use which will or could cause excessive or burdensome use of existing streets, transportation facilities, utilities, or schools. With proper conditions that limit the use to the proposed car wash, there will be no need to worry about any other commercial uses coming to this site. Any change in the use would require a Major Modification and public hearing process like the one the Applicant is currently applying for. This would allow the County and community members oversight in determining whether any other use is welcome on the Subject Property.

Additionally, the proposed use will not cause excessive use of existing streets, transportation facilities, utilities, or schools. The Subject Property fronts on Lawrenceville Highway, which is classified as a Major Arterial street. It is certainly capable of handling any trips generated by this use. Additionally, there will be no impact on schools or transportation facilities. Lastly, the Applicant uses technology to capture as much used water as possible for reuse in washing vehicles. The goal is to use as little water as possible while operating the car wash. This minimizes the impact on water utilities. Therefore, the zoning proposal will not result in a use which will or could cause excessive or burdensome use of existing streets, transportation facilities, utilities, or schools.

D. Adequacy of the public street on which the use is proposed to be located and whether there is sufficient traffic carrying capacity for the use proposed so as not to unduly increase traffic and create congestion in the area.

The public street on which this use is proposed to be located is adequate to support the proposed use. Lawrenceville Highway is a Major Arterial Street, capable of carrying large amounts of traffic. The proposed car wash will not overwhelm traffic on Lawrenceville Highway

Additionally, the proposed use includes closing the currently open driveway that fronts on Jordan Lane. This will prevent traffic cutting through the proposed use and exiting onto Jordan Lane. The Community made very clear that this must be a part of the development, and the Applicant has obliged. Therefore, the public street on which this use is proposed to be located is adequate to support the proposed use.

*E.* Adequacy of ingress and egress to the subject property and to all proposed buildings, structures and uses thereon with particular reference to pedestrian and automotive safety and convenience, traffic flow and control and access in the event of fire or other emergency.

There is adequate ingress and egress to the Subject Property and to all proposed buildings, structures, and uses thereon. The proposed use shows an ingress/egress point off of Lawrenceville Highway and proposes closing the access on Jordan Lane. The Subject Property was once the subject of a prior zoning case which placed a condition on the rezoning of the



Subject Property that instructed the owner to close the access onto Jordan Lane. This was never done, and the Community has made clear that they want the access onto Jordan Lane closed. The Applicant can maintain adequate ingress/egress onto the Subject Property via Lawrenceville Highway while still accommodating the wishes of the Community. Therefore, there is adequate ingress and egress to the Subject Property and to all proposed buildings, structures, and uses thereon.

*F.* Whether the proposed use will create adverse impacts upon any adjoining land use by reason of the manner and hours of operation of the proposed use.

The proposed use will not create adverse impacts upon any adjoining land use by reason of the hours of operation of the proposed use. While meeting with the Community, the Applicant heard concerns about the hours of operation and how they might affect the residential uses across Jordan Lane. The Applicant expressed to the Community that the proposed use would he There are no other adjoining land uses that would be affected by the proposed use due to hours of operation. Therefore, the proposed use will not create adverse impacts upon any adjoining land use by reason of the hours of operation of the proposed use.

*G.* Whether the proposed use is otherwise consistent with the requirements of the zoning district classification in which the use is proposed to be located.

The proposed use is otherwise consistent with the requirements of the zoning district classification in which the use is proposed to be located.

*H.* Whether the proposed use is consistent with the policies of the comprehensive plan.

The proposed use is consistent with the policies of the comprehensive plan.

*I.* Whether there is adequate provision of refuse and service areas.

There is adequate provision of refuse and service areas.

*J.* Whether the length of time for which the special land use permit is granted should be limited in duration.

The length of time for which the Special Land Use Permit is granted should not be limited in duration. Limiting the time for which the special land use permit is granted would limit the duration of time the proposed business could operate legally. A time limit placed on a Special Land Use Permit that permits a business that intends to operate in the future indefinitely only creates the opportunity for the future business to become a non-conforming use. Therefore, the length of time for which the Special Land Use Permit is granted should not be limited in duration.



K. Whether the size, scale and massing of proposed buildings are appropriate in relation to the size of the subject property and in relation to the size, scale and massing of the adjacent and nearby lots and buildings, and whether the proposed use will create a shadow impact on any adjoining lot or building, as a result of the proposed building height.

The size, scale, and massing of proposed buildings are appropriate in relation to the size of the Subject Property and in relation to the size, scale, and massing of adjacent and nearby lots and buildings. The only proposed building on the Subject Property is the proposed luxury drive-thru car wash facility. Vacuum structures will also be a part of the proposed development, but there is plenty of space to allow for the building and vacuum structures. Therefore, the size, scale, and massing of proposed buildings are appropriate in relation to the size of the subject property and in relation to the size of the subject Property and in relation to the size, scale, and massing of adjacent and nearby lots and buildings.

L. Whether the proposed plan will adversely affect historic buildings, sites, districts, or archaeological resources.

The proposed use will not adversely affect historic buildings, sites, districts, or archaeological resources. The Subject Property is not located in a historic district, nor on a historic site and is currently vacant, so has no historic buildings on it. There are no historic buildings nearby either. Therefore, the proposed use will not adversely affect historic buildings, sites, districts, or archaeological resources.

*M.* Whether the proposed use satisfies the requirements contained within the Supplemental Regulations for such special land use permit.

The proposed use satisfies the requirements contained within he supplemental regulations for the applied-for Special Land Use Permit.

*N.* Whether the proposed use would be consistent with the needs of the neighborhood or the community as a whole, be compatible with the neighborhood, and would not be in conflict with the overall objectives of the comprehensive plan.

The proposed use will be consistent with the needs of the neighborhood or community as a whole, be compatible with the neighborhood, and would not be in conflict with the overall objective of the comprehensive plan. The Applicant does not propose to amend the comprehensive land use plan or rezone the Subject Property. Rather, the Applicant only needs to change a condition on the Subject Property as a result of a prior rezoning case (application submitted separately) and apply for this Special Land Use Permit. Thus, the proposed use is in line with the plan for this property. Therefore, the proposed use will be consistent with the needs of the neighborhood or community as a whole, be compatible with the neighborhood, and would not be in conflict with the overall objective of the comprehensive plan.

### III. CONCLUSION

3562 Habersham at Northlake • Building J, Suite 100 • Tucker, Georgia 30084 • Ph: 404.601.7616



For the foregoing reasons, the Applicant hereby requests that the application for a Special Land Use Permit to allow for a Drive-Thru Facility be approved. The Applicant welcomes any questions and feedback from the planning staff.

### IV. NOTICE OF CONSTITUTIONAL ALLEGATIONS AND PRESERVATION OF CONTITUTIONAL RIGHTS

The portions of the DeKalb County Zoning Ordinance, facially and as applied to the Subject Property, which restrict or classify or may restrict or classify the Subject Property so as to prohibit its development as proposed by the Applicant are or would be unconstitutional in that they would destroy the Applicant's property rights without first paying fair, adequate and just compensation for such rights, in violation of the Fifth Amendment and Fourteenth Amendment of the Constitution of the United States and Article I, Section I, Paragraph I of the Constitution of the State of Georgia of 1983, Article I, Section III, Paragraph I of the Constitution of the State of Georgia of 1983, and would be in violation of the Commerce Clause, Article I, Section 8, Clause 3 of the Constitution of the United States.

The application of the DeKalb County Zoning Ordinance to the Subject Property which restricts its use to any classification other than that proposed by the Applicant is unconstitutional, illegal, null and void, constituting a taking of Applicant's Property in violation of the Just Compensation Clause of the Fifth Amendment to the Constitution of the United States, Article I, Section I, Paragraph I, and Article I, Section III, Paragraph I of the Constitution of the State of Georgia of 1983, and the Equal Protection and Due Process Clauses of the Fourteenth Amendment to the Constitution of the United States denying the Applicant an economically viable use of its land while not substantially advancing legitimate state interests.

A denial of this Application would constitute an arbitrary irrational abuse of discretion and unreasonable use of the zoning power because they bear no substantial relationship to the public health, safety, morality or general welfare of the public and substantially harm the Applicant in violation of the due process and equal protection rights guaranteed by the Fifth Amendment and Fourteenth Amendment of the Constitution of the United States, and Article I, Section I, Paragraph I and Article I, Section III, Paragraph 1 of the Constitution of the State of Georgia.

A refusal by the DeKalb County Board of Commissioners to amend the land use and/or rezone the Subject Property to the classification as requested by the Applicant, or to grant the requested Special Land Use Permit, would be unconstitutional and discriminate in an arbitrary, capricious and unreasonable manner between the Applicant and owners of similarly situated property in violation of Article I, Section I, Paragraph II of the Constitution of the State of Georgia of 1983 and the Equal Protection Clause of the Fourteenth Amendment to the Constitution of the United States. Any Special Land Use Permit applied to the Property subject to conditions which are different from the conditions requested by the Applicant's utilization of the property, would also constitute an arbitrary, capricious and discriminatory act in zoning the Subject Property to an unconstitutional classification and would likewise violate each of the provisions of the State and Federal Constitutions set forth hereinabove.

3562 Habersham at Northlake • Building J, Suite 100 • Tucker, Georgia 30084 • Ph: 404.601.7616



A refusal to allow the land use amendment and/or Special Land Use Permit in questions would be unjustified from a fact-based standpoint and instead would result only from constituent opposition, which would be an unlawful delegation of authority in violation of Article IX, Section II, Paragraph IV of the Georgia Constitution.

A refusal to allow the land use amendment and/or Special Land Use Permit in question would be invalid inasmuch as it would be denied pursuant to an ordinance which is not in compliance with the Zoning Procedures Law, O.C.G.A Section 36-66/1 et seq., due to the manner in which the Ordinance as a whole and its map(s) have been adopted.

The existing land use designation and/or zoning classification on the Subject Property is unconstitutional as it applies to the Subject Property. This notice is being given to comply with the provisions of O.C.G.A. Section 36-11-1 to afford the County an opportunity to revise the Property to a constitutional classification. If action is not taken by the County to rectify this unconstitutional land use designation and/or zoning classification within a reasonable time, the Applicant is hereby placing the County on notice that it may elect to file a claim in the Superior Court of Fulton County demanding just and adequate compensation under Georgia law for the taking of the Subject Property, diminution of value of the Subject Property, attorney's fees and other damages arising out of the unlawful deprivation of the Applicant's property rights.

Michele L. Battle, Esq. Attorney for the Applicant