DeKalb County

DeKalb County Department of Planning & Sustainability

330 Ponce De Leon Avenue, Suite 300 Decatur, GA 30030

(404) 371-2155 / www.dekalbcountyga.gov/planning

Planning Commission Hearing Date: January 5, 2022 Board of Commissioners Hearing Date: January 26, 2022

STAFF ANALYSIS

Case No.:	CZ-22-1245934	Agenda #: D6
Location/Address:	The southeast quadrant of Lawrenceville Highway and Jordan Lane, approximately 415feet north of DeKalb Industrial Way at 1849 Lawrenceville Highway in Decatur, Georgia.	Commission District: 4 Super District: 6
Parcel ID(s):	18 063 03 027	
Request:	To modify zoning conditions to remove condition #1 pursuant to CZ-06-1241 restricting the use of the property to office and retail uses to allow a drive-through car wash in the C-1 (Local Commercial) zoning district.	
Property Owner(s):	Karimshah Inc, Sadruddin Ashiq Ali	
Applicant/Agent:	ModWash LLC c/o Battle Law P.C.	
Acreage:	1.28	
Surrounding Properties:	: Surrounding properties include an auto-broker and multi-family apartments across Jordan Lane to the north; single-family detached homes to the northwest across Lawrenceville Highway; wholesale and medical office uses to the south; a parking lot and a vacant property to the east; and retail and restaurant uses to the west across Lawrenceville Highway.	
Comprehensive Plan:	Town Center (TC) Consistent	Inconsistent X
STAFF RECOMMENDATION: DENIAL		

The applicant is requesting to modify the current zoning conditions which restrict the use to retail and office to allow a drive-through car wash facility. The request was deferred from the November agenda cycle (the Planning Commission recommended Denial of this case at their November public hearing). No new information has been submitted.

The site is located within a Town Center (TC) Character Area designated by the DeKalb County 2035 Comprehensive Plan. Moreover, the subject property is included in the Medline LCI Plan study area, but it doesn't provide a definitive recommendation regarding use of the site. A drive-through car wash does not meet the intent and vision of the TC Character Area calling for a pedestrian community focus within a high density mix of residential, office, and commercial uses. Additionally, the proposed auto-oriented drive-through is not consistent with the following policies and strategies of the TC Character Area of the 2035 Comprehensive Plan: 1. Promote new and redevelopment at or near activity centers as a means of reducing vehicle miles traveled (VMT) (TC Land Use "VMT" Policy, page 94); and 2. Design shall be pedestrian oriented with walkable connections between different uses (site plan shows one row of parking in front of the building (TC Land Use "Pedestrian Oriented Design" Policy, page 94). The LCI Plan does not provide exclusions to provide for pedestrian community uses based on where the use is located in the study area. Regardless of existing and proposed residential densities in the TC Character Area, the goal of TC is to have residents walk more than drive. Since the proposed drive-through land use is inherently inconsistent with the pedestrian community intent of the TC Character Area, additional landscaping or site enhancements will not change this issue. Additionally, more information is needed to verify compliance with stormwater management as the conceptual plan does not indicate location of stormwater facilities (see attached interdepartmental comments from Land Development Division of Public Works). Therefore, it is the recommendation of the Planning and Sustainability Department that the modification request to allow a drive-through car wash on the subject site be, respectfully, "Denied".





May 4, 2022

Site: ModWash

Wash Info: NCS (Tunnel)

Subject: Water Usage Information

To Whom It May Concern:

The PurWater Recovery System has been engineered and designed specifically with the Professional Car Wash Operator in mind and incorporates the same innovative, cutting edge technology the industry has come to expect from PurClean. Modular in design, the PurWater System platform provides a simplified approach that allows the system to be easily adapted to meet the needs and requirements of the targeted wash facility and eliminates the confusion typically associated with water recovery.

NCS- Tunnel

It is a commonly used number that you will lose 6 gallons to evaporation and carry out. Using 38.9 gallons total (reclaim, RO, RO reject and freshwater) per vehicle will put you at 75.99% reclaim which should be a good balance of wash quality and conservation. With your chemical applications and final rinse applications at 13.9 gallons per vehicle, all your undercarriage, and all cloth applications running on reclaimed water you will be at 7.9 gallons per vehicle going to sewer.

Water Use Per Vehicle

- evaporation and carry out 6 gallons
- chemical application and final rinse (RO, RO reject and freshwater) 13.9 gallons
- undercarriage and wash applications running on reclaim water 25 gallons
- at maximum going to sewer 7.9 gallons of reclaim water

Summary

- Total of 38.9 gallons of water used per vehicle
- 13.9 gallons of RO, RO reject and freshwater for chemistry
- 25 gallons of water for the wash / recycle
- 6 gallons of water lost to evaporation and carry out
- 7.9 gallons going to the sewer calculates to 80.28% reclaim

Total Gallons to Sewer Daily (estimated at 500 cars per day count)

7.9 gallons per vehicle going to sewer (estimated 1000 cars per day) total to sewer per day 3,950 gallons

Total Gallons Freshwater, RO & Reject used (estimated at 500 cars per day count)

■ 13.9 gallons per vehicle which includes freshwater, RO & RO Reject (estimated 1000 cars per day) total freshwater used per day is 6,950 gallons

Best Regards,

Steven Samudio Technical Sales Manager

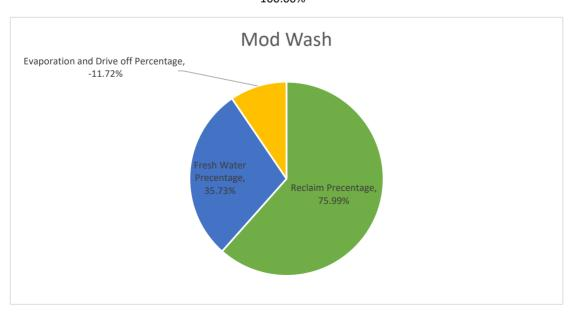
Steven Samudio

PurClean

Mod Wash

Application	Gallons Used	Fresh/Reclaim
FOAMING APPLICATOR ARCH	1.5	Fresh
FOAMY CTA #1	0.3	Fresh
FOAMY CTA #2	0.3	Fresh
TOTAL BATH	0.6	Fresh
WRAP FOAMER #1	1	Fresh
WRAP AROUND WATER #1	4	Reclaim
TRIPLE POLISH	0.45	Fresh
MITTER #1	1.33	Reclaim
WRAP FOAMER #2	1	Fresh
WRAP AROUND WATER #2	4	Reclaim
TOTAL SHINE	0.2	Fresh
SFB21	1.33	Reclaim
UNDERCARRIAGE	1	Reclaim
OMNI TOP	6.67	Reclaim
OMNI SIDES	6.67	Reclaim
HOT WAX	0.9	Fresh
807 MITTER	1.33	Fresh
SFB28	1.33	Fresh
WATERFALL	0.53	Fresh
TOTAL SEAL	0.6	Fresh
LP MIRROR RINSE	1	Fresh
DRYING AGENT	1.33	Fresh
SEALER WAX	0.2	Fresh
FINAL RINSE	1.33	Fresh

	Total	38.9
Evaporation and Drive Off Gallons		-6.0
Fresh Water Usage Gallons		13.90
Reclaim Water Usage Gallons		25.0
Reclaim Precentage		75.99%
Fresh Water Precentage		35.73%
Evaporation and Drive off Percentage		-11.72%
		100.00%







June 18, 2018

Reclaim Effluent Quality Estimate for PurWater Reclaim Systems

Vehicles will attract contaminants predicated on the region of the country, and the roads traveled. These contaminants will consist of soil, road film, tree sap, bird droppings, pollen, insects, oil, and greases. Depending on if the region has snow and ice, then whatever will stick in the snow and ice will also stick to the vehicle. Snow and ice removal materials, which include but are not limited to sand, salt, liquid magnesium chloride which is often applied with a molasses to help it adhere to the road can and will stick to your vehicle as well. All of these contaminants will wash from the vehicle and will end up in the water reclamation tanking system.

The PurWater Reclaim System consists of two primary components ... the underground reclaim tank(s) and the above ground PurWater unit. The below ground tanks are normally supplied by a local concrete vault vendor, with their capacity and lay-out per PurWater specifications. The primary purpose of the reclaim system is to provide quality water to the wash so that the water can be re-used within the wash and still provide a clean car. The re-use of the water allows the operator to minimize the amount of incoming fresh water to the wash and the amount that is discharged from the wash. The reclaim system is not designed to meet a specific effluent quality of the discharge, although in many cases the water discharged from the system goes directly to sewer or a leach field.

As the primary purpose of the PurWater Reclaim System is to provide quality water for re-use within the wash, the system is designed to separate settleable solids (typically sand, grit) and free oils from the water going to the wash. These solids and oils can affect the wash quality, and increase the maintenance on wash pumps, piping, and nozzles. The large settleable solids (60-70 micron and larger) are settled within the underground tanks prior to entering the above ground PurWater unit. The PurWater unit uses high efficiency cyclones to remove down to 5 micron settleable solids prior to the wash. The solids-laden water from the PurWater unit is re-introduced into the reclaim water at the front end of the underground tanks, where some solids settle and some continue with the water phase to be retreated or go out with the effluent. The free oils (60-70 micron and larger) float to the surface within the underground tanks and are trapped within the tanks. Accumulated settleable solids and free oils are periodically (normally every 3-6 months) removed from the reclaim system by pumping out the underground tanks and replacing with fresh water.

Some amount of water is continuously discharged from the reclaim system in order to satisfy the water balance for the wash. The volume of discharge is dependent on the amount of fresh water used by the wash, less any water that is lost to evaporation and carry-out. Depending upon local municipal requirements, the discharge can be sent directly to sewer or to a leach field, or may require additional treatment before final discharge. As each municipality will have its own discharge requirements, it is important to understand what contaminants the PurWater Reclaim System can and cannot affect.

The PurWater Reclaim system uses two processes to reduce contaminant loading. The first is physical separation using centrifugal force (the cyclones) and gravity settling (the reclaim tanks). Physical separation will directly affect the amount of free oil & grease (FOG) and total suspended solids (TSS) left in the discharge water, and indirectly affect the BOD / COD level as it removes oil & grease. The second process is chemical, oxidation using ozone. Ozone will affect the bacterial count, BOD / COD, total suspended solids (primarily bacterial), and some dissolved oils and chemicals. From field testing and experience, the PurWater Reclaim system has been shown to produce effluent qualities as follows:

CONTINUED NEX PAGE

Total Suspended Solids (TSS): 15-100 ppm Free Oil & Grease (FOG): 10-25 ppm

BOD: 15-50 ppm

TSS, FOG, and BOD are typically the main concerns by municipalities receiving an effluent from a car wash. Given the type of processes used by the PurWater Reclaim system, there is no effect on total dissolved solids (TDS), pH, or temperature. There may also be little to no effect on certain chemicals dissolved in the water, emulsified or dissolved oils, and non-settleable solids.

The above effluent qualities are going to be similar for other types of systems that incorporate physical separation (plate separators, screen / bag filters, media filters, etc.) and chemical oxidation. Biological processes, when operating properly, may produce lower TSS, FOG, and BOD levels than the above, but still will not affect dissolved minerals and some dissolved chemicals in the water.

The above effluent quality estimates are based on normal contaminant loadings seen by car washes. The estimates are not a guarantee of performance. The estimated discharge quality from the PurWater Reclaim System may or may not be acceptable for direct discharge to sewer or a leach field. Local authorities and municipalities should be consulted to determine whether additional treatment is required to meet discharge permits.

If you have any questions or comments on the above, please contact our Sacramento office.

Sincerely,

Teresa Borchard

Director of Technical Sales and Project Management

New Wave Industries PurClean / PurWater

Teresa Borchard





PurWater Reclaim System Design

The PurWater Reclaim System consists of two primary components the underground reclaim tank(s) and the above ground PurWater unit. The below ground tanks are normally supplied by a local concrete vault vendor, with their capacity and lay-out per PurWater specifications. (See attached drawing.) The primary purpose of the reclaim system is to provide quality water to the wash so that the water can be re-used within the wash and still provide a clean car. The re-use of the water allows the operator to minimize the amount of incoming fresh water to the wash and the amount that is discharged from the wash. The reclaim system is not designed to meet a specific effluent quality of the discharge, although in many cases the water discharged from the system goes directly to sewer or a leach field.

As the primary purpose of the PurWater Reclaim System is to provide quality water for re-use within the wash, the system is designed to separate settleable solids (typically sand, grit) and free hydrocarbons, from fat oil and greases, from the water going to the wash. These solids and hydrocarbons can affect the wash quality, and increase the maintenance on wash pumps, piping, and nozzles. The large settleable solids are settled within the underground tanks prior to entering the above ground PurWater unit. The free hydrocarbons float to the surface within the underground tanks and are trapped within the tanks. Accumulated settleable solids and free hydrocarbons are periodically (normally every 6-12 months) removed from the reclaim system by pumping out the underground tanks and replacing with fresh water. This is a recommendation only; local regulations may require more frequent service.

There are two factors we use in determining the size of the reclaim tanks for use with our PurWater Reclaim Units. The first consideration is the size of solid particle we want to separate within the reclaim tanks and the second consideration is how often we treat the water in the tanks using the continuous recirculation. The following will provide details on both of these factors:

Particle Removal: In the reclaim tank system, we are typically looking to remove solid particles between 60 – 75 microns in size. This ensures large particles are not going through the PurWater unit, which can cause excessive wear and / or plugging. Also, the size of the tanks needed for this removal allows for a relatively large volume for a sludge layer to build so that tanks do not need frequent clean-out. Particle size removal is determined by Stoke's Law:

 $V (R/S) = (g \times (Rho1 - Rho2) \times D^2) / 18 Nu$

Where

V (R/S) = Rise or Settling Velocity of a Particle (cm / sec) g = Acceleration by Gravity (cm / sec^2) Rho1 = Density of Medium (g / cm^3) Rho2 = Density of Particle (g / cm^3) D = Particle Diameter (cm) Nu = Viscosity of Medium (g / cm / sec)

We assume a water temperature of 68 DegF, which provides a water density of 1.0 g / cm^3 and a viscosity of 1 cp (0.01 g / cm / sec). The solids density we use is 1.2 g / cm^3, which is typically the lighter solids (silt) found in car washes. The acceleration of gravity is 980 cm / sec^2 .

For a 60 micron (0.006 cm) particle, the settling velocity is 0.039 cm / sec, or 0.93 in / min. For a 75 micron (0.0075 cm) particle, the settling velocity is 0.061 cm / sec, or 1.45 in / min. We now use these velocities to determine the tank volume.

CONTINUED NEXT PAGE

We typically recommend using a tank that is 11 ft long (I.D.) by 5 ft wide (I.D.) with a 4.5 ft water depth. We allow for 1 foot at the bottom to be sludge accumulation, so we assume a solids particle must travel a maximum of 3.5 feet (42 in) to be removed. This leaves us with approximately 1440 gallons per tank of working volume (excluding the sludge layer).

For example, we will assume the maximum flow to the reclaim unit is 90 gpm (our PW300 series). To remove 60 micron particles, it will take a working tank volume of 4065 gallons (90 gpm x 42 in travel distance / 0.93 in per minute settling velocity), or 2.8 tanks (4065 gallons / 1440 gallons per tank of working volume). To remove 75 micron particles, it will take a working tank volume of 2606 gallons, or 1.8 tanks. We typically recommend using three tanks for this flow rate.

Treatment Frequency: One of the functions of the PurWater system is to continuously recirculate water through the reclaim tanks to provide odor control and to keep the water in the tanks from going stagnant. We recommend treating the entire reclaim tank working volume at least 2-3 times per day. On average, the PurWater unit recirculates water at 12 gpm. Using three tanks (per our example above), the entire working volume will be treated every 6 hours (3 tanks x 1440 gallons per tank / 12 gpm), or 4 times per day. This treatment frequency is well within our guidelines.

Some amount of water is continuously discharged from the reclaim system in order to satisfy the water balance for the wash. The volume of discharge is dependent on the amount of fresh water used by the wash, less any water that is lost to evaporation and carry-out. The discharge is sent to a separate, customer supplied wastewater treatment device, or directly to sewer or a leach field. The PurWater Reclaim System does not treat or affect minerals or chemicals dissolved in the water, emulsified or dissolved oils, non-settleable solids, the BOD / COD content, pH, or temperature of the water that is discharged.

The second component of the reclaim system is the above ground treatment system, which further removes solids from the reclaim water so that it is acceptable for the high pressure pumps and nozzles within the wash. The PurWater reclaim unit has a suction pump that brings water up from the reclaim tank to be treated. The pump speed is controlled by a Variable Frequency Drive (VFD) to either continuously recirculate water (low speed) or to provide water to the wash (high speed). Several pump speeds can be programmed into the VFD to meet various or multiple demands. The PurWater unit uses high efficiency cyclones to remove down to 5 micron settleable solids prior to the wash. The cyclones create nearly 1000 G's of centrifugal force to obtain this fine particle separation. The treated (cleaned) water is sent to the wash and / or back to the reclaim tank as part of its continual recirculation mode. The solids-laden water from the PurWater unit is re-introduced into the reclaim water at the front end of the underground tanks, where some solids settle and some continue with the water phase to be re-treated or go out with the effluent.

The above ground reclaim system also has the function of providing odor control for the reclaim water. Reclaim water is a great environment for growing bacteria which can create plugging and odor problems. Typically, anaerobic bacteria (bacteria that grow in the absence of oxygen) will grow beneath the settled solids in the reclaim water tank. This type of bacteria produces hydrogen sulfide which produces an odor similar to rotten eggs. To control this bacterial growth, the PurWater reclaim system continuously recirculates water through the tanks to keep the water moving so that it does not go septic. The PurWater system also incorporates one of three odor control devices to further keep the bacterial growth in check. The first method uses an Air Sparger, which brings in air as the recirculation water passes through it. This puts oxygen in the water stream and helps control the anaerobic bacteria. The second method adds an enzyme into the recirculation water, plus uses the Air Sparger. The enzyme breaks down the dissolved organic material in the water, which takes away the bacteria's food source to keep their population controlled. The third method used is the addition of ozone, which is a powerful disinfectant similar to chlorine. The ozone kills the bacteria to provide a nearly bacteria free water. Also, ozone oxidizes dyes in the water, so it will remove the color created by wash chemicals (i.e. triple foams).

Attached are spec sheets and drawings of typical underground reclaim tanks and PurWater reclaim systems. If you have any questions or comments on the above, please contact our Sacramento office.

Sincerely,

Teresa Borchard
Teresa Borchard

Director of Technical Sales and Project Management

New Wave Industries PurClean/PurWater



DEKALB COUNTY GOVERNMENT PLANNING DEPARTMENT DISTRIBUTION FORM

NOTE: PLEASE RETURN ALL COMMENTS VIA EMAIL OR FAX TO EXPEDITE THE PROCESS TO MICHELLE ALEXANDER mmalexander@dekalbcountyga.gov AND/OR LASONDRA HILL lahill@dekalbcountyga.gov

COMMENTS FORM: PUBLIC WORKS WATER AND SEWER

Case No.:	
Parcel I.D. #: 18-063-03-027	
Address: 1849 Lawrenceville Highway	
Decatur GA 30033	
WATER: 12" DI & 6" AC Size of existing water main: (adequat	re/inadequate)
Distance from property to nearest main: adjacent	1
Size of line required, if inadequate: unknown	
SEWER: South Fork Peachtree Creek Outfall Servicing Project:	
Is sewer adjacent to property: Yes (X) No () If no, distance to neare	st line:
Water Treatment Facility: Atlanta - CM Clayton	🖔 adequate () inadequate
Sewage Capacity; 40 (MGPD)	Current Flow: 36.6 (MGPD)
COMMENTS:	
Will require sewer capacity approval.	

Signature:

DEKALB COUNTY



Board of Health

8/15/2022

To: Ms. Andrea Folgherait, Planning and Ms. LaShonda Hill

From: Ryan Cira, Director

Cc: Alan Gaines, Environmental Health Deputy Director

Re: Rezone Application Review

General Comments:

DeKalb County Health Regulations prohibit use of on-site sewage disposal systems for

- multiple dwellings
- · food service establishments
- hotels and motels
- commercial laundries
- funeral homes
- schools
- · nursing care facilities
- personal care homes with more than six (6) clients
- child or adult day care facilities with more than six (6) clients
- residential facilities containing food service establishments

If proposal will use on-site sewage disposal, please contact the Land Use Section (404) 508-7900.

Any proposal, which will alter wastewater flow to an on-site sewage disposal system, must be reviewed by this office prior to construction.

This office must approve any proposed food service operation or swimming pool prior to starting construction.

Public health recommends the inclusion of sidewalks to continue a preexisting sidewalk network or begin a new sidewalk network. Sidewalks can provide safe and convenient pedestrian access to a community-oriented facility and access to adjacent facilities and neighborhoods.

For a public transportation route, there shall be a 5ft. sidewalk with a buffer between the sidewalk and the road. There shall be enough space next to sidewalk for bus shelter's concrete pad installation.

Since DeKalb County is classified as a Zone 1 radon county, this office recommends the use of radon resistant construction.

DeKalb County Board of Health



Board of Health

DeKalb County Board of Health

404.508.7900 • www.dekalbhealth.net 8/15/2022

N.16 2022-1996 LP-22-1245892 15-220-01-001, 15-220-01-023,15-220-01-024,15-220-01-041

1172 Longshore Drive, Decatur, GA 30032

Amendment

- Please review general comments.

N.17 2022-1997 Z22-1245922 15-220-01-001, 15-220-01-23,15-220-01-024,15-220-01-041

1172 Longshore Drive, Decatur, GA 30032 Amendment

- Please review general comments.

N.18 2022-1988 CZ-22-1245934 18-063-03-027

1849 Lawrenceville Hwy, Decatur, GA 30033 Amendment

- Please review general comments.

Zoning Comments - September 2022

N2. SLUP-22-1245880 - Briarcliff Road is SR 42. GDOT review and approval needed prior to Land Development Permit. (MWilson@dot.ga.gov). The property is within the Druid Hills Historic District. Please see the planner assigned to this district for infrastructure requirements- as the Overlay Districts trump the Zoning Code which trumps the Land Development Code. Briarcliff Road is classified as a minor arterial. Where silent the following minimum infrastructure requirements must be met: Right of way dedication of 40 feet from centerline OR such that all public infrastructure is within county right of way, whichever greater, a 6 foot sidewalk (Zoning Code) with a 4 foot bike lane (Land Development Code) OR a 10 foot shared multiuse path (preferred) located 5 feet from back of curb, Pedestrian Scale Street lighting required (Contact Street Light Engineer, Herman Fowler: hefowler@dekalbcountyga.gov), 11 foot travel lanes with curb and gutter. University Drive is classified as a local residential road. Where silent the following minimum infrastructure requirements must be met: Right of way dedication of 27.5 feet from centerline OR such that all public infrastructure is within county right of way, whichever greater, a 12 foot travel lane from centerline, curb and gutter, a 5 foot sidewalk (Zoning Code) located 5 feet from back of curb, Pedestrian Scale Street lighting required (Contact Street Light Engineer, Herman Fowler: hefowler@dekalbcountyga.gov). Concerned about the entrance and the interior intersection being too close and impacting Briarcliff Road. Traffic Study required to include a traffic signal warrant study at main entrance. Traffic operations at access point on University Drive will also need to be considered- as this will be a non-traditional intersection. Interior streets to be private. At time of permitting, verify sight distance at intersection of access points and Briarcliff Road and University Drive.

N3 & N4. Z-22-1245923 & SLUP-22-1245924 - North Decatur Road is classified as a minor arterial. The following minimum infrastructure requirements must be met: Right of way dedication of 40 feet from centerline OR such that all public infrastructure is within county right of way, whichever greater, a 6 foot sidewalk (Zoning Code) with 11 foot travel lane with curb and gutter, a 4 foot bike lane (Land Development Code) OR a 10 foot shared multiuse path (preferred) located 5 feet from back of curb, Pedestrian Scale Street lighting required (Contact Street Light Engineer, Herman Fowler: hefowler@dekalbcountyga.gov). Please see Land Development Code Section 14-200 (5) for the number of access points required by code for 200 units. Please see separation of access points Land Development Code Section 14-200 (6) which applies to both sides of the street. If you are seeking a variance for anything is Code Section 14-200 from the Board of Commissioners, I suggest you do it as part of your zoning.

N5. SLUP-22-1245924 - Shallowford and Braircliff Roads are classified as a minor arterials. The following minimum infrastructure requirements must be met: Right of way dedication of 40 feet from centerline OR such that all public infrastructure is within county right of way, whichever greater, an 11 foot travel lane from centerline with curb and gutter, a 6 foot sidewalk (Zoning Code) with a 4 foot bike lane (Land Development Code) OR a 10 foot shared multiuse path (preferred) located 5 feet from back of curb, Pedestrian Scale Street lighting required (Contact Street Light Engineer, Herman Fowler: hefowler@dekalbcountyga.gov). Dedicate necessary right of way for the extension of the right turn lane from Briarcliff Road onto Shallowford Road.

N6. SLUP-22-1245925 - No Comment

N7. Z-22-1245928 - Mountain View Drive is classified as a collector street. The following minimum infrastructure requirements must be met: Right of way dedication of 35 feet from centerline OR such that

all public infrastructure is within county right of way, whichever greater, an 11 foot travel lane with curb and gutter, a 6 foot sidewalk (Zoning Code) with a 4 foot bike lane (Land Development Code) OR a 10 foot shared multiuse path (preferred) located 5 feet from back of curb, Pedestrian Scale Street lighting required (Contact Street Light Engineer, Herman Fowler: hefowler@dekalbcountyga.gov). New local public streets have the following minimum requirements: Right of way dedication of 55 feet, 24 feet of pavement with curb and gutter, a 5 foot sidewalk (Zoning Code) located 6 feet from back of curb, Pedestrian Scale Street lighting required (Contact Street Light Engineer, Herman Fowler: hefowler@dekalbcountyga.gov). Please see separation of access points Land Development Code Section 14-200 (6) which applies to both sides of the street. If you are seeking a variance for anything is Code Section 14-200 from the Board of Commissioners, I suggest you do it as part of your zoning.

N8. Z-22-1245935 - Jordan Lane & Reverend D.L. Edwards Drive are classified as local streets have the following minimum requirements: Right of way dedication of 27.5 feet from centerline, 12 foot travel lane from Centerline with curb & gutter, a five foot planting strip and a 5 foot sidewalk (Zoning Code), Pedestrian Scale Street lighting required (Contact Street Light Engineer, Herman Fowler: hefowler@dekalbcountyga.gov). Developer required to pay to relocate traffic calming speed table away from proposed driveways. Driveways need to be at least 33 feet apart (edge of drive to edge of drive) from each other to fit the relocated speed table. May need to flip driveway location on corner lot to accommodate.

N9 & N10. Z-22-1245856 & SLUP-22-1245857 - No comment.

N11. Z-22-1245874 - Clairmont Road is SR 155. GDOT review and approval needed prior to Land Development Permit. (MWilson@dot.ga.gov). Donate right of way necessary for GDOT's project at Clairmont Road project. Briarcliff Road is classified as a minor arterial. Where silent the following minimum infrastructure requirements must be met: Right of way dedication of 40 feet from centerline OR such that all public infrastructure is within county right of way, whichever greater, a 6 foot sidewalk (Zoning Code) with a 4 foot bike lane (Land Development Code) OR a 10 foot shared multiuse path (preferred) located 5 feet from back of curb, Pedestrian Scale Street lighting required (Contact Street Light Engineer, Herman Fowler: herowler@dekalbcountyga.gov), 11 foot travel lanes with curb and gutter. Additional comments may be warranted after receipt of traffic study.

N12. & N13. LP-22-1245937 & Z-22-1245875 - No comments.

N14. Z-22-1245876 - 1893, 1901 and 1909 are within the I-20 Overlay District, Tier 2. Please see the planner assigned to this district for infrastructure requirements- as the Overlay Districts trump the Zoning Code which trumps the Land Development Code. East Field Street, Glenvalley Dr & Northview Ave are classified as local streets. Improvements required on all frontages. Where the overlay district is silent the following minimum infrastructure requirements must be met: Right of way dedication of 27.5 feet from centerline, 12 foot travel lane from Centerline with curb & gutter, a five foot planting strip and a 5 foot sidewalk (Zoning Code), Pedestrian Scale Street lighting required (Contact Street Light Engineer, Herman Fowler: hefowler@dekalbcountyga.gov). Please note that the required right of way dedication may have significant impacts to your site plans. Please review.

N15. SLUP-22-1245885 - Chamblee Tucker Road is classified a minor arterial. The following minimum infrastructure requirements must be met: Right of way dedication of 40 feet from centerline OR such that all public infrastructure is within county right of way, whichever greater, a 6 foot sidewalk (Zoning Code)

with a 4 foot bike lane (Land Development Code) OR a 10 foot shared multiuse path (preferred) located 5 feet from back of curb, Pedestrian Scale Street lighting required (Contact Street Light Engineer, Herman Fowler: hefowler@dekalbcountyga.gov), 11 foot travel lanes with curb and gutter. If you are seeking a variance for the bike facility requirements, I would do so during zoning. Bolissa Drive is classified as a local road with the following minimum requirements: Right of way dedication of 27.5 feet from centerline, 12 foot travel lane from Centerline with curb & gutter, a five foot planting strip and a 5 foot sidewalk (Zoning Code), Pedestrian Scale Street lighting required (Contact Street Light Engineer, Herman Fowler: hefowler@dekalbcountyga.gov).

N16. & N17. LP-22-1245892 & Z-22-1245922 - Properties are located in the Covington Overlay District. Please see the planner assigned to this district for infrastructure requirements- as the Overlay Districts trump the Zoning Code which trumps the Land Development Code. Redan Road and Longshore Drive are classified as local roads. Where silent the following minimum infrastructure requirements must be met: Right of way dedication of 27.5 feet from centerline, 12 foot travel lane from Centerline with curb & gutter, a five foot planting strip and a 5 foot sidewalk (Zoning Code), Pedestrian Scale Street lighting required (Contact Street Light Engineer, Herman Fowler: herowler@dekalbcountyga.gov). Interior streets to be private.

N18. CZ-22-1245934 - Lawrenceville Hwy is a State Route. GDOT review and approval needed prior to Land Development Permit. (MWilson@dot.ga.gov). Lawrenceville Hwy is classified as a major arterial. The following minimum infrastructure requirements must be met: Right of way dedication of 50 feet from centerline OR such that all public infrastructure is within county right of way, whichever greater, a 6 foot sidewalk (Zoning Code) with a 4 foot bike lane (Land Development Code) OR a 10 foot shared multiuse path (preferred) located 5 feet from back of curb, Pedestrian Scale Street lighting required (Contact Street Light Engineer, Herman Fowler: hefowler@dekalbcountyga.gov), 11 foot travel lanes with curb and gutter. Jordan Lane is classified as a local road. The following minimum requirements must be met: Right of way dedication of 27.5 feet from centerline, 12 foot travel lane from centerline with curb & gutter, a five foot planting strip and a 5 foot sidewalk (Zoning Code), Pedestrian Scale Street lighting required (Contact Street Light Engineer, Herman Fowler: hefowler@dekalbcountyga.gov). Add pedestrian crossing and ADA ramps to the intersection of Jordan Lane at Lawrenceville Hwy.



DEKALB COUNTY GOVERNMENT PLANNING DEPARTMENT DISTRIBUTION FORM

The following areas below may warrant comments from the Development Division. Please respond accordingly as the issues relate to the proposed request and the site plan enclosed as it relates to Chapter 14. You may address applicable disciplines.

DEVELOPMENT ANALYSIS:

• Storm Water Management

Compliance with the Georgia Stormwater Management Manual, DeKalb County Code of Ordinances 14-40 for Stormwater Management and 14-42 for Storm Water Quality Control (sections have been amended recently; please request the amended chapter), to include Runoff Reduction Volume where applicable is required as a condition of land development permit approval. Use Volume Three of the G.S.M.M. for best maintenance practices. Use the NOAA Atlas 14 Point Precipitation Data set specific to the site. Recommend <u>Low Impact Development features/ Green Infrastructure be included in the proposed site design</u> to protect as much as practicable the statewaters and special flood hazard areas. Conceptual plan doesn't indicate the location of the stormwater management facility. Location of stormwater management shall be shown or compliance with the County stormwater management regulations shall be explained. Additional consideration must be given to the 10% downstream analysis. Runoff Reduction Volume shall be provided, unless technical justification is provided in regard to the unfeasibility. Strongly recommend investigating the site and identify location where RRv can be provided and re-design/revise the layout to comply with the RRv requirement.

• Flood Hazard Area/Wetlands

The presence of FEMA Flood Hazard Area was not indicated in the County G.I.S. mapping records for the site; and should be noted in the plans at the time of any land development permit application. Encroachment of flood hazard areas require compliance with Article IV of Chapter 14 and FEMA floodplain regulations

• Landscaping/Tree Preservation

Landscaping and tree preservation plans for any building, or parking lot must comply with DeKalb County Code of Ordinances 14-39 as well as Chapter 27 Article 5 and are subject to approval from the County Arborist.

• Tributary Buffer

State water buffer was not reflected in the G.I.S. records for the site. Typical state waters buffer have a 75' undisturbed stream buffer and land development within the undisturbed creek buffer is prohibited without a variance per DeKalb County Code of Ordinances 14-44.1.



DEKALB COUNTY GOVERNMENT PLANNING DEPARTMENT DISTRIBUTION FORM



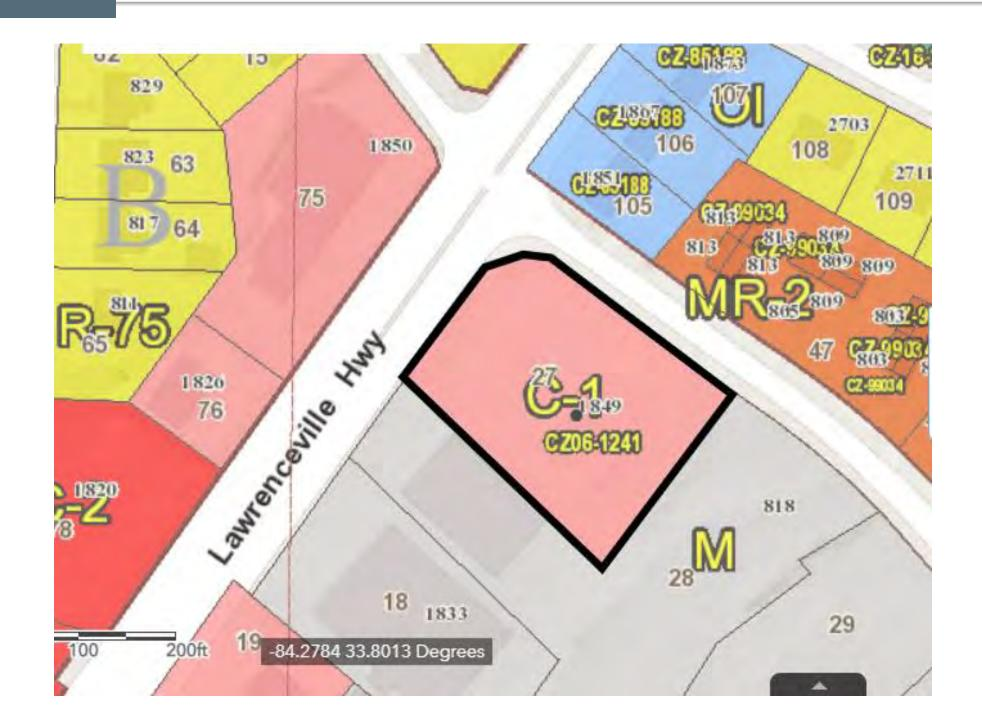
NOTE: PLEASE RETURN ALL COMMENTS VIA EMAIL OR FAX TO EXPEDITE THE PROCESS TO MICHELLE ALEXANDER mmalexander@dekalbcountyga.gov AND/OR LASONDRA HILL lahill@dekalbcountyga.gov

COMMENTS FORM: PUBLIC WORKS TRAFFIC ENGINEERING

Case No.: (Z-22-1245934 Parcel I.D. #: /9	3-063-03-027
	,
Address:	
DecMin, Ep3U23	
Decree 6 6 34 22	
DECIFICAL, CP OLES	
Adjacent Ro	padway (s):
() - 15	
(classification)	(classification)
Capacity (TPD)	Capacity (TPD)
Latest Count (TPD)	Latest Count (TPD)
Hourly Capacity (VPH)	Hourly Capacity (VPH)
Peak Hour. Volume (VPH)	Peak Hour, Volume (VPH)
Existing number of traffic lanes Existing right of way width	Existing number of traffic lanes Existing right of way width
Proposed number of traffic lanes	Proposed number of traffic lanes
Proposed right of way width	Proposed right of way width
Please provide additional information relating to the following state According to studies conducted by the Institute of Traffic Engineer generate an average of fifteen (15) vehicle trip end (VTE) per 1, 00 factor. Based on the above formula, the square foot place	rs (ITE) <u>6/7TH</u> Edition (whichever is applicable), churches 0 square feet of floor area, with an eight (8%) percent peak hou
with approximatelypeak hour vehicle trip ends.	
Single Family residence, on the other hand, would generate ten (10 peak hour factor. Based on the above referenced formula, the a maximum of units per acres, and the given fact that the projecticle trip end, and peak hour vehicle trip end would be gene	(Single Family Residential) District designation which allows ject site is approximatelyacres in land area,daily
COMMENTS:	
Plans And field Reviewed.	Found Nothing Head would
<u> </u>	
	N. A. C.


Signature: V DAV d M Low

CZ 22 1245934 ZONING MAP

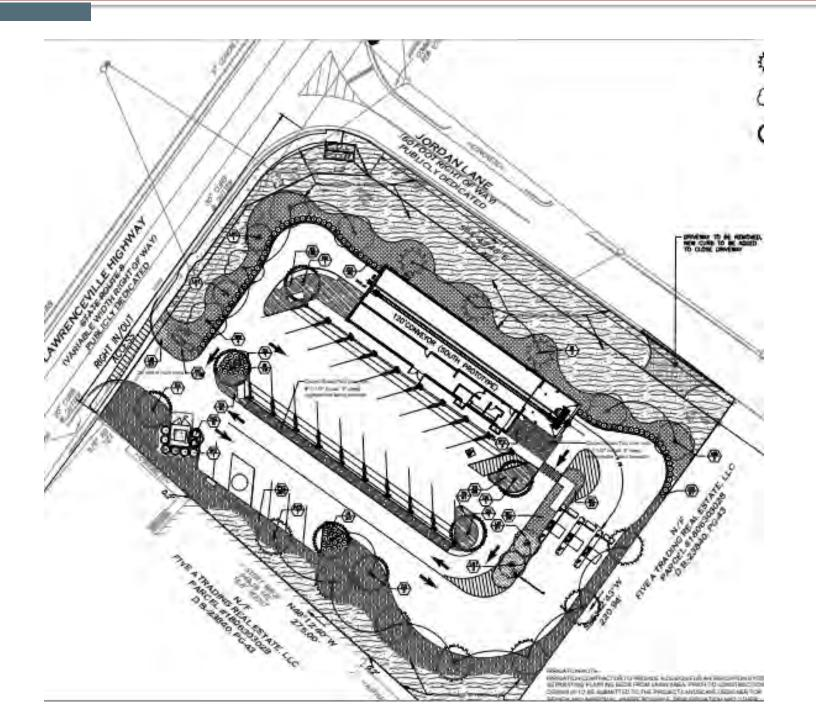




CZ 22 1245934 Aerial Map



CZ 22 1245934 Concept Plan





DEPARTMENT OF PLANNING & SUSTAINABILITY

MAJOR MODIFICATION APPLICATION

Existing Conditional Zoning No.: CZ06-1241
APPLICANT NAME: ModWash, LLC c/o Battle Law, P.C.
Daytime Phone#: 404-601-7616 Fax #: 404-745-0045 E-mail: mlb@battlelawpc.com
Mailing Address: 3562 Habersham at Northlake Building J, Suite 100 Tucker, Georgia 30084
OWNER NAME: Karimshah Inc, Sadruddin Ashiq Ali one owner, attach contact information for each owner) (If more to
Daytime Phone#: Fax #: E-mail:
Mailing Address: 1845 Lawrenceville Highway Decatur, Georgia 30033
SUBJECT PROPERTY ADDRESS OR LOCATION: 1849 Lawrenceville Highway
Decatur , DeKalb County, GA, 30033
District(s): 18 Land Lot(s): 063 Block(s): 03 Parcel(s): 18 063 03 027
Acreage or Square Feet: 1.28 Commission District(s): 4, 6 Existing Zoning: C-1
I hereby authorize the staff of the Planning and Development Department to inspect the property that is the subject of the application.
Have you, the applicant, made a campaign contribution of \$250.00 or more to a DeKalb County government official with two year period that precedes the date on which you are filing this application? Yes No If "yes", see page 4. (Conflict of Interest in Zoning Act, O.C.G.A., Chapter 36-67A)
Owner: Agent: X (Check One)
Signature of Applicant:
Printed Name of Applicant: ModWash, LLC c/o Battle Law, P.C. Major Modification Application

Chief Executive Officer

DEPARTMENT OF PLANNING & SUSTAINABILITY

Director

Michael Thurmond

Andrew A. Baker, AICP

MAJOR MODIFICATION APPLICATION CHECKLIST (SUBMIT 4 COMPLETE, COLLATED SETS AND PDF FLASH DRIVE OF APPLICATION DOCUMENTS)

1. Mandatory Pre-Application Conference with Planning & Sustainability staff. Pre-Application form to be completed in pre-application meeting. Please call (404) 371-2155 to schedule pre-app conference.
2. Hold a Community Meeting with surrounding neighborhood associations and residents. Notify staff in advance of date, time, and location of meeting. Provide documentation (e.g., meeting notice, sign-in sheets, letter(s) from homeowners associations).
3. Application Form. Form must be completely filled out and be the first page of packet.
4. Notarized Authorization Form , if the applicant is not the owner of the subject property, which a. is signed and notarized by all owners of the subject property; b. contains the mailing address and phone number of any applicant or agent who is authorized to represent the owner(s) of the subject property; and c. includes a warranty deed, if ownership is less than 2 consecutive years.
5. Written Legal Description of subject property, in metes and bounds.
6. Boundary Survey (showing existing buildings, structures, and improvements), prepared and sealed within the last ten years by a professional engineer, or land surveyor registered in the State of Georgia and is consistent with the plat(s) on Official Tax Record. Applicant shall certify that the Boundary Survey is complete and currently accurate. Site plans shall be drawn to scale showing all proposed development or redevelopment projects, proposed buildings, structures, and improvements. Site plans must include the following: a. Complete boundaries of subject property including curb cuts, internal vehicular circulation facilities, and sidewalks;
b. Location of buildings, structures, setback lines, buffer lines, and parking; c. Location of any 100-year floodplains, streams, and stream buffer lines; d. Notation of the total acreage or square footage of the subject property; e. Landscaping, trees, open space, and undisturbed buffers; f. Notation of building square footages and heights, residential density calculations, existing and proposed lot coverage, required and proposed parking, and open space calculations; g. Four copies of site plans: 1. Full-size site plans (at least 11" x 17"): 4 copies, folded. 2. Site plan reduced to 8 ½" x 11". 4 copies
7. Attached approved Conditions. Include statement of any additional conditions proposed.
8. Letter of Application identifying the proposed modification to conditions, the reason for the request, the existing and proposed use of the property, and detailed characteristics of the proposed use (e.g., floor area, height of buildings, number of units, mix of unit types, hours of operation, etc
9. Written detailed Impact Analysis of the anticipated impact of the proposed use and change in conditions, in response to the standards and factors specified in Section 27-832 of the DeKalb County Zoning Ordinance.
10.Campaign disclosure statement, if applicable, to be filed in compliance with State law.
11. Application fee. Make payable to "DeKalb County". \$250.00
INCOMPLETE APPLICATIONS WILL NOT BE ACCEPTED.



Chief Executive Officer
Michael Thurmond

DEPARTMENT OF PLANNING & SUSTAINABILITY

Director

Andrew A. Baker, AICP

PRE-APPLICATION FORM REZONE, SPECIAL LAND USE PERMIT, MODIFICATION, AND LAND USE

(Required prior to filing application: signed copy of this form must be submitted at filing)

Applicant Name: _ Battle Law Phone: : 404-601-7616 ext 6 Email: mlb@Battlelawpc.com
Property Address: _1849 Lawrenceville Hwy
Tax Parcel ID:18 063 03 027 Comm. District(s): _4 & 6 Acreage: 1.26
Existing Use: _vacant lot Proposed Use Car Wash (fancy express car wash)
Supplemental Regs: _X Sec 4.2.13 Overlay District: _NA DRI:NA
Rezoning : Yes NoX
Existing Zoning:C-1 with conditions per CZ-06-1241 Proposed Zoning: _NA Square Footage/Number of Units:
Rezoning Request: _NA
Land Use Plan Amendment: Yes No _X
Existing Land Use: _SUB Proposed Land Use:CRC Consistent Inconsistent
Special Land Use Permit: Yes No _X Article Number(s) 27-
Special Land Use Request(s)
Major Modification:
Existing Case Number(s):CZ-06-1241
Condition(s) to be modified:
Condition #1 pertaining to limit use to office and retail so can operate a car wash. Condition #5 require that access to Jordan Road to be closed but it never wasapplicant would like to remain open.



WHAT TO KNOW BEFORE YOU FILE YOUR APPLICATION
Pre-submittal Community Meeting:X Review Calendar Dates:X PC: 09/01/22*
BOC: _09/29/22** Letter of Intent:X Impact Analysis: _X Owner Authorization(s):X
Campaign Disclosure: _X _ Zoning Conditions: _X Community Council Meeting: _08/16/22
Public Notice, Signs: X_(Applicant must pick up and post and/or will be done by Staff) Tree
Survey, Conservation: Land Disturbance Permit (LDP):X Sketch Plat: _X
Bldg. Permits:X Fire Inspection:X Business License:X State License:
Lighting Plan: Tent Permit: Submittal Format: NO STAPLES, NO BINDERS
PLEASE
*Land Use Amendment applications only heard in March and September and take priority over other
cases; if cap is hit then may have to go to November agenda.
*Deadline for hosting pre-community meeting with 15 days notice for September 2022 agenda cycle
would be 06/29/22
**Filing Deadline for application is 06/30/22
Review of Site Plan
Density:X Density Bonuses:X Mix of Uses: Open Space:X
Enhanced Open Space: _X Setbacks: front _X sides _X side corner rearX
Lot Size: _X Frontage:X Street Widths:X Landscape Strips: _X
Buffers: Parking Lot Landscaping: Parking - Auto:X Parking - Bicycle:
X Screening:X Streetscapes: _X Sidewalks: _X Fencing/Walls: _X
Bldg. Height:X Bldg. Orientation: Bldg. Separation: Bldg. Materials: _X Roofs:
_X Fenestration:X Façade Design:X Garages:X Pedestrian Plan:X
Perimeter Landscape Strip:
Possible Variances:



DEPARTMENT OF PLANNING & SUSTAINABILITY

	Applicant will need to justify how the proposed modification	C
	onsistent with pedestrian-oriented use and connectivity policies	
Character Are	ea as well as consistent with adjacent and surrounding uses. App	olicant will need to demonstrate
compliance w	vith C-1 zoning requirements and the Supplemental Regulations	for car washes (Sec 4.2.13).
Show compli	ance with C-1 requirements, including but not limited to require	d parking, transitional buffers,
minimum ope	en space, maximum building height, streetscape improvements, a	and required density bonus
provisions (if	applicable), etc. The applicant is encouraged to discuss possib	le transportation improvements
that may be r	equired (if the rezoning is approved by the Board of Commission	ners) with the county
Transportatio	n Department. The applicant is encouraged to contact Land Dev	velopment Division of Public
Works regard	ling required storm water management, floodplain, and stream b	uffer issues.
This only a p	oreliminary review and is not a complete list of zoning requir	rements, a final and complete
review will b	e done upon official submission of a rezoning application an	d concept plan.
	• • • • • • • • • • • • • • • • • • • •	• •
Dlannam La	hn Baid Data 05/05/22	
riailleijo	hn Reid Date_05/05/22	
	Filing Fees	
REZONING:	RE, RLG, R-100, R-85, R-75, R-60, MHP, RSM, MR-1	\$500.00
	RNC, MR-2, HR-1, HR-2, HR-3, MU-1, MU-2, MU-3, MU-4, MU-5	\$750.00
	OI, OD, OIT, NS, C1, C2, M, M2	\$750.00
LAND USE M	AP AMENDMENT	\$500.00
SPECIAL LAND USE PERMIT \$4		\$400.00

MARTINEZ JUDITH B	1618 JACKSON AVE E	OXFORD MS 38655
WELKER JOHN P	2652 WOODRIDGE DR	DECATUR GA 30033
KRUMP MELVIN R	2617 WOODRIDGE DR	DECATUR GA 30033
ROSS JOSHUA H	40 THE LEDGES RD	NEWTON CENTER MA 2459
THOMAS MOLLY MCCABE	824 GARDENIA LN	DECATUR GA 30033
CITRONBERG ROBERT H	3535 RIVER FERRY DR	ALPHARETTA GA 30022
VOL REPAIRS INC	2198 WINDING WOODS DR	TUCKER GA 30084
HAIG DONALD D III	818 WHELCHEL DR	DECATUR GA 30033
NGUYEN VIVI	830 WHELCHEL DR	DECATUR GA 30033
SATTANY SALEEM	2314 HUNTCRESY WAY	LAWRENCEVILLE GA 30043
FIVE A TRADING REAL ESTATE LLC	1845 LAWRENCEVILLE HWY	DECATUR GA 30033
KARIMSHAH INC	1845 LAWRENCEVILLE HWY	DECATUR GA 30033
FIVE A TRADING REAL ESTATE LLC	810 JORDAN LN	DECATUR GA 30033
MID OHIO SECURITIES CORP	520 EMORY CIR NE	ATLANTA GA 30307
LALANI SHAMSUDDIN	2734 HOLLYWOOD DR	DECATUR GA 30033
WEINHEIMER JOYCE E	2748 HOLLYWOOD DR	DECATUR GA 30033
GENDO KRISNA	2773 ORION DR	DECATUR GA 30033
SMITH AVRION CLOIS	844 CONSTELLATION DR	DECATUR GA 30033
LAKWANI NARESH	840 CONSTELLATION DR	DECATUR GA 30033
WRIGHT TIFFANY CHARISSE	828 CONSTELLATION DR	DECATUR GA 30033
GREENFIELD DAVID	2716 AURORA ST	DECATUR GA 30033
ROWAN MARY ANNE VAUGHN	2710 HARRINGTON DR	DECATUR GA 30033
SHEPHERD CONSTRUCTION CO INC	1800 BRIARCLIFF RD NE	ATLANTA GA 30329
VITTI JENNIFER	777 JORDAN LN 3	DECATUR GA 30033
PATEL VIJAY	781 JORDAN LN # F 1	DECATUR GA 30033
TURNER JAMES JORDAN	797 JORDAN LN UNIT 3	DECATUR GA 30033
DRUID SPRINGS CONDOMINIUM ASSO	2651 REDDING RD NE	ATLANTA GA 30319
DO THUONG D	809 JORDAN LN UNIT 3	DECATUR GA 30033
THOMPSON LAURA	813 JORDAN LN UNIT J1	DECATUR GA 30033
STALLWORTH CLARKE J III	2651 FOX HILLS DR	DECATUR GA 30033
MORGAN KELLY ANN	2674 FOX HILLS DR	DECATUR GA 30033
DECATUR OFFICE PLAZA LLC	1411 LAKESHORE DR	SNELLVILLE GA 30078
WAFFLE HOUSE INC	PO BOX 6450	NORCROSS GA 30091
RODRIGUEZ MALINA	2637 WOODRIDGE DR	DECATUR GA 30033
ROEDER KATHERINE A	2623 WOODRIDGE DR	DECATUR GA 30033
RICHARDS MELISSA	850 GARDENIA LN	DECATUR GA 30033
COZINE ROBERT BARNETT JR	834 WHELCHEL DR	DECATUR GA 30033
GERMANI GREGORY T	846 WHELCHEL DR	DECATUR GA 30033
WADHWANIYA KASAM	2755 HARRINGTON DR	DECATUR GA 30033
DI PIETRO VINCENZO	2741 HARRINGTON DR	DECATUR GA 30033
BIG ROCK II LP	5390 SILVER HILL TRL	STONE MOUNTAIN GA 30087
ANDERSON CEMETERY	2725 ARBORCREST DR	DECATUR GA 30033
AJ CUBE LLC	3250 PEACHTREE INDUSTRIAL BLVD # 203	DULUTH GA 30096
GILLANI ZAINULABDIN	1970 EMBASSY WALK LN	LILBURN GA 30047
TOWNS AT NORTH DECATUR ASSOCIATION INC	3245 PEACHTREE PKWY STE D242	SUWANEE GA 30024
BRUMFIELD RUSSELL	2767 ORION DR	DECATUR GA 30033
NOLTON LUCY J	2751 ORION DR	DECATUR GA 30033
WILLIAMS CHELSEA	856 CONSTELLATION DR	DECATUR GA 30033
PATEL SEFALI	852 CONSTELLATION DR	DECATUR GA 30033
AMBALAVANAN MANIKANDAN	2710 AURORA ST	DECATUR GA 30033
SAMSUDDIN SHABNAM	84 CONSTELLATION DR	DECATUR GA 30033
NAIK SAMANTHA L	920 SYCAMORE DR	DECATUR GA 30030

	07460007000	5504745 04 00000
WILLIAMS NICHOLAS J	2716 HARRINGTON DR	DECATUR GA 30033
MOEBES MICHAEL R	781 JORDAN LN # F4	DECATUR GA 30033
SCHULTE DYLAN JAMES	785 JORDAN LN UNIT 2	DECATUR GA 30033
BRADFIELD CATHERINE LIVING TRUST	2369 FAIROAKS RD	DECATUR GA 30033
MARSHALL IRENE	795 JORDAN LN UNIT 4	DECATUR GA 30033
BIRRU TESFAYE	1202 GOLDEN CIR	LILBURN GA 30047
WINSTON DONALD B	1101 JUNIPER ST NE 1015	ATLANTA GA 30309
ALI MURAD RAMZAN	771 JORDAN LN UNIT N	DECATUR GA 30033
MCBRIEN JULIA	771 JORDAN LN UNIT P	DECATUR GA 30033
PLANT IMPROVEMENT COMPANY INC	1800 BRIARCLIFF RD NE	ATLANTA GA 30329
DAC HOMES LLC	230 MURPHY ST	BUFORD GA 30518
MILLS ADAM TYLER	823 GARDENIA LN	DECATUR GA 30033
CONNOLLY SEAN M	3131 DEMOCRAT RD	MEMPHIS TN 38118
TIMBERLAKE MARK H	830 ALBERSON CT	DECATUR GA 30033
ANDREWS WILSON JESSICA	823 WHELCHEL DR	DECATUR GA 30033
OWENS ALLISON M	817 WHELCHEL DR	DECATUR GA 30033
HOOVER MARTIN	2670 BAGLEY RD	CUMMING GA 30041
WE ATLANTIC NORTH DECATUR OWNER LLC	12 COLLEGE RD	MONSEY NY 10952
CHERIANS REAL ESTATE LLC	751 DEKALB INDUSTRIAL WAY	DECATUR GA 30033
GULAMHUSSAIN ALNOOR	170 HARMONY GROVE RD	LILBURN GA 30047
MCCLATCHEY CARL J	2745 HOLLYWOOD DR	DECATUR GA 30033
TOOMSEN ERIC D	2763 HOLLYWOOD DR	DECATUR GA 30033
WOODALL EMILIE A	2756 HOLLYWOOD DR	DECATUR GA 30033
CARR CHARLES A	2782 HOLLYWOOD DR	DECATUR GA 30033
WILKOV JANE	2717 AUROUA ST	DECATUR GA 30033
CHISHOLM TALIBAH	874 CONSTELLATION DR	DECATUR GA 30033
KHOJA NOORALI	834 CONSTELLATION DR	DECATUR GA 30033
SHARP RIANE N	832 CONSTELLATION DR	DECATUR GA 30033
DUBIN JAY L	200 DAVIS GLEN CT	MILTON GA 30004
ALLISON WANDA SMITH	863 CONSTELLATION DR	DECATUR GA 30033
TOWNS AT NORTH DECATUR ASSOCIATION INC	3245 PEACHTREE PKWY TRIPLEX D242	SUWANEE GA 30024
VAN WICK SUSAN M	2992 WOODHAVEN CIR	MACON GA 31204
CHERIAN SOSAMMA	4775 SUMMERSET LN	DUNWOODY GA 30338
RKM GROUP INVESTMENTS LLC	1017 PEARL MIST DR SW	LILBURN GA 30047
BRAMLETTE ANNE WALLACE	809 JORDAN LN UNIT 1	DECATUR GA 30033
KURTZ HAROLD J III	771 JORDAN LN	DECATUR GA 30033
KELLEHER JOAN	771 JORDAN LN UNIT F	DECATUR GA 30033
WILLIAMSON RUTHELEN W	2652 FOX HILLS DR	DECATUR GA 30033
NORTH DEKALB ENTERPRISE LLC	4500 ADMIRAL RIDGE WAY SW	LILBURN GA 30047
WADHWANIYA KASAM	2677 WOODRIDGE DR	DECATUR GA 30033
HALL MARIE MONTANTE	2665 WOODRIDGE DR	DECATUR GA 30033
AIR HOSPITALITY GROUP LLC	P O BOX 3688	LILBURN GA 30048
ATLANTA GAS LIGHT COMPANY	241 RALPH MCGILL BLVD NE DEPT 10081	ATLANTA GA 30308
MITCHELL ALICIA MAE	4691 LUCERNE VALLEY RD	LILBURN GA 30047
KILGORE GERALD RUSSELL	3810 NIKKI LN	LOGANVILLE GA 30052
RANKIN WILLIAM L	2769 HOLLYWOOD DR	DECATUR GA 30033
GULAMHUSSIAN ALNOOR	2723 HOLLYWOOD DR	DECATUR GA 30033
LYONS AMANDA KATE	2739 HOLLYWOOD DR	DECATUR GA 30033
JOLLY KAYLA ALEXANDRA	2709 AURORA ST	DECATUR GA 30033
SHARP RHODA KNOX	2713 AURORA ST	DECATUR GA 30033
BAKER PATRICK DEWAYNE	866 CONSTELLATION DR	DECATUR GA 30033
HARGROVE SHERMIE	860 CONSTELLATION DR	DECATUR GA 30033

KAMALESWARAN RISHIKESAN	849 CONSTELLATION DR	DECATUR GA 30033
KHOJA RAFIQ	855 CONSTELLATION DR	DECATUR GA 30033
ROBINSON WILLIAM E JR	2754 HARRINGTON DR	DECATUR GA 30033
GREEN GAYLA L	2738 HARRINGTON DR	DECATUR GA 30033
SOUTHWELL GARY T	785 JORDAN LN E	DECATUR GA 30033
LAKHAI KAMALUDDIN	1017 PEARL MIST DR SW	LILBURN GA 30047
SHELL EDWARD RANDOLPH JR	793 JORDAN 2 LN UNIT 2	DECATUR GA 30033
OUYANG RONGHUA	3683 EASTBURY DR	JACKSONVILLE FL 32224
LINDER ASHLEY	771 JORDAN LN A	DECATUR GA 30033
SHARMA VIDYA	1953 FISHER TRL NE	ATLANTA GA 30345
ACTON HOLLY M	771 JORDAN LN UNIT J	DECATUR GA 30033
MAILLET REMY OLIVIER	771 JORDAN LN UNIT L	DECATUR GA 30033
GRONBERG ERIC A LIVING TRUST	793 LARRY LN	DECATUR GA 30033
WING BENJAMIN TYLER	833 GARDENIA LN	DECATUR GA 30033
GLASS JASON S	829 GARDENIA LN	DECATUR GA 30033
HIGHT ROSLYNN BATES	820 GARDENIA LN	DECATUR GA 30033
GOOZEE KARLY	839 ALBERSON CT	DECATUR GA 30033
JACQUES CLIFTON MICHAEL	835 ALBERSON CT	DECATUR GA 30033
FARMERY SPENCER S	811 WHELCHEL DR	DECATUR GA 30033
HEDRICK JOHN JACKSON IV	806 WHELCHEL DR	DECATUR GA 30033
FIVE A TRADING REAL ESTATE LLC	804 JORDAN LN	DECATUR GA 30033
AGA KHAN FOUNDATION U S A	685 DEKALB INDUSTRIAL WAY	DECATUR GA 30033
ADIC INC	133 NEW ST	DECATUR GA 30030
PAPPAS STEPHEN T	2761 ARBORCREST DR	DECATUR GA 30033
MCRA LAURA	5760 MARSHES CT	NORCROSS GA 30071
AIKEN FRAZIER M	2751 HOLLYWOOD DR	DECATUR GA 30033
DEAN NORMA C	2759 HOLLYWOOD DR	DECATUR GA 30033
FARRIS KRISTIN K	2762 HOLLYWOOD DR	DECATUR GA 30033
WILLIAMS ANITA J	2770 HOLLYWOOD DR	DECATUR GA 30033
LALANI SAMEER	872 CONSTELLATION DR	DECATUR GA 30033
MALONE KIMBERLYN	870 CONSTELLATION DR	DECATUR GA 30033
MISJA REBECCA ANN	836 CONSTELLATION DR	DECATUR GA 30033
JENKINS JERRELL D	830 CONSTELLATION DR	DECATUR GA 30033
GIDAY BOOTH SARON	859 CONSTELLATION DR	DECATUR GA 30033
PURVIS ELIZABETH E	861 CONSTELLATION DR	DECATUR GA 30033
DOLAN SEAN ANDREW	773 JORDAN LN # 4	DECATUR GA 30033
LAKHANI KARIM	2208 PACES PARK DR	DECATUR GA 30033
MELISSA G PELHAM IRA	3233 OAKBROOK LN	CLARKSTON GA 30021
LAKHANI KARIM	1017 PEARL MIST DR	LILBURN GA 30047
ZAGRODNY CHRISTOPHER MICHAEL	803 JORDAN LN STE 2	DECATUR GA 30033
CLEVELAND FLORA M	803 JORDAN LN UNIT 3	DECATUR GA 30033
RAJWANI LAILA A	3236 BRIDGE WALK DR	LAWRENCEVILLE GA 30044
GRAMLING TIMOTHY ALLEN	771 JORDAN LN	DECATUR GA 30033
JORDAN KELLY ANN	2662 FOX HILLS DR	DECATUR GA 30033
DECATUR CHURCH PROPERTIES LLC	3520 PIEDMONT RD NE STE 410	ATLANTA GA 30305
LEYRER MICHAEL	2670 WOODRIDGE DR	DECATUR GA 30033
MCKLIN THOMAS E	2646 WOODRIDGE DR	DECATUR GA 30033
JANKE ROBERT MATTHEW	181 AVERY ST	DECATUR GA 30030
JORDAN CLARICE TEAGUE	849 GARDENIA LN	DECATUR GA 30033
WEBER BRIAN L	840 GARDENIA LN	DECATUR GA 30033
GARRISON PROPERTY DEVELOPMENT LLC	5795 CHAUCER CIR	SUWANEE GA 30024
SHERRILL ROBERT A III	824 WHELCHEL DR	DECATUR GA 30033

MODEAN MONICA	2720 HARRINGTON DR	DECATUR CA 20022
MORGAN MONICA	2739 HARRINGTON DR	DECATUR GA 30033
PATEL MAFAT GREATER FRIENDSHIP MISSIONARY	8110 SAINT LOUIS AVE PO BOX 33025	SKOKIE IL 60076 DECATUR GA 30033
RUEFLI KATHLEEN	2775 HOLLYWOOD DR	DECATUR GA 30033
AJ CUBE LLC	3250 PEACHTREE INDUSTRIAL BLVD	DULUTH GA 30096
GRANT ROBERT M	806 BRIARCLIFF RD NE APT B	ATLANTA GA 30306
WOO TUCK PROPERTIES LLC	1676 ARROWHEAD TRL NE	ATLANTA GA 30306
DUNCAN THOMAS EUGENE		
AYINDE ADEKUNLE REVOCABLE LIVING TRUST	2715 AURORA ST	DECATUR GA 30033
	862 CONSTELLATION DR	DECATUR GA 30033
BHIMANI AMAN RICHARDSON NORMA LATRICE	846 CONSTELLATION DR 2714 AURORA ST	DECATUR GA 30033 DECATUR GA 30033
HENDERSON JERRY JERMAINE		DECATUR GA 30033
DEKALB COUNTY	851 CONSTELLATION DR 1300 COMMERCE DR # 6THF	DECATUR GA 30030
VIRANI ZEENAT	773 JORDAN LN APT 1	DECATUR GA 30030
STORM MANAGEMENT LLC	419 QUINCY ST	BROOKLYN NY 11221
GONZALEZ JUSTIN	785 JORDAN LN # B1	DECATUR GA 30033
SARE KASSIM G	795 JORDAN LN # B1	DECATUR GA 30033
HANFMAN MARK T	P O BOX 15296	ATLANTA GA 30333
ANDERSON MERLE V	809 JORDAN LN # 2	DECATUR GA 30033
PHELPS RUBY M	1459 CAMBRIDGE CMN	DECATUR GA 30033
CHAPMAN CATHERINE H	771 JORDAN LN UNIT K	DECATUR GA 30033
BELLMAN STEPHANIE M CAMPBELL	2661 FOX HILLS DR	DECATUR GA 30033
NORTH DEKALB ONE ENTERPRISES LLC	4500 ADMIRAL RIDGE WAY SW	LILBURN GA 30047
NGUENA GABRIEL	2012 LITTLE RIVER DR	SUWANEE GA 30024
WOODRUFF ABIGAIL ROHDE	2657 WOODRIDGE DR	DECATUR GA 30033
LYNN GREGORY STEVE JR	2631 WOODRIDGE DR	DECATUR GA 30033
LEVY JARED D	846 GARDENIA LN	DECATUR GA 30033
BARGER NATHALIE HUNTER	2605 WOODRIDGE DR	DECATUR GA 30033
FRENCH CLAIRE V	840 WHELCHEL DR	DECATUR GA 30033
ZAFARI ABARMARD M	2749 HARRINGTON DR	DECATUR GA 30033
JORDAN LANE INVESTORS LLC	788 JORDAN LN	DECATUR GA 30033
NEW DAIRY GEORGIA LLC	250 FILLMORE ST STE 525	DENVER CO 80206
EL KHALLI GEORGES Y	61 ROCKWOOD ST	JAMAICA PLAIN MA 2130
LAKHANI NADIA	2720 HOLLYWOOD DR	DECATUR GA 30033
DAY MATTHEW E	2759 ORION DR	DECATUR GA 30033
PARK WOON YOUNG	698 FREEMAN DR NW	LILBURN GA 30047
MALANI ALIAMMAR	858 CONSTELLATION DR	DECATUR GA 30033
OGLESBY RAE	854 CONSTELLATION DR	DECATUR GA 30033
CHAMBERS DIANE LYNETTE	850 CONSTELLATION DR	DECATUR GA 30033
HATHAWAY CHRISTOPHER	2712 AURORA ST	DECATUR GA 30033
HARRISON ISA	2708 AURORA ST	DECATUR GA 30033
HAWKINS MARLAN WILLIAM	2732 HARRINGTON DR	DECATUR GA 30033
HANDY MARIBEL	4504 CYPRESS MANOR CT	MANVEL TX 77578
SNYDER CODY B	781 JORDAN LN UNIT 3	DECATUR GA 30033
HUMPHREY MARCIA M	14599 SEAFORD CIR # 104	TAMPA FL 33613
WRIGHT LAURIE J	795 JORDAN LN # B3	DECATUR GA 30033
MATHEW CHERIAN	1129 OLD TUCKER RD	STONE MOUNTAIN GA 30087
DIEK GEOFFREY D	4145 N GLOUCESTER PL	ATLANTA GA 30341
RMS PROPERTIES INC	2651 REDDING RD NE	ATLANTA GA 30319
JAMES LASHAN	771 JORDAN LN	DECATUR GA 30033
TOWNHOMES OF DRUID SPRINGS	2888 CARTWRIGHT DR	DECATUR GA 30033
STIVERS REALTY LC	1034 BRENTWOOD BLVD 402	ST LOUIS MO 63117

Community Meeting Mailing List

YORK REGINA H 2036 STANFIELD AVE NW ATLANTA GA 30318 CRUSE PAIGE L 2639 FOX HILLS DR **DECATUR GA 30033** 1795 LAWRENCEVILLE HWY LLC 3139 BRANDY STA ATLANTA GA 30339 **SMITH SHERRY** 2660 WOODRIDGE DR **DECATUR GA 30033** 839 GARDENIA LN **DECATUR GA 30033** HENAO OLGA LUCIA HODGE MARY EVELYN 830 GARDENIA LN **DECATUR GA 30033** MAGEE WILLACE D PC 1766 LAWRENCEVILLE HWY **DECATUR GA 30033 DECATUR GA 30033 BASU NIVEDITA** 812 WHEI CHEL DR FERDINAND AVA 2727 HARRINGTON DR **DECATUR GA 30033** METRO MEDICAL PROPERTIES LLC 11379 SOUTHBRIDGE PKWY # A ALPHARETTA GA 30022 FIVE A TRADING REAL ESTATE LLC. 818 JORDAN I N DECATUR GA 30033 PONTON MARIKA E 2715 HOLLYWOOD DR **DECATUR GA 30033** SHADINGER LIVING TRUST 2726 HOLLYWOOD DR **DECATUR GA 30033 HAO SHUAI** 2781 ORION DR **DECATUR GA 30033** TUCKER DARRELL D 2711 AURORA ST **DECATUR GA 30033** 868 CONSTELLATION DR HARP KEISHA SMITH **DECATUR GA 30033** S AND H FIRST RENTAL LLC 2864 LAURELGATE DR **DECATUR GA 30033** STROUD CRAIG EDWARD II 826 CONSTELLATION DR **DECATUR GA 30033** LORENZE STACIA 847 CONSTELLATION DR **DECATUR GA 30033** PARAYIL EPHREM THOMAS 2746 HARRINGTON DR **DECATUR GA 30033** SHEPHERD JAMES H III PO BOX 15518 ATLANTA GA 30333 UMBAUGH ELIZABETH A 11 KENSINGTON RD **AVONDALE ESTATE GA 30002** HADDEN BRENDA 781 JORDAN LN # F2 **DECATUR GA 30033** MCPEEKS LIVING TRUST 79 SPRINGFIELD DR **NEWNAN GA 30265 VAUGHAN JONATHAN B** 793 JORDAN LN # C3 **DECATUR GA 30033** DAS SATI 797 JORDAN LN APT 2 **DECATUR GA 30033** 5541 BIG BOAT DR SW ATLANTA GA 30331 **BAKER RONALD BURFORD ALICE A DECATUR GA 30033** 809 JORDAN LN # K4 CLOANINGER JANET K 771 JORDAN LN # B **DECATUR GA 30033** WALKER BRIGHAM CODY 1104 ADAMS ST **NEW ORLEANS LA 70118** WINN REBECCA 771 JORDAN LN UNIT M **DECATUR GA 30033** HU YING PING 535 OAKVIEW RD DECATUR GA 30030 WALKER CHRISTIANE WILSON 869 WINTERGREEN LN **DECATUR GA 30033** LASCANO MAURICIO S 2618 WOODRIDGE DR **DECATUR GA 30033**



3562 Habersham at Northlake, Bldg. J, Ste 100 Tucker, Georgia 30084

Zoom Instructions:

Go to https://www.battlelawpc.com. On the Home page, please click on "Projects", then choose "Dekalb County". Scroll down to the correct "Project Title" and click on "Join Meeting" under the correct meeting date. To join by phone, please dial (646) 558-8656 and enter the Meeting ID and Passcode provided on the website.

We encourage you to come out and participate!

**Please Note: This meeting is hosted solely by

Battle Law, P.C.**

For More Information Contact Brittney Butler at: Phone: 404-601-7616 ext. 7 Fax: 404-745-0045 Email: btb@battlelawpc.com

CHANGE OF APPROVED CONDITIONS TO ALLOW FOR THE DEVELOPMENT OF AN AUTOMATED CAR WASH

You are invited to a Zoom meeting.

Project Title: 1849 Lawrenceville Highway

When: Wednesday, June 22, 2022

Time: 7:30 PM Eastern (US and Canada)

Register in advance for this meeting:

https://www.battlelawpc.com

PROPOSED LOCATION(S):

1849 Lawrenceville Highway Decatur, Georgia 30033 Parcel Number





3562 Habersham at Northlake, Bldg. J, Ste 100 Tucker, Georgia 30084

> «Name» «Address» «City», «State» «Zip»

First Name	Last Name	Email	Registration Time Approval Status	
Theresia	Snelling	tmsnelling@aol.com	5/31/2022 17:12 approved	
Matt	Leatherman	grammymix@gmail.com	6/2/2022 8:03 approved	
Virginia	Kevorkian	Ginny.kevorkian@comcast.net	6/5/2022 16:10 approved	
Eric	Gronberg	erics.junk@comcast.net	6/6/2022 16:25 approved	
Brenda	Hadden	404bhadden@gmail.com	6/8/2022 20:29 approved	
Monica	Morgan	monicamorgan180@gmail.com	6/9/2022 8:38 approved	
Laurie	Wright	lauriewright13@hotmail.com	6/14/2022 8:42 approved	
Jody	Steinberg	jody@jodysteinberg.com	6/15/2022 18:52 approved	
Theresa	Same	t_same@bellsouth.net	6/21/2022 19:27 approved	
Teresa	Curry	teresacurry@axiscompanies.com	6/22/2022 9:59 approved	
Danielle	Wiggins	D.stiner@hotmail.com	6/22/2022 18:50 approved	
ayaz		alienterprise87@gmail.com	6/22/2022 19:05 approved	
Todd	Ellis	Tellis@naibg.com	6/22/2022 19:17 approved	
Alice		a2burf@yahoo.com	6/22/2022 19:19 approved	
Emily	Ragan	eragan@hutton.build	6/22/2022 19:23 approved	
Joshua	Mahoney	jsm@battlelawpc.com	6/22/2022 19:25 approved	
Victoria	Webb	vic@furiousdreams.com	6/22/2022 19:34 approved	



404.371.2155 (o) 404.371.4556 (f) DeKalbCountyGa.gov

Clark Harrison Building 330 W. Ponce de Leon Ave Decatur, GA 30030

DEPARTMENT OF PLANNING & SUSTAINABILITY

AUTHORIZATION

The property owner should complete this form or a similar, signed and notarized form if the individual who will file the application with the County is not the property owner.

TO WHOM IT MAY CON	CERN:	
(I), (WE),Name of Owner(s)	Karimshah Inc	
	he subject property described below or attached here	by delegate authority to
	ModWash, LLC c/o Battle Law, P.C. Name of Applicant or Representative	3
nskeugh	By: Owner	NOTARY June 10, 2023
Votary Public		NO N
Notary Public Notary Public	Owner	June 10, 2023 COUNTY
Notary Public Notary Public Notary Public		June 10, 2023 COUNTY

2022064867 DEED BOOK 30283 Pg 359 Filed and Recorded: 4/21/2022 4:54:00 PM

Recording Fee: \$25.00

Prepared By: 0774331956 7067927936

After recording please return to: Zain N. Kapadia, Esq. Kapadia & Naik, Attorney at Law, LLC 7000 Central Pkwy, Suite 1100 Atlanta, Georgia 30328 DeKalb County Tax Parcel ID: 18 063 03 027

STATE OF GEORGIA

COUNTY OF GWINNETT

EXECUTOR'S DEED

THIS INDENTURE is made this 13th day of April, 2022, by and between AYAZ ALI, not individually, but as Independent Executor under the Last Will and Testament of Ashiq Ali Vansi a/k/a Ashiq Ali Sadruddin, late of Gwinnett County, Georgia (hereinafter referred to as the "Deceased"), (the aforesaid, as party of the first part, hereinafter called "Grantor"), and AYAZ ALI, a Georgia resident, as party of the second part, hereinafter called Grantee (the terms, "Grantor" and "Grantee" to include their respective heirs, successors, successors-in-title, heirs, executors, administrators, legal representatives, and assigns where the context requires or permits).

WITNESSESTH:

Grantor, acting under and by virtue of the power and authority contained in the will of the Deceased, it having been duly probated in solemn form on October 26, 2021, in Gwinnett County, Georgia, and subsequently amended to correct the omission of the Deceased's previous surname, and recorded as part of the records of the Probate Court of Gwinnett County, Georgia, on November 3, 2021, FOR AND IN CONSIDERATION of the sum of Ten Dollars (\$10.00) in hand paid to Grantor by Grantee at and before the execution, sealing and delivery hereof, and other good and valuable consideration, the receipt and sufficiency of which are hereby acknowledged, Grantor has granted, bargained, sold, aliened, conveyed and confirmed, and by these presents does grant, bargain, sell, alien, convey and confirm unto Grantee, and the successors, legal representatives and assigns of Grantee, all that certain real property lying and being in DeKalb County, Georgia, being more particularly described on Exhibit "A", attached hereto and incorporated herein by reference, subject only to those matters set forth on Exhibit "B".

TO HAVE AND TO HOLD the said tract or parcel of land unto the said Grantee, its successors and assigns, so that neither the said Grantor nor its heirs, successors or assigns, nor any person claiming under it shall at any time, claim or demand any right, title or interest to the aforesaid described tract or parcel of land or its appurtenances.

{SIGNATURE APPEARS ON THE FOLLOWING PAGE}

IN WITNESS WHEREOF, Grantor has signed and sealed this Executor's Deed as of the day and year first above written.

Signed, sealed and delivered in the presence of:

Munula Witness

Pring Name: Murila Goawalla.

Manie. 1 110 000 . 270000

Notary Public

Commission Expires: 2/16/2025 (AFFIX NOTARY SEAL)

_____(SEAL)

AYAZ ALI, not Individually, but as Independent Executor under the Last Will and Testament of Ashiq Ali Vansi a/k/a Ashiq Ali Sadruddin




EXHIBIT "A" LEGAL DESCRIPTION

All That Tract of parcel of land lying and being in Land Lot 63 of the 18th District, Dekalb County, Georgia, being more particularly described as follows:

Beginning at a concrete right-of-way monument found at the intersection of the easterly right-of-way (100 feet from centerline) of Lawrenceville Highway and the southerly right-of-way (30 feet from centerline) of Scottdale Road; thence South 54 degrees 25 minutes 09 seconds East 231.28 feet along the southerly right-of-way of Scottdale Road to a 1/2" rebar set; thence South 35 degrees 56 minutes 27 seconds West 220.94 feet to a 1/2" rebar set; thence North 47 degrees 58 minutes 56 seconds West 275.00 feet to a 1/2" rebar set on the easterly right-of-way (56 feet from centerline) of Lawrenceville Highway; thence North 35 degrees 28 minutes 57 seconds East 130.61 feet along said right-of-way to a concrete right-of-way monument (56 feet from centerline); thence continuing along the easterly right-of-way of Lawrenceville Highway North 64 degrees 19 minutes 14 seconds East 40.27 feet to a concrete right-of-way monument found at (75 feet from centerline of Lawrenceville Highway); thence continuing along the southeasterly right-of way of Lawrenceville Highway South 85 degrees 06 minutes 28 seconds East 29.17 feet to the Point of Beginning; said tract containing 1.27 acres, all according to a plat of survey prepared by Donald W. Harkleroad & Associates, Inc. dated July 21, 1984.

LESS AND EXCEPT SO MUCH OF SAID PROPERTY AS HAS BEEN USED IN WIDENING ANY RIGHT-OF-WAY OF TAKEN BY CONDEMNATION OR CONVEYED BY DEED.

2022064867 DEED BOOK 30283 Pg 362 Debra DeBerry Clerk of Superior Court DeKalb County, Georgia

EXHIBIT "B"

TITLE EXCEPTIONS

- Ad valorem real property taxes for the year 2022 not due and payable.
- 2. Present and future zoning laws, ordinances, resolutions, orders and regulations of all municipal, county, state or federal governments having jurisdiction over the Property and the use of improvements thereon (including any violations thereof).
- The lien of any unpaid water charges and sewer rents for the year 2022.
- The lien of all unpaid assessments encumbering the Property on the date hereof.
- 5. The lien of all unpaid assessments which first encumber the Property subsequent to the date hereof, and installments thereof.
- 6. All liens and encumbrances resulting from the investigations by and activities of Grantee or its representatives upon the Property prior to the date hereof.
- 7. Building codes heretofore or hereafter adopted by any public agency (including any violations thereof).
- All casements, restrictions, and other matters of record.
- All matters which would be disclosed by an accurate and current survey and inspection of the Property.
- 10. That certain billboard lease affecting a portion of the Property dated July 22, 1999, with Lamar Companies as tenant.

2022065885 DEED BOOK 30284 Pg 624 Filed and Recorded: 4/22/2022 11:22:00 AM

Recording Fee: \$25.00

Prepared By: 0774331956 7067927936

After recording please return to: Zain N. Kapadia, Esq. Kapadia & Naik, Attorney at Law, LLC 7000 Central Pkwy, Suite 1100 Atlanta, Georgia 30328 DeKalb County Tax Parcel ID: 18 063 03 027

STATE OF GEORGIA

COUNTY OF GWINNETT

LIMITED WARRANTY DEED

THIS INDENTURE is made this 13th day of April, 2022, by and between AYAZ ALI, a Georgia resident, (the aforesaid, as party of the first part, hereinafter called "Grantor"), and KARIMSHAH, INC., a Georgia corporation, as party of the second part, hereinafter called Grantee (the terms, "Grantor" and "Grantee" to include their respective heirs, successors, successors-in-title, heirs, executors, administrators, legal representatives, and assigns where the context requires or permits).

WITNESSESTH:

FOR AND IN CONSIDERATION of the sum of Ten Dollars (\$10.00) in hand paid to Grantor by Grantee at and before the execution, sealing and delivery hereof, and other good and valuable consideration, the receipt and sufficiency of which are hereby acknowledged, Grantor has granted, bargained, sold, aliened, conveyed and confirmed, and by these presents does grant, bargain, sell, alien, convey and confirm unto Grantee, and the successors and assigns of Grantee that certain property located in DeKalb County, Georgia, more particularly described on Exhibit "A" attached hereto and incorporated herein by reference (the "Property").

TO HAVE AND TO HOLD said Property, together with any and all of the rights, members and appurtenances thereof to the same being, belonging or in anywise appertaining to the only proper use, benefit and behalf of Grantee forever, in fee simple, subject only to those matters set forth on Exhibit "B"; and

GRANTOR SHALL WARRANT and forever defend the right and title to said Property unto Grantee, and the successors and assigns of Grantee, against the claims of all persons whomsoever, claiming by, through or under Grantor, but not otherwise.

IN WITNESS WHEREOF, Grantor has executed and sealed this indenture, and delivered this indenture to Grantee, the day and year first written above.

{SIGNATURE APPEARS ON THE FOLLOWING PAGE}

(SEAL)

IN WITNESS WHEREOF, Grantor has signed and sealed this Limited Warranty Deed as of the day and year first above written.

Signed, sealed and delivered in the presence of:

Muruo
Unofficial Witness

AYAZ ALI,
a Georgia resident

By:
Notary Public

My Commission Expires: 2/16/2025

(NOTARIAL SEAL)



EXHIBIT "A" LEGAL DESCRIPTION

All That Tract of parcel of land lying and being in Land Lot 63 of the 18th District, Dekalb County, Georgia, being more particularly described as follows:

Beginning at a concrete right-of-way monument found at the intersection of the easterly right-of-way (100 feet from centerline) of Lawrenceville Highway and the southerly right-of-way (30 feet from centerline) of Scottdale Road; thence South 54 degrees 25 minutes 09 seconds East 231.28 feet along the southerly right-of-way of Scottdale Road to a 1/2" rebar set; thence South 35 degrees 56 minutes 27 seconds West 220.94 feet to a 1/2" rebar set; thence North 47 degrees 58 minutes 56 seconds West 275.00 feet to a 1/2" rebar set on the easterly right-of-way (56 feet from centerline) of Lawrenceville Highway; thence North 35 degrees 28 minutes 57 seconds East 130.61 feet along said right-of-way to a concrete right-of-way monument (56 feet from centerline); thence continuing along the easterly right-of-way of Lawrenceville Highway North 64 degrees 19 minutes 14 seconds East 40.27 feet to a concrete right-of-way monument found at (75 feet from centerline of Lawrenceville Highway); thence continuing along the southeasterly right-of way of Lawrenceville Highway South 85 degrees 06 minutes 28 seconds East 29.17 feet to the Point of Beginning; said tract containing 1.27 acres, all according to a plat of survey prepared by Donald W. Harkleroad & Associates, Inc. dated July 21, 1984.

LESS AND EXCEPT SO MUCH OF SAID PROPERTY AS HAS BEEN USED IN WIDENING ANY RIGHT-OF-WAY OF TAKEN BY CONDEMNATION OR CONVEYED BY DEED.

2022065885 DEED BOOK 30284 Pg 627 Debra DeBerry Clerk of Superior Court DeKalb County, Georgia

EXHIBIT "B"

TITLE EXCEPTIONS

- Ad valorem real property taxes for the year 2022 not due and payable.
- 2. Present and future zoning laws, ordinances, resolutions, orders and regulations of all municipal, county, state or federal governments having jurisdiction over the Property and the use of improvements thereon (including any violations thereof).
- The lien of any unpaid water charges and sewer rents for the year 2022.
- The lien of all unpaid assessments encumbering the Property on the date hereof.
- 5. The lien of all unpaid assessments which first encumber the Property subsequent to the date hereof, and installments thereof.
- 6. All liens and encumbrances resulting from the investigations by and activities of Grantee or its representatives upon the Property prior to the date hereof.
- 7. Building codes heretofore or hereafter adopted by any public agency (including any violations thereof).
- 8. All casements, restrictions, and other matters of record.
- All matters which would be disclosed by an accurate and current survey and inspection of the Property.
- 10. That certain billboard lease affecting a portion of the Property dated July 22, 1999, with Lamar Companies as tenant.

EFFECTIVE DATE OF COMMITMENT: MAY 24, 2022 AT 5:00 P.M. 3. SPECIAL EXCEPTIONS:

(g) EASEMENT FROM ED S. COOK TO GEORGIA POWER COMPANY, FILED FOR RECORD JANUARY 9, 1947 AT 12:00 NOON, RECORDED IN DEED BOOK 668, PAGE 419, AFORESAID

SAID DOCUMENT DESCRIBES A RIGHT OF WAY FOR AN ELECTRIC TRANSMISSION LINE. SAID RIGHT OF WAY DOES NOT AFFECT THE SUBJECT PROPERTY.

(h) RIGHT-OF-WAY DEED FROM E. S. COOK TO DEKALB COUNTY, GEORGIA, DATED OCTOBER 17, 1950, FILED FOR RECORD OCTOBER 23, 1950 AT 9:00 A.M., RECORDED IN DEED BOOK 846, PAGE 47, AFORESAID RECORDS. SAID DOCUMENT DESCRIBES A CONVEYANCE OF PROPERTY FOR THE RIGHT OF WAY OF DEKALB INDUSTRIAL WAY. SAID CONVEYANCE DOES NOT AFFECT THE SUBJECT PROPERTY.

i) EASEMENT FOR RIGHT-OF-WAY FROM E. S. COOK TO GEORGIA POWER COMPANY, A CORPORATION, DATED OCTOBER 30, 1951, FILED FOR RECORD NOVEMBER 26, 1951 AT 9:00 A.M., RECORDED IN DEED BOOK 902, PAGE 553, AFORESAID

SAID DOCUMENT DESCRIBES A RIGHT OF WAY FOR AN ELECTRIC TRANSMISSION LINE. SAID RIGHT OF WAY DOES NOT AFFECT THE SUBJECT PROPERTY.

(j) PERMIT FOR ANCHORS, GUY POLES AND WIRES FROM DEKALB APARTMENTS INC. TO GEORGIA POWER COMPANY, A CORPORATION, DATED APRIL 20, 1959, FILED FOR RECORD MAY 5. 1959 AT 3:00 P.M., RECORDED IN DEED BOOK 1423, PAGE

241, AFORESAID RECORDS. SAID DOCUMENT DESCRIBES AN EASEMENT FOR 2 ANCHORS OR GUY POLES. SAID EASEMENT MAY AFFECT THE SUBJECT PROPERTY; DESCRIPTION TOO VAGUE TO DETERMINE RELATIONSHIP.

(k) EASEMENT FROM DEKALB APARTMENTS INC. TO GEORGIA POWER COMPANY, DATED DECEMBER 2, 1960, FILED FOR RECORD DECEMBER 15, 1960 AT 2:00 P.M., RECORDED IN DEED BOOK 1546, PAGE 433, AFORESAID RECORDS. SAID DOCUMENT DESCRIBES AN EASEMENT FOR AN ELECTRIC LINE. SAID EASEMENT MAY AFFECT THE SUBJECT PROPERTY;

(I) RIGHT-OF-WAY EASEMENT FROM DEKALB APARTMENTS INC. TO GEORGIA POWER COMPANY, DATED DECEMBER 7, 1961, FILED FOR RECORD JANUARY 9, 1962 AT 4:06 P.M., RECORDED IN DEED BOOK 1634, PAGE 373, AFORESAID RECORDS. SAID DOCUMENT DESCRIBES AN EASEMENT FOR AN ELECTRIC LINE. SAID EASEMENT DOES NOT AFFECT THE SUBJECT

DESCRIPTION TOO VAGUE TO DETERMINE RELATIONSHIP.

(m) RIGHT-OF-WAY EASEMENT FROM DEKALB APARTMENTS INC. TO GEORGIA POWER COMPANY, DATED DECEMBER 7, 1961, FILED FOR RECORD JANUARY 9, 1962 AT 4:06 P.M., RECORDED IN DEED BOOK 1634, PAGE 375, AFORESAID RECORDS. SAID DOCUMENT DESCRIBES AN EASEMENT FOR AN ELECTRIC LINE. SAID EASEMENT DOES NOT AFFECT THE SUBJECT

(n) RIGHT-OF-WAY EASEMENT FROM DEKALB APARTMENTS INC. TO GEORGIA POWER COMPANY, DATED SEPTEMBER 16, 1963. FILED FOR RECORD SEPTEMBER 24, 1963 AT 11:10 A.M., RECORDED IN DEED BOOK 1812, PAGE 239, AFORESAID

SAID DOCUMENT DESCRIBES AN EASEMENT FOR AN ELECTRIC LINE. SAID EASEMENT DOES NOT AFFECT THE SUBJECT

LAND LOT 63, IN THE 18TH DISTRICT, IN DEKALB COUNTY, GEORGIA AND BEING MORE PARTICULARLY DESCRIBED AS FOLLOWS:

THE INTERSECTION OF THE EASTERLY RIGHT OF WAY OF LAWRENCEVILLE HIGHWAY (HAVING A VARIABLE WIDTH, PUBLICLY DEDICATED RIGHT OF WAY) AND THE SOUTHERLY RIGHT OF WAY OF JORDAN LANE (HAVING A 60 FOOT, PUBLICLY DEDICATED RIGHT OF WAY), SAID CONCRETE RIGHT OF WAY MONUMENT

HIGHWAY AND CONTINUING ALONG SAID RIGHT OF WAY OF JORDAN LANE SOUTH 54 DEGREES 43 MINUTES 48 SECONDS EAST A DISTANCE OF 231.48 FEET TO A 1/2-INCH REBAR SOUTH 35 DEGREES 42 MINUTES 43 SECONDS WEST A DISTANCE OF 220.94 FEET TO A 1/2-INCH REBAR FOUND; DISTANCE OF 275.00 FEET TO A 5/8-INCH CAPPED REBAR SET ON THE EASTERLY RIGHT OF WAY OF LAWRENCEVILLE HIGHWAY; THENCE CONTINUING ALONG SAID RIGHT OF WAY OF LAWRENCEVILLE HIGHWAY THE FOLLOWING COURSES AND DISTANCES: NORTH 35 DEGREES 05 MINUTES 25 SECONDS EAST A DISTANCE OF 138.59 FEET TO A CONCRETE RIGHT OF WAY MONUMENT FOUND; NORTH 64 DEGREES 02 MINUTES 20 SECONDS EAST A DISTANCE OF 40.27 FEET TO A 5/8-INCH CAPPED REBAR SET; SOUTH 87 DEGREES 35 MINUTES 26 SECONDS EAST A DISTANCE OF 29.17 FEET TO A CONCRETE RIGHT OF WAY MONUMENT FOUND, SAID CONCRETE RIGHT OF WAY MONUMENT BEING THE TRUE POINT OF BEGINNING.

SAID TRACT OR PARCEL OF LAND CONTAINING 1.274 ACRES (55,497 SQUARE FEET).

SURVEYOR'S CERTIFICATION

THIS PLAT IS A RETRACEMENT OF AN EXISTING PARCEL OR PARCEL OR MAKE ANY CHANGES TO ANY REAL PROPERTY MAPS, PLATS, OR OTHER INSTRUMENTS WHICH CREATED THE PLAT DOES NOT IMPLY APPROVAL OF ANY LOCAL JURISDICTION, OR REQUIREMENTS. OR SUITABILITY FOR ANY USE OR PURPOSE (THE LAND. FURTHERMORE, THE UNDERSIGNED LAND SURVEYOR CERTIFIES THAT THIS PLAT COMPLIES WITH THE MINIMUM TECHNICAL STANDARDS FOR PROPERTY SURVEYS IN GEORGIA AS SET FORTH IN THE RULES AND REGULATIONS OF THE GEORGIA BOARD OF REGISTRATION FOR PROFESSIONAL ENGINEERS AND LAND SURVEYORS AND AS SET FORTH IN O.C.G.A. SECTION

TO MODWASH, LLC, A DELAWARE LIMITED LIABILITY COMPANY AND FIDELITY NATIONAL TITLE INSURANCE COMPANY:

THIS IS TO CERTIFY THAT THIS MAP OR PLAT AND THE SURVEY ON WHICH IT IS BASED WERE MADE IN ACCORDANCE WITH THE 2021 MINIMUM STANDARD DETAIL REQUIREMENTS FOR ALTA/NSPS LAND TITLE SURVEYS, JOINTLY ESTABLISHED AND ADOPTED BY ALTA AND NSPS, AND INCLUDES ITEMS 1-6(A), 8-9, 11(A), 13,

(o) PERMIT FOR ANCHORS, GUY POLES AND WIRES FROM DEKALB APARTMENTS INC. TO GEORGIA POWER COMPANY, A CORPORATION. DATED MARCH 18. 1965. FILED FOR RECORD APRIL 27, 1965 AT 3:30 P.M., RECORDED IN DEED BOOK 1981, PAGE 775, AFORESAID RECORDS. SAID DOCUMENT DESCRIBES AN EASEMENT FOR 3 ANCHORS OR

(p) RIGHT OF WAY DEED FROM DEKALB APARTMENTS INC. TO STATE HIGHWAY DEPARTMENT OF GEORGIA, DATED APRIL 1,

SAID DOCUMENT DESCRIBES A CONVEYANCE OF PROPERTY FOR EASEMENTS FOR SLOPES AND UTILITIES. SAID CONVEYANCE DOES NOT AFFECT THE SUBJECT PROPERTY. SAID EASEMENT

(q) RIGHT OF WAY DEED FROM DEKALB APARTMENTS INC. TO STATE HIGHWAY DEPARTMENT OF GEORGIA, DATED MAY 13, 1966, FILED FOR RECORD MAY 16, 1966 AT 10:00 A.M., RECORDED IN DEED BOOK 2100, PAGE 539, AFORESAID

RECORDS. SAID DOCUMENT DESCRIBES A CONVEYANCE OF PROPERTY FOR THE RIGHT OF WAY OF STATE ROUTE 8. ALSO INCLUDES

DEED BOOK 4292, PAGE 226, AFORESAID RECORDS. SAID DOCUMENT DESCRIBES AN EASEMENT FOR AN ELECTRIC LINE. SAID EASEMENT DOES AFFECT THE SUBJECT PROPERTY

AND IS BLANKET IN NATURE; UNABLE TO PLOT. (s) CONVEYANCE OF ACCESS RIGHTS FROM J.E.M.

RECORD APRIL 23, 1985 AT 8:30 A.M., RECORDED IN DEED BOOK 5195, PAGE 184, AFORESAID RECORDS. SAID DOCUMENT DESCRIBES A CONVEYANCE OF ACCESS RIGHTS ALONG THE RIGHT OF WAY OF STATE ROUTE 8. SAID CONVEYANCE MAY AFFECT THE SUBJECT PROPERTY, UNABLE TO DETERMINE RELATIONSHIP DUE TO MISSING DESCRIPTION.

(t) EASEMENT FROM ATLANTA BIG BOY MANAGEMENT TO JUNE 3, 1985, RECORDED IN DEED BOOK 5221, PAGE 739,

SAID DOCUMENT DESCRIBES AN EASEMENT FOR AN ELECTRIC LINE. SAID EASEMENT DOES AFFECT THE SUBJECT PROPERTY AND IS BLANKET IN NATURE; UNABLE TO PLOT.

("TENANT"), DATED JULY 22, 1999. SAID LEASE NOT PROVIDED; UNABLE TO DETERMINE RELATIONSHIP.

PLAT RECORDED IN PLAT BOOK 17, PAGE 94-A, AFORESAID

THE SUBJECT PROPERTY. (w) ALL THOSE MATTERS AS DISCLOSED BY THAT CERTAIN

LEGAL DESCRIPTION

ALL THAT TRACT OR PARCEL OF LAND LYING AND BEING IN

OMMENCING AT A CONCRETE RIGHT OF WAY MONUMENT AT

THENCE LEAVING SAID RIGHT OF WAY OF LAWRENCEVILLE

PARCELS OF LAND AND DOES NOT SUBDIVIDE OR CREATE A NEW BOUNDARIES. THE RECORDING INFORMATION OF THE DOCUMENTS PARCEL OR PARCELS ARE STATED HEREON. RECORDATION OF THIS AVAILABILITY OF PERMITS, COMPLIANCE WITH LOCAL REGULATIONS

16-17, AND 19 OF TABLE A THEREOF. THE FIELD WORK WAS COMPLETED ON JUNE 16, 2022.

GUY POLES. SAID EASEMENT DOES NOT AFFECT THE SUBJECT 1966, FILED FOR RECORD APRIL 5, 1966 AT 9:30 A.M., RECORDED IN DEED BOOK 2090, PAGE 20, AFORESAID RECORDS. THE RIGHT OF WAY OF STATE ROUTE 8. ALSO INCLUDES DOES AFFECT THE SUBJECT PROPERTY AS SHOWN.

EASEMENTS FOR SLOPES AND UTILITIES. SAID CONVEYANCE AND EASEMENT DO NOT AFFECT THE SUBJECT PROPERTY. (r) RIGHT-OF-WAY EASEMENT FROM DEKALB APARTMENTS, INC. TO GEORGIA POWER COMPANY, DATED FEBRUARY 22, 1980, FILED FOR RECORD JULY 2, 1980 AT 1:19 P.M., RECORDED IN

ENTERPRISES, INC. TO DEPARTMENT OF TRANSPORTATION, STATE OF GEORGIA, DATED JANUARY 24, 1985, FILED FOR

GEORGIA POWER COMPANY, DATED MARCH 19, 1985, RECORDED AFORESAID RECORDS.

(u) UNRECORDED BILLBOARD LEASE WITH LAMAR COMPANIES

(v) ALL THOSE MATTERS AS DISCLOSED BY THAT CERTAIN

SAID PLAT CONTAINS NO ADDITIONAL MATTERS THAT AFFECT

TOP=947.42

INV IN(A) = 942.19

INV IN(B) = 945.92 $INV\ IN(C) = 942.57$

INV OUT=942.07

X)948.97

SAID PLAT CONTAINS NO ADDITIONAL MATTERS THAT AFFECT THE SUBJECT PROPERTY.

PLAT RECORDED IN PLAT BOOK 22, PAGE 84, AFORESAID

BEING THE TRUE POINT OF BEGINNING.

FOUND; THENCE LEAVING SAID RIGHT OF WAY OF JORDAN LANE THENCE NORTH 48 DEGREES 12 MINUTES 40 SECONDS WEST A

PER ITEMS 6(A) AND 6(B) OF THE 2021 ALTA/NSPS LAND TITLE SÚRVEY MINIMUM STANDARD DETAÍL REQUIREMENTS, SETBACKS AND OTHER ZONING RESTRICTIONS/REQUIREMENTS CANNOT BE LISTED UNLESS A ZÓNING REPORT OR LETTER STATING SAID RESTRICTIONS/REQUIREMENTS IS PROVIDED.

GRAPHIC SCALE 1 Inch = 30 Feet

UTILITY CONTACTS

DEKALB COUNTY WATER 404-*731-3562* ATLANTA GAS LIGHT

470-259-1672 <u>POWER</u> GEORGIA POWER 404-506-6539

LINE TABLE

COMMUNICATION 305-409-1542 COMCAST 912-402-8531

> DEKALB COUNTY TRAFFIC *404–297–3947* VERIZION BUSINESS (MCI FACILITIES) *800–624–9675*

> > ZAYO FIBER SOLUTIONS

470-249-5124 EVIDENCE OF EARTH MOVING WORK, BUILDING CONSTRUCTION OR

> EVIDENCE OF STREET OR SIDEWALK REPAIRS. 14) AT THE TIME OF THE SURVEY, THERE WAS NO OBSERVABLE EVIDENCE OF THE SITE BEING USED AS A SOLID WASTE DUMP,

15) SUBJECT PROPERTY HAS DIRECT ACCESS TO LAWRENCEVILLE HIGHWAY & JORDAN LANE, BEING A PUBLICLY DEDICATED RIGHT OF

16) SUBJECT PROPERTY IS CONTIGUOUS TO ALL ADJACENT PROPERTIES AND RIGHTS OF WAY. NO GAPS, GORES, OR OVERLAPS ARE KNOWN TO EXISTS.

———— PROPERTY LINE --- OVERHANG/AWNING RECORD CALLS (BEARING/DISTANCE) ---- BUILDING SETBACK LINE BUILDING SETBACK LINE INDEX CONTOUR MINOR CONTOUR SPOT ELEVATION WATER LINE OVERHEAD UTILITY LINE GAS LINE SANITARY SEWER LINE USE UNDERGROUND ELECTRIC LINE UNDERGROUND TELEPHONE LIN — X — X — FENCE LINE STORM DRAIN PIPE WATER VALVE WATER METER FIRE HYDRAN1 GAS METER POWER METER SANITARY SEWER MANHOLE

DROP INLET

CAPPED REBAR

FOUND

LIGHT POLE

SIGNAL POLE

SINGLE-WING CATCH BASIN

CONCRETE R/W MONUMENT

SWCB ____o

CRB

CRWM

SURVEY NOTES

1) PROPERTY SHOWN HEREON WAS SURVEYED JUNE 16, 2022. 2) THE FIELD DATA UPON WHICH THIS PLAT IS BASED HAS A CLOSURE OF 1' IN 42,734' WITH AN ANGULAR ERROR OF 3.21 SECONDS PER ANGLE POINT AND WAS ADJUSTED USING THE LEAST SQUARES METHOD.

3) A SOKKIA IX TOTAL STATION, CARLSON BRX7 GPS RECEIVER, AND CARLSON SURVEYOR+ DATA COLLECTOR WERE USED FOR FIELD SURVEY MEASUREMENTS.

4) THIS PLAT HAS A MAP CLOSURE OF 1' IN 199,058'.

5) SAID DESCRIBED PROPERTY IS LOCATED WITHIN AN AREA HAVING A ZONE DESIGNATION X ON FLOOD INSURANCE RATE MAP NO. 13089C0067K, WITH A DATE OF IDENTIFICATION OF AUGUST 15, 2019. FOR COMMUNITY NUMBER 130065. IN DEKALB COUNTY UNINCORPORATED, STATE OF GEORGIA, WHICH IS THE CURRENT FLOOD INSURANCE RATE MAP FOR THE COMMUNITY IN WHICH SAID PROPERTY IS SITUATED.

6) CONTROL AND BEARING BASIS FOR THIS SURVEY WERE ÉSTABLISHED USING A CARLSON BRX7 GPS RECEIVER UTILIZING OPUS-S FOR POST PROCESSING. THE RELATIVE POSITIONAL ACCURACY, AS CALCULATED ACCORDING TO THE FEDERAL GEOGRAPHIC DATA COMMITTEE PART 3: NATIONAL STANDARD FOR SPATIAL DATA ACCURACY, IS .03 FEET HORIZONTAL AND .05 FEET VERTICAL AT THE 95% CONFIDENCE LEVEL.

7) UTILITIES SHOWN PER MARKINGS PLACED BY UTILITY-MARKING, L.L.C.. UTILITIES OTHER THAN THOSE SHOWN HEREON MAY EXIST. LOWERY & ASSOCIATES MAKES NO GUARANTEE AS TO THE EXISTENCE OR NON-EXISTENCE OF SAID UTILITIES.

8) NO OBSERVED EVIDENCE OF CEMETERIES, GRAVESITES, AND/OR BURIAL GROUNDS AT TIME OF SURVEY.

9) PROPERTY SHOWN HEREON LIES WITHIN THE RECORD DESCRIPTION AS STATED IN GENERAL WARRANTY DEED RECORDED IN DEED BOOK 30284, PAGE 624, DEKALB COUNTY RECORDS. 10) THIS DESCRIBES THE SAME PROPERTY AS DESCRIBED IN

FIDELITY NATIONAL TITLE INSURANCE COMPANY COMMITMENT

NO: 2-41637, DATED MAY 24, 2022, AT 5: 00PM.

11) NO ENCROACHMENTS OTHER THAN THOSE SHOWN HEREON WERE OBSERVABLE AT TIME OF SURVEY. 12) AT THE TIME OF THE SURVEY, THERE WAS NO OBSERVABLE

13) AT THE TIME OF THE SURVEY THERE WERE NO PROPOSED CHANGES IN STREET RIGHT OF WAY LINES OR OBSERVABLE

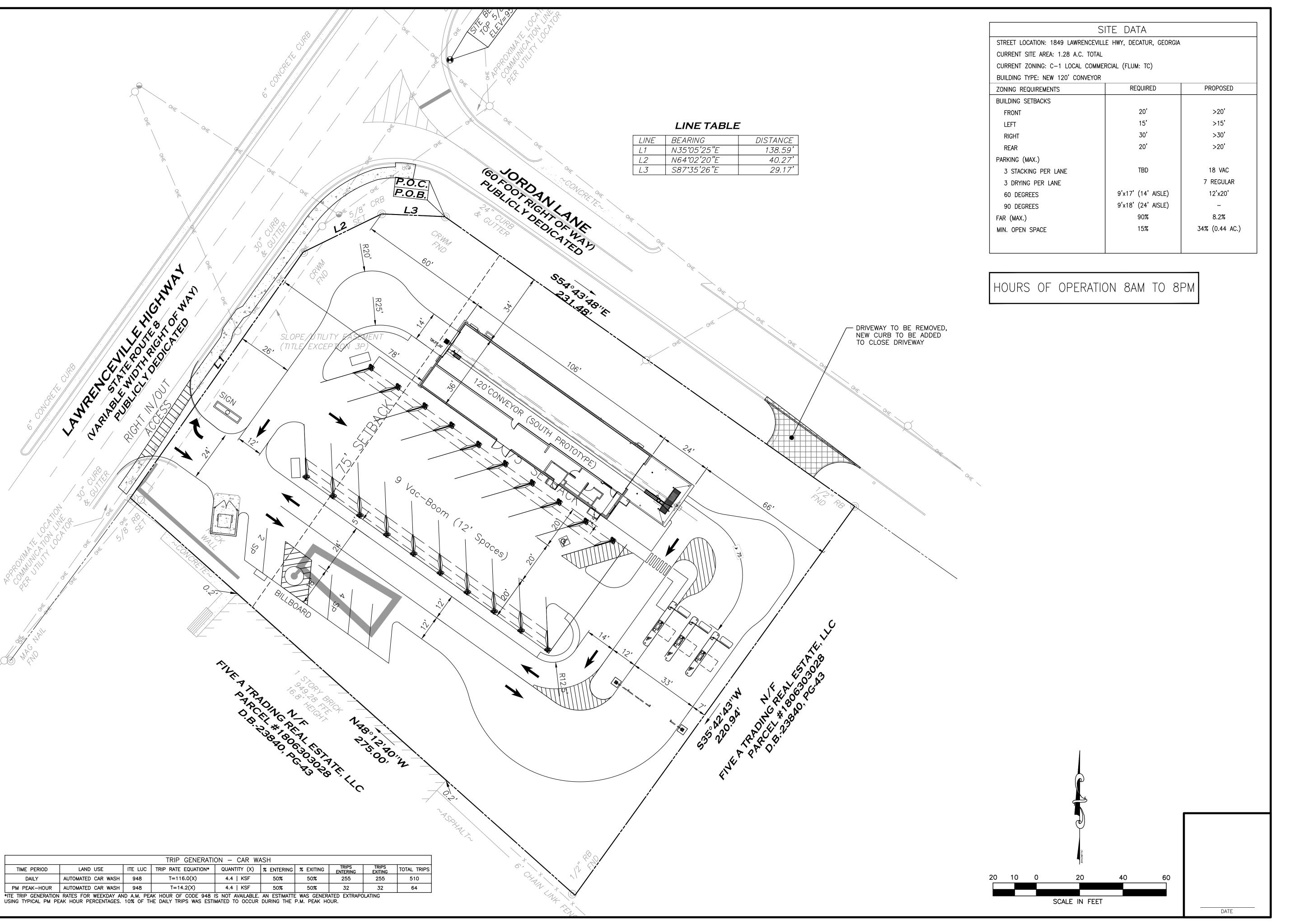
SUMP OR SANITARY LANDFILL.


REVISIONS

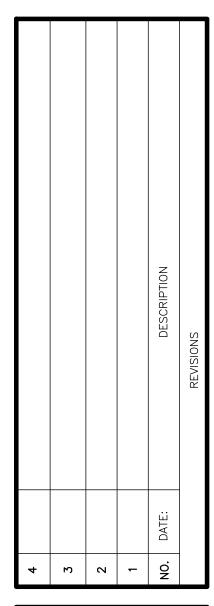
DESCRIPTION

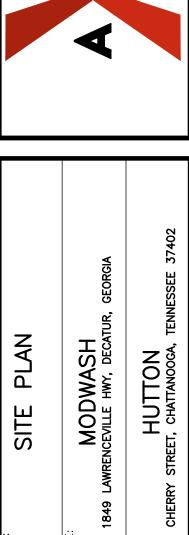
DATE: JUNE 22, 2022 OB #: 223837 CALE: 1"=30'

DRAWN BY: H. FISHER

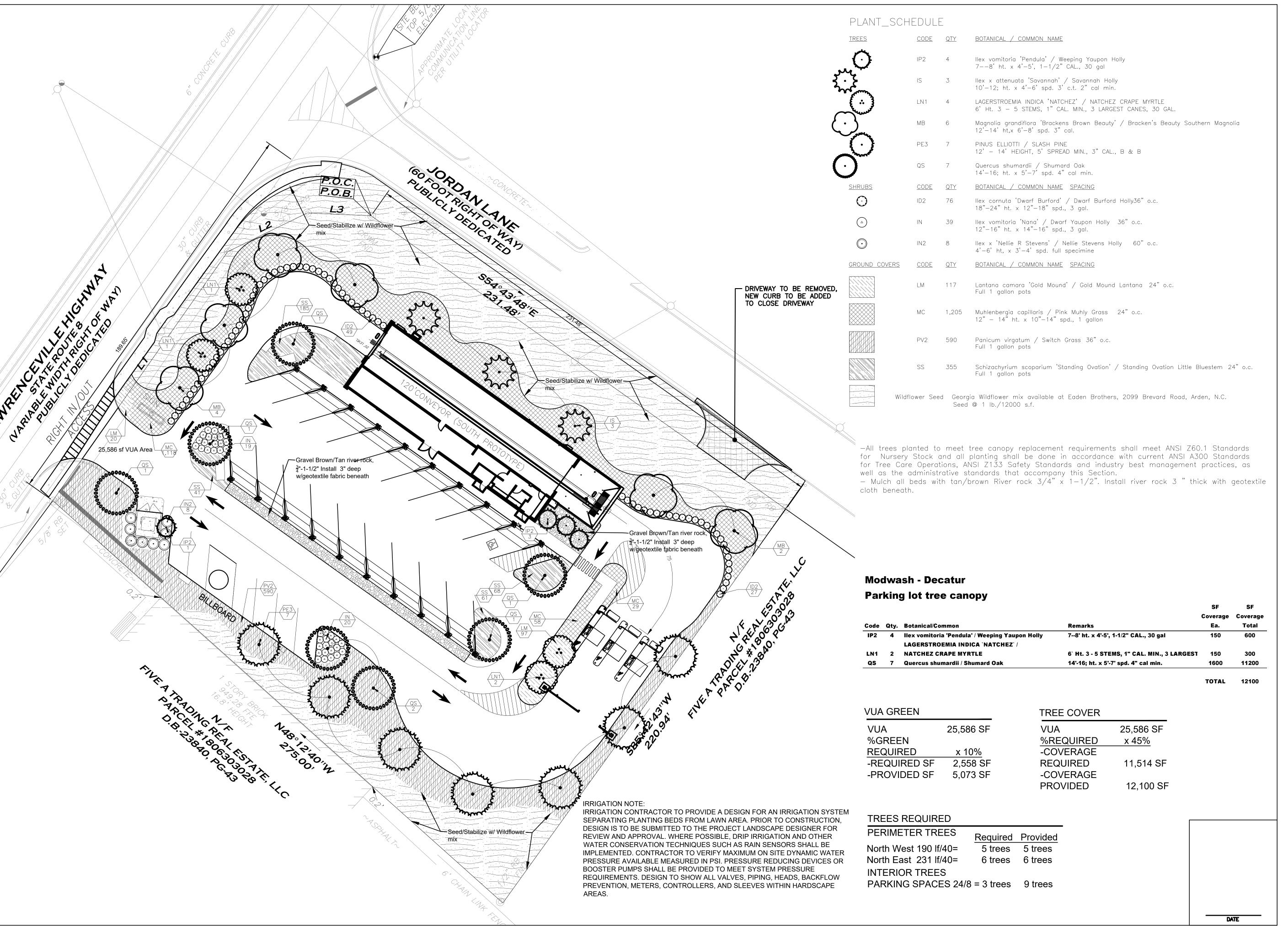










ROJECT NO.: PROJ. MGR.:				
	LW			
ATE:	DRWN. BY:			
06.07.22 LW				
CALE:	CHKD. BY:			
AS NOTED LW				
RAWING SERIES:				
SITE				
HEET NO.				
C-2.0				



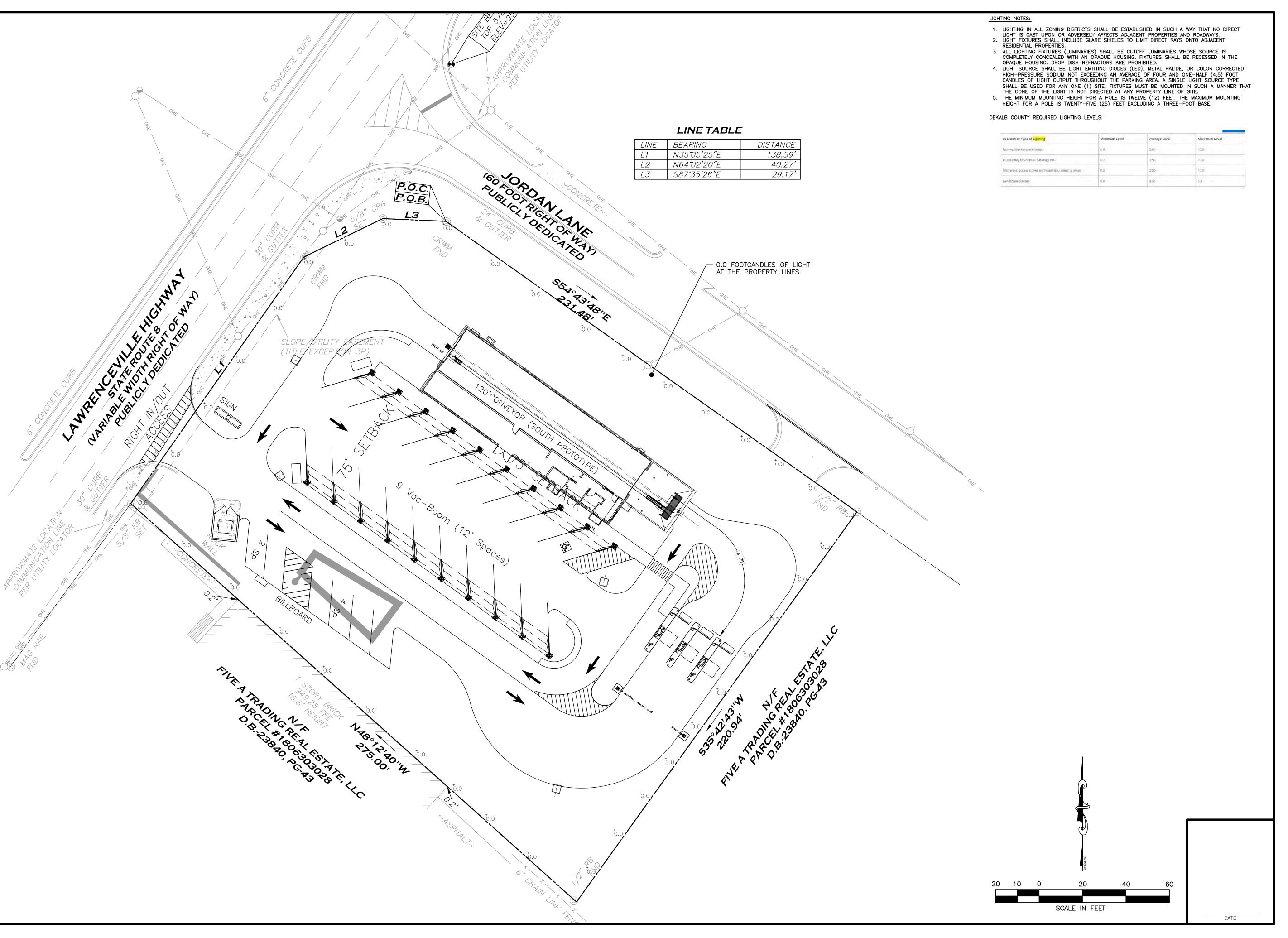







PROJECT NAME: MODWASH 1849 LAWRENCEVILLE HWY, DECATUR, GEORGIA CLIENT: HUTTON	136 CHERRY SIREE!, CHALIANOUGA, IENNESSEE 5/402
---	---

PROJECT NO.:	PROJ. MGR.:
	LW
DATE:	DRWN. BY:
06.29.22	JDV
SCALE:	CHKD. BY:
AS NOTED	l LW
DRAWING SERIES: LANDS	CAPE



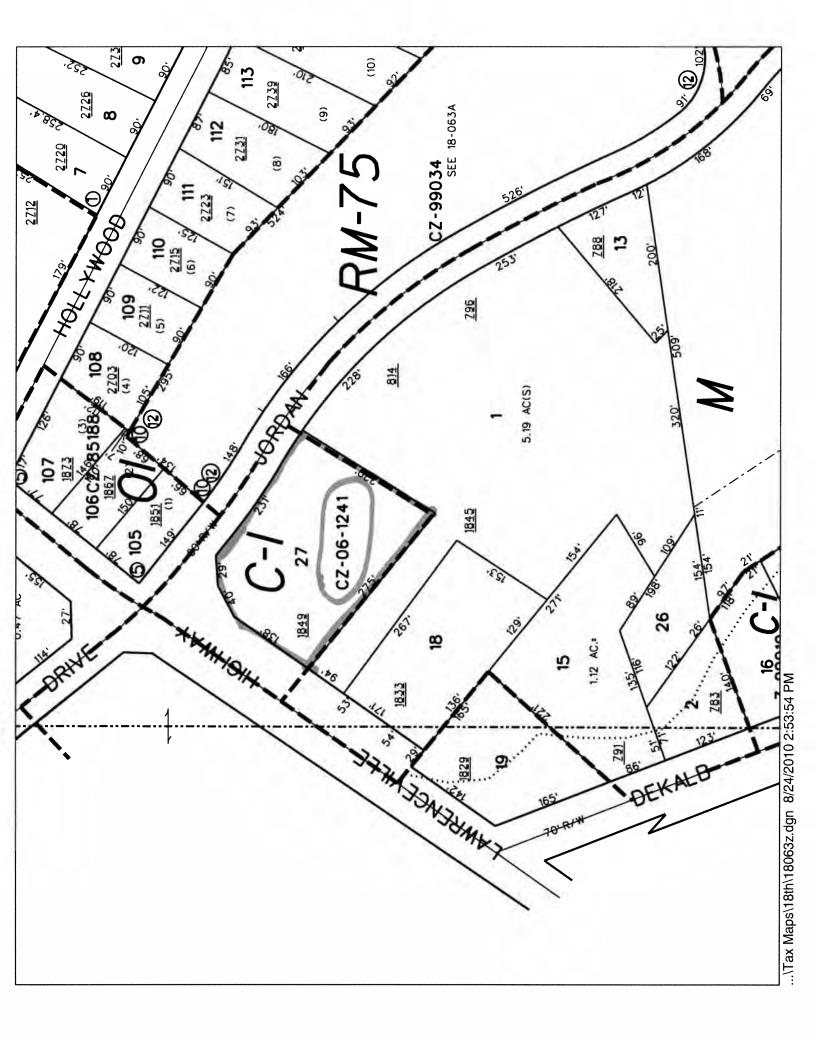


DESCRIPTION	DATE:
DESCRIPTION	



LIGHTING PLAN	PROJECT NAME:	MODWASH	1849 LAWRENCEVILLE HWY, DECATUR, GEORGIA	CLIENT:	HUIION 736 CHERRY STREET, CHATTANOOGA, TENNESSEE 37402	
OJECT NO				DD∩ I	MCP ·	-

PROJECT NO.:	PROJ. MGR.:		
	LW		
DATE:	DRWN. BY:		
06.07.22	LW		
SCALE:	CHKD. BY:		
AS NOTED	LW		
DRAWING SERIES:			
LIGHT	ING		
SHEET NO.			
C-5.0			



DEKALB COUNTY

ITEM NO.	
I I KOMI I TO.	

BOARD OF COMMISSIONERS

ZONING AGENDA / MINUTES

MEETING DATE: June 27, 2006

ACTION TYPE ORDINANCE

SUBJECT: Rezone – Chung C. Chang

HEARING TYPE
PUBLIC HEARING

COMMISSION DISTRICTS: 4 & 6

DEPARTMENT: Planning	PUBLIC HEARING: ✓ YES □ NO
ATTACHMENT: ✓ YES □ No	INFORMATION Patrick Ejike/Kevin Hunter CONTACT:
PAGES: 19	PHONE NUMBER: (404) 371-2155

Deferred from 5/23/06 for a public hearing.

PURPOSE:

Z-06-1241

Application of Chung C. Chang to rezone property from M to C-1. The property is located on the southeast corner of Lawrenceville Highway and Jordan Lane. The property has approximately 178 feet of frontage on Lawrenceville Highway and approximately 260 feet of frontage on Jordan Lane and contains 1.27 acres.

Subject Property: 18-063

RECOMMENDATION(S):

PLANNIG DEPARTMENT:

APPROVAL. Based on the submitted information as well as field investigation of the project site, it appears that the

proposed zoning amendment meets the minimum requirements of the zoning ordinance for approval of the zoning proposal. It should be noted that the submitted site plan depicts building setbacks that do not meet building requirements of the zoning ordinance. Therefore, approval cannot be conditioned on the submitted site plan. In any event, it is the recommendation of the Planning and Development Department that this application be "Approved".

PLANNING COMMISSION:

Denial.

COMMUNITY COUNCIL:

Other (No Quorum)


FOR USE BY COMMISSION OFFICE/CLERK ONLY

Δ	C	T	T	a	N	•	H ₂	1
23			1	v			114	·

MOTION was made by Commissioner Gannon, seconded by Commissioner Ellis, and passed 5-0-0-1, to approve with conditions and site plan submitted by Commissioner Gannon for the record, the rezoning application of Chung C. Chang. Commissioner Johnson was out of the room and not voting.

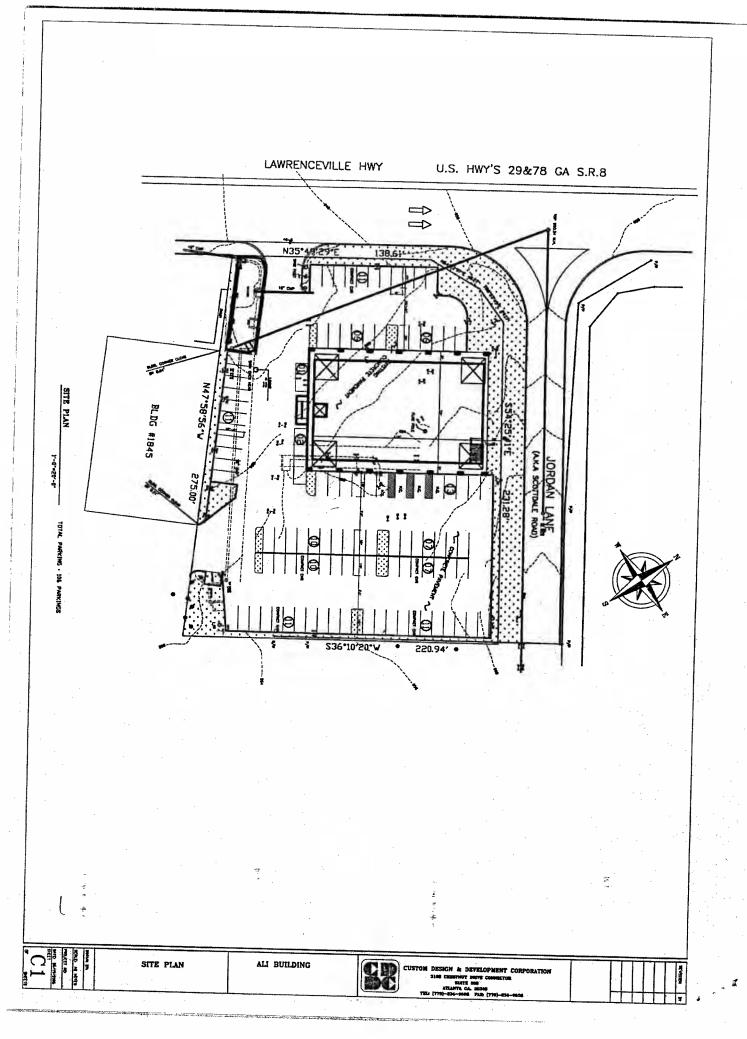
JUN 2 7 2006 ADOPTED:		CERTIFIED;	JUN 27	2006
Burel Tell	terrence also all or the de-	M	IN (DA)	(E)
PRESIDING OFFICER	abu ayu, saabaan iyaadh aasabaasa	CLERK,		
DEKALB COUNTY BOARD OF COM	IMISSIONERS	DEKALB CO OF COMMIS	UNTY BOARI SIONERS	D
FOR USE I	BY CHIEF EXI	ECUTIVE OFFI	CER ONLY	
A = 0000			. ,	
APPROVED:	VF	TOED:		
Verson Jones		TOED		
CHIEF EXECUTIVE OFFICER	CH	IEF EXECUTIV	'E OFFICER	
DEKALB COUNTY	DE	KALB COUNT	Y ·	
VETO STATEMENT ATTACHED: MINUTES: Charles Chang, 11020 Black Brook Driv McDonough, Ga. 30252, spoke in suppo	rt of the applica		a Moore, 23 Ha	ampton Street.
	FOR	AGAINST	ABSTAIN	ABSENT
DISTRICT 1 - ELAINE BOYER	X			
DISTRICT 1 - LEAINE BOTER DISTRICT 2 - GALE WALLDORFF	XX			
DISTRICT 3 - LARRY JOHNSON				X
DISTRICT 4 – BURRELL ELLIS	X			
DISTRICT 6 – KATHIE GANNON	X		**************************************	
DISTRICT 7 – CONNIE STOKES	X			

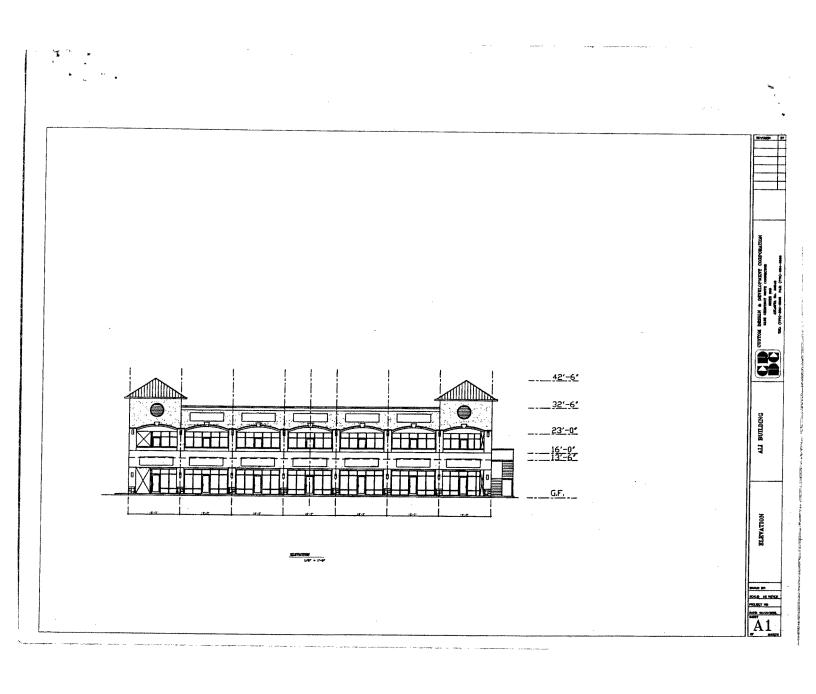
Z-06-1241 Chang/Ali	MAN .
$M \rightarrow C1$ District	4 – 6
	тем No. #-21 6 (27)
Approve with conditions:	CLERK'S OFFICE Of James
 Conditioned to office and retail uses only. No drive-thru restaurants or liquor/package stores Building to be set back in line with adjacent proper 	
4. Parking lot to include as many trees as code allows	•
egress and close access on Jordan Lane.	ming AM 10:3
5/23/86 Public Box	gu di
Me Chang	or ingress and
	1
These are the condition	
fa Mr Alix regoring.	grom
for Mr Alix regoring. M to C-1 on the	noning
of June 27 & Please	2 let
me Know is questions	
me Know ij questions Commisses	ione ANDN
404 -	011-4707



(c) Copyright 2003, Pictometry International

Z-06-1241







STATEMENT OF INTENT

and

Other Material Required by
DeKalb County Zoning Ordinance
For
A Major Modification of Conditions to allow for
An Express Luxury Car Wash

of

MODWASH, LLC. c/o Battle Law, P.C.

for

+/-1.26Acres of Land

Being 1849 Lawrenceville Highway DeKalb County, Georgia and Parcel Nos. 18 063 03 027

Submitted for Applicant by:

Michèle L. Battle, Esq.
Battle Law, P.C.
Habersham at Northlake, Building J, Suite 100
Tucker, Georgia 300384
(404) 601-7616 Phone
(404) 745-0045 Facsimile
mlb@battlelawpc.com



I. LETTER OF INTENT

ModWash, LLC. (the "Applicant") is seeking to develop on +/- 1.26 acres of land being Tax Parcel No. 18 063 03 027 having frontage on 1849 Lawrenceville Highway (the "Subject Property") with an express luxury car wash. The Applicant is seeking a Major Modification of Conditions on the Subject Property to allow for the car wash. Currently, a condition exists limiting the use of the Subject Property to a car dealership, which has ceased all operations. The condition in question arises from zoning case Z-0601241 and is condition number one (1).

This document serves as a statement of intent, analysis of the criteria under the DeKalb County Zoning Ordinance, and contains notice of constitutional allegations as a reservation of the Applicant's rights.

II. MAJOR MODIFICATION OF CONDITIONS CRITERIA

Whether the zoning proposal is in conformity with the policy and intent of the Comprehensive Plan;

The zoning proposal is in conformity with the policy and intent of the Comprehensive Plan. The future land use designation on the Subject Property is Town Center, which permits the C-1 zoning district and its uses. The zoning proposal does not seek to change the zoning district on the Subject Property. Rather, the zoning proposal seeks to change condition one (1) as laid down in zoning case Z-0601241 which restricts the use of the Subject Property to a car dealership. The car dealership which was originally approved under Z-0601241 has gone out of business and is no longer operating. A change of condition to allow for a new use is required to have anything other than the approved car dealership. The zoning proposal request an express luxury car wash, which is a permitted use under the C-1 district and the Town Center land use designation. Therefore, the zoning proposal is in conformity with the policy and intent of the Comprehensive Plan.

Whether the zoning proposal will permit a use that is suitable in view of the use and development of adjacent and nearby properties;

The zoning proposal will permit a use that is suitable in view of the use and development of adjacent and nearby properties. The Subject Property is immediately abutted by properties zoned for commercial and industrial uses. So, the nearest neighbors to the Subject Property will be used for similar uses. Across Jordan Lane, there are some residential uses. The community members have indicated that luxury express car wash may be a use they can support so long as there is a suitable lighting



package that does not shine light across the street onto their homes, that the ingress/egress onto Jordan Lane be closed, and that the operation wraps up at a reasonable hour so as not to disturb them late into the evening. The Applicant has agreed to these stipulations and has agreed to plant trees between the proposed car wash and the residential uses in the landscape strip. The trees would serve to screen the use from the residential use. Therefore, the zoning proposal will permit a use that is suitable in view of the adjacent and nearby properties.

Whether the property to be affected by the zoning proposal has a reasonable economic use as currently zoned;

The Subject Property does not have a reasonable economic use as currently zoned. The original zoning case that placed conditions onto the Subject Property limited its use to "the office and the retail uses only." (Emphasis added). The italicized "the" in the previous sentences were handwritten into the conditions. This seems to suggest that the only use permitted on the Subject Property were the car dealership and accompanying office use that was approved under zoning case Z-0601241. If this is the case, then there is no reasonable economic use for the property so long as that condition remains on the Subject Property because that dealership and office have since gone out of business and have vacated the property. In fact, the buildings from that use no longer exist on the site. Therefore, the Subject Property does not have a reasonable economic use as currently zoned.

Whether the zoning proposal will adversely affect the existing use or usability of adjacent or nearby properties;

The zoning proposal will not adversely affect the existing use or usability of adjacent or nearby properties.

Whether there are other existing or changing conditions affecting the use and development of the property which give supporting grounds for either approval or disapproval of the zoning proposal;

There are other existing or changing conditions affecting the use and development of the property which give supporting grounds for approval of the zoning proposal. The original zoning case Z-0601241 included another condition which required the closure of the ingress/egress onto Jordan Lane. Unfortunately, that ingress/egress was never closed. In meeting with the community, the various community members expressed a great interest in getting that ingress/egress closed. The Applicant has agreed to close off that ingress/egress. Therefore, there are existing or changing conditions affecting



the use and development of the property which give supporting grounds for approval of the zoning proposal.

Whether the zoning proposal will adversely affect historic building, sites, districts, or archaeological resources;

The zoning proposal will not adversely affect historic buildings, sites, districts, or archaeological resources. The Subject Property is not in any historic overlay district and not known historic buildings or archaeological resources are anywhere near the Subject Property.

Whether the zoning proposal will result in a use which will or could cause excessive or burdensome use of existing streets, transportation facilities, utilities, or schools; and

The zoning proposal will not result in a use which will or could cause excessive or burdensome use of existing streets, transportation facilities, utilities, or schools. With proper conditions that limit the use to the proposed car wash, there will be no need to worry about any other commercial uses coming to this site. Any change in the use would require a Major Modification and public hearing process similar to the one the Applicant is currently applying for. This would allow the County and community members oversight in determining whether any other use is welcome on the Subject Property.

Additionally, the proposed use will not cause excessive use of existing streets, transportation facilities, utilities, or schools. The Subject Property fronts on Lawrenceville Highway, which is classified as a Major Arterial street. It is certainly capable of handling any trips generated by this use. Additionally, there will be no impact on schools or transportation facilities. Lastly, the Applicant uses technology to capture as much used water as possible for reuse in washing vehicles. The goal is to use as little water as possible while operating the car wash. This minimizes the impact on water utilities. Therefore, the zoning proposal will not result in a use which will or could cause excessive or burdensome use of existing streets, transportation facilities, utilities, or schools.

Whether the zoning proposal adversely impacts the environment or surrounding natural resources

The zoning proposal will not adversely impact the environment or surrounding natural resources. The Applicant uses technology to capture as much used water as possible



for reuse in washing vehicles. The goal is to use as little water as possible while operating the car wash. This minimizes the impact on water utilities. The Applicant will also be installing solar powered lighting. The lighting plan will be powered entirely by solar energy. Lastly, the Applicant will be planting new trees native to the area in the required landscape strip to both shield the residential uses from the car wash, beautify the area, and enhance the environmental assets in the area. Therefore, the zoning proposal will not adversely impact the environment or surrounding natural resources.

III. CONCLUSION

For the foregoing reasons, the Applicant hereby requests that the application for a Major Modification of Conditions be approved. The Applicant welcomes any questions and feedback from the planning staff.

IV. NOTICE OF CONSTITUTIONAL ALLEGATIONS AND PRESERVATION OF CONTITUTIONAL RIGHTS

The portions of the DeKalb County Zoning Ordinance, facially and as applied to the Subject Property, which restrict or classify or may restrict or classify the Subject Property so as to prohibit its development as proposed by the Applicant are or would be unconstitutional in that they would destroy the Applicant's property rights without first paying fair, adequate and just compensation for such rights, in violation of the Fifth Amendment and Fourteenth Amendment of the Constitution of the United States and Article I, Section I, Paragraph I of the Constitution of the State of Georgia of 1983, Article I, Section III, Paragraph I of the Constitution of the State of Georgia of 1983, and would be in violation of the Commerce Clause, Article I, Section 8, Clause 3 of the Constitution of the United States.

The application of the DeKalb County Zoning Ordinance to the Subject Property which restricts its use to any classification other than that proposed by the Applicant is unconstitutional, illegal, null and void, constituting a taking of Applicant's Property in violation of the Just Compensation Clause of the Fifth Amendment to the Constitution of the United States, Article I, Section I, Paragraph I, and Article I, Section III, Paragraph I of the Constitution of the State of Georgia of 1983, and the Equal Protection and Due Process Clauses of the Fourteenth Amendment to the Constitution of the United States denying the Applicant an economically viable use of its land while not substantially advancing legitimate state interests.

A denial of this Application would constitute an arbitrary irrational abuse of discretion and unreasonable use of the zoning power because they bear no substantial relationship to the public health, safety, morality or general welfare of the public and substantially harm the Applicant in



violation of the due process and equal protection rights guaranteed by the Fifth Amendment and Fourteenth Amendment of the Constitution of the United States, and Article I, Section I, Paragraph I and Article I, Section III, Paragraph 1 of the Constitution of the State of Georgia.

A refusal by the DeKalb County Board of Commissioners to amend the land use and/or rezone the Subject Property to the classification as requested by the Applicant would be unconstitutional and discriminate in an arbitrary, capricious and unreasonable manner between the Applicant and owners of similarly situated property in violation of Article I, Section I, Paragraph II of the Constitution of the State of Georgia of 1983 and the Equal Protection Clause of the Fourteenth Amendment to the Constitution of the United States. Any MAJOR MODIFICATION OF CONDITIONS of the Property subject to conditions which are different from the conditions requested by the Applicant, to the extent such different conditions would have the effect of further restricting Applicant's utilization of the property, would also constitute an arbitrary, capricious and discriminatory act in zoning the Subject Property to an unconstitutional classification and would likewise violate each of the provisions of the State and Federal Constitutions set forth hereinabove.

A refusal to allow the land use amendment and/or Major Modification of Conditions in questions would be unjustified from a fact-based standpoint and instead would result only from constituent opposition, which would be an unlawful delegation of authority in violation of Article IX, Section II, Paragraph IV of the Georgia Constitution.

A refusal to allow the land use amendment and/or Major Modification of Conditions in question would be invalid inasmuch as it would be denied pursuant to an ordinance which is not in compliance with the Zoning Procedures Law, O.C.G.A Section 36-66/1 et seq., due to the manner in which the Ordinance as a whole and its map(s) have been adopted.

The existing land use designation and/or zoning classification on the Subject Property is unconstitutional as it applies to the Subject Property. This notice is being given to comply with the provisions of O.C.G.A. Section 36-11-1 to afford the County an opportunity to revise the Property to a constitutional classification. If action is not taken by the County to rectify this unconstitutional land use designation and/or zoning classification within a reasonable time, the Applicant is hereby placing the County on notice that it may elect to file a claim in the Superior Court of Fulton County demanding just and adequate compensation under Georgia law for the taking of the Subject Property, diminution of value of the Subject Property, attorney's fees and other damages arising out of the unlawful deprivation of the Applicant's property rights.

Michele L. Battle, Esq. Attorney for the Applicant



DEPARTMENT OF PLANNING & SUSTAINABILITY

DISCLOSURE OF CAMPAIGN CONTRIBUTION

In accordance with the Conflict of Interest in Zoning Act, OCGA Chapter 36-67A, the following questions <u>must</u> be answered.

Have you, the applicant, made \$250.00 or more in campaign contribution to a local government official within two years immediately preceding the filling of this application?

Yes_____ No__X*

If the answer is yes, you must file a disclosure report with the governing authority of DeKalb County showing:

- 1. The name and official position of the local government official to whom the campaign contribution was made.
- The dollar amount and description of each campaign contribution made during the two years immediately preceding the filing of this application and the date of each such contribution.

The disclosure must be filed within 10 days after the application is first filed and must be submitted to the C.E.O. <u>and</u> to the Board of Commissioners of DeKalb County, 1300 Commerce Drive, Decatur, GA 30030.

Notary

STATE OF TENNESSEE NOTARY PUBLIC OF HAMILY

Expiration Date/Seal

ModWash, LLC

Signature of Applicant /Date

Check one: Owner_____ Agent_ X

^{*}Notary seal not needed if answer is "no".



Clark Harrison Building 330 W. Ponce de Leon Ave Decatur, GA 30030



DISCLOSURE OF CAMPAIGN CONTRIBUTION

In accordance with the Conflict of Interest in Zoning Act, OCGA Chapter 36-67A, the following questions <u>must</u> be answered.

Have you, the applicant, made \$250.00 or more in campaign contribution to a local government official within two years immediately preceding the filling of this application?

Yes	No V *

If the answer is yes, you must file a disclosure report with the governing authority of DeKalb County showing:

- 1. The name and official position of the local government official to whom the campaign contribution was made.
- 2. The dollar amount and description of each campaign contribution made during the two years immediately preceding the filing of this application and the date of each such contribution.

The disclosure must be filed within 10 days after the application is first filed and must be submitted to the C.E.O. <u>and</u> to the Board of Commissioners of DeKalb County, 1300 Commerce Drive, Decatur, GA 30030.

Notary

Karimshah Inc

By:

Signature of Applicant /Date

Check one: Owner X

Agent

Expiration Date/ Seal

^{*}Notary seal not needed if answer is "no".



DEPARTMENT OF PLANNING & SUSTAINABILITY

DISCLOSURE OF CAMPAIGN CONTRIBUTION

In accordance with the Conflict of Interest in Zoning Act, OCGA Chapter 36-67A, the following questions must be answered.

Have you, the applicant, made \$250.00 or more in campaign contribution to a local government official within two years immediately preceding the filling of this application?

Yes No

If the answer is yes, you must file a disclosure report with the governing authority of DeKalb County showing:

- 1. The name and official position of the local government official to whom the campaign contribution was made.
- 2. The dollar amount and description of each campaign contribution made during the two years immediately preceding the filing of this application and the date of each such contribution.

The disclosure must be filed within 10 days after the application is first filed and must be submitted to the C.E.O. and to the Board of Commissioners of DeKalb County, 1300 Commerce Drive, Decatur, GA 30030.

Signature of Applicant /Date

Check one: Owner

Agent

Expiration Date/ Seal

^{*}Notary seal not needed if answer is "no".

Campaign Contribution Disclosure Statements Last Updated 6/17/2022

CAMPAIGN CONTRIBUTIONS DISCLOSURE STATEMENT

Pursuant to the provisions of 36 O.C.G.A. 67(A), please find below a list of those contributions made by Michèle L Battle or Battle Law, P.C. in the past two years, aggregating \$250.00 or more, to local government officials who will consider this application.

NAME OF	OFFICIAL	AMOUNT OF
GOV'T OFFICIAL	POSITION	CONTRIBUTION
Ted Terry	Commissioner	\$500
Mereda Davis Johnson	Commissioner	\$250
Lorraine Cochran-Johnson	Commissioner	\$750


Printed Name: Michele L Battle

ModWash CarWash

PINE TOWNSHIP WEXFORD, PA

PPG S0995-1 SHADED WHISPER

A

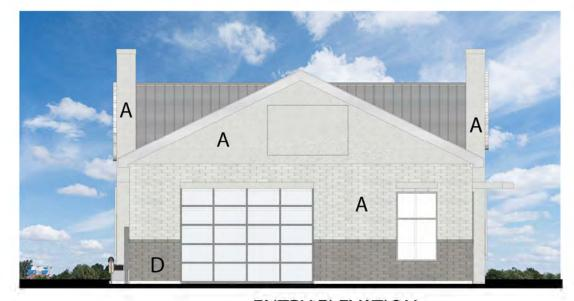


PPG S0995-4 PIGEON FEATHER

(



EXIT ELEVATION



ENTRY ELEVATION



8" x 4"x 16" CMU INTERGRAL COLORED

8" x 4"x 16" CMU INTERGRAL COLORED OYSTER RANGE



METAL ROOFING PREWEATHEERED GALVALUME



TUNNEL ELEVATION

