DeKalb County

DeKalb County Department of Planning & Sustainability

178 Sams Street, Decatur, GA 30030

(404) 371-2155 / www.dekalbcountyga.gov/planning

Planning Commission Hearing Date: January 5, 2023
Board of Commissioners Hearing Date: January 26, 2023

STAFF ANALYSIS

Case No.:	Z-23-1246183	Agenda #: 2022-2539		
Location/Address:	Around 745 Arcadia Avenue, Decatur, GA 30030	Commission District: 04 Super District: 06		
Parcel ID(s):	15-247-02-028, 15-247-02-029, 15-247-02-030, 15-247-02-031, 15-247-03-013, 15-247-03-014, 15-247-03-015, 15-247-03-016, 15-248-06-005, 15-248-06-006, 15-248-06-007, 15-248-06-008, 15-248-06-009, 15-248-06-010, 15-248-06-011, 15-248-06-012, 15-248-06-025			
Request:	Rezone properties from MR-2 (Medium Density Residential-2) zoning district and R-75 (Residential Medium Lot) zoning district to HR-2 (High Density Residential-2) zoning district to allow for the construction of multi-family apartments.			
Property Owner(s):	Arcadia Cottages LLC, Derrydown Quads, LLC, and John G. Herbert			
Applicant/Agent:	WSE Development LLC c/o Dennis J. Webb, Jr Smith, Gambrell & Russell, LLP			
Acreage:	+/- 5.201 acres			
Existing Land Use:	MR-2 and R-75 – single family detached residential and quad-plex multi-family residential			
Surrounding Properties:	North : Mixed use, residential East : R-75 Single family detached residential South : R-75 and OI (Office institutional) single family residential and green space West : City of Decatur, multi-family residential			
Comprehensive Plan:	Traditional Neighborhood	Consistent X Inconsistent		

Staff Recommendation: Withdraw.

The applicant has requested withdrawal and staff supports this request.



DEKALB COUNTY GOVERNMENT PLANNING DEPARTMENT DISTRIBUTION FORM

NOTE: PLEASE RETURN ALL COMMENTS VIA EMAIL OR FAX TO EXPEDITE THE PROCESS TO MICHELLE ALEXANDER mmalexander@dekalbcountyga.gov AND/OR LASONDRA HILL lahill@dekalbcountyga.gov

COMMENTS FORM: PUBLIC WORKS WATER AND SEWER

Case No.:LP-23-1246182		
Parcel I.D. #:15-248-06-012		
Address: 745 Arcadia Ave		
Decatur, GA 30035		
WATER:		
Size of existing water main: 8" DIP	(adequate/inadequate)	
Distance from property to nearest main: adjacent		
Size of line required, if inadequate: unknown		
SEWER:		
Outfall Servicing Project: Shoal Creek		
Is sewer adjacent to property: Yes X) No () If no, dista	ance to nearest line:	
Water Treatment Facility: Snapfinger	() adequate ()	inadequate
Sewage Capacity; 36 (MGPD)	Current Flow: 28	(MGPD)
COMMENTS:		
Sewer Capacity required		
	Signature: Yola Lewis	

DEKALB COUNTY



Board of Health

12/8/2022

To: Ms. Madolyn Spann, Planning Manager

Mr. John Reid, Senior Planner

From: Ryan Cira, Director

Cc: Alan Gaines, Environmental Health Deputy Director

Re: Rezone Application Review

General Comments:

DeKalb County Health Regulations prohibit use of on-site sewage disposal systems for

- multiple dwellings
- food service establishments
- · hotels and motels
- commercial laundries
- funeral homes
- schools
- nursing care facilities
- personal care homes with more than six (6) clients
- child or adult day care facilities with more than six (6) clients
- residential facilities containing food service establishments

If proposal will use on-site sewage disposal, please contact the Land Use Section (404) 508-7900.

Any proposal, which will alter wastewater flow to an on-site sewage disposal system, must be reviewed by this office prior to construction.

This office must approve any proposed food service operation or swimming pool prior to starting construction.

Public health recommends the inclusion of sidewalks to continue a preexisting sidewalk network or begin a new sidewalk networks. Sidewalks can provide safe and convenient pedestrian access to a community-oriented facility and access to adjacent facilities and neighborhoods.

For a public transportation route, there shall be a 5ft. sidewalk with a buffer between the sidewalk and the road. There shall be enough space next to sidewalk for bus shelter's concrete pad installation.

Since DeKalb County is classified as a Zone 1 radon county, this office recommends the use of radon resistant construction.

DEKALB COUNTY

Board of Health

DeKalb County Board of Health

404.508.7900 • www.dekalbhealth.net 12/8/2022

N5-202202536 Z-23-1246173 18-286-01-003

3964 Chamblee-Tucker Road, Doraville, GA 30340

Amendment

- Please review general comments.
- No septic system indicated in our system for this property. The surrounding area appears to have an installed septic system. Please note this particular property may have septic.

N6-2022-2537

SLUP-23-1246180 15-126-03-007

2571 E. Wesley Chapel Way, Decatur, GA 30035

Amendment

- Please review general comments.
- No septic system indicated in our system for this property. The surrounding area appears to have an installed septic system. Please note this particular property may have septic.

N7-2022-2538

 $LP-23-1246182\ 15-247-02-028,\ 15-247-02-029,15-247-02-030,\ 15-247-02-031,15-247-03-013,15-247-03-014,15-247-03-015,15-247-03-016,15-248-06-005,15-248-06-006,15-248-06-007,15-248-06-008,15-248-06-009,15-248-06-010,15-248-06-011,15-248-06-012,15-248-06-025$

745 Arcadia Ave., Decatur, GA 30030 Amendment

- Please review general comments.

N8-2022-2539

Z-23-1246183/15-247-02-028, 15-247-02-029, 15-247-02-030, 15-247-02-031, 15-247-03-013, 15-247-03-014, 15-247-03-015, 15-247-03-016, 15-248-06-005, 15-248-06-006, 15-248-06-007, 15-248-06-008, 15-248-06-009, 15-248-06-010, 15-248-06-011, 15-248-06-012, 15-248-06-025

745 Arcadia Ave., Decatur, GA 30030 Amendment

- Please review general comments.



Development Service Center 178 Sams Street Decatur, GA 30030 www.dekalbcountyga.gov/planning 404-371-2155 (o); 404-371-4556 (f)

Chief Executive Officer
Michael Thurmond

DEPARTMENT OF PLANNING & SUSTAINABILITY

Director

Andrew A. Baker, AICP

Zoning Comments – December 2022

N1, N2 & N3: 4819 Glenwood Road. No access allowed to Janet Lane. Glenwood Road is classified as a Minor Arterial. Please see Zoning Code Chapter 5 and the Land Development Code Chapter 14-190 for required infrastructure improvements. A right of way dedication of 40 feet from centerline is required OR such that all public infrastructure is within right of way, whichever greater. A five-foot landscape strip from back of curb with a 10-foot multiuse path required. Pedestrian Street Lighting required. A plan prepared by a professional engineer showing that sight distance based on AASHTO Greenbook is achieved when exiting the driveway due to the wall and the crest of the hill. Please note that the driveway may need to be shifted to achieve sight distance.

N4. 3964 Chamblee-Tucker Road. No Comment

N5. 3964 Chamblee Tucker Road. Only one access point allowed on Chamblee Tucker Road. Chamblee Tucker Road is classified as a Minor Arterial. Please see Zoning Code Chapter 5 and the Land Development Code Chapter 14-190 for required infrastructure improvements. A right of way dedication of 40 feet from centerline is required OR such that all public infrastructure is within right of way, whichever greater. A five-foot landscape strip from back of curb with a 10-foot multiuse path required. Pedestrian Street Lighting required. A plan prepared by a professional engineer showing that sight distance based on AASHTO Greenbook is achieved when exiting the driveway must be submitted with the Land Development Permit.

N6. 2571 E. Wesley Chapel Way. Review and approval required by PM Tim Matthews or designee (<u>TMatthews@dot.ga.gov</u>) with GDOT I-20 at I-285 MMIP Interchange Project. Provide any right of way necessary for PI 0013915. E. Wesley Chapel Way is classified as a local street. Please see Zoning Code Chapter 5 and the Land Development Code Chapter 14-190 for required infrastructure improvements. A right of way dedication of 27.5 feet from centerline is required OR such that all public infrastructure is within right of way, whichever greater. A five-foot landscape strip from back of curb with a 6-foot sidewalk is required. Pedestrian Street Lighting required.

N7 & N8. 745 Arcadia Avenue. Provide a traffic study for the development to include a traffic signal warrant study. If the study is approved by PW- Transportation, install a traffic signal at the intersection of Craigie Ave and Arcadia Ave/Katie Kerr. Arcadia Ave/Katie Kerr is classified as a minor arterial. Please see Zoning Code Chapter 5 and the Land Development Code Chapter 14-190 for required infrastructure improvements. A right of way dedication of 40 feet from centerline is required OR such that all public infrastructure is within right of way, whichever greater. A five-foot landscape strip from back of curb with a 10-foot multiuse path required. Pedestrian Street Lighting required. Craigie Ave and Derrydown Way are classified as local streets. Please see Zoning Code Chapter 5 and the Land Development Code Chapter 14-190 for required infrastructure improvements. A right of way dedication of 27.5 feet from centerline is required OR such that all public infrastructure is within right of way, whichever greater. A five-foot landscape strip from back of curb with a 6-foot sidewalk is required. Pedestrian Street Lighting required. The proposed plan requires a right of way abandonment to be approved by the Board of Commissioners at a future date.

N9. 3350 Kensington Road. Review and approval required by PW- Transportation and GDOT PM April McKown (april.mckown@oneatlas.com) for PI 0017992. Dedicate right of way necessary for the PI 0017992 (which will build most of your required infrastructure improvements below, depending on project schedules). Reserve right of way for a potential roundabout at Mountain Drive and the MARTA Station main entrance. Traffic study required. Kensington Road is classified as a minor arterial. Please see Zoning Code Chapter 5 and the Land Development Code Chapter 14-190 for required infrastructure improvements. A right of way dedication of 40 feet from centerline is required OR such that all public infrastructure is within right of way, whichever greater. A five-foot landscape strip from back of curb with a 10-foot multiuse path required. Pedestrian Street Lighting required. Mountain Drive is a state route. GDOT District 7 (Renaldo Mathis at RMathis@dot.ga.gov) review and approval required prior to permitting. Mountain Drive is classified as a collector road. Please see Zoning Code Chapter 5 and the Land Development Code Chapter 14-190 for required infrastructure improvements. A right of way dedication of 35 feet from centerline is required OR such that all public infrastructure is within right of way, whichever greater. A five-foot landscape strip from back of curb with a 10-foot multiuse path required.

N10. 6651 Princeton Park Ct. No Comment.

DeKalb County School District Development Review Comments

Submitted to: DeKalb County **Case #**: Z-23-1246183

Parcel #: 15-247-02/-028/-029/-031, 15-247-03-013/-

014/-015/-016, 15-248-06-006/-007/-008/-

Analysis Date:

12/5/2022

009/-010/-011/-015/025

Name of Development: WSE Derrydown Way

Location: Both sides of Derrydown way and the west side of Arcadia Ave, north of Cragie Ave, 745 Arcadia

ave

Description: Proposed Multi-family development with 312 units, replacing about 38 attached and detatched

homes.

Impact of Development: When fully constructed, this development would be expected to generate 29 students: 4 at

Avondale Elementary School, 6 at Druid Hills Middle School, 8 at Druid Hills High School, 9 at other DCSD schools, and 2 at private school. All three neighborhood schools have capacity for additional

students from development.

Current Condition of Schools	Avondale Elementary School	Druid Hills Middle School	Druid Hills High School	Other DCSD Schools	Private Schools	Total
Capacity	648	1,170	1,395			
Portables	0	0	0			
Enrollment (Oct. 2022)	382	938	1,352			
Seats Available	266	232	43			
Utilization (%)	59.0%	80.2%	96.9%			
New students from development	4	6	8	9	2	29
New Enrollment	386	944	1,360			
New Seats Available	262	226	35			
New Utilization	59.6%	80.7%	97.5%			

		Attend	Attend other		
		Home	DCSD	Private	
Yield Rates		School	School	School	Total
Elementary		0.0130	0.0222	0.0037	0.0389
Middle		0.0194	0.0037	0.0000	0.0231
High		0.0264	0.0017	0.0000	0.0281
Total		0.0588	0.0276	0.0037	0.0901
Student Calculations					
Proposed Units	:	312			
Unit Type	,	APT			
Cluster	Druid Hill	s High School			
-		Attend	Attend other		
		Home	DCSD	Private	
Units x Yield		School	School	School	Total
Elementary		4.04	6.93	1.16	12.13
Middle		6.07	1.16	0.00	7.23
High		8.23	0.53	0.00	8.76
Total		18.34	8.62	1.16	28.12
		Attend	Attend other		
		Home	DCSD	Private	
Anticipated Stude	ents	School	School	School	Total
Avondale Elementary		4	7	1	12
Druid Hills Middle School		6	1	1	8
Druid Hills High Sc	hool	8	1	0	9
Total		18	9	2	29



DEKALB COUNTY GOVERNMENT PLANNING DEPARTMENT DISTRIBUTION FORM

The following areas below may warrant comments from the Development Division. Please respond accordingly as the issues relate to the proposed request and the site plan enclosed as it relates to Chapter 14. You may address applicable disciplines.

DEVELOPMENT ANALYSIS:

• Storm Water Management

Compliance with the Georgia Stormwater Management Manual, DeKalb County Code of Ordinances 14-40 for Stormwater Management and 14-42 for Storm Water Quality Control (sections have been amended recently; please request the amended chapter), to include Runoff Reduction Volume where applicable is required as a condition of land development permit approval. Use Volume Three of the G.S.M.M. for best maintenance practices. Use the NOAA Atlas 14 Point Precipitation Data set specific to the site. Recommend Low Impact Development features/ Green Infrastructure be included in the proposed site design to protect as much as practicable the statewaters and special flood hazard areas.

- ✓ The Discharge from the detention pond shall not be towards adjacent properties; and shall be connected to existing stormwater structure in the right-of-way.
- ✓ The county codes require the hydrology study to model the existing conditions as wooded
- ✓ Runoff Reduction Volume shall be provided unless technical justification is provided regarding the unfeasibility. Strongly recommend investigating the site and identify location where RRv can be provided and re-design/revise the layout to comply with the RRv requirement.
- ✓ A lot combination application shall be submitted and approved prior to the submittal of the Land Disturbance/Development Permit (LDP) application, since the project will require the abandonment of a section of a public right-of-way/Derydown way.
- ✓ Any work to be done on offsite property shall require temporary construction easement and permanent easement with the respective property owner(s)

The presence of FEMA Flood Hazard Area was not in the County G.I.S. mapping records for the site; and should be noted in the plans at the time of any land development permit application. Encroachment of flood hazard areas require compliance with Article IV of Chapter 14 and FEMA floodplain regulations

• Landscaping/Tree Preservation

Landscaping and tree preservation plans for any building, or parking lot must comply with DeKalb County Code of Ordinances 14-39 as well as Chapter 27 Article 5 and are subject to approval from the County Arborist.

• Tributary Buffer

State water buffer was not reflected in the G.I.S. records for the site. Typical state waters buffer have a 75' undisturbed stream buffer and land development within the undisturbed creek buffer is prohibited without a variance per DeKalb County Code of Ordinances 14-44.1.



DEKALB COUNTY GOVERNMENT PLANNING DEPARTMENT DISTRIBUTION FORM

The following areas below may warrant comments from the Development Division. Please respond accordingly as the issues relate to the proposed request and the site plan enclosed as it relates to Chapter 14. You may address applicable disciplines.

DEVELOPMENT ANALYSIS:

• Storm Water Management

Compliance with the Georgia Stormwater Management Manual, DeKalb County Code of Ordinances 14-40 for Stormwater Management and 14-42 for Storm Water Quality Control (sections have been amended recently; please request the amended chapter), to include Runoff Reduction Volume where applicable is required as a condition of land development permit approval. Use Volume Three of the G.S.M.M. for best maintenance practices. Use the NOAA Atlas 14 Point Precipitation Data set specific to the site. Recommend Low Impact Development features/ Green Infrastructure be included in the proposed site design to protect as much as practicable the statewaters and special flood hazard areas.

- ✓ The Discharge from the detention pond shall not be towards adjacent properties; and shall be connected to existing stormwater structure in the right-of-way.
- ✓ The county codes require the hydrology study to model the existing conditions as wooded
- ✓ Runoff Reduction Volume shall be provided unless technical justification is provided regarding the unfeasibility. Strongly recommend investigating the site and identify location where RRv can be provided and re-design/revise the layout to comply with the RRv requirement.
- ✓ A lot combination application shall be submitted and approved prior to the submittal of the Land Disturbance/Development Permit (LDP) application, since the project will require the abandonment of a section of a public right-of-way/Derydown way.
- ✓ Any work to be done on offsite property shall require temporary construction easement and permanent easement with the respective property owner(s)

The presence of FEMA Flood Hazard Area was not in the County G.I.S. mapping records for the site; and should be noted in the plans at the time of any land development permit application. Encroachment of flood hazard areas require compliance with Article IV of Chapter 14 and FEMA floodplain regulations

• Landscaping/Tree Preservation

Landscaping and tree preservation plans for any building, or parking lot must comply with DeKalb County Code of Ordinances 14-39 as well as Chapter 27 Article 5 and are subject to approval from the County Arborist.

• Tributary Buffer

State water buffer was not reflected in the G.I.S. records for the site. Typical state waters buffer have a 75' undisturbed stream buffer and land development within the undisturbed creek buffer is prohibited without a variance per DeKalb County Code of Ordinances 14-44.1.



DEKALB COUNTY GOVERNMENT PLANNING DEPARTMENT DISTRIBUTION FORM



NOTE: PLEASE RETURNALL COMMENTS VIA EMAIL OR FAX TO EXPEDITE THE PROCESS TO MADOLYN SPANN MISPANN@DEKALBCOUNTYG4.GOV OR JOHN REID JREID@DEKALBCOUNTYG4.GOV

COMMENTS FORM: PUBLIC WORKS TRAFFIC ENGINEERING

Case No.: LP-23-1246182 Parcel I.D. #: 15-	247-02-028
Address: 745	
Arcadia Ave.	
Decatur GA 30030	
•	
Adjacent Road	dway (s):
(classification)	(classification)
Capacity (TPD)	Capacity (TPD)
Latest Count (TPD) Hourly Capacity (VPH)	Latest Count (TPD)
Peak Hour. Volume (VPH)	Hourly Capacity (VPH) Peak Hour. Volume (VPH)
Existing number of traffic lanes	Existing number of traffic lanes
Existing right of way width Proposed number of traffic lanes	Existing right of way width Proposed number of traffic lanes
Proposed right of way width	Proposed right of way width
Please provide additional information relating to the following states According to studies conducted by the Institute of Traffic Engineers generate an average of fifteen (15) vehicle trip end (VTE) per 1, 000 s factor. Based on the above formula, the square foot place of with approximately peak hour vehicle trip ends. Single Family residence, on the other hand, would generate ten (10) to peak hour fector.	(ITE) 6/7 TH Edition (whichever is applicable), churches square feet of floor area, with an eight (8%) percent peak hou worship building would generate vehicle trip ends,
peak hour factor. Based on the above referenced formula, the a maximum of units per acres, and the given fact that the project wehicle trip end, and peak hour vehicle trip end would be genera	t site is approximately acres in land area daily
COMMENTS:	
Plans and field reviewed. No	problem That
would Tuterfere with Traffic	e flow.

Signature: Jerry White





DEKALB COUNTY GOVERNMENT PLANNING DEPARTMENT DISTRIBUTION FORM

NOTE: PLEASE RETURNALL COMMENTS VIA EMAIL OR FAX TO EXPEDITE THE PROCESS TO MADOLYN SPANN MISPANN DEKALBCOUNTYGA.GOV

COMMENTS FORM: PUBLIC WORKS TRAFFIC ENGINEERING

Case No.: Z-23-1246183 Parcel 1	I.D. #: 15-247-02-029
ARCAdia Ave	
Decatur, GA. 30030	
	Adjacent Roadway (s):
(classification)	(classification)
Capacity (TPD) Latest Count (TPD) Hourly Capacity (VPH) Peak Hour. Volume (VPH) Existing number of traffic lan Existing right of way width Proposed number of traffic la Proposed right of way width Proposed right of way width	Latest Count (TPD) Hourly Capacity (VPH) Peak Hour. Volume (VPH) Existing number of traffic lanes Existing right of way width Proposed number of traffic lanes Proposed right of way width
enerate an average of fifteen (15) vehicle trip end (VT factor. Based on the above formula, thesquar with approximately peak hour vehicle trip ends.	ffic Engineers (ITE) 6/7 TH Edition (whichever is applicable), churches (E) per 1, 000 square feet of floor area, with an eight (8%) percent peak house foot place of worship building would generate vehicle trip ends,
seak hour factor. Based on the above referenced form t maximum ofunits per acres, and the given fact t	erate ten (10) VTE's per day per dwelling unit, with a ten (10%) percent ula, the (Single Family Residential) District designation which allows that the project site is approximately acres in land area, daily ould be generated with residential development of the parcel.
COMMENTS:	
Plans and field Reviewe would Interfere with T	d. No problem That raffic Flow.

Signature: Jory) White



Chief Executive Officer

DEPARTMENT OF PLANNING & SUSTAINABILITY

Director

Michael Thurmond Andrew A. Baker, AICP

REZONING APPLICATION CHECKLIST

Submit 4 printed, collated sets of the complete application (no staples, no binders) and a PDF version on a flash drive

1. Schedule a mandatory <u>Pre-Application Conference</u> with Planning & Sustainability staff by appointment. Obtain Pre-Application form (to be completed in pre-application meeting). Please call 404-371-2155 for appointment.
2. Hold a Pre-Submittal Community Meeting with surrounding neighborhood associations and residents. Provide
documentation of the meeting (meeting notice and sign in sheets). Letter(s) from homeowners association(s) may also be provided.
✓ _3. Submit Application (Submit 4 printed, collated sets and a PDF version on a flash drive. Please assemble materials in the following order.)
A. Application form with name and address of applicant and owner, and address of subject property;
B. Pre-submittal community meeting notice and sign-in sheet and other documentation of meeting, if any;
C. Letter of application and impact analysis
 Letter of application identifying a) the proposed zoning classification, b) the reason for the rezoning or special use or modification request, c) the existing and proposed use of the property, d) detailed characteristics of the proposed use (e.g. floor area, height of building(s), number of units, mix of unit types, number of employees, manner and hours of operation), d)(optional) statement of conditions discussed with the neighborhood or community, if any. Impact analysis of the anticipated impact of the proposed use and rezoning on the surrounding properties in response to the standards and factors specified in Article 7.3 of the DeKalb County Zoning Ordinance, as attached. If a Major Modification, please include previously approved conditions and Board of Commissioner meeting minutes.
D. Authorization Form, if applicant is not the owner. Must be signed by all owners of the subject property and
notarized. Authorization must contain the mailing address and phone number of any applicant or agent who is authorized to represent the owner(s) of the subject property. Please include warranty deed, if property ownership is less than 2 years.
✓ F. Legal boundary survey of the subject property, (showing boundaries, structures, and improvements), prepared and sealed within the last year by a professional engineer or land surveyor registered in the State of Georgia. (If survey shows property on opposite sides of a public street right-of-way, file a separate application for each property.)
G. Site Plan, printed to scale, folded, of any existing and or proposed development/redevelopment. For projects larger than 1 acre, site plan should be at least 1:50 scale. The site plan must include the following:
 ✓ b. dimensioned access points and vehicular circulation drives; ✓ c. location of all existing and proposed buildings, structures, setbacks and parking; N/A d. location of 100 year floodplain and any streams; ✓ e. notation of the total acreage or square footage of the subject property;
$\underline{\checkmark}$ 6. Notation of the total acreage of square footage of the subject property, $\underline{\checkmark}$ f. landscaping, tree removal and replacement, buffer(s); and
g. site plan notes of building square footages, heights, density calculations, lot coverage of impervious surfaces, parking ratios, open space calculations, and other applicable district standards.
H. Reduced Site Plan, reduced to 8.5" x 11".
I. Written Legal Description of metes and bounds of the subject property (can be printed on site plan or survey).
✓ J. Building Form Information. Elevation (line drawing or rendering), or details of proposed materials, in compliance with Article 5 of the Zoning Ordinance.
K. Completed, signed Pre-application Form (Provided at pre-application meeting.)

INCOMPLETE APPLICATIONS WILL NOT BE ACCEPTED



Rezoning Application to Amend the Official Zoning Map of DeKalb County, Georgia

Date Received:	Application No:
Applicant E-Mail Addre	SE Development LLC c/o Dennis J. Webb, Jr Smith, Gambrell & Russell, LLP ess: djwebb@sgrlaw.com ess: 1105 W. Peachtree Street, Suite 1000, Atlanta, GA 30309
Applicant Daytime Pho	one:(404) 815-3620
Owner Name: See	Attached Property Owner List
Owner Mailing Addres Owner Daytime Phone	Con Attached Dranarty Oversar List
Address of Subject Pro	operty:See Attached Property Owner List
Parcel ID#: See Atta	ched Property Owner List
Acreage: ±5.201 ac	Cres Commission District: 4,6
Present Zoning District Proposed Zoning District	LID 0
Present Land Use Des	Traditional Naighborhood (TN)
Proposed Land Use D	esignation (if applicable): Town Center (TC)

Exhibit A Property Owner List

Arcadia Cottages LLC

111-C New Street Decatur, GA 30030 Phone: (404) 834-6405

Email: charlesbosserman@gmail.com

Parcels Owned:

• 745 Arcadia Avenue (Parcel ID 15 248 06 012) Zoned: MR-2

• 751 Arcadia Avenue (Parcel ID 15 248 06 011) Zoned: MR-2

• 757 Arcadia Avenue (Parcel ID 15 248 06 010) Zoned: R-75

• 763 Arcadia Avenue (Parcel ID 15 248 06 009) Zoned: R-75

• 767 Arcadia Avenue (Parcel ID 15 248 06 008) Zoned: MR-2

• 769 Arcadia Avenue (Parcel ID 15 248 06 025) Zoned: MR-2

• 775 Arcadia Avenue (Parcel ID 15 248 06 007) Zoned: MR-2

• 781 Arcadia Avenue (Parcel ID 15 248 06 006) Zoned: MR-2

• 787 Arcadia Avenue (Parcel ID 15 248 06 005) Zoned: MR-2

Derrydown Quads, LLC

111-C New Street Decatur, GA 30030 Phone: (404) 834-6405

Email: charlesbosserman@gmail.com

Parcels Owned:

- 747 Derrydown Way (Parcel ID 15 247 03 013) Zoned: MR-2
- 759 Derrydown Way (Parcel ID 15 247 03 014) Zoned: MR-2
- 771 Derrydown Way (Parcel ID 15 247 03 015) Zoned: MR-2
- 783 Derrydown Way (Parcel ID 15 247 03 016) Zoned: MR-2
- 746 Derrydown Way (Parcel ID 15 247 02 028) Zoned: MR-2
- 758 Derrydown Way (Parcel ID 15 247 02 029) Zoned: MR-2
- 770 Derrydown Way (Parcel ID 15 247 02 030) Zoned: MR-2
- 782 Derrydown Way (Parcel ID 15 247 02 031) Zoned: MR-2

John G. Herbert

420 Sycamore St. Decatur, GA 30030 Phone: 404-310-8989

Parcels Owned:

- 759 Derrydown Way (Parcel ID 15 247 03 014) (Co-Owner with Derrydown Quads, LLC)
- 783 Derrydown Way (Parcel ID 15 247 03 016) (Co-Owner with Derrydown Quads, LLC)



IMPACT ANALYSIS

(Please respond to the following standards and factors on a separate sheet.)

Section 27-7.3.5. The following standards and factors are found to be relevant to the exercise of the county's zoning powers and shall govern the review of all proposed amendments to the Official Zoning Map:

- A. Whether the zoning proposal is in conformity with the policy and intent of the Comprehensive Plan.
- B. Whether the zoning proposal will permit a use that is suitable in view of the use and development of adjacent and nearby properties.
- C. Whether the property to be affected by the zoning proposal has a reasonable economic use as currently zoned.
- D. Whether the zoning proposal will adversely affect the existing use of usability of adjacent or nearby properties.
- E. Whether there are other existing or changing conditions affecting the use and development of the property which give supporting grounds for either approval or disapproval of the zoning proposal.
- F. Whether the zoning proposal will adversely affect historic building, sites, districts, or archaeological resources.
- G. Whether the zoning proposal will result in a use which will or could cause excessive or burdensome use of existing streets, transportation facilities, utilities, or schools.
- H. Whether the zoning proposal adversely impacts the environment or surrounding natural resources.



FILING FEES

At the time of submittal, a filing fee shall accompany each application as follows:

Rezoning	<u>FEE</u>
RE, RLG, R-100, R-85, R-75, R-60	\$500.00
MHP, RNC, RSM, MR-1. M-2	
HR-1, HR-2, HR-3	\$750.00
MU-1, MU-2, MU-3, MU-4, MU-5	
O-L, OD, OIT, NS, C-1, C-2, M. M-2	

If the application is a request to rezone to more than one zoning district, the higher fee will apply.

Applications for non-contiguous property (separated by a street) must be filed separately. A separate fee will be charged for each application. Applications deferred "full cycle" do not require additional fees. An application that is withdrawn and later re- filed will be treated as a new case and will require a new fee.



AUTHORIZATION

The property owner should complete this form or a similar signed and notarized form if the individual who will file the application with the County is not the property owner.

Date: 10 26 3	2022	
TO WHOM IT MAY CO	NCERN:	
(I) (WE)	John G. Herbert	
	Name of owr	ner(s)
being (owner) (owner	s) of the subject property described	below or attached hereby delegate authority to
P	Dennis J. Webb Jr., Smith	Gambrell Russell
	Name of Agent or F	Representative
to file an application of the last of the	On (my) (our) behalf	Owner John G. Herbert
Notary Public		Owner
Notary Public		Owner
Notary Public		Owner



Disclosure of Campaign Contribution

PLEASE READ THE FOLLOWING BEFORE SIGNING

l.	This application form must be completed in its entirety. In addition, any application that lacks any
	of the required attachments or payment of the filing fee shall be determined to be incomplete and
	shall not be accepted.

11.	Disclosure of Campaign Contributions in accordance with the Conflict of interest in Zoning Act, O.C
	G. A Chapter 36-67A, the following questions must be answered. Have you, the applicant made
	\$250.00 or more in campaign contributions to a local government official within two years
	immediately preceding the filing of this application? YesNo*

If the answer is yes, you must file a disclosure report with the governing authority of DeKalb County showing:

- 1. The name and official position of the local government official to whom the campaign contribution was made.
- 2. The dollar amount and description of each campaign contribution made during the two years immediately preceding the filing of this application and the date of each such contribution.

The disclosure must be filed within 10 days after the application is first filed and must be submitted to the C.E.O and the Board of Commissions, DeKalb County, 1300 Commerce Drive, Decatur, Ga 30030.

Juny Kul	John G. Herbert
Signature of Applicant	
Check one: Owner X Agent Date 26.0CT 22	
Notary: Molly C. Harryton C. HARRING, MARRING, M	
6/15/2024 STARL 2	
Expiration Date/Seal	
*Notary not needed if answer is "No"	

Arcadia Cottages LLC c/o Charles Bosserman



DEPARTMENT OF PLANNING & SUSTAINABILITY

Disclosure of Campaign Contribution

PLEASE READ THE FOLLOWING BEFORE SIGNING

1.	This application form must be completed in its entirety. In addition, any application that lacks any
	of the required attachments or payment of the filing fee shall be determined to be incomplete and
	shall not be accepted.

П.	Disclosure of Campaign Contributions in accordance with the Conflict of interest in Zoning Act, O.C.
	G. A Chapter 36-67A, the following questions must be answered. Have you, the applicant made
	\$250.00 or more in campaign contributions to a local government official within two years
	immediately preceding the filing of this application? Yes VNo*

If the answer is yes, you must file a disclosure report with the governing authority of DeKalb County showing:

- 1. The name and official position of the local government official to whom the campaign contribution was made.
- The dollar amount and description of each campaign contribution made during the two years immediately preceding the filing of this application and the date of each such contribution.

The disclosure must be filed within 10 days after the application is first filed and must be submitted to the C.E.O and the Board of Commissions, DeKalb County, 1300 Commerce Drive, Decatur, Ga 30030.

Signature of Applicant

Agent

Notary:

Expiration Date/Seal

^{*}Notary not needed if answer is "No"



Disclosure of Campaign Contribution

PLEASE READ THE FOLLOWING BEFORE SIGNING

I.	This application form must be completed in its entirety. In addition, any application that lacks any of the required attachments or payment of the filing fee shall be determined to be incomplete and shall not be accepted.
II.	Disclosure of Campaign Contributions in accordance with the Conflict of interest in Zoning Act, O.C G. A Chapter 36-67A, the following questions must be answered. Have you, the applicant made \$250.00 or more in campaign contributions to a local government official within two years

If the answer is yes, you must file a disclosure report with the governing authority of DeKalb County showing:

immediately preceding the filing of this application?

- The name and official position of the local government official to whom the campaign contribution was made.
- The dollar amount and description of each campaign contribution made during the two years immediately preceding the filing of this application and the date of each such contribution.

The disclosure must be filed within 10 days after the application is first filed and must be submitted to the C.E.O and the Board of Commissions, DeKalb County, 1300 Commerce Drive, Decatur, Ga 30030.

Check one: Owner X Agent Date 10/27/22

Notary:

Expiration Date/Seal

^{*}Notary not needed if answer is "No"



Disclosure of Campaign Contribution

PLEASE READ THE FOLLOWING BEFORE SIGNING

This application form must be completed in its entirety. In addition, any application that lacks any
of the required attachments or payment of the filing fee shall be determined to be incomplete and
shall not be accepted.

II.	Disclosure of Campaign Contributions in accordance with the Conflict of interest in Zoning Act, O.C.
	G. A Chapter 36-67A, the following questions must be answered. Have you, the applicant made
	\$250.00 or more in campaign contributions to a local government official within two years
	immediately preceding the filing of this application? Yes X_No*

If the answer is yes, you must file a disclosure report with the governing authority of DeKalb County showing:

- 1. The name and official position of the local government official to whom the campaign contribution was made.
- 2. The dollar amount and description of each campaign contribution made during the two years immediately preceding the filing of this application and the date of each such contribution.

The disclosure must be filed within 10 days after the application is first filed and must be submitted to the C.E.O and the Board of Commissions, DeKalb County, 1300 Commerce Drive, Decatur, Ga 30030.

By: Darin W. Collier Title: President

WSE Development LLC

Signature of Applicant

Check one: Owner Agent X Date 10 / 27 / 2022

Notary:

Expiration Date/Seal

*Notary not needed if answer is "No"





DISCLOSURE OF CAMPAIGN CONTRIBUTION

In accordance with the Conflict of Interest in Zoning Act, OCGA Chapter 36-67A, the following questions must be answered.

Have you, the applicant, made \$250.00 or more in campaign contribution to a local government official within two years immediately preceding the filling of this application?

Yes	Χ	No	*
163	^	INO	

If the answer is yes, you must file a disclosure report with the governing authority of DeKalb County showing:

- 1. The name and official position of the local government official to whom the campaign contribution was made.
- 2. The dollar amount and description of each campaign contribution made during the two years immediately preceding the filing of this application and the date of each such contribution.

The disclosure must be filed within 10 days after the application is first filed and must be submitted to the C.E.O. <u>and</u> to the Board of Commissioners of DeKalb County, 1300 Commerce Drive, Decatur, GA 30030.

Notary

*Notary seal not needed if answer is "no".

Dennis J. Webb, Jr.

10.26.2022

Signature of Applicant /Date

Check one: Owner Agent X



DISCLOSURE OF CAMPAIGN CONTRIBUTION

In accordance with the Conflict of Interest in Zoning Act, OCGA Chapter 36-67A, the following questions <u>must</u> be answered.

Have you, the applicant, made \$250.00 or more in campaign contribution to a local government official within two years immediately preceding the filling of this application?

Yes X No *

If the answer is yes, you must file a disclosure report with the governing authority of DeKalb County showing:

- The name and official position of the local government official to whom the campaign contribution was made.
- The dollar amount and description of each campaign contribution made during the two years immediately preceding the filing of this application and the date of each such contribution.

The disclosure must be filed within 10 days after the application is first filed and must be submitted to the C.E.O. <u>and</u> to the Board of Commissioners of DeKalb County, 1300 Commerce Drive, Decatur, GA 30030.

Notary

Expiration Da

Kathryn M. Zickert

10 26 2022

Signature of Applicant /Date

Check one: Owner

Agent X

*Notary seal not needed if answer is "no".



DISCLOSURE OF CAMPAIGN CONTRIBUTION

	nnce with the Conflict of Interest in Zoning must be answered.	Act, OCGA Chapter 36-67A, the f	ollowing
the same of the sa	the applicant, made \$250.00 or more in cathin two years immediately preceding the	사이 나는 아이들이 되었다. 그는 아이들이 아이들이 얼마나 되었다.	overnment
Yes	NoX*		
If the answ	ver is yes, you must file a disclosure report	with the governing authority of	DeKalb County
1.	The name and official position of the loc contribution was made.	al government official to whom t	he campaign
2.	The dollar amount and description of ear years immediately preceding the filing o contribution.		
	sure must be filed within 10 days after the O. <u>and</u> to the Board of Commissioners of I	그 대한 구경하다 하는 경에 지어 되어 있으면 그의 사람은 사람이 나가 되었다. 그리고 있는 그렇게 되었다.	
		J. Alexander Brock	10.26.2022
Notary		Signature of Applicar	nt /Date
		Check one: Owner	_ AgentX
Expiration	Date/ Seal		
*Notary se	eal not needed if answer is "no".		






Clark Harrison Building 330 W. Ponce de Leon Ave Decatur, GA 30030

DEPARTMENT OF PLANNING & SUSTAINABILITY

DISCLOSURE OF CAMPAIGN CONTRIBUTION

	nce with the Conflict of Interest in Zoni must be answered.	ng Act, OCGA Chapter 36-67A, the following
	the applicant, made \$250.00 or more in thin two years immediately preceding the	n campaign contribution to a local government ne filling of this application?
Yes	NoX_*	
If the answ	ver is yes, you must file a disclosure rep	ort with the governing authority of DeKalb County
1.	The name and official position of the contribution was made.	local government official to whom the campaign
2.		each campaign contribution made during the two g of this application and the date of each such
	O. and to the Board of Commissioners	the application is first filed and must be submitted of DeKalb County, 1300 Commerce Drive, Decatur,
		Kirk R. Fjelstul 10.26.2022
Notary		Signature of Applicant /Date
		Check one: Owner Agent_ X
Expiration	Date/ Seal	
*Notary se	eal not needed if answer is "no".	

Pre-Application Meeting





Chief Executive Officer
Michael Thurmond

DEPARTMENT OF PLANNING & SUSTAINABILITY

Director

Andrew A. Baker, AICP

PRE-APPLICATION FORM REZONE, SPECIAL LAND USE PERMIT, MODIFICATION, AND LAND USE

(Required prior to filing application: signed copy of this form must be submitted at filing)

Applicant Name:Smith Gambrell Russell Phone: _404-815-3603 _ Email:dwebb@sgrlaw.com
Property Address:Assemblage on Derrydown Way
Tax Parcel ID:Various_(<u>15 247 02 029</u>) Comm. District(s):4/6 Acreage:
Existing Use:Residential Proposed Use Residential
Supplemental Regs: Overlay District:No DRI:
Rezoning: Yes _X_ No
Existing Zoning:MR and R75 Proposed Zoning:HR-2 Square Footage/Number of Units:~312 units_
Rezoning Request:Rezone to assemble and construct multi family development
Existing Land Use:TN Proposed Land Use:TC Consistent Inconsistent WHAT TO KNOW BEFORE YOU FILE YOUR APPLICATION
Pre-submittal Community Meeting: Review Calendar Dates: PC: BOC:
Letter of Intent:Impact Analysis: Owner Authorization(s): Campaign Disclosure:
Zoning Conditions: Community Council Meeting: Public Notice, Signs:
Tree Survey, Conservation: Land Disturbance Permit (LDP): Sketch Plat:
Bldg. Permits: Fire Inspection: Business License: State License:
Lighting Plan: Tent Permit: Submittal Format: EMAIL AS ONE PDF



Review of Site Plan NO SITE PLAN SUBMITTED

Possible Variances:		
Comments:_	Check TOWN CENTER land use compatibility with 205	60 Comprehensive Plan Updates.
Find the pl	an <u>HERE</u> .	
Planner:	Rachel BraggDate10.24.22	
	Filing Fees	
REZONING:	RE, RLG, R-100, R-85, R-75, R-60, MHP, RSM, MR-1	\$500.00
	RNC, MR-2, HR-1, HR-2, HR-3, MU-1, MU-2, MU-3, MU-4, MU-5	\$750.00
	OI, OD, OIT, NS, C1, C2, M, M2	\$750.00
LAND USE M	AP AMENDMENT	\$500.00
SPECIAL LAND USE PERMIT		\$400.00

Public Notification & Community Meeting

1105 W. Peachtree St. NE, Suite 1000 Atlanta, Georgia 30309-3608 Tel: 404 815-3500 www.sgrlaw.com



Dennis (Den) J. Webb, Jr. Direct Tel: 404-815-3620 Direct Fax: 404-685-6920 dwebb@sgrlaw.com

October 11, 2022

Re: Petitioner: The Worthing Companies (Dennis J. Webb, Jr.)

Subject: Community Meeting Notice

Dear Neighbor,

You are receiving this notice because you own property within 500 feet of 17 parcels located on Arcadia Avenue and Derrydown Way, (the "Subject Property"), listed on the attached parcel list. The Subject Property totals \pm 4.71 acres and is in unincorporated DeKalb County. The Petitioner is seeking to rezone the Subject Property from MR-2 (Medium Density Residential) and R-75 (Residential Medium Lot-75) to HR-2 (High Density Residential-2) and to amend the Future Land Use Map for the Subject Property from TN (Traditional Neighborhood) to TC (Town Center) to allow for the construction of a multi-family development.

The Worthing Companies will hold a virtual Community Meeting on October 26, 2022 at 7:00 pm via ZOOM to preview the proposal: https://sgrlaw.zoom.us/join / Webinar ID: 985 9919 6599 / Passcode: 520137.

We look forward to discussing the project with you and getting feedback on October 26, 2022. If you are unable to attend, have any questions regarding this application, or wish to reach out beforehand, please feel free to contact me.

With kind regards,

Dennis J. Webb, Jr.

Parcel I.D.:	Address
15 248 06 012	745 Arcadia Ave
15 248 06 011	751 Arcadia Ave
15 248 06 010	757 Arcadia Ave
15 248 06 009	763 Arcadia Ave
15 248 06 008	767 Arcadia Ave
15 248 06 025	769 Arcadia Ave
15 248 06 007	775 Arcadia Ave
15 248 06 006	781 Arcadia Ave
15 248 06 005	787 Arcadia Ave
15 247 02 028	746 Derrydown Way
15 247 03 013	747 Derrydown Way
15 247 02 029	758 Derrydown Way
15 247 02 030	770 Derrydown Way
15 247 03 015	771 Derrydown Way
15 247 02 031	782 Derrydown Way
15 247 03 014	759 Derrydown Way
15 247 03 016	783 Derrydown Way

WHITTLE DANNY 2718 ROYAL BLF DECATUR GA 30030 PITTS STEVEN D 2630 TALLEY ST UNIT 309 DECATUR GA 30030 SEABOARD WEEKES LLC P.O. BOX 1305 DECATUR GA 30031

NONNEMAN NICHOLAS 2729 ROYAL BLF DECATUR GA 30030 BIERMAN RICHARD BERRY 4120 CALGARY WAY LOUISVILLE KY 40241 MARTA 2424 PIEDMONT RD NE ATLANTA GA 30324

TALLEY COLUMBIA LLC P O BOX 1305 DECATUR GA 30031 PRINZ ASTRID 2630 TALLEY ST # 304 DECATUR GA 30030 MARTA 2424 PIEDMONT RD NE ATLANTA GA 30324

CLAUSSEN JON 803 DERRYDOWN WAY DECATUR GA 30030

BOSWELL ELLIOT 2630 TALLEY ST UNIT 401 DECATUR GA 30030 MARTA 2424 PIEDMONT RD NE ATLANTA GA 30324

URBAN REDEVELOPMENT AGENCY OF 509 N MCDONOUGH ST DECATUR GA 30030 COBB PAUL DAVID GERARD 2630 TALLEY ST # 424 DECATUR GA 30030 MARTA 2424 PIEDMONT RD NE ATLANTA GA 30324

DEKALB COUNTY 1300 COMMERCE DR DECATUR GA 30030 MASON LOIS JEANETTE 2630 TALLEY ST UNIT 420 DECATUR GA 30030

MARTA 2424 PIEDMONT RD NE ATLANTA GA 30324

RANKINE NICOLE 2630 TALLEY ST # 124 DECATUR GA 30030 GRID PROPERTIES LLC 2015 BOUNDARY ST 300 BEAUFORT SC 29902 SPRINGDALE PARTNERS LLLP PO BOX 1305 DECATUR GA 30031

PETERSON DEBORAH A 2630 TALLEY ST UNIT 110 DECATUR GA 30030 2670 E COLLEGE AVE DEC LLC 1290 AVENUE OF THE AMERICAS NEW YORK NY 10104 ARCADIA COTTAGES LLC PO BOX 1305 DECATUR GA 30031

URBAN INVESTMENTS 223 LLC 2630 TALLEY ST UNIT 322 DECATUR GA 30030 DERRYDOWN HOUSES LLC 1904 MONROE DR NE STE 235 ATLANTA GA 30324 ARCADIA COTTAGES LLC 1904 MONROE DR NE STE 235 ATLANTA GA 30324

SHUNNARAH CHRISTINA 2630 TALLEY ST DECATUR GA 30030 DERRYDOWN QUADS LLC 1904 MONROE DR NE STE 235 ATLANTA GA 30324 GARGIULO JOSEPH C PO BOX 33623 DECATUR GA 30033 GUZMAN SALIENA 747 HILLMONT AVE DECATUR GA 30030 BROOKS ELIZABETH Z 2740 ROYAL BLF DECATUR GA 30030 GILLETT KREUZBURG REVOCABLE 411 WALNUT ST # 16459 GREEN COVE SPRNGS FL 32043

REAGIN SEAN SAMUEL 772 HILLMONT AVE DECATUR GA 30032 LAVENDER REBECCA A 885 DERRYDOWN WAY DECATUR GA 30030

FILOSETA JUSTIN C 2630 TALLEY ST # 321 DECATUR GA 30030

WINTER RYAN T 780 HILLMONT AVE DECATUR GA 30030 PESTA IAN HENRY 821 DERRYDOWN WAY DECATUR GA 30030

URBAN INVESTMENTS 322 LLC 2630 TALLEY ST UNIT 322 DECATUR GA 30030

PSAILA MARY C 730 HILLMONT AVE DECATUR GA 30030 BROOKSHIRE RUSSELL C 814 DERRYDOWN WAY DECATUR GA 30030 BOWLES JADE B 2630 TALLEY ST # 409 DECATUR GA 30030

UNDERWOOD JOHN B 738 HILLMONT AVE DECATUR GA 30030 HOFF DAVID 1460 BATES CT NE BROOKHAVEN GA 30319 ERICKSON SARAH 2630 TALLEY ST # 425 DECATUR GA 30030

SOULE RYAN P 736 DALEROSE AVE DECATUR GA 30030 WINCHESTER JAMES J 2630 TALLEY ST # 103 DECATUR GA 30030 WOOD AMANDA M 2630 TALLEY ST DECATUR GA 30030

SAUNDERS ANNE WASHINGTON 748 DALEROSE AVE DECATUR GA 30030 OCONNOR PATRICIA 2630 TALLEY ST # 119 DECATUR GA 30030 DECATUR SV PROPERTY LLC 3154 LAWRENCEVILLE SUWANEE RD STE 103 SUWANEE GA 30024

STREIT JOHN F IV 764 DALEROSE AVE DECATUR GA 30030 BRADLEY MARY A REVOCABLE LIVING TRUST 2630 TALLEY ST UNIT 201

DERRYDOWN HOUSES LLC 1904 MONROE DR NE STE 235 ATLANTA GA 30324

DECATUR GA 30030

JOBSON MARY 2743 ZOAR AVE DECATUR GA 30030 MCCOMAS RYAN KEITH 2630 TALLEY ST UNIT 217 DECATUR GA 30030 HERBERT JOHN G 1904 MONROE DR NE # 235 ATLANTA GA 30324

TRUCKS DUANE HUDSON 2744 CRAIGIE AVE DECATUR GA 30030 KALINS JEFFREY C 140 BROADMOOR DR FAYETTEVILLE GA 30215

MARTA 3424 PEACHTREE RD NE STE 300 ATLANTA GA 30326 MARTA 2424 PIEDMONT RD NE ATLANTA GA 30324 BARNETT BRYAN F 762 HILLMONT AVE DECATUR GA 30030 DERRYDOWN HOUSES LLC PO BOX 1305 DECATUR GA 30031

MARTA 2424 PIEDMONT RD NE ATLANTA GA 30324 HERNDON BODFISH LIVING TRUST 2726 CRAIGIE AVE DECATUR GA 30030 DERRYDOWN HOUSES LLC 1904 MONROE DR NE STE 235 ATLANTA GA 30324

MARTA 2424 PIEDMONT RD NE ATLANTA GA 30324 QUERUBIN EUBERT 785 DALEROSE AVE DECATUR GA 30030

RIPLEY F MARTIN JR 844 DERRYDOWN WAY DECATUR GA 30030

MARTA 2424 PIEDMONT RD NE ATLANTA GA 30324 CASEY SUSAN C 525 HARDENDORF AVE ATLANTA GA 30307 BYRNE MEGHAN 858 DERRYDOWN WAY DECATUR GA 30030

MARTA 2424 PIEDMONT RD NE ATLANTA GA 30324 GARGIULO JOSEPH C P O BOX 33623 DECATUR GA 30033 URIZ JEREMY 2610 TALLEY ST DECATUR GA 30030

189 SAMS LLC PO BOX 1305 DECATUR GA 30031 BURNETTE BRYAN LIVING TRUST 760 DALEROSE AVE DECATUR GA 30030 KHAROD GRISHMA 2630 TALLEY ST UNIT 101 DECATUR GA 30030

ARCADIA COTTAGES LLC 1904 MONROE DR NE STE 235 ATLANTA GA 30324 JACKSON CRYSTAL LEIGH 788 DALEROSE AVE DECATUR GA 30030 RUDOLPH LISA A 2630 TALLEY ST # 105 DECATUR GA 30030

ECONOMY VICTOR J 1833 SMOKERISE SMT STONE MOUNTAIN GA 30087 MORGAN MAUREEN P P.O.BOX 1549 DECATUR GA 30031

STEPHENSON DEBORAH K 733 HILLMONT AVE DECATUR GA 30030 DOMKE LISA 2630 TALLEY ST UNIT 127 DECATUR GA 30030

HALE JULIE K 767 HILLMONT AVE DECATUR GA 30030 SOUKI JULIANA 2735 ROYAL BLF DECATUR GA 30030 ROBERTS CHELSEA N 2630 TALLEY ST UNIT 224 DECATUR GA 30030 CAMPBELL MELISSA 2630 TALLEY ST UNIT 220 DECATUR GA 30030 MARTA 3424 PEACHTREE RD NE STE 300 ATLANTA GA 30326 PASCHAL MARGARET LEE 717 HILLMONT AVE DECATUR GA 30030

SPEER TRAVIA L 2630 TALLEY ST # 202 DECATUR GA 30030

MARTA 3424 PEACHTREE RD NE STE 300 ATLANTA GA 30326 MOORE BEN N 2729 CRAIGIE AVE DECATUR GA 30030

STEIDEN PATRICK J 2630 TALLEY ST UNIT 303 DECATUR GA 30030 AVONDALE TOD I LLC 1454 LA FRANCE ST NE STE 200 ATLANTA GA 30307

KOFFLER ZACHARY 2719 CRAIGIE AVE DECATUR GA 30030

PATEL JIMMY 2630 TALLEY ST UNIT 307 DECATUR GA 30030

MARTA 2424 PIEDMONT RD NE ATLANTA GA 30324 EDGE NATHAN P 758 HILLMONT AVE DECATUR GA 30030

ELLOTT ASHLEY 2630 TALLEY ST # 407 DECATUR GA 30030

MARTA 2424 PIEDMONT RD NE ATLANTA GA 30324 LIOY ALICE IRENE 742 HILLMONT AVE DECATUR GA 30030

C AND I REVOCABLE LIVING TRUST 2630 TALLEY ST UNIT 411 DECATUR GA 30030

MARTA 2424 PIEDMONT RD NE ATLANTA GA 30324 KILGORE FAMILY REVOCABLE LIVING TRUST 749 DALEROSE AVE DECATUR GA 30030

MCDANIEL ABBEY 2630 TALLEY ST # 423 DECATUR GA 30030 MARTA 2424 PIEDMONT RD NE ATLANTA GA 30324 NGUYEN IV THANH 2725 E COLLEGE AVE DECATUR GA 30030

BYERS BETSY L PO BOX 2351 DECATUR GA 30031 ARCADIA COTTAGES LLC 1904 MONROE DR NE STE 235 ATLANTA GA 30324 GARGIULO JOSEPH C PO BOX 33623 DECATUR GA 30033

DERRYDOWN QUADS LLC 1904 MONROE DR NE STE 235 ATLANTA GA 30324 ECONOMY VICTOR J 1833 SMOKERISE SMT STONE MOUNTAIN GA 30087 WARNER BARBARA 780 DALEROSE AVE DECATUR GA 30030

DEKALB COUNTY 1300 COMMERCE DR DECATUR GA 30030 CARNEVALE CAROLINE 729 HILLMONT AVE DECATUR GA 30030 DEKALB COUNTY 1300 COMMERCE DR DECATUR GA 30030 GAYMON MATTHEW D 2746 ROYAL BLF DECATUR GA 30030 PAGE DONALD JAY 2630 TALLEY ST # 206 DECATUR GA 30030 MARTA 2424 PIEDMONT RD NE ATLANTA GA 30324

ROUSE HEATHER S 861 DERRYDOWN WAY DECATUR GA 30030 KUHSTOSS CHRISTOPHER MICHAEL 2630 TALLEY ST CONDO 326 DECATUR GA 30030 MARTA 2424 PIEDMONT RD NE ATLANTA GA 30324

ALLEN WILLIAM EDWARD 855 DERRYDOWN WAY DECATUR GA 30030 BROWN CONNOR 2630 TALLEY ST UNIT 324 DECATUR GA 30030

MARTA 2424 PIEDMONT RD NE ATLANTA GA 30324

SEABOARD PROPERTIES LP P O BOX 1305 DECATUR GA 30031 GUIDOTTI NICOLE M 2630 TALLEY ST UNIT 415 DECATUR GA 30030 MARTA 2424 PIEDMONT RD NE ATLANTA GA 30324

DERRYDOWN HOUSES LLC 1904 MONROE DR NE STE 235 ATLANTA GA 30324

ROBERT JANE 2872 LEXINGTON LAKES AVE BATON ROUGE LA 70810 MARTA 2424 PIEDMONT RD NE ATLANTA GA 30324

RAMAGE TUTTLE REBECCA 2630 TALLEY ST # 115 DECATUR GA 30030 PLYLER GLENN B 2630 TALLEY ST UNIT 1 DECATUR GA 30030

MARTA 2424 PIEDMONT RD NE ATLANTA GA 30324

NEWSOME JR DONALD GORDY 2630 TALLEY ST UNIT 117 DECATUR GA 30030 WINKLER RICHARD E 2630 TALLEY ST # 3 DECATUR GA 30030 ARCADIA COTTAGES LLC 1904 MONROE DR NE STE 235 ATLANTA GA 30324

MARCHIOLO ERYN M 2630 TALLEY ST # 205 DECATUR GA 30030 DERRYDOWN QUADS LLC 1904 MONROE DR NE STE 235 ATLANTA GA 30324 ARCADIA COTTAGES LLC 1904 MONROE DR NE STE 235 ATLANTA GA 30324

BAUGNON MARIE 2630 TALLEY ST #211 DECATUR GA 30030 DERRYDOWN QUADS LLC 1904 MONROE DR NE STE 235 ATLANTA GA 30324 CASLER WILLIAM D 741 HILLMONT AVE DECATUR GA 30030

MCLEAN JELANI A 4735 S LANGLEY AVE APT 2 CHICAGO IL 60615 MARTA 2424 PIEDMONT RD NE ATLANTA GA 30324 THOMPSON MICHAEL J 737 HILLMONT AVE DECATUR GA 30030 CARLSON RHOEN C 755 HILLMONT AVE DECATUR GA 30030

DOWNTOWN DEVELOPMENT AUTHORITY 3715 NORTHSID PKWY PLZ STE 200 ATLANTA GA 30327

LIA SCOTT 2630 TALLEY ST # 228 DECATUR GA 30030

HIGDON JASON 2715 CRAIGIE AVE DECATUR GA 30030 SCANTLIN TIMOTHY T 2722 ROYAL BLF DECATUR GA 30030 PETTY LINDSAY S 2630 TALLEY ST UNIT 311 ATLANTA GA 30330

SNYDER NICHOLAS A 2707 CRAIGIE AVE DECATUR GA 30030 LINKTHUN SONYA 2717 ROYAL BLF DECATUR GA 30030

THWAITS STEPHEN M 2630 TALLEY ST UNIT 317 DECATUR GA 30030

BURNETTE BRYAN LIVING TRUST 760 DALEROSE AVE DECATUR GA 30030 O SULLIVAN GARETH JOHN 809 DERRYDOWN WAY DECATUR GA 30030 JEWSOME WAUQUITA 2630 TALLEY ST UNIT 306 DECATUR GA 30030

OSTAPIEJ LAURA 757 DALEROSE AVE DECATUR GA 30030 DOLLARHIDE ANNE 870 DERRYDOWN WAY DECATUR GA 30030 JOHNSON FRED 2630 TALLEY ST UNIT 302 DECATUR GA 30030

SMITH SARAH ELIZABETH 739 DALEROSE AVE DECATUR GA 30030 CITY OF DECATUR GEORGIA 509 N MCDONOUGH ST DECATUR GA 30030

REID MARIO 2630 TALLEY ST # 403 DECATUR GA 30030

ABER CINDY S 735 DALEROSE AVE DECATUR GA 30030 URBAN REDEVELOPMENT AGENCY 509 N MCDONOUGH ST DECATUR GA 30030 BEASLEY HUGH F 760 BROWN PL DECATUR GA 30030

KING DAVID R 717 DALEROSE AVE DECATUR GA 30030 BLANCH ABRAHAM 2630 TALLEY ST UNIT 120 DECATUR GA 30030 FITCH MARVIN 2630 TALLEY ST UNIT #422 DECATUR GA 30030

HOBBS WARD W 725 BROWN PL DECATUR GA 30030 JONES LESIA M PO BOX 3347 LOFT 108 DECATUR GA 30031 2670 E COLLEGE AVE DEC LLC 1290 AVENUE OF THE AMERICAS NEW YORK NY 10104

VANCE JACOB 75 HANCOCK ST #5 CAMBRIDGE MA 2139 JOHNSON NINA 4328 DOGWOOD TRC DECATUR GA 30034 2670 E COLLEGE AVE DEC LLC 1290 AVENUE OF THE AMERICAS NEW YORK NY 10104 BAGRIANSKY JOACHIM 1904 MONROE DR NE # 235 ATLANTA GA 30324 ARCADIA COTTAGES LLC 1904 MONROE DR NE STE 235 ATLANTA GA 30324 BURNETTE BRYAN LIVING TRUST 760 DALEROSE AVE DECATUR GA 30030

DERRYDOWN QUADS LLC 1904 MONROE DR NE STE 235 ATLANTA GA 30324 GARGIULO JOSEPH C P O BOX 33623 DECATUR GA 30033 HUGHES RAYLYNN 756 DALEROSE AVE DECATUR GA 30030

MARTA 2424 PIEDMONT RD NE ATLANTA GA 30324 DEKALB COUNTY 1300 COMMERCE DR DECATUR GA 30030

HAWK JONELLE W 871 DERRYDOWN WAY DECATUR GA 30030

MARTA 2424 PIEDMONT RD NE ATLANTA GA 30324 KAUTTER NICOLE 766 HILLMONT AVE DECATUR GA 30030 POWELL CHRISTIE 865 DERRYDOWN WAY DECATUR GA 30030

MARTA 2424 PIEDMONT RD NE ATLANTA GA 30324 GRINER BERNDT H 776 HILLMONT AVE DECATUR GA 30030 TEWELL RICHARD SCOTT REVOC LIVING TRUS 849 DERRYDOWN WAY DECATUR GA 30030

MARTA

2424 PIEDMONT RD NE ATLANTA GA 30324 GILBERT ANDREW 2283 WINELEAS RD DECATUR GA 30033 SEABOARD PROPERTIES LLC PO BOX 1305

MARTA 2424 PIFI

2424 PIEDMONT RD NE ATLANTA GA 30324 SWEAT JOHN COOPER 734 HILLMONT AVE DECATUR GA 30030 RITAN MICHELE 836 DERRYDOWN WAY DECATUR GA 30030

DECATUR GA 30030

SPRINGDALE PARTNERS LLLP

PO BOX 1305 DECATUR GA 30031 DAVIS ASHLEY GIBBS 118 WINNONA DR DECATUR GA 30030 THOMAS MATHEW J 1274 FENWAY CIR DECATUR GA 30030

SEABOARD PROPERTIES LP 111 NEW ST

111 NEW ST DECATUR GA 30030 NGUYEN VI THANH 2729 E COLLEGE AVE DECATUR GA 30030 IZUORA KENNETH 5646 MASA MOUNTAIN DR LAS VEGAS NV 89135

ARCADIA COTTAGES LLC 1904 MONROE DR NE STE 235 ATLANTA GA 30324 BROWN MICHAEL V 768 DALEROSE AVE DECATUR GA 30030 YANG BO 5285 BLUE YARROW RUN NORCROSS GA 30092 GILBERT BILLIE R 280 RIM ROCK RD KERRVILLE TX 78028 DERRYDOWN QUADS LLC 1904 MONROE DR NE STE 235 ATLANTA GA 30324 ARCADIA COTTAGES LLC 1904 MONROE DR NE STE 235 ATLANTA GA 30324

WHITE MARGARET M 2630 TALLEY ST # 210 DECATUR GA 30030 MARTA 3424 PEACHTREE RD NE STE 300 ATLANTA GA 30326 DEKALB COUNTY 1300 COMMERCE DR DECATUR GA 30030

ROLLINS ROBERT SAM 2630 TALLEY ST UNIT 204 DECATUR GA 30030 MARTA 3424 PEACHTREE RD NE STE 300 ATLANTA GA 30326 DEKALB COUNTY 1300 COMMERCE DR DECATUR GA 30030

HIRSH DANIEL MAX 69 OAKRIDGE AVE SE ATLANTA GA 30317 MARTA 2424 PIEDMONT RD NE ATLANTA GA 30324 DONOFRIO CORDELL J 2723 CRAIGIE AVE DECATUR GA 30030

CROOM ROBERT D 2630 TALLEY ST UNIT 328 DECATUR GA 30030

MARTA 2424 PIEDMONT RD NE ATLANTA GA 30324 DEKALB COUNTY 1300 COMMERCE DR DECATUR GA 30030

ANDERSON ZACHARY W 2630 TALLEY ST # 417 DECATUR GA 30030

MARTA 2424 PIEDMONT RD NE ATLANTA GA 30324 SKILLMAN BEN 773 DALEROSE AVE DECATUR GA 30030

FORD VANESSA RENILDE 2630 TALLEY ST # 419 DECATUR GA 30030 MARTA 2424 PIEDMONT RD NE ATLANTA GA 30324 WALKER ERIN GIVENS 767 DALEROSE AVE DECATUR GA 30030

ARTER JAMES R 2630 TALLEY ST UNIT 402 DECATUR GA 30030 MARTA 2424 PIEDMONT RD NE ATLANTA GA 30324 DALEROSE PROPERTY MANAGEMENT LLC 729 DALEROSE AVE DECATUR GA 30030

HOUSING AUTHORITY OF THE 750 COMMERCE DR # 110 DECATUR GA 30030 MARTA 2424 PIEDMONT RD NE ATLANTA GA 30324 FORSON COURTNEY 723 DALEROSE AVE DECATUR GA 30030

DERRYDOWN HOLDINGS LLC 2677 E COLLEGE AVE DECATUR GA 30030 ARCADIA COTTAGES LLC P O BOX 1305 DECATUR GA 30031 OTT TYLER 729 BROWN PL DECATUR GA 30030 GARGIULO JOSEPH C P O BOX 33623 **DECATUR GA 30033**

PAVEY THERESA ANN 2630 TALLEY ST UNIT 102 DECATUR GA 30030

DECATUR SV PROPERTY LLC 3154 LAWRENCEVILLE SUWANEE RD STE 103 SUWANEE GA 30024

SIZER CAROLINE 2630 TALLEY ST # 203 **DECATUR GA 30030**

DERRYDOWN QUADS LLC 1904 MONROE DR NE STE 235 ATLANTA GA 30324

MILLS LORRAINE P 2736 ROYAL BLF DECATUR GA 30030 WRIGHT JASON 2630 TALLEY ST UNIT 215 DECATUR GA 30030

LBS HOLDINGS LLC 2677 E COLLEGE AVE DECATUR GA 30030

OUSLEY OPAL YATES 2726 ROYAL BLF DECATUR GA 30030

CAPELOUTO AARON JOSEPH 2630 TALLEY ST UNIT 219 DECATUR GA 30030

DERRYDOWN QUADS LLC 1904 MONROE DR NE 235 ATLANTA GA 30324

MCEWEN KEISHA 891 DERRYDOWN WAY DECATUR GA 30030

SUNNY JAMES A 2630 TALLEY ST UNIT 319 DECATUR GA 30030

DERRYDOWN QUADS LLC 1904 MONROE DR NE STE 235 ATLANTA GA 30324

LUDSIN HALLIE G 881 DERRYDOWN WAY DECATUR GA 30030

YENNA MARSHA ANNE **2630 TALLEY ST UNIT 323 DECATUR GA 30030**

MARTA 2424 PIEDMONT RD NE ATLANTA GA 30324

ANDERSON CLAIRE ELIZABETH 843 DERRYDOWN WAY DECATUR GA 30030

SAGE RYAN **2630 TALLEY ST UNIT 320** DECATUR GA 30030

MARTA 2424 PIEDMONT RD NE ATLANTA GA 30324

FERGUSON LEO JR 827 DERRYDOWN WAY DECATUR GA 30030

MONTIGNY TINA A 2630 TALLEY ST UNIT 308 DECATUR GA 30030

MARTA 2424 PIEDMONT RD NE ATLANTA GA 30324

BOARD OF EDUCATION OF THE CITY OF DECATU 125 ELECTRIC AVE

DECATUR GA 30030

MORRIS ROBERT DANIEL 2630 TALLEY ST UNIT 408 DECATUR GA 30030

MARTA 2424 PIEDMONT RD NE ATLANTA GA 30324

DYNNESON ELANE 2630 TALLEY ST UNIT 106 DECATUR GA 30030

MARTIN MELISSA ANN 2630 TALLEY ST # 404 DECATUR GA 30030

2424 PIEDMONT RD NE ATLANTA GA 30324

SEABOARD PROPERTIES LP 111 NEW ST DECATUR GA 30030 WAFFLE HOUSE INC 5986 FINANCIAL DR NORCROSS GA 30071 BARNES JUSTIN R 875 DERRYDOWN WAY DECATUR GA 30030

189 SAMS LLC PO BOX 1305 DECATUR GA 30031 HERBERT MARIE 1828 CHRISTOPHER DR CONYERS GA 30094 GODWIN GREGORY L 831 DERRYDOWN WAY DECATUR GA 30030

DOWNTOWN DEVELOPMENT AUTHORITY OF 21 N AVONDALE PLZ AVONDALE ESTATES GA 30002 PAGUAGA MARY E 735 BROWN PL DECATUR GA 30030

GIBBONS SCOTT P 802 DERRYDOWN WAY DECATUR GA 30030

ARCADIA COTTAGES LLC P O BOX 1305 DECATUR GA 30031 BARNES CAMERON CHARLES 728 DALEROSE AVE DECATUR GA 30030 JOY RHONDA 864 DERRYDOWN WAY DECATUR GA 30030

ARCADIA COTTAGES LLC 1904 MONROE DR NE STE 235 ATLANTA GA 30324 HUGHES RAYLYNN 756 DALEROSE AVE DECATUR GA 30030 BALL JAMES M 2112 PALIFOX DR NE ATLANTA GA 30307

ARCADIA COTTAGES LLC 1904 MONROE DR NE STE 235 ATLANTA GA 30324 ROARK MEREDITH 2630 TALLEY ST # 125 DECATUR GA 30030

MCCOY LU HSI TSENG 789 HILLMONT AVE DECATUR GA 30030 EASTERWOOD MICHAEL H 2915 E PONCE DE LEON AVE DECATUR GA 30030

GARBER MATTHEW BRENNAN 777 HILLMONT AVE DECATUR GA 30030 DELIA WILLIAM JR JR 2732 ROYAL BLF DECATUR GA 30030 DODD ANDREW J 613 N PATTERSON ST VALDOSTA GA 31601

SHAFFER DIAN A 2718 CRAIGIE AVE DECATUR GA 30030 PROCTOR KAITLIN BAKER 861 ASHFIELD DR DECATUR GA 30030 WAI EE HO 2630 TALLEY ST UNIT 222 DECATUR GA 30030

DALEROSE LLC 768 DALEROSE AVE DECATUR GA 30030 DERRYDOWN HOUSES LLC PO BOX 1305 DECATUR GA 30031 ROOT DAVID F 210 N CANDLER ST DECATUR GA 30030 PARK JI IN 2630 TALLEY ST # 325 DECATUR GA 30030 MARTA 2424 PIEDMONT RD NE ATLANTA GA 30324 MAZZOLINI THOMAS J 2739 CRAIGIE AVE DECATUR GA 30030

LINKENHOKER BRAD 2630 TALLEY ST # 310 DECATUR GA 30030 MARTA 2424 PIEDMONT RD NE ATLANTA GA 30324 KERNER PATRICIA A 754 HILLMONT AVE DECATUR GA 30030

BOWDEN RHONDA P 2630 TALLEY ST UNIT 405 DECATUR GA 30030

MARTA 2424 PIEDMONT RD NE ATLANTA GA 30324 MANIVANNAN MITHUN 784 HILLMONT AVE DECATUR GA 30030

ALPHONSO MERVYN L 3830 KENNENT SQ SUWANEE GA 30024 SEABOARD PROPERTIES LP 111 NEW ST DECATUR GA 30030 THIEL STEVEN H 777 DALEROSE AVE DECATUR GA 30030

LEVETT DEANA 1178 GRASSY OAT LN LAWRENCEVILLE GA 30045 AVONDALE ESTATES CITY OF 21 N AVONDALE PLZ AVONDALE ESTATES GA 30002 PEREZ GLADYMYR I 716 HILLMONT AVE DECATUR GA 30030

COLLEGE AVENUE INVESTMENTS LLC 2693 E COLLEGE AVE DECATUR GA 30030 ARCADIA COTTAGES LLC PO BOX 1305 DECATUR GA 30031 PASHEL BRIAN 746 HILLMONT AVE DECATUR GA 30030

DERRYDOWN QUADS LLC 1904 MONROE DR NE STE 235 ATLANTA GA 30324 ARCADIA COTTAGES LLC P O BOX 1305 DECATUR GA 30031 TUCKER DANIEL DAY 722 DALEROSE AVE DECATUR GA 30030

DERRYDOWN QUADS LLC 1904 MONROE DR NE STE 235 ATLANTA GA 30324 ARCADIA COTTAGES LLC 1904 MONROE DR NE STE 235 ATLANTA GA 30324 STILWELL ELIZABETH 734 DALEROSE AVE DECATUR GA 30030

MARTA P.O. BOX 570722 ATLANTA GA 30357 VAND GROUP LLC 240 GLEN LAKE DR NW ATLANTA GA 30327

MARTA 2424 PIEDMONT RD NE ATLANTA GA 30324 BOEVER HOLLY STEWART 785 HILLMONT AVE DECATUR GA 30030



Firm Mailing Book For Accountable Mail Hasler Name and Address of Sender Check type of mail or service 10/11/2022 □ AdutSgratureRequired £ Priority Mail Express \$59.699 Cathy Ellington C: Adult Screame Restricted Delivery & Registered Mail Affix Stamp Here Smith, Gambrell & Russell, LLP Certified Mail (for additional copies of this receipt 1105 West Peachtree Street, NE £ Petum Receipt for Postmark with Date of Receipt. Catified Mail Restricted Delivery Mederdee Suite 1000 ZIP 30301 Atlanta, GA 30309 011011636202 Collection Delivery (CCD) £ ScreweConfirmation insured/Mail £ Screture Confirmation Hasler **Restricted Delivery** □ RigityMail 10/11/2022 Actual V: USPS Tracking/Article Number Addressee (Name, Street, City, State, & Z P Code 141) Postage (Extra Handling if Registe Charge Service) Fee WHITTLE DANNY 2718 ROYAL BLF 1. **DECATUR GA 30030** 47 011011636292 .57 PITTS STEVEN D 2630 TALLEY ST UNIT 309 2. .47 **DECATUR GA 30030** .57 SEABOARD WEEKES LLC P.O. BOX 1305 3. **DECATUR GA 30031** .57 .47 NONNEMAN NICHOLAS 2729 ROYAL BLF 4. .57 .47 **DECATUR GA 30030** IN POST OF BIERMAN RICHARD BERRY 4120 CALGARY WAY 5. .57 .47 **LOUISVILLE KY 40241** MARTA 2424 PIEDMONT RD NE 6. .57 47 ATLANTA GA 30324 TEE SI. M TALLEY COLUMBIA LLC 7 P O BOX 1305 **DECATUR GA 30031** .47 .57

PS Form 3877, January 2017 (Page 1 of 26) PSN 7530 02-000 9098

Complete in lnk

							TT	- -	
	PRINZ ASTRID 2630 TALLEY ST #304 DECATUR GA 30030	.57	.47						
	MARTA 2424 PIEDMONT RD NE ATLANTA GA 30324	.57	.47						
0.	CLAUSSEN JON 803 DERRYDOWN WAY DECATUR GA 30030	.57	.47						
1.	BOSWELL ELLIOT 2630 TALLEY ST UNIT 401 DECATUR GA 30030	.57	.47						
2.	URBAN REDEVELOPMENT AGENCY OF 509 N MCDONOUGH ST DECATUR GA 30030	.57	.47						
3.	COBB PAUL DAVID GERARD 2630 TALLEY ST # 424 DECATUR GA 30030	.57	.47						
4.	DEKALB COUNTY 1300 COMMERCE DR DECATUR GA 30030	.57	.47	_					
5.	MASON LOIS JEANETTE 2630 TALLEY ST UNIT 420 DECATUR GA 30030	.57	.47		M 209	OFFICE			
6.	RANKINE NICOLE 2630 TALLEY ST # 124 DECATUR GA 30030	.57	.47	1	CT.	1 7000	30309-3958		
	DEGRICATION OF THE PROPERTY OF			1	OCT	110	303		

17.	GRID PROPERTIES LLC 2015 BOUNDARY ST 300 BEAUFORT SC 29902	.57	.47							
18.	SPRINGDALE PARTNERS LLLP PO BOX 1305 DECATUR GA 30031	.57	.47							
19.	PETERSON DEBORAH A 2630 TALLEY ST UNIT 110 DECATUR GA 30030	.57	.47							
20.	2670 E COLLEGE AVE DEC LLC 1290 AVENUE OF THE AMERICAS NEW YORK NY 10104	.57	.47							
21.	ARCADIA COTTAGES LLC PO BOX 1305 DECATUR GA 30031	.57	.47							
22.	URBAN INVESTMENTS 223 LLC 2630 TALLEY ST UNIT 322 DECATUR GA 30030	.57	.47							
23.	DERRYDOWN HOUSES LLC 1904 MONROE DR NE STE 235 ATLANTA GA 30324	.57	.47							
24.	ARCADIA COTTAGES LLC 1904 MONROE DR NE STE 235 ATLANTA GA 30324	.57	.47							
25.	SHUNNARAH CHRISTINA 2630 TALLEY ST DECATUR GA 30030	.57	.47		1	POSTO	FFICE			
26.	DERRYDOWN QUADS LLC 1904 MONROE DR NE STE 235 ATLANTA GA 30324	.57	.47		MIDTO	oct l	, 2022	1 30505 940		

27.	GARGIULO JOSEPH C PO BOX 33623 DECATUR GA 30033	.57	.47					
28.	GUZMAN SALIENA 747 HILLMONT AVE DECATUR GA 30030	.57	.47					
29.	REAGIN SEAN SAMUEL 772 HILLMONT AVE DECATUR GA 30032	.57	.47					
30.	WINTER RYAN T 780 HILLMONT AVE DECATUR GA 30030	.57	.47					
31.	PSAILA MARY C 730 HILLMONT AVE DECATUR GA 30030	.57	.47					
32.	UNDERWOOD JOHN B 738 HILLMONT AVE DECATUR GA 30030	.57	.47					
33.	SOULE RYAN P 736 DALEROSE AVE DECATUR GA 30030	.57	.47					
34.	SAUNDERS ANNE WASHINGTON 748 DALEROSE AVE DECATUR GA 30030	.57	.47			POST		
35.	STREIT JOHN F IV 764 DALEROSE AVE DECATUR GA 30030	.57	.47		1		033 8	
36.	JOBSON MARY 2743 ZOAR AVE DECATUR GA 30030	.57	.47		tre West	CITIZ		

37.	TRUCKS DUANE HUDSON 2744 CRAIGIE AVE DECATUR GA 30030	.57	.47	
38.	BROOKS ELIZABETH Z 2740 ROYAL BLF DECATUR GA 30030	.57	.47	
39.	LAVENDER REBECCA A 885 DERRYDOWN WAY DECATUR GA 30030	.57	.47	
40.	PESTA IAN HENRY 821 DERRYDOWN WAY DECATUR GA 30030	.57	.47	
41.	BROOKSHIRE RUSSELL C 814 DERRYDOWN WAY DECATUR GA 30030	.57	.47	
42.	HOFF DAVID 1460 BATES CT NE BROOKHAVEN GA 30319	.57	.47	
43.	WINCHESTER JAMES J 2630 TALLEY ST # 103 DECATUR GA 30030	.57	.47	
44.	OCONNOR PATRICIA 2630 TALLEY ST # 119 DECATUR GA 30030	.57	.47	BUTOWIN POST OF PICE
45.	BRADLEY MARY A REVOCABLE LIVING TRUST 2630 TALLEY ST UNIT 201 DECATUR GA 30030	.57	.47	Ø OCT 1 1 2022
46.	MCCOMAS RYAN KEITH 2630 TALLEY ST UNIT 217 DECATUR GA 30030	.57	.47	ST. ATLANTA SUS

47.	KALINS JEFFREY C 140 BROADMOOR DR FAYETTEVILLE GA 30215	.57	.47					
48.	GILLETT KREUZBURG REVOCABLE 411 WALNUT ST # 16459 GREEN COVE SPRNGS FL 32043	.57	.47					
49.	FILOSETA JUSTIN C 2630 TALLEY ST # 321 DECATUR GA 30030	.57	.47					
50.	URBAN INVESTMENTS 322 LLC 2630 TALLEY ST UNIT 322 DECATUR GA 30030	.57	.47					
51.	BOWLES JADE B 2630 TALLEY ST # 409 DECATUR GA 30030	.57	.47					
52.	ERICKSON SARAH 2630 TALLEY ST # 425 DECATUR GA 30030	.57	.47					
53.	WOOD AMANDA M 2630 TALLEY ST DECATUR GA 30030	.57	.47					
54.	DECATUR SV PROPERTY LLC 3154 LAWRENCEVILLE SUWANEE RD STE 103 SUWANEE GA 30024	.57	.47					
55.	DERRYDOWN HOUSES LLC 1904 MONROE DR NE STE 235 ATLANTA GA 30324	.57	.47		MOTOW	N POST OFFI		
56.	HERBERT JOHN G 1904 MONROE DR NE # 235 ATLANTA GA 30324	.57	.47		OCT 1	1 2022	88	

PS Form 3877, January 2017 (Page 6 of 28) PSN 7530-02-000-9098

Complete in Ink

57.	MARTA 3424 PEACHTREE RD NE STE 300 ATLANTA GA 30326	.57	.47	
58.	189 SAMS LLC PO BOX 1305 DECATUR GA 30031	.57	.47	
59.	ARCADIA COTTAGES LLC 1904 MONROE DR NE STE 235 ATLANTA GA 30324	.57	.47	
60.	ECONOMY VICTOR J 1833 SMOKERISE SMT STONE MOUNTAIN GA 30087	.57	.47	
61.	STEPHENSON DEBORAH K 733 HILLMONT AVE DECATUR GA 30030	.57	.47	
62.	HALE JULIE K 767 HILLMONT AVE DECATUR GA 30030	.57	.47	
63.	BARNETT BRYAN F 762 HILLMONT AVE DECATUR GA 30030	.57	.47	
64.	HERNDON BODFISH LIVING TRUST 2726 CRAIGIE AVE DECATUR GA 30030	.57	.47	NOTOWN POST OFFICE
65.	QUERUBIN EUBERT 785 DALEROSE AVE DECATUR GA 30030	.57	.47	OCT 1 2022 8
66.	CASEY SUSAN C 525 HARDENDORF AVE ATLANTA GA 30307	.57	.47	THE ST. ATLANTACE

67.	GARGIULO JOSEPH C P O BOX 33623 DECATUR GA 30033	.57	.47	
68.	BURNETTE BRYAN LIVING TRUST 760 DALEROSE AVE DECATUR GA 30030	.57	.47	
69.	JACKSON CRYSTAL LEIGH 788 DALEROSE AVE DECATUR GA 30030	.57	.47	
70.	SOUKI JULIANA 2735 ROYAL BLF DECATUR GA 30030	.57	.47	
71.	DERRYDOWN HOUSES LLC PO BOX 1305 DECATUR GA 30031	.57	.47	
72.	DERRYDOWN HOUSES LLC 1904 MONROE DR NE STE 235 ATLANTA GA 30324	.57	.47	
73.	RIPLEY F MARTIN JR 844 DERRYDOWN WAY DECATUR GA 30030	.57	.47	
74.	BYRNE MEGHAN 858 DERRYDOWN WAY DECATUR GA 30030	.57	.47	O OWN POSTOS
75.	URIZ JEREMY 2610 TALLEY ST DECATUR GA 30030	.57	.47	₹ 0CT 11 2022
76.	KHAROD GRISHMA 2630 TALLEY ST UNIT 101 DECATUR GA 30030	.57	.47	The state of the s

77.	RUDOLPH LISA A 2630 TALLEY ST # 105 DECATUR GA 30030	.57	.47	
78.	MORGAN MAUREEN P P.O.BOX 1549 DECATUR GA 30031	.57	.47	
79.	DOMKE LISA 2630 TALLEY ST UNIT 127 DECATUR GA 30030	.57	.47	
80.	ROBERTS CHELSEA N 2630 TALLEY ST UNIT 224 DECATUR GA 30030	.57	.47	
81.	CAMPBELL MELISSA 2630 TALLEY ST UNIT 220 DECATUR GA 30030	.57	.47	
82.	SPEER TRAVIA L 2630 TALLEY ST # 202 DECATUR GA 30030	.57	.47	
83.	STEIDEN PATRICK J 2630 TALLEY ST UNIT 303 DECATUR GA 30030	.57	.47	
84.	PATEL JIMMY 2630 TALLEY ST UNIT 307 DECATUR GA 30030	.57	.47	INOTOWN POST OF
85.	ELLOTT ASHLEY 2630 TALLEY ST # 407 DECATUR GA 30030	.57	.47	QCT 1 2022
86.	C AND I REVOCABLE LIVING TRUST 2630 TALLEY ST UNIT 411 DECATUR GA 30030	.57	.47	A TLANTA CAS

87.	MCDANIEL ABBEY 2630 TALLEY ST # 423 DECATUR GA 30030	.57	.47								
88.	BYERS BETSY L PO BOX 2351 DECATUR GA 30031	.57	.47								
89.	DERRYDOWN QUADS LLC 1904 MONROE DR NE STE 235 ATLANTA GA 30324	.57	.47								
90.	DEKALB COUNTY 1300 COMMERCE DR DECATUR GA 30030	.57	.47								
91.	MARTA 3424 PEACHTREE RD NE STE 300 ATLANTA GA 30326	.57	.47								
92.	ARCADIA COTTAGES LLC 1904 MONROE DR NE STE 235 ATLANTA GA 30324	.57	.47								
93.	ECONOMY VICTOR J 1833 SMOKERISE SMT STONE MOUNTAIN GA 30087	.57	.47								
94.	CARNEVALE CAROLINE 729 HILLMONT AVE DECATUR GA 30030	.57	.47				2415				
95.	PASCHAL MARGARET LEE 717 HILLMONT AVE DECATUR GA 30030	.57	.47			6	00-	0070	a Car		
96.	MOORE BEN N 2729 CRAIGIE AVE DECATUR GA 30030	.57	.47			2 WEST PERS	061 1	1 2022			
					1	1	PEE ST.	ATT SHITA	7/	1	

97.	KOFFLER ZACHARY 2719 CRAIGIE AVE DECATUR GA 30030	.57	.47					
98.	EDGE NATHAN P 758 HILLMONT AVE DECATUR GA 30030	.57	.47					
99.	LIOY ALICE IRENE 742 HILLMONT AVE DECATUR GA 30030	.57	.47					
100.	KILGORE FAMILY REVOCABLE LIVING TRUST 749 DALEROSE AVE DECATUR GA 30030	.57	.47					
101.	NGUYEN IV THANH 2725 E COLLEGE AVE DECATUR GA 30030	.57	.47					
102.	GARGIULO JOSEPH C PO BOX 33623 DECATUR GA 30033	.57	.47					
103.	WARNER BARBARA 780 DALEROSE AVE DECATUR GA 30030	.57	.47			1809		
104.	DEKALB COUNTY 1300 COMMERCE DR DECATUR GA 30030	.57	.47		1	WH POST	WICE S	
105.	GAYMON MATTHEW D 2746 ROYAL BLF DECATUR GA 30030	.57	.47		Traines!	OCT 11		
106.	ROUSE HEATHER S 861 DERRYDOWN WAY DECATUR GA 30030	.57	.47			CATTREE ST	ATLA	

ALLEN WILLIAM EDWARD 855 DERRYDOWN WAY DECATUR GA 30030	.57	.47					
SEABOARD PROPERTIES LP P O BOX 1305 DECATUR GA 30031	.57	.47					
DERRYDOWN HOUSES LLC 1904 MONROE DR NE STE 235 ATLANTA GA 30324	.57	.47					
RAMAGE TUTTLE REBECCA 2630 TALLEY ST # 115 DECATUR GA 30030	.57	.47					
NEWSOME JR DONALD GORDY 2630 TALLEY ST UNIT 117 DECATUR GA 30030	.57	.47					
MARCHIOLO ERYN M 2630 TALLEY ST # 205 DECATUR GA 30030	.57	.47					
BAUGNON MARIE 2630 TALLEY ST #211 DECATUR GA 30030	.57	.47					
MCLEAN JELANI A 4735 S LANGLEY AVE APT 2 CHICAGO IL 60615	.57	.47					
PAGE DONALD JAY 2630 TALLEY ST # 206 DECATUR GA 30030	.57	.47		WOTOWN F	057 0190		
KUHSTOSS CHRISTOPHER MICHAEL 2630 TALLEY ST CONDO 326 DECATUR GA 30030	.57	.47	To the	OCT 11	2022 3		
	SEABOARD PROPERTIES LP P O BOX 1305 DECATUR GA 30031 DERRYDOWN HOUSES LLC 1904 MONROE DR NE STE 235 ATLANTA GA 30324 RAMAGE TUTTLE REBECCA 2630 TALLEY ST # 115 DECATUR GA 30030 NEWSOME JR DONALD GORDY 2630 TALLEY ST UNIT 117 DECATUR GA 30030 MARCHIOLO ERYN M 2630 TALLEY ST # 205 DECATUR GA 30030 BAUGNON MARIE 2630 TALLEY ST #211 DECATUR GA 30030 MCLEAN JELANI A 4735 S LANGLEY AVE APT 2 CHICAGO IL 60615 PAGE DONALD JAY 2630 TALLEY ST # 206 DECATUR GA 30030 KUHSTOSS CHRISTOPHER MICHAEL 2630 TALLEY ST CONDO 326	S55 DERRYDOWN WAY DECATUR GA 30030 .57	S55 DERRYDOWN WAY DECATUR GA 30030 .57 .47	S55 DERRYDOWN WAY DECATUR GA 30030 .57 .47	SSE DERRYDOWN WAY DECATUR GA 30030 .57 .47	SEABOARD PROPERTIES LP DO BOX 1305 SEABOARD PROPERTIES LP DO BOX 1305 DECATUR GA 30031 ST	SEABOARD PROPERTIES LP

BROWN CONNOR 2630 TALLEY ST UNIT 324 DECATUR GA 30030	.57	.47		
GUIDOTTI NICOLE M 2630 TALLEY ST UNIT 415 DECATUR GA 30030	.57	.47		
ROBERT JANE 2872 LEXINGTON LAKES AVE BATON ROUGE LA 70810	.57	.47		
PLYLER GLENN B 2630 TALLEY ST UNIT 1 DECATUR GA 30030	.57	.47		
WINKLER RICHARD E 2630 TALLEY ST #3 DECATUR GA 30030	.57	.47		
DERRYDOWN QUADS LLC 1904 MONROE DR NE STE 235 ATLANTA GA 30324	.57	.47		
DERRYDOWN QUADS LLC 1904 MONROE DR NE STE 235	.57	.47		SIOTOWN POST
ARCADIA COTTAGES LLC 1904 MONROE DR NE STE 235 ATLANTA GA 30324	.57	.47		OCT 11 2022
CASLER WILLIAM D 741 HILLMONT AVE DECATUR GA 30030	.57	.47		THE ST. AN ANTI-CH.
THOMPSON MICHAEL J 737 HILLMONT AVE DECATUR GA 30030	.57	.47		
	DERRYDOWN QUADS LLC 1904 MONROE DR NE STE 235 ATLANTA GA 30324 CASLER WILLIAM D 741 HILLMONT AVE DECATUR GA 30030 GUIDOTTI NICOLE M 2630 TALLEY ST UNIT 415 DECATUR GA 30030 PLYLER GLENN B 2630 TALLEY ST UNIT 1 DECATUR GA 30030 DERRYDOWN QUADS LLC 1904 MONROE DR NE STE 235 ATLANTA GA 30324 CASLER WILLIAM D 741 HILLMONT AVE DECATUR GA 30030 THOMPSON MICHAEL J 737 HILLMONT AVE	2630 TALLEY ST UNIT 324 DECATUR GA 30030 GUIDOTTI NICOLE M 2630 TALLEY ST UNIT 415 DECATUR GA 30030 ROBERT JANE 2872 LEXINGTON LAKES AVE BATON ROUGE LA 70810 PLYLER GLENN B 2630 TALLEY ST UNIT 1 DECATUR GA 30030 WINKLER RICHARD E 2630 TALLEY ST UNIT 1 DECATUR GA 30030 WINKLER RICHARD E 2630 TALLEY ST #3 DECATUR GA 30030 DERRYDOWN QUADS LLC 1904 MONROE DR NE STE 235 ATLANTA GA 30324 DERRYDOWN QUADS LLC 1904 MONROE DR NE STE 235 ATLANTA GA 30324 ARCADIA COTTAGES LLC 1904 MONROE DR NE STE 235 ATLANTA GA 30324 CASLER WILLIAM D 741 HILLMONT AVE DECATUR GA 30030 THOMPSON MICHAEL J 737 HILLMONT AVE	2630 TALLEY ST UNIT 324 DECATUR GA 30030 GUIDOTTI NICOLE M 2630 TALLEY ST UNIT 415 DECATUR GA 30030 ROBERT JANE 2872 LEXINGTON LAKES AVE BATON ROUGE LA 70810 PLYLER GLENN B 2630 TALLEY ST UNIT 1 DECATUR GA 30030 WINKLER RICHARD E 2630 TALLEY ST 43 DECATUR GA 30030 DERRYDOWN QUADS LLC 1904 MONROE DR NE STE 235 ATLANTA GA 30324 DERRYDOWN QUADS LLC 1904 MONROE DR NE STE 235 ATLANTA GA 30324 ARCADIA COTTAGES LLC 1904 MONROE DR NE STE 235 ATLANTA GA 30324 CASLER WILLIAM D 741 HILLMONT AVE DECATUR GA 30030 THOMPSON MICHAEL J 737 HILLMONT AVE DECATUR GA 30030 THOMPSON MICHAEL J 737 HILLMONT AVE	2830 TALLEY ST UNIT 324 DECATUR GA 30030 GUIDOTTI NICOLE M 2830 TALLEY ST UNIT 415 DECATUR GA 30030 ROBERT JANE 2872 LEXINGTON LAKES AVE BATON ROUGE LA 70810 PLYLER GLENN B 2830 TALLEY ST UNIT 1 DECATUR GA 30030 WINKLER RICHARD E 2830 TALLEY ST UNIT 1 DECATUR GA 30030 DERRYDOWN QUADS LLC 1904 MONROE DR NE STE 235 ATLANTA GA 30324 DERRYDOWN GUADS LLC 1904 MONROE DR NE STE 235 ATLANTA GA 30324 ARCADIA COTTAGES LLC 1904 MONROE DR NE STE 235 ATLANTA GA 30324 CASLER WILLIAM D 741 HILLMONT AVE DECATUR GA 300300 LTD CASLER WILLIAM D 741 HILLMONT AVE DECATUR GA 300300 LTD THOMPSON MICHAEL J 737 HILLMONT AVE TAT HILLMONT AVE

127.	CARLSON RHOEN C 755 HILLMONT AVE DECATUR GA 30030	.57	.47	
128.	HIGDON JASON 2715 CRAIGIE AVE DECATUR GA 30030	.57	.47	
129.	SNYDER NICHOLAS A 2707 CRAIGIE AVE DECATUR GA 30030	.57	.47	
130.	BURNETTE BRYAN LIVING TRUST 760 DALEROSE AVE DECATUR GA 30030	.57	.47	
131.	OSTAPIEJ LAURA 757 DALEROSE AVE DECATUR GA 30030	.57	.47	
132.	SMITH SARAH ELIZABETH 739 DALEROSE AVE DECATUR GA 30030	.57	.47	
133.	ABER CINDY S 735 DALEROSE AVE DECATUR GA 30030	.57	.47	
134.	KING DAVID R 717 DALEROSE AVE DECATUR GA 30030	.57	.47	MOTOWN POST
135.	HOBBS WARD W 725 BROWN PL DECATUR GA 30030	.57	.47	007 / 2022
136.	VANCE JACOB 75 HANCOCK ST #5 CAMBRIDGE MA 2139	.57	.47	THE THE ST ATLANTA CO. 3553

137.	DOWNTOWN DEVELOPMENT AUTHORITY 3715 NORTHSID PKWY PLZ STE 200 ATLANTA GA 30327	.57	.47				
138.	SCANTLIN TIMOTHY T 2722 ROYAL BLF DECATUR GA 30030	.57	.47				
139.	LINKTHUN SONYA 2717 ROYAL BLF DECATUR GA 30030	.57	.47				
140.	O SULLIVAN GARETH JOHN 809 DERRYDOWN WAY DECATUR GA 30030	.57	.47				
141.	DOLLARHIDE ANNE 870 DERRYDOWN WAY DECATUR GA 30030	.57	.47				
142.	CITY OF DECATUR GEORGIA 509 N MCDONOUGH ST DECATUR GA 30030	.57	.47				
143.	URBAN REDEVELOPMENT AGENCY 509 N MCDONOUGH ST DECATUR GA 30030	.57	.47				
144.	BLANCH ABRAHAM 2630 TALLEY ST UNIT 120 DECATUR GA 30030	.57	.47	6	MOTOWN	POST-OFFICE	
145.	JONES LESIA M PO BOX 3347 LOFT 108 DECATUR GA 30031	.57	.47	WEST PER	OCT 11	2022	
146.	JOHNSON NINA 4328 DOGWOOD TRC DECATUR GA 30034	.57	.47		T ATLANT	A GA SOO	

147.	LIA SCOTT 2630 TALLEY ST # 228 DECATUR GA 30030	.57	.47					
148.	PETTY LINDSAY S 2630 TALLEY ST UNIT 311 ATLANTA GA 30330	.57	.47					
149.	THWAITS STEPHEN M 2630 TALLEY ST UNIT 317 DECATUR GA 30030	.57	.47					
150.	JEWSOME WAUQUITA 2630 TALLEY ST UNIT 306 DECATUR GA 30030	.57	.47					
151.	JOHNSON FRED 2630 TALLEY ST UNIT 302 DECATUR GA 30030	.57	.47					
152.	REID MARIO 2630 TALLEY ST # 403 DECATUR GA 30030	.57	.47					
153.	BEASLEY HUGH F 760 BROWN PL DECATUR GA 30030	.57	.47					
154.	FITCH MARVIN 2630 TALLEY ST UNIT #422 DECATUR GA 30030	.57	.47					
155.	2670 E COLLEGE AVE DEC LLC 1290 AVENUE OF THE AMERICAS NEW YORK NY 10104	.57	.47		WOTO.	WIN POST OF	10	
156.	2670 E COLLEGE AVE DEC LLC 1290 AVENUE OF THE AMERICAS NEW YORK NY 10104	.57	.47		OCT OCT	1 1 2022		

PS Form **3877**, January 2017 (Page 16 of **28**) PSN 7530-02-000-9098

Complete in Ink

BAGRIANSKY JOACHIM 1904 MONROE DR NE # 235 ATLANTA GA 30324	.57	.47		
SPRINGDALE PARTNERS LLLP PO BOX 1305 DECATUR GA 30031	.57	.47		
SEABOARD PROPERTIES LP 111 NEW ST DECATUR GA 30030	.57	.47		
DEKALB COUNTY 1300 COMMERCE DR DECATUR GA 30030	.57	.47		
KAUTTER NICOLE 766 HILLMONT AVE DECATUR GA 30030	.57	.47		
GRINER BERNDT H 776 HILLMONT AVE DECATUR GA 30030	.57	.47		
GILBERT ANDREW 2283 WINELEAS RD DECATUR GA 30033	.57	.47		
SWEAT JOHN COOPER 734 HILLMONT AVE DECATUR GA 30030	.57	.47		WOTOWN POST OF
DAVIS ASHLEY GIBBS 118 WINNONA DR DECATUR GA 30030	.57	.47		OCT 1 1 2022
NGUYEN VI THANH 2729 E COLLEGE AVE DECATUR GA 30030	.57	.47		TO THEE ST. ATLANTAGES
	SPRINGDALE PARTNERS LLLP PO BOX 1305 DECATUR GA 30031 SEABOARD PROPERTIES LP 111 NEW ST DECATUR GA 30030 DEKALB COUNTY 1300 COMMERCE DR DECATUR GA 30030 KAUTTER NICOLE 766 HILLMONT AVE DECATUR GA 30030 GRINER BERNDT H 776 HILLMONT AVE DECATUR GA 30030 GILBERT ANDREW 2283 WINELEAS RD DECATUR GA 30033 SWEAT JOHN COOPER 734 HILLMONT AVE DECATUR GA 30030 DAVIS ASHLEY GIBBS 118 WINNONA DR DECATUR GA 30030 NGUYEN VI THANH 2729 E COLLEGE AVE	1904 MONROE DR NE # 235 ATLANTA GA 30324	1904 MONROE DR NE # 235 ATLANTA GA 30324 SPRINGDALE PARTNERS LLLP PO BOX 1305 DECATUR GA 30031 SEABOARD PROPERTIES LP 111 NEW ST DECATUR GA 30030 DEKALB COUNTY 1300 COMMERCE DR DECATUR GA 30030 KAUTTER NICOLE 766 HILLMONT AVE DECATUR GA 30030 CRINER BERNDT H 776 HILLMONT AVE DECATUR GA 30030 GRINER BERNDT H 2781 WINELEAS RD DECATUR GA 30033 SWEAT JOHN COOPER 734 HILLMONT AVE DECATUR GA 30030 DAVIS ASHLEY GIBBS 118 WINNONA DR DECATUR GA 30030 NGUYEN VI THANH 2729 E COLLEGE AVE 2.57 .47	1904 MONROE DR NE # 235 ATLANTA GA 30324 SPRINGDALE PARTNERS LILLP PO BOX 1305 DECATUR GA 30031 SEABOARD PROPERTIES LP 111 NEW ST DECATUR GA 30030 DEKALB COUNTY 1300 COMMERCE DR DECATUR GA 30030 KAUTTER NICOLE 766 HILLMONT AVE DECATUR GA 30030 GRINER BERNDT H 776 HILLMONT AVE DECATUR GA 30030 GILBERT ANDREW 2283 WINELEAS RD DECATUR GA 30033 SWEAT JOHN COOPER 734 HILLMONT AVE DECATUR GA 30030 DAVIS ASHLEY GIBBS 118 WINNONA DR DECATUR GA 30030 NGUYEN VI THANH 2729 E COLLEGE AVE .57 .47

167.	BROWN MICHAEL V 763 DALEROSE AVE DECATUR GA 30030	.57	.47				
168.	BURNETTE BRYAN LIVING TRUST 760 DALEROSE AVE DECATUR GA 30030	.57	.47				
169.	HUGHES RAYLYNN 756 DALEROSE AVE DECATUR GA 30030	.57	.47				
170.	HAWK JONELLE W 871 DERRYDOWN WAY DECATUR GA 30030	.57	.47				
171.	POWELL CHRISTIE 865 DERRYDOWN WAY DECATUR GA 30030	.57	.47				
172.	TEWELL RICHARD SCOTT REVOC LIVING TRU: 849 DERRYDOWN WAY DECATUR GA 30030	.57	.47				
173.	SEABOARD PROPERTIES LLC PO BOX 1305 DECATUR GA 30030	.57	.47				
174.	RITAN MICHELE 836 DERRYDOWN WAY DECATUR GA 30030	.57	.47		070	NN POST	
175.	THOMAS MATHEW J 1274 FENWAY CIR DECATUR GA 30030	.57	.47		DE OCT	11 2000	
176.	IZUORA KENNETH 5646 MASA MOUNTAIN DR LAS VEGAS NV 89135	.57	.47		NEST PRINCE	2027	
					4.8	ATLANT	

		1 1			
177.	YANG BO 5285 BLUE YARROW RUN NORCROSS GA 30092	.57	.47		
178.	GILBERT BILLIE R 280 RIM ROCK RD KERRVILLE TX 78028	.57	.47		
179.	WHITE MARGARET M 2630 TALLEY ST # 210 DECATUR GA 30030	.57	.47		
180.	ROLLINS ROBERT SAM 2630 TALLEY ST UNIT 204 DECATUR GA 30030	.57	.47		
181.	HIRSH DANIEL MAX 69 OAKRIDGE AVE SE ATLANTA GA 30317	.57	.47		
182.	CROOM ROBERT D 2630 TALLEY ST UNIT 328 DECATUR GA 30030	.57	.47		um POSZ
183.	ANDERSON ZACHARY W 2630 TALLEY ST # 417 DECATUR GA 30030	.57	.47	6	TOWN POST OF CH
184.	FORD VANESSA RENILDE 2630 TALLEY ST # 419 DECATUR GA 30030	.57	.47	72 WEST PEN	2022
185.	ARTER JAMES R 2630 TALLEY ST UNIT 402 DECATUR GA 30030	.57	.47		ST. ATUNK
186.	HOUSING AUTHORITY OF THE 750 COMMERCE DR # 110 DECATUR GA 30030	.57	.47		

187.	DONOFRIO CORDELL J 2723 CRAIGIE AVE DECATUR GA 30030	.57	.47						
188.	SKILLMAN BEN 773 DALEROSE AVE DECATUR GA 30030	.57	.47						
189.	WALKER ERIN GIVENS 767 DALEROSE AVE DECATUR GA 30030	.57	.47						
190.	DALEROSE PROPERTY MANAGEMENT LLC 729 DALEROSE AVE DECATUR GA 30030	.57	.47						
191.	FORSON COURTNEY 723 DALEROSE AVE DECATUR GA 30030	.57	.47						
192.	OTT TYLER 729 BROWN PL DECATUR GA 30030	.57	.47						
193.	LBS HOLDINGS LLC 2677 E COLLEGE AVE DECATUR GA 30030	.57	.47						
194.	DECATUR SV PROPERTY LLC 3154 LAWRENCEVILLE SUWANEE RD STE 103 SUWANEE GA 30024	.57	.47		1	MOTOWN	OST OFFICE		
195.	PAVEY THERESA ANN 2630 TALLEY ST UNIT 102 DECATUR GA 30030	.57	.47		Trawest V	OCT 1	1 2022	8688	
196.	SIZER CAROLINE 2630 TALLEY ST # 203 DECATUR GA 30030	.57	.47		100	De la la	n ama Gu		

WRIGHT JASON 2630 TALLEY ST UNIT 215 DECATUR GA 30030	.57	.47							
CAPELOUTO AARON JOSEPH 2630 TALLEY ST UNIT 219 DECATUR GA 30030	.57	.47							
SUNNY JAMES A 2630 TALLEY ST UNIT 319 DECATUR GA 30030	.57	.47							
YENNA MARSHA ANNE 2630 TALLEY ST UNIT 323 DECATUR GA 30030	.57	.47							
SAGE RYAN 2630 TALLEY ST UNIT 320 DECATUR GA 30030	.57	.47							
MONTIGNY TINA A 2630 TALLEY ST UNIT 308 DECATUR GA 30030	.57	.47							
MORRIS ROBERT DANIEL 2630 TALLEY ST UNIT 408 DECATUR GA 30030	.57	.47							
MARTIN MELISSA ANN 2630 TALLEY ST # 404 DECATUR GA 30030	.57	.47							
MILLS LORRAINE P 2736 ROYAL BLF DECATUR GA 30030	.57	.47				Spiron	H POST C	OF CO	
OUSLEY OPAL YATES 2726 ROYAL BLF DECATUR GA 30030	.57	.47				OC.	1 1 2	22 999999	
	2630 TALLEY ST UNIT 215 DECATUR GA 30030 CAPELOUTO AARON JOSEPH 2630 TALLEY ST UNIT 219 DECATUR GA 30030 SUNNY JAMES A 2630 TALLEY ST UNIT 319 DECATUR GA 30030 YENNA MARSHA ANNE 2630 TALLEY ST UNIT 323 DECATUR GA 30030 SAGE RYAN 2630 TALLEY ST UNIT 320 DECATUR GA 30030 MONTIGNY TINA A 2630 TALLEY ST UNIT 308 DECATUR GA 30030 MORRIS ROBERT DANIEL 2630 TALLEY ST UNIT 408 DECATUR GA 30030 MARTIN MELISSA ANN 2630 TALLEY ST # 404 DECATUR GA 30030 MARTIN MELISSA ANN 2630 TALLEY ST # 404 DECATUR GA 30030 MILLS LORRAINE P 2736 ROYAL BLF DECATUR GA 30030 OUSLEY OPAL YATES 2726 ROYAL BLF	2630 TALLEY ST UNIT 215 DECATUR GA 30030 CAPELOUTO AARON JOSEPH 2630 TALLEY ST UNIT 219 DECATUR GA 30030 SUNNY JAMES A 2630 TALLEY ST UNIT 319 DECATUR GA 30030 YENNA MARSHA ANNE 2630 TALLEY ST UNIT 323 DECATUR GA 30030 SAGE RYAN 2630 TALLEY ST UNIT 320 DECATUR GA 30030 SAGE RYAN 2630 TALLEY ST UNIT 320 DECATUR GA 30030 MONTIGNY TINA A 2630 TALLEY ST UNIT 308 DECATUR GA 30030 MORRIS ROBERT DANIEL 2630 TALLEY ST UNIT 408 DECATUR GA 30030 MARTIN MELISSA ANN 2630 TALLEY ST UNIT 404 DECATUR GA 30030 MILLS LORRAINE P 2736 ROYAL BLF DECATUR GA 30030 OUSLEY OPAL YATES 2726 ROYAL BLF DUSLEY OPAL YATES 2726 ROYAL BLF DUSLEY OPAL YATES 2726 ROYAL BLF 357	2630 TALLEY ST UNIT 215 DECATUR GA 30030 .57 .47 CAPELOUTO AARON JOSEPH 2630 TALLEY ST UNIT 219 DECATUR GA 30030 .57 .47 SUNNY JAMES A 2630 TALLEY ST UNIT 319 DECATUR GA 30030 YENNA MARSHA ANNE 2630 TALLEY ST UNIT 323 DECATUR GA 30030 SAGE RYAN 2630 TALLEY ST UNIT 320 DECATUR GA 30030 MONTIGNY TINA A 2630 TALLEY ST UNIT 308 DECATUR GA 30030 MORRIS ROBERT DANIEL 2630 TALLEY ST UNIT 408 DECATUR GA 30030 MARTIN MELISSA ANN 2630 TALLEY ST # 404 DECATUR GA 30030 MILLS LORRAINE P 2736 ROYAL BLF DECATUR GA 30030 OUSLEY OPAL YATES 2726 ROYAL BLF OUSLEY OPAL YATES 2726 ROYAL BLF OUSLEY OPAL YATES 2726 ROYAL BLF OUSLEY OPAL YATES 2726 ROYAL BLF OUSLEY OPAL YATES 2726 ROYAL BLF OUSLEY OPAL YATES 2726 ROYAL BLF	2630 TALLEY ST UNIT 215 DECATUR GA 30030 CAPELOUTO AARON JOSEPH 2630 TALLEY ST UNIT 219 DECATUR GA 30030 SUNNY JAMES A 2630 TALLEY ST UNIT 319 DECATUR GA 30030 YENNA MARSHA ANNE 2630 TALLEY ST UNIT 323 DECATUR GA 30030 SAGE RYAN 2630 TALLEY ST UNIT 320 DECATUR GA 30030 MONTIGNY TINA A 2630 TALLEY ST UNIT 308 DECATUR GA 30030 MORRIS ROBERT DANIEL 2630 TALLEY ST UNIT 408 DECATUR GA 30030 MARTIN MELISSA ANN 2630 TALLEY ST UNIT 408 DECATUR GA 30030 MILLS LORRAINE P 2736 ROYAL BLF DECATUR GA 30030 OUSLEY OPAL YATES 2726 ROYAL BLF DOUBLEY OPAL YATES 2726 ROYAL BLF 557 .47	2830 TALLEY ST UNIT 215 DECATUR GA 30030 CAPELOUTO AARON JOSEPH 2630 TALLEY ST UNIT 219 DECATUR GA 30030 SUNNY JAMES A 2630 TALLEY ST UNIT 319 DECATUR GA 30030 YENNA MARSHA ANNE 2630 TALLEY ST UNIT 323 DECATUR GA 30030 SAGE RYAN 2630 TALLEY ST UNIT 320 DECATUR GA 30030 MONTIGNY TINA A 2630 TALLEY ST UNIT 308 DECATUR GA 30030 MORRIS ROBERT DANIEL 2630 TALLEY ST UNIT 408 DECATUR GA 30030 MARTIN MELISSA ANN 2630 TALLEY ST # 404 DECATUR GA 30030 MARTIN MELISSA ANN 2630 TALLEY ST # 404 DECATUR GA 30030 MILLS LORRAINE P 2736 ROYAL BLF DECATUR GA 30030 OUSLEY OPAL YATES 2726 ROYAL BLF OUSLEY OPAL YATES 2726 ROYAL BLF OUSLEY OPAL YATES 2726 ROYAL BLF	2830 TALLEY ST UNIT 215 DECATUR GA 30030 CAPELOUTO AARON JOSEPH 2630 TALLEY ST UNIT 219 DECATUR GA 30030 SUNNY JAMES A 2630 TALLEY ST UNIT 319 DECATUR GA 30030 YENNA MARSHA ANNE 2630 TALLEY ST UNIT 323 DECATUR GA 30030 SAGE RYAN 2630 TALLEY ST UNIT 320 DECATUR GA 30030 MONTIGNY TINA A 2630 TALLEY ST UNIT 308 DECATUR GA 30030 MORRIS ROBERT DANIEL 2630 TALLEY ST UNIT 408 DECATUR GA 30030 MORRIS ROBERT DANIEL 2630 TALLEY ST UNIT 408 DECATUR GA 30030 MARTIN MELISSA ANN 2630 TALLEY ST 4 404 DECATUR GA 30030 MILLS LORRAINE P 2730 ROYAL BLF DECATUR GA 30030 OUSLEY OPAL YATES 2726 ROYAL BLF OUSLEY OPAL YATES 2726 ROYAL BLF OUSLEY OPAL YATES 2726 ROYAL BLF DOUGLEY OPAL YATES 2726 ROYAL BLF DOUGLEY OPAL YATES 2726 ROYAL BLF	2830 TALLEY ST UNIT 215 DECATUR GA 30030 CAPELOUTO AARON JOSEPH 2530 TALLEY ST UNIT 219 DECATUR GA 30030 SUNNY JAMES A 2830 TALLEY ST UNIT 319 DECATUR GA 30030 YENNA MARSHA ANNE 2630 TALLEY ST UNIT 323 DECATUR GA 30030 SAGE RYAN 2630 TALLEY ST UNIT 320 DECATUR GA 30030 MONTIGNY TINAA 2830 TALLEY ST UNIT 308 DECATUR GA 30030 MORTISNY TINAA 2630 TALLEY ST UNIT 308 DECATUR GA 30030 MARTIN MELISSA ANN 2630 TALLEY ST UNIT 408 DECATUR GA 30030 MARTIN MELISSA ANN 2630 TALLEY ST 404 DECATUR GA 30030 MILLS LORRAINE P 2736 ROYAL BLF DECATUR GA 30030 OUSLEY OPAL YATES 2726 ROYAL BLF 57 .47	DECATUR GA 30030 .57	2830 TALLEY ST UNIT 215 DECATUR GA 30030 .57 .47 CAPELOUTO AARON JOSEPH 2330 TALLEY ST UNIT 219 DECATUR GA 30030 .57 .47 SUNNY JAMES A 2830 TALLEY ST UNIT 319 DECATUR GA 30030 .57 .47 YENNA MARSHA ANNE 2830 TALLEY ST UNIT 323 DECATUR GA 30030 .57 .47 SAGE RYAN 2830 TALLEY ST UNIT 320 DECATUR GA 30030 .57 .47 MONTIGNY TINA 2830 TALLEY ST UNIT 320 DECATUR GA 30030 MONTIGNY TINA 2830 TALLEY ST UNIT 308 DECATUR GA 30030 .57 .47 MORRIS ROBERT DANIEL 2830 TALLEY ST UNIT 408 DECATUR GA 30030 MARTIN MELISSA ANN 2830 TALLEY ST UNIT 408 DECATUR GA 30030 MARTIN MELISSA ANN 2830 TALLEY ST # 404 DECATUR GA 30030 MILLS LORRAINE P 2730 ROYAL BLF DECATUR GA 30030 OUSLEY OPAL YATES 2720 ROYAL BLF DECATUR GA 30030

		-7-					
207.	MCEWEN KEISHA 891 DERRYDOWN WAY DECATUR GA 30030	.57	.47				
208.	LUDSIN HALLIE G 881 DERRYDOWN WAY DECATUR GA 30030	.57	.47				
209.	ANDERSON CLAIRE ELIZABETH 843 DERRYDOWN WAY DECATUR GA 30030	.57	.47				
210.	FERGUSON LEO JR 827 DERRYDOWN WAY DECATUR GA 30030	.57	.47				
211.	BOARD OF EDUCATION OF THE CITY OF DECA 125 ELECTRIC AVE DECATUR GA 30030	.57	.47				
212.	DYNNESON ELANE 2630 TALLEY ST UNIT 106 DECATUR GA 30030	.57	.47				
213.	SEABOARD PROPERTIES LP 111 NEW ST DECATUR GA 30030	.57	.47				
214.	189 SAMS LLC PO BOX 1305 DECATUR GA 30031	.57	.47		MUTOWN	POSTOR	
215.	DOWNTOWN DEVELOPMENT AUTHORITY OF 21 N AVONDALE PLZ AVONDALE ESTATES GA 30002	.57	.47	1/2WC	OCT I	1 2022	
216.	MCCOY LU HSI TSENG 789 HILLMONT AVE DECATUR GA 30030	.57	.47	\	THE WATER OF	ATL	

217.	GARBER MATTHEW BRENNAN 777 HILLMONT AVE DECATUR GA 30030	.57	.47				
218.	SHAFFER DIAN A 2718 CRAIGIE AVE DECATUR GA 30030	.57	.47				
219.	DALEROSE LLC 768 DALEROSE AVE DECATUR GA 30030	.57	.47				
220.	WAFFLE HOUSE INC 5986 FINANCIAL DR NORCROSS GA 30071	.57	.47				
221.	HERBERT MARIE 1828 CHRISTOPHER DR CONYERS GA 30094	.57	.47				
222.	PAGUAGA MARY E 735 BROWN PL DECATUR GA 30030	.57	.47				
223.	BARNES CAMERON CHARLES 728 DALEROSE AVE DECATUR GA 30030	.57	.47				
224.	HUGHES RAYLYNN 756 DALEROSE AVE DECATUR GA 30030	.57	.47			WN FOST	
225.	DELIA WILLIAM JR JR 2732 ROYAL BLF DECATUR GA 30030	.57	.47		#10°	71	
226.	PROCTOR KAITLIN BAKER 861 ASHFIELD DR DECATUR GA 30030	.57	.47		WEST REAL	2012	888

PS Form **3877**, January 2017 (Page 23 of **28**) PSN 7530-02-000-9098

Complete in Ink

227.	BARNES JUSTIN R 875 DERRYDOWN WAY DECATUR GA 30030	.57	.47				
228.	GODWIN GREGORY L 831 DERRYDOWN WAY DECATUR GA 30030	.57	.47				
229.	GIBBONS SCOTT P 802 DERRYDOWN WAY DECATUR GA 30030	.57	.47				
230.	JOY RHONDA 864 DERRYDOWN WAY DECATUR GA 30030	.57	.47				
231.	BALL JAMES M 2112 PALIFOX DR NE ATLANTA GA 30307	.57	.47				
232.	ROARK MEREDITH 2630 TALLEY ST # 125 DECATUR GA 30030	.57	.47				
233.	EASTERWOOD MICHAEL H 2915 E PONCE DE LEON AVE DECATUR GA 30030	.57	.47				
234.	DODD ANDREW J 613 N PATTERSON ST VALDOSTA GA 31601	.57	.47				
235.	WAI EE HO 2630 TALLEY ST UNIT 222 DECATUR GA 30030	.57	.47				
236.	ROOT DAVID F 210 N CANDLER ST DECATUR GA 30030	.57	.47				

237.	PARK JI IN 2630 TALLEY ST # 325 DECATUR GA 30030	.57	.47	
238.	LINKENHOKER BRAD 2630 TALLEY ST # 310 DECATUR GA 30030	.57	.47	
239.	BOWDEN RHONDA P 2630 TALLEY ST UNIT 405 DECATUR GA 30030	.57	.47	
240.	ALPHONSO MERVYN L 3830 KENNENT SQ SUWANEE GA 30024	.57	.47	
241.	LEVETT DEANA 1178 GRASSY OAT LN LAWRENCEVILLE GA 30045	.57	.47	
242.	COLLEGE AVENUE INVESTMENTS LLC 2693 E COLLEGE AVE DECATUR GA 30030	.57	.47	
243.	SEABOARD PROPERTIES LP 111 NEW ST DECATUR GA 30030	.57	.47	
244.	AVONDALE ESTATES CITY OF 21 N AVONDALE PLZ AVONDALE ESTATES GA 30002	.57	.47	WIDTOWN FOST OFFICE
245.	VAND GROUP LLC 240 GLEN LAKE DR NW ATLANTA GA 30327	.57	.47	DOT 1 2022
246.	BOEVER HOLLY STEWART 785 HILLMONT AVE DECATUR GA 30030	.57	.47	ROUNRE ST. ATLAST CAS

257. 247	MAZZOLINI THOMAS J 2739 CRAIGIE AVE DECATUR GA 30030	.57	.47				
38. 248	KERNER PATRICIA A 754 HILLMONT AVE DECATUR GA 30030	.57	.47	V			
59. 249	MANIVANNAN MITHUN 784 HILLMONT AVE DECATUR GA 30030	.57	.47				
60. 250	THIEL STEVEN H 777 DALEROSE AVE DECATUR GA 30030	.57	.47				
25 1	PEREZ GLADYMYR I 716 HILLMONT AVE DECATUR GA 30030	.57	.47				
252	PASHEL BRIAN 746 HILLMONT AVE DECATUR GA 30030	.57	.47				
S _{3.} 253	TUCKER DANIEL DAY 722 DALEROSE AVE DECATUR GA 30030	.57	.47			Não.	
254	STILWELL ELIZABETH 734 DALEROSE AVE DECATUR GA 30030	.57	.47		135	KOWN 103	ORACE
265.					A THE THE	1112	022
266.					1	EST. ATL	STAGE

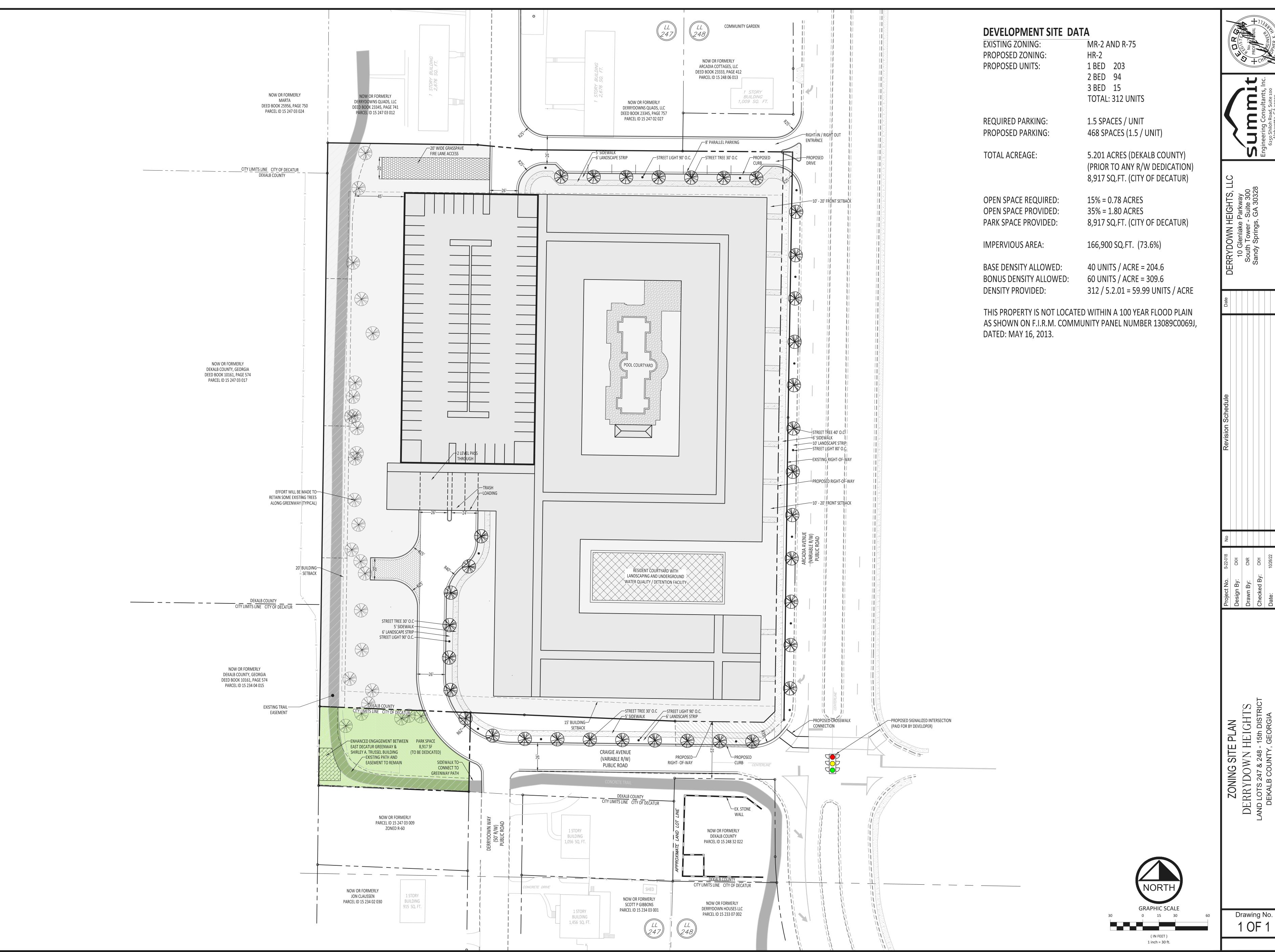
Derrydown Way Rezoning Community Meeting - Attendee Report


Report Generated: 10/26/2022 19:46

Topic	Webinar ID	Actual Start Time	Actual Duration (minutes)	Unique Viewers	Total Users
Derrydown Way					
Rezoning	985 9919 6599	10/26/2022 18:29	76	25	32

					Time in Session		Country/Region
Attended	User Name (Original Name)	Email	Join Time	Leave Time	(minutes)	Is Guest	Name
⁄es	Steven Blackburn		10/26/2022 19:07	10/26/2022 19:45	38	Yes	United States
⁄es	William D'Elia		10/26/2022 18:58	10/26/2022 19:45	47	Yes	United States
⁄es	R Hughes		10/26/2022 18:58	10/26/2022 19:45	47	Yes	United States
⁄es	cbarnes		10/26/2022 19:04	10/26/2022 19:44	40	Yes	United States
⁄es	Jenny P		10/26/2022 19:08	10/26/2022 19:44	36	Yes	United States
⁄es	Sara Patenaude		10/26/2022 19:29	10/26/2022 19:45	17	Yes	United States
⁄es	heidiglick		10/26/2022 18:56	10/26/2022 19:45	49	Yes	United States
⁄es	Greg Godwin		10/26/2022 18:57	10/26/2022 19:14	17	Yes	United States
⁄es	Greg Godwin		10/26/2022 19:14	10/26/2022 19:43	29	Yes	United States
⁄es	Michele		10/26/2022 19:00	10/26/2022 19:22	23	Yes	United States
'es	Michael McGwier	mmcgwier@worthingse.com	10/26/2022 18:57	10/26/2022 18:57	1	Yes	United States
⁄es	Deborah Stephenson		10/26/2022 18:58	10/26/2022 19:44	46	Yes	United States
⁄es	Russ Brookshire		10/26/2022 19:07	10/26/2022 19:45	39	Yes	United States
⁄es	Heather Rouse		10/26/2022 19:09	10/26/2022 19:45	37	Yes	United States
⁄es	Kathy Lum		10/26/2022 19:00	10/26/2022 19:45	45	Yes	United States
'es	Charles Bosserman		10/26/2022 19:24	10/26/2022 19:45	22	Yes	United States
⁄es	Justin Barnes		10/26/2022 18:57	10/26/2022 19:44	47	Yes	United States
'es	Jennifer Scantlin		10/26/2022 18:55	10/26/2022 19:45	50	Yes	United States
'es	Α		10/26/2022 18:37	10/26/2022 19:45	68	Yes	United States
'es	Link		10/26/2022 19:00	10/26/2022 19:45	46	Yes	United States
'es	Q		10/26/2022 19:02	10/26/2022 19:45	43	Yes	United States
'es	Miranda Bodfish		10/26/2022 19:19	10/26/2022 19:45	26	Yes	United States
⁄es	k		• •	10/26/2022 19:45	53	Yes	United States
'es	Barbara Emmanuel (she/her)		10/26/2022 19:06	10/26/2022 19:45	39	Yes	United States
⁄es	Jason Guzman		10/26/2022 18:52	10/26/2022 19:45	53	Yes	United States
'es	Lupe		10/26/2022 19:04	10/26/2022 19:45	42	Yes	United States

Site Plan





Legal Description & Survey

LEGAL DESCRIPTIONS

Tract 1

All that tract or parcel of land lying and being in Land Lots 247 of the 15th District, DeKalb County, Georgia and being more particularly described as follows:

To reach the True Point of Beginning, commence at a point being the southernmost mitered intersection of the westerly Right of Way of Arcadia Avenue (Variable R/W, said point being 73.0' from the centerline) and the northerly Right of Way of Craigie Avenue (Variable R/W), said point being 15.0' from the centerline), from point thus established and running along the Right of Way of Craigie Avenue North 89° 16' 25" West a distance of 71.63 feet to a 1/2" rebar found; thence North 01° 26' 08" West a distance of 23.06 feet to a 3/4" crimp top pipe found; thence North 87° 37' 37" West a distance of 139.16 feet to a point on the easterly Right of Way of Derrydown Way (50' R/W); thence running across said Right of Way along a tie line North 87° 37' 37" West a distance of 49.80 feet to a point on the westerly Right of Way of Derrydown Way and being the TRUE POINT OF BEGINNING, from point thus established thence North 87° 37' 37" West a distance of 139.24 feet to a point; thence North 00° 48' 58" East a distance of 492.40 feet to a 1/2" rebar found; thence North 00° 46' 25" East a distance of 28.00 feet to a found; thence South 89° 15' 03" East a distance of 138.40 feet to a 3/8" rebar found on the aforementioned westerly Right of Way of Derrydown Way; thence running along said Right of Way South 00° 43' 39" West a distance of 524.35 feet to the TRUE POINT OF BEGINNING. Said tract contains 1.664 Acres (72,496 Square Feet).

Tract 2

All that tract or parcel of land lying and being in Land Lots 247 & 248 of the 15th District, DeKalb County, Georgia and being more particularly described as follows:

BEGINNING at a point being the southernmost mitered intersection of the westerly Right of Way of Arcadia Avenue (Variable R/W, said point being 73.0' from the centerline) and the northerly Right of Way of Craigie Avenue (Variable R/W), said point being 15.0' from the centerline), from point thus established and running along the Right of Way of Craigie Avenue North 89° 16' 25" West a distance of 71.63 feet to a 1/2" rebar found; thence North 01° 26' 08" West a distance of 23.06 feet to a 3/4" crimp top pipe found; thence North 87° 37' 37" West a distance of 139.16 feet to a point on the easterly Right of Way of Derrydown Way (50' R/W); thence running along the Right of Way of Derrydown Way North 00° 43' 39" East a distance of 521.78 feet to a 1/2" rebar found; thence leaving said Right of Way and running South 89° 32' 02" East a distance of 139.45 feet to a point on the Land Lot Line common to Land Lots 247 and 248; thence South 89° 32' 02" East a distance of 101.46 feet to a point on the westerly Right of Way of Arcadia Avenue; thence running along said Right of Way of Arcadia Avenue South 00° 58' 34" West a distance of 245.18 feet to a 3/4" open top pipe found; thence South 00° 46' 28" West a distance of 279.24 feet to a point; thence running along a miter South 48° 25' 25" West a distance of 37.89 feet to the TRUE POINT OF BEGINNING. Said tract contains 2.939 Acres (128,007 Square Feet).

Tract 3 (Derrydown Way R/W Abandonment)

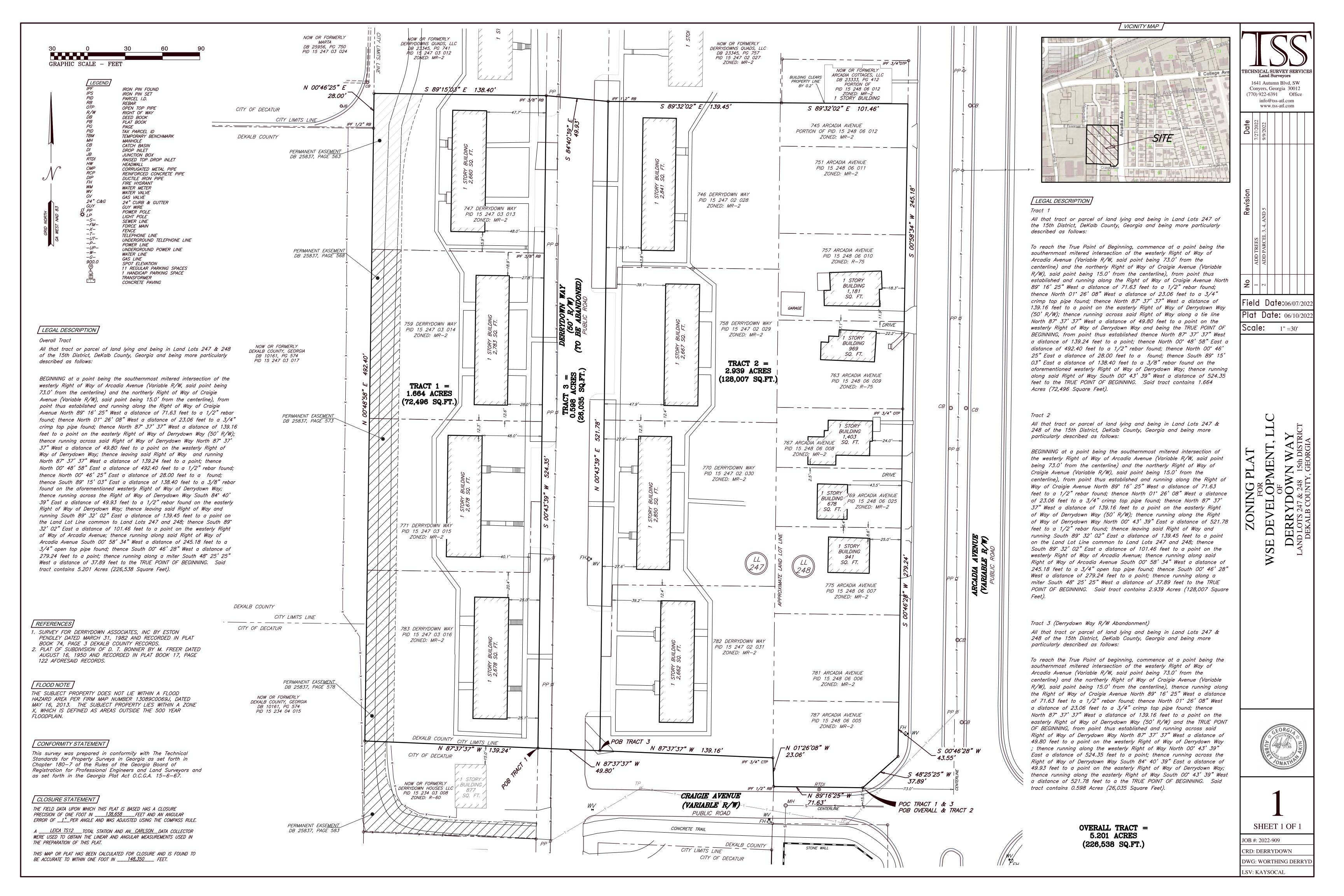
All that tract or parcel of land lying and being in Land Lots 247 & 248 of the 15th District, DeKalb County, Georgia and being more particularly described as follows:

To reach the True Point of beginning, commence at a point being the southernmost mitered intersection of the westerly Right of Way of Arcadia Avenue (Variable R/W, said point being 73.0' from the centerline) and the northerly Right of Way of Craigie Avenue (Variable R/W), said point being 15.0' from the centerline), thence running along the Right of Way of Craigie Avenue North 89° 16' 25" West a distance of 71.63 feet to a 1/2" rebar found; thence North 01° 26' 08" West a distance of 23.06 feet to a 3/4" crimp top pipe found; thence North 87° 37' 37" West a distance of 139.16 feet to a point on the easterly Right of Way of Derrydown Way (50' R/W) and the TRUE PONT OF BEGINNING, from point thus established and running across said Right of Way of Derrydown Way North 87° 37' 37" West a distance of 49.80 feet to a point on the westerly Right of Way of Derrydown Way; thence running along the westerly Right of Way North 00° 43' 39" East a distance of 524.35 feet to a point; thence running across the Right of Way of Derrydown Way; thence running along the easterly Right of Way of Derrydown Way; thence running along the easterly Right of Way South 00° 43' 39" West a distance of 521.78 feet to a the TRUE POINT OF BEGINNING. Said tract contains 0.598 Acres (26,035 Square Feet).

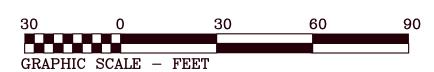
Overall Tract


All that tract or parcel of land lying and being in Land Lots 247 & 248 of the 15th District, DeKalb County, Georgia and being more particularly described as follows:

BEGINNING at a point being the southernmost mitered intersection of the westerly Right of Way of Arcadia Avenue (Variable R/W, said point being 73.0' from the centerline) and the northerly Right of Way of Craigie Avenue (Variable R/W), said point being 15.0' from the centerline), from point thus established and running along the Right of Way of Craigie Avenue North 89° 16' 25" West a distance of 71.63 feet to a 1/2" rebar found; thence North 01° 26' 08" West a distance of 23.06 feet to a 3/4" crimp top pipe found; thence North 87° 37' 37" West a distance of 139.16 feet to a point on the easterly Right of Way of Derrydown Way (50' R/W); thence running across said Right of Way of Derrydown Way North 87° 37' West a distance of 49.80 feet to a point on the westerly Right of Way of Derrydown Way; thence leaving said Right of Way and running North 87° 37' 37" West a distance of 139.24 feet to a point; thence North 00° 48' 58" East a distance of 492.40 feet to a 1/2" rebar found; thence North 00° 46' 25" East a distance of 28.00 feet to a found; thence South 89° 15' 03" East a distance of 138.40 feet to a 3/8" rebar found on the aforementioned westerly Right of Way of Derrydown Way; thence running across the Right of Way of Derrydown Way South 84° 40' 39" East a distance of 49.93 feet to a 1/2" rebar found on the easterly Right of Way of Derrydown Way; thence leaving said Right of Way and running South 89° 32' 02" East a distance of 139.45 feet to a point on the Land Lot Line common to Land Lots 247 and 248; thence South 89° 32' 02" East a distance of 101.46 feet to a point on the westerly Right of Way of Arcadia Avenue; thence running along said Right of Way of Arcadia Avenue South 00° 58' 34" West a distance of 245.18 feet to a 3/4" open top pipe found; thence South 00° 46' 28" West a distance of 279.24 feet to a point; thence running along a miter South 48° 25' 25" West a distance of 37.89 feet to the TRUE POINT OF BEGINNING. Said tract contains 5.201 Acres (226,538 Square Feet).



Derrydown Way Right-of-Way Abandonment Plat and Legal Description





1. SURVEY FOR DERRYDOWN ASSOCIATES, INC BY ESTON PENDLEY DATED MARCH 31, 1982 AND RECORDED IN PLAT BOOK 74, PAGE 3 DEKALB COUNTY RECORDS. 2. PLAT OF SUBDIVISION OF D. T. BONNER BY M. FREER DATED AUGUST 16, 1950 AND RECORDED IN PLAT BOOK 17, PAGE 122 AFORESAID RECORDS.

| FLOOD NOTE |

THE SUBJECT PROPERTY DOES NOT LIE WITHIN A FLOOD HAZARD AREA PER FIRM MAP NUMBER 13089C0069J, DATED MAY 16, 2013. THE SUBJECT PROPERTY LIES WITHIN A ZONE X, WHICH IS DEFINED AS AREAS OUTSIDE THE 500 YEAR FLOODPLAIN.

CONFORMITY STATEMENT |

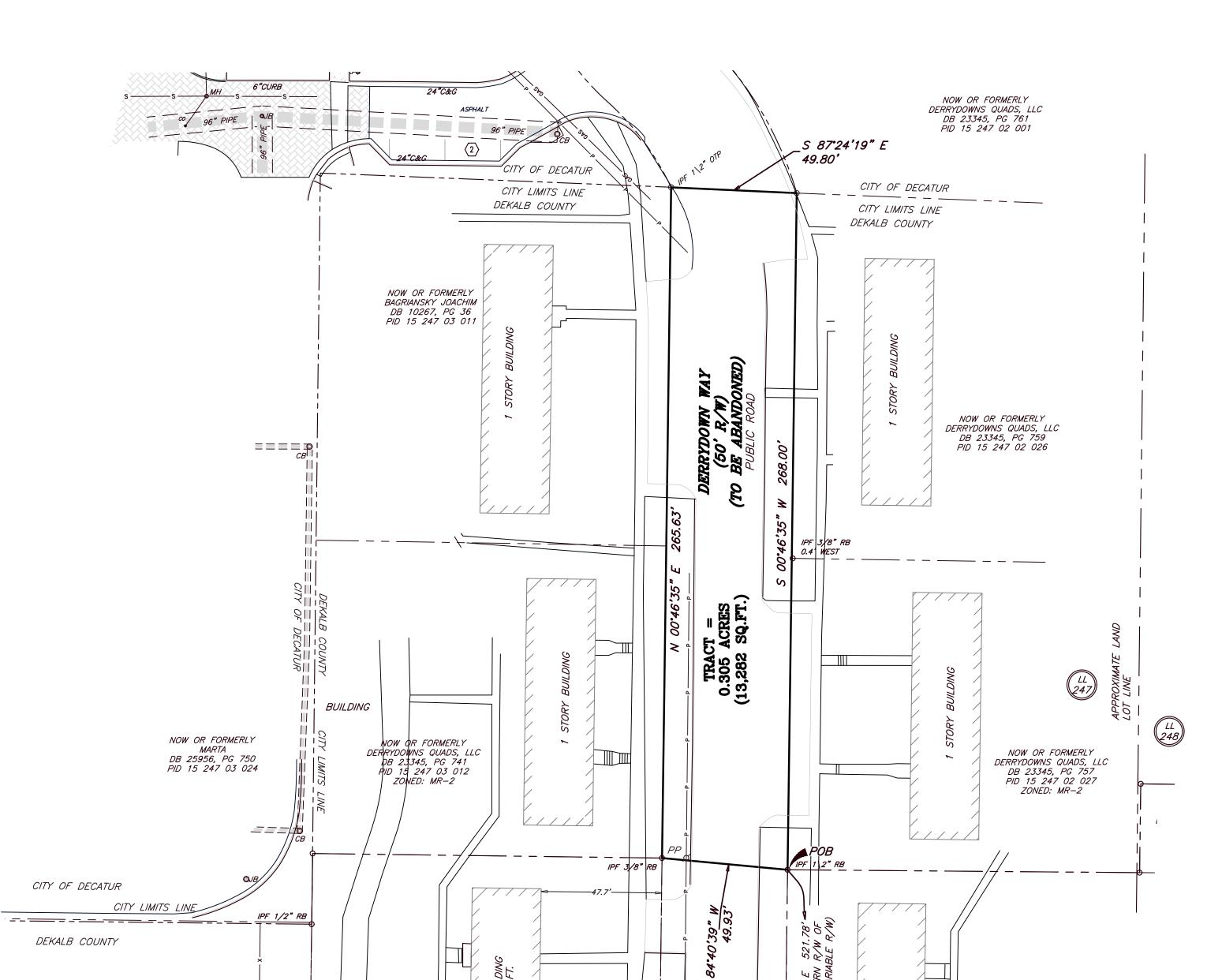
This survey was prepared in conformity with The Technical Standards for Property Surveys in Georgia as set forth in Chapter 180-7 of the Rules of the Georgia Board of Registration for Professional Engineers and Land Surveyors and as set forth in the Georgia Plat Act O.C.G.A. 15–6–67.

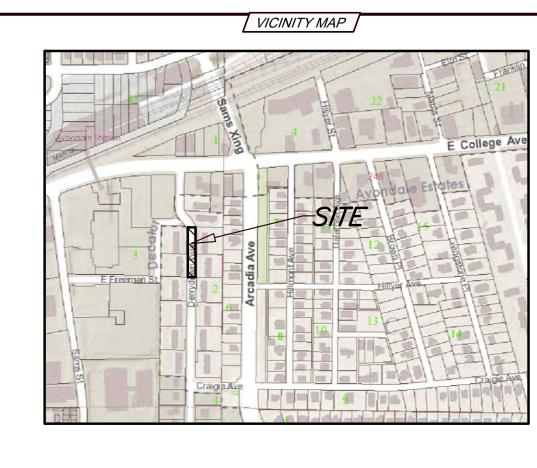
CLOSURE STATEMENT |

THE FIELD DATA UPON WHICH THIS PLAT IS BASED HAS A CLOSURE PRECISION OF ONE FOOT IN _____138,658 ____FEET AND AN ANGULAR ERROR OF <u>1"</u>PER ANGLE AND WAS ADJUSTED USING THE COMPASS RULE.

A _____LEICA_TS12___TOTAL_STATION_AND_AN__CARLSON__DATA_COLLECTOR WERE USED TO OBTAIN THE LINEAR AND ANGULAR MEASUREMENTS USED IN THE PREPARATION OF THIS PLAT.

THIS MAP OR PLAT HAS BEEN CALCULATED FOR CLOSURE AND IS FOUND TO BE ACCURATE TO WITHIN ONE FOOT IN ____148,350____ FEET.





LEGAL DESCRIPTION

All that tract or parcel of land lying and being in Land Lots 247 of the 15th District, DeKalb County, Georgia and being more particularly described as

To reach the True Point of Beginning, commence at a point being the intersection of the easterly Right of Way of Derrydown Way (50' R/W) and the northerly Right of Way of Craigie Avenue (Variable R/W), thence running along the easterly Right of Way of Derrydown Way North 00° 43' 39" East a distance of 521.78 feet to a 1/2" rebar found and the TRUE POINT OF BEGINNING, from point thus established and running across the Right of Way of Derrydown Way thence North 84° 40' 44" West a distance of 49.93 feet to a 3/8" rebar found on the westerly Right of Way of Derrydown Way; thence running along the westerly Right of Way North 00° 46' 35" East a distance of 265.63 feet to a 1/2" open top pipe found; thence leaving said westerly Right of Way and running across the Right of Way of Derrydown Way South 87° 24' 19" East a distance of 49.80 feet to a point on the easterly Right of Way of Derrydown Way; thence running along the easterly Right of Way South 00° 46' 35" West a distance of 268.00 feet to the TRUE POINT OF BEGINNING. Said tract contains 0.305 Acres (13,282 Square Feet).

FECHNICAL SURVEY SERVICE Land Surveyors

1641 Autumn Blvd, SW Conyers, Georgia 30012 (770) 922-6391 Office info@tss-atl.com www.tss-atl.com

	No	Revision	Date
	1	ADD TREES	7/27/202
-	2	ADD PARCEL 3, 4, AND 5	9/9/2022
•			

|Field Date:06/07/2022 Plat Date: 06/10/202

Scale: 1" =30'

AY ABANDONMENT PLA FOR EVELOPMENT, LLC DE WSE OF



SHEET 1 OF 1

JOB #: 2022-909 CRD: DERRYDOWN DWG: WORTHING DERRYI

SV: KAYSOCAL

<u>Derrydown Way Right-of-Way Abandonment</u> <u>Legal Description</u>

All that tract or parcel of land lying and being in Land Lots 247 of the 15th District, DeKalb County, Georgia and being more particularly described as follows:

To reach the True Point of Beginning, commence at a point being the intersection of the easterly Right of Way of Derrydown Way (50' R/W) and the northerly Right of Way of Craigie Avenue (Variable R/W), thence running along the easterly Right of Way of Derrydown Way North 00° 43' 39" East a distance of 521.78 feet to a 1/2" rebar found and the TRUE POINT OF BEGINNING, from point thus established and running across the Right of Way of Derrydown Way thence North 84° 40' 44" West a distance of 49.93 feet to a 3/8" rebar found on the westerly Right of Way of Derrydown Way; thence running along the westerly Right of Way North 00° 46' 35" East a distance of 265.63 feet to a 1/2" open top pipe found; thence leaving said westerly Right of Way and running across the Right of Way of Derrydown Way South 87° 24' 19" East a distance of 49.80 feet to a point on the easterly Right of Way of Derrydown Way; thence running along the easterly Right of Way South 00° 46' 35" West a distance of 268.00 feet to the TRUE POINT OF BEGINNING. Said tract contains 0.305 Acres (13,282 Square Feet).

Statement of Intent

STATEMENT OF INTENT

and

Other Material Required by DeKalb County Zoning Ordinance for the Rezoning Application

of

WSE Development, LLC

for

 \pm 5.201 Acres of Land located in Land Lots 247 and 248, 15th District

MR-2 and R-75 to HR-2

Submitted for Applicant by:

Dennis J. Webb, Jr.
Kathryn M. Zickert
J. Alexander Brock
Smith, Gambrell & Russell, LLP
1105 West Peachtree Street, N.E., Suite 1000
Atlanta, Georgia 30309
404-815-3500

I. <u>INTRODUCTION</u>

This Application seeks to rezone ± 5.201 acres of land located on Derrydown Way, north of its intersection with Craigie Avenue (the "Subject Property"), from MR-2 (Medium Density Residential – 2) and R-75 (Residential Medium Lot – 75) to HR-2 (High Density Residential – 2). At present the Subject Property consists of 17 lots, comprised of quad-plexes, vacant lots and single-family detached units. All residential units are rentals.

The Subject Property is adjacent to and surrounded on three sides by property located in the City of Decatur. The MARTA-Avondale Train Station—also in the City--is within easy walking distance. Decatur recognizes that mass transit needs "mass." *See, e.g., Destination:* 2030, 2020 Strategic Plan, p. 76. It committed to raising both population and employment densities in the area to address a number of issues, like reducing traffic and vehicle emissions, expanding affordable housing and addressing the racial inequities that are embedded in the layout of many metro areas. *See Strategic Plan at p. XV.* To accomplish these goals, the City rezoned the properties near the MARTA station to the MU (Mixed-Use) district and designated parcels in the area as "Commercial and High-Density Residential" on the City's Future Land Use Map. These entitlements allow for residential densities of up to 70 units per acre and building heights of up to 80 feet. Decatur's initiative has worked, resulting in new developments like Courtland Decatur East, a mixed-use project containing ± 20,000 square feet of commercial space and 378 multifamily units in an eight-story building, and Columbia Senior Residences, senior independent living apartments in a five-story building.

The Subject Property has the same potential as the parcels next-door, but it does not have the appropriate entitlements to realize that potential. Located exclusively in unincorporated DeKalb County, the Subject Property is zoned MR-2 and R-75. It also is designated at TN

("Traditional Neighborhood") on the County's Future Land Use Map. Hence, development on the Subject Property is limited to lower-density residential uses at 12 units per acre, an irrational restriction given the proximity to mass transit.

The Applicant files this Application to unlock the Subject Property's potential. The Applicant is headquartered in Atlanta and specializes in the development, construction and management of Class A institutional quality multifamily properties. It hopes to rezone the Subject Property to allow for a 312-unit multi-family development (60 units per acre). The building proposed will be five-stories and wrap a structured parking deck. Sidewalk and streetscape will be provided on Arcadia and Cragie Avenues, to the east and south respectively, and along a new driveway constructed at the northern property line. The development will also be heavily landscaped and provide an appropriate greenway along the PATH trail that exists to the west. Concurrently, the Applicant has filed an application to amend the Future Land Use Map designation for the Subject Property from TN to TC ("Town Center"), a category that mirrors the entitlements allowed by the City of Decatur. It also will be filing an application to abandon a portion of Derrydown Way.

The Applicant submits this document as a Statement of Intent with regard to this Application, a preservation of the Applicant's constitutional rights, and a Written Justification for the Application as outlined in the DeKalb County Zoning Ordinance, § 27-7.3.5. A Site Plan has been filed with the original Application, along with the other required materials.

II. HISTORY

15 of the 18 parcels were rezoned from R-75 to MR-2 in 1988 (CZ-88040). Upon information and belief, the balance of the parcels were zoned R-75 at the time that DeKalb County first adopted a zoning ordinance.

III. <u>IMPACT ANALYSIS</u>

Α.

THE ZONING PROPOSAL IS IN CONFORMITY WITH THE POLICY AND INTENT OF THE COMPREHENSIVE PLAN.

Concurrent with this request, the Applicant has filed an application to modify the Land Use Map designation for the Subject Property from the "Traditional Neighborhood (TN)" character area to the "Town Center (TC)" character area. As alluded to above, and in an attempt to capitalize on the proximity to mass transit, the City of Decatur has entitled properties in the area for high-density (i.e. 70-units per acre) and high-intensity (i.e. 80' tall buildings) uses, which has resulted in new multi-family, Senior Living, commercial and office uses. Hence, the area in which the Subject Property is located is already functioning as a town center. The Applicant seeks to align DeKalb County's character area designation for the Subject Property with development currently on the ground and anticipated in the future, which would promote a number of policies and goals of the County's Comprehensive Plan, including:

- Creating compact mixed-use districts and reducing automobile dependency and travel to obtain basic services.
- Creating pedestrian scale communities that focus on the relationship between the street, buildings, streetscaping and people.
- Improving street character with consistent signage, lighting, landscaping and other design features.
- Including a very high-density mix of retail, office, services, and employment opportunities to serve several neighborhoods.

- Adding traffic calming improvements, sidewalks, and increased street interconnections to increase safety and improve walkability.
- Identifying and encouraging new and innovative approaches to quality residential development which expand housing opportunities and minimize public and private costs.
- Enhancing existing and developing new gateways throughout the County.

In summary, the proposed development serves to implement specific goals, objectives and policies of the County's Land Use Plan.

В.

THE PROPOSED REZONING PERMITS A USE THAT IS SUITABLE IN VIEW OF THE USE AND DEVELOPMENT OF ADJACENT AND NEARBY PROPERTY.

As alluded to above, the Subject Property is surrounded by comparable uses, heights and densities. For example, to the north is Courtland Decatur East, a mixed-use development containing \pm 20,000 square feet of commercial space and 378 multi-family units in an eight-story building, and Columbia Senior Residences, senior apartments in a five-story building. To the south is right-of-way and to the southwest two, three-story office building that serve DeKalb County. Similarly, to the west is a larger parking field and further west a commercial shopping center called East Decatur Station. Finally, to the east is single-family detached, but it is detached from the proposed development by the right-of-way of Arcadia Avenue and a greenway along the eastern side of Arcadia Avenue. The homes in that area also do not generally front on Arcadia Avenue but orient towards the internal side streets.

The proposed development will blend harmoniously with the surrounding multifamily residential, office, commercial and single-family uses. The requested zoning district is entirely consistent with and suitable in light of the current and future development plans and patterns.

Finally, the intended final appearance of this development will include appropriate attention to scale, buffering, setbacks, pedestrian orientation and landscaping so that this development will blend harmoniously with its surroundings.

C.

THE SUBJECT PROPERTY DOES NOT HAVE A REASONABLE ECONOMIC USE AS PRESENTLY ZONED.

The Subject Property does not have a reasonable economic use as currently zoned. The development trends in the area support high-intensity and density development, both now and in the future. The Subject Property's entitlements, however, require the opposite, limiting development on the site to low density residential. This restriction is not inconsistent with the area and would result in the gross underutilization of land within walking distance of a MARTA transit line.

For these reasons, the underlying zoning on the Subject Property (and any intervening zoning district except for that requested) is unconstitutional, is contrary to the best interest of the health and welfare of the citizens of DeKalb County, Georgia, and constitutes an arbitrary and capricious act. As a result, the Zoning Ordinance is in violation of Article I, Section I, Paragraphs 1 and 2 of the Constitution of the State of Georgia 1983; Article I, Section III, Paragraph 1 of the Constitution of the State of Georgia; and Article I, Section II, Paragraph 3 of the Constitution of the State of Georgia, 1983. Furthermore, the Zoning Ordinance violates the due process clause and equal protection clauses of the Fifth and Fourteenth Amendments to the Constitution of the United States of America.

The Zoning Ordinance of DeKalb County Georgia lacks adequate standards for the Board of County Commissioners to exercise its power to zone and rezone. In essence, the standards are not sufficient to contain the discretion of the Board of County Commissioners and to provide the

Courts with a reasonable basis for judicial review. Because the stated standards (individually and collectively) are too vague and uncertain to provide reasonable guidance to the Board of County Commissioners, the Zoning Ordinance violates the Fifth and Fourteenth Amendments of the Constitution of the United States in matters of zoning. The Zoning Resolution also violates Article I, Section III, Paragraph 1; and Article I, Paragraphs 1 and 2 of the Constitution of State of Georgia, 1983.

The Board of County Commissioners is granted the power to zone pursuant to Article IX, Section II, Paragraph 4 of the Constitution of the State of Georgia, 1983. It is a power which must be fairly exercised. Based on this element of fairness, the Zoning Ordinance of DeKalb County, Georgia violates Article IX, Section II, Paragraph 4 of the Constitution of the State of Georgia, 1983.

In addition, the Zoning Ordinance presently in effect is unconstitutional in that it renders this property unusable and destroys its marketability. Therefore, the Zoning Ordinance constitutes a taking of applicant's property without just and adequate compensation and without due process of law in violation of the Fifth and Fourteenth Amendments to the United States Constitutional and in violation of Article I, Section I, Paragraph 1 and Article I, Section III, Paragraph 1(a) of the Constitution of Georgia.

The failure to rezone the subject property as requested, would constitute the taking of property without due process and without the payment of adequate compensation in violation of Article I, Section I, Paragraph 1 of the Constitution of the State of Georgia, 1983; and the Fifth and Fourteenth Amendments of the Constitution of the United States.

Failure to grant the application for rezoning or to zone the property to any other classification including other intervening classifications, would be contrary to the best interest of

the health and welfare of the citizens of DeKalb County Georgia, and would further constitute an arbitrary and capricious act. As such, failure to grant the application would constitute a Violation of Article I, Section I, Paragraph 1 of the Constitution of the State of Georgia, 1983; and Article I, Section III, Paragraph 1 of the Constitution of the State of Georgia; and Article I, Section II, Paragraph 3 of the Constitution of the State of Georgia, 1983, together with the due process clause and equal protection clauses of Fifth and Fourteenth Amendments to the Constitution of the United States of America.

Any limitation on the time for presentation of the issues before the Board of County Commissioners who have the power to zone and rezone is a violation of the guarantees of free speech under Article I, Section I, Paragraph 5 of the Constitution of the State of Georgia, 1983 and the First Amendment of the Constitution of the United States of America. Further, said limitations are in violation of the right to petition and assemble, in violation of Article I, Section I, Paragraph IX of the Constitution of Georgia, 1983 and the First Amendment of the Constitution of the United States of America as well as the due process clauses of the Constitution of Georgia, 1983 and the Constitution of the United States of America.

The Zoning Ordinance of DeKalb County is unlawful, null and void in that its adoption and map adoption/maintenance did not comply with the requirements of its predecessor ordinance and/or the Zoning Procedures Law, O.C.G.A. § 36-66-1, *et seq*.

D.

THE PROPOSED REZONING WILL NOT ADVERSELY AFFECT THE EXISTING USE OR USABILITY OF ADJACENT OR NEARBY PROPERTY.

Please see III.B. above. In further response, the Applicant notes that conditions for development of the property will be discussed and negotiated with the larger community. Hopefully the development plan will be endorsed by neighborhood groups. The Applicant also

notes that it has designed the project to complement rather than conflict with existing development in the area. The primary goal of land use planning is to eliminate or minimize the potential adverse effect of the dissimilar uses of adjacent tracts of land by establishing a harmonious transition between them. The traditional method of achieving this goal is through both "off-site" and "on-site" transition. Off-site transition consists of avoiding the placement of dissimilar uses next to each other by placing uses of intermediate density between them. On-site transition, which might either supplement or replace off-site transition, consists of measures imposed on or adjacent to the more intensive use to protect neighborhoods from adverse effects. Thus, this method of land use planning includes measures such as maintenance of buffers; walls, fences or berms; lighting control; noise control; aesthetic control; limitations on building location and orientation; location of or restrictions upon accessory uses; and prohibition of certain uses or hours of use normally permitted for that district. Many of these devices have been or will be utilized in this application.

Ε.

THE SUBJECT PROPERTY DOES NOT HAVE A REASONABLE ECONOMIC USE AS CURRENTLY ZONED.

See Section III.C above.

F.

OTHER EXISTING OR CHANGING CONDITIONS AFFECTING THE USE AND DEVELOPMENT OF THE PROPERTY.

The Avondale MARTA station opened in the summer of 1979 and for years remained under-utilized. To rectify this, both MARTA and DeKalb County began to encourage higher density development like that proposed around transit hubs. The first such development came to the area in 2017 and was named the DeKalb County Chamber of Commerce Project of the Year

for 2017. (MARTA development at Avondale station recognized by DeKalb Chamber (ajc.com)). There has been little such development in the area since, though. The project proposed seeks to reinvigorate the trend toward smart growth.

G.

THE ZONING PROPOSAL WILL NOT ADVERSELY AFFECT HISTORIC BUILDINGS, SITES, DISTRICTS OR ARCHAEOLOGICAL RESOURCES.

There are no known historic buildings, sites, districts, or archaeological resources either on the subject property or located in the immediate vicinity that would suffer adverse impacts from the rezoning requested.

H.

THE REQUESTED REZONING WILL NOT RESULT IN A USE WHICH WILL OR COULD CAUSE EXCESSIVE OR BURDENSOME USE OF EXISTING STREETS, TRANSPORTATION FACILITIES, UTILITIES, OR SCHOOLS.

This Application, if approved, will not affect existing transportation facilities. As a preliminary matter, the Applicant reiterates that the proposed development is within walking distance of a MARTA station and restaurant and retail uses. It also is directly adjacent to a PATH trail. Hence, there are various non-vehicular modes of transport available to future residents, which should lessen the impact on existing streets. The Applicant also notes that it will be submitting a traffic study with this application. Should roadway improvements be justified, they will be made.

As for school impacts, this site is served by Avondale Elementary School (382 students, capacity 648), Druid Hills Middle School (938 students, capacity 1,170) and Druid Hills High School (1,352 students, capacity 1,395). Based on operational characteristics of similar properties, it is anticipated that few school age children will live at the development.

Nonetheless, and as indicated, each school is under-capacity and capable of accommodating new

students.

Finally, the Applicant is actively working with the County on capacity to service waste

generated by this project. Sufficient water capacity also is available for fire protection.

IV. CONCLUSION

For the foregoing reasons, the Applicant respectfully requests that the Rezoning

Application at issue be approved. The Applicant also invites and welcomes any comments from

Staff or other officials of DeKalb County so that such recommendations or input might be

incorporated as conditions of approval of this Application.

This 27th day of October, 2022.

Respectfully submitted,

Dennis J. Webb, Jr.

Attorney for Applicant

Smith Gambrell & Russell LLP

1105 West Peachtree Street, N.E.

Suite 1000

Atlanta, Georgia 30309

404-815-3500

11

SGR/41403023.2

Elevations





