# DeKalb County

## **DeKalb County Department of Planning & Sustainability**

## 178 Sams Street, Decatur, GA 30030

(404) 371-2155 / www.dekalbcountyga.gov/planning

Planning Commission Hearing Date: March 7, 2023 Board of Commissioners Hearing Date: March 30, 2023

## **STAFF ANALYSIS**

Case No.:	CZ-22-1246039	Agenda #:	2022-2254	
Location/Address:	3458, 3468, and 3478 Mounts Drive	ain Commission	District: 4 Super District: 6	
Parcel ID(s):	15 251 01 028			
Request:	For a Major Modification to modify zoning conditions pursuant to CZ-21- 1245061 in the MU-5 (Mixed Use 5) zoning district for a mixed residential, office, and commercial development to change the use of the office and retail buildings designated as "A", "B", and "C" on the approved concept plan, to now combine those buildings into one mixed-use building with up to 49,000 square feet of commercial and up to 202 apartment units.			
Property Owner(s):	Avondale Park, LLC			
Applicant/Agent:	Avondale Park, LLC c/o Fellip	oe Castellanos		
Acreage:	9.32			
Surrounding Properties:	the DeKalb County Tax Com	missioner's Office nd southwest: the	Creek Apartment Homes; to the east: e; to the southeast: DeKalb County Park Plaza office park; to the west:	
Comprehensive Plan:	Regional Center (RC)	Consistent X	Inconsistent	
<b>Proposed Density:</b> 21	.67 units per acre	<b>Existing Density</b>	: N.A.	
Proposed Units: up to	202 apartment units	Existing Units: U	Jndeveloped, Wooded	

### **STAFF RECOMMENDATION: 2-CYCLE DEFERRAL**

This item was deferred from the November 17, 2022 Board of Commissioner public hearing. No revised plans have been submitted since that meeting. The subject property has undergone many modifications over the years. It was rezoned from R-75 to C-1 in 1985. A 2015 proposal rezoned the property from C-1 to PC-3 (Pedestrian Community). PC-3 was converted to MU-5 (Mixed Use Very High Density) in 2015. In 2015, the Board of Commissioners approved a redevelopment proposal (CZ 15 19443) which consisted of 11 single-family, detached homes, 35 townhome units, 60 multi-family residential units, 149,100 square feet of office space, and 115,200 square feet of retail space. In 2018, the Board of Commissioners approved a major modification to the project (CZ-18-22125) that reduced the number of single-family, detached homes, increased the number of single-family, attached homes, and removed multi-family units from the project. The office space component remained unchanged at 149,100 square feet, and retail space was reduced from 115,200 to 35,700 square feet. Modifications to building materials, landscaping, and building heights were granted. Lastly in March 2022, the Board of Commissioners approved major modifications related to the residential elevations and building materials and added conditions for solar power and electric vehicle charging (CZ 21 1245061). Modifications to the proposed commercial buildings and the inclusion of live-work units were withdrawn by the applicant.

This major modification proposal revisits the configuration and use of the proposed commercial buildings. Currently, the approved site plan includes two office buildings and retail buildings, in addition to the approved residential components that are presently in the development process. The applicant proposes to consolidate most of the commercial uses into one mixed-use structure with 49,000 square feet of commercial space and approximately 202 apartment units. While the re-introduction of multifamily dwelling units is acceptable, the proposal does not account for the previously approved total of 184,800 square feet of nonresidential development. While the global economic landscape has changed significantly since the initial rezoning was approved, it is unclear whether the requested modification is consistent with the mixed-use goals of the *Zoning Ordinance*, proximity to the Kensington MARTA Station, and the Kensington Regional Center activity center based on the current proposal. Therefore, upon review of Section 7.3.5 (A, B, D, & E of the *Zoning Ordinance*), Staff recommends a 2-cycle deferral for further consideration of the appropriate nonresidential square footage.




## DEKALB COUNTY GOVERNMENT PLANNING DEPARTMENT DISTRIBUTION FORM

NOTE: PLEASE RETURN ALL COMMENTS VIA EMAIL OR FAX TO EXPEDITE THE PROCESS TO MICHELLE ALEXANDER <a href="mmalexander@dekalbcountyga.gov">mmalexander@dekalbcountyga.gov</a> AND/OR LASONDRA HILL <a href="mailto:lahill@dekalbcountyga.gov">lahill@dekalbcountyga.gov</a>

# COMMENTS FORM: PUBLIC WORKS WATER AND SEWER

Case No.: CZ-22-1246039	
Parcel I.D. #: 15-251-01-028	
Address: 3458, 3468 & 3478 MOUNTAIN DR	
DECATUR, GA 30032	
WATER:	
Size of existing water main: 16" DIP	(adequate/inadequate)
Distance from property to nearest main:adjacent	
Size of line required, if inadequate: unknown/none	<u></u>
SEWER:	
Outfall Servicing Project: Indian Creek	
Is sewer adjacent to property: Yes (X) No ( ) If no, distant	nce to nearest line:
Water Treatment Facility: Snapfinger	<u>(</u> ) adequate ( ) inadequate
Sewage Capacity; 36 (MGPD)	Current Flow: 28.2 (MGPD)
COMMENTS:	
under construction - sewer capacity approved	
	Signature: Yola Lewis

## DEKALB COUNTY



--

#### 10/17/2022

---

To: Ms. Madolyn Spann, Planning Manager

Mr. John Reid, Senior Planner

From: Ryan Cira, Environmental Health Manager Cc: Alan Gaines, Technical Sevices Manager

Re: Rezone Application Review

#### **General Comments:**

DeKalb County Health Regulations prohibit use of on-site sewage disposal systems for

- multiple dwellings
- food service establishments
- hotels and motels
- commercial laundries
- funeral homes
- schools
- nursing care facilities
- personal care homes with more than six (6) clients
- child or adult day care facilities with more than six (6) clients
- residential facilities containing food service establishments

If proposal will use on-site sewage disposal, please contact the Land Use Section (404) 508-7900.

Any proposal, which will alter wastewater flow to an on-site sewage disposal system, must be reviewed by this office prior to construction.

This office must approve any proposed food service operation or swimming pool prior to starting construction.

Public health recommends the inclusion of sidewalks to continue a preexisting sidewalk network or begin a new sidewalk network. Sidewalks can provide safe and convenient pedestrian access to a community-oriented facility and access to adjacent facilities and neighborhoods.

For a public transportation route, there shall be a 5ft. sidewalk with a buffer between the sidewalk and the road. There shall be enough space next to sidewalk for bus shelter's concrete pad installation.

Since DeKalb County is classified as a Zone 1 radon county, this office recommends the use of radon resistant construction.

## **DeKalb County Board of Health**

404.508.7900 • www.dekalbhealth.net 10/17/2022

N1 2022-2326	TA-22-124621
County-wide  Amendment  Please review general comments.	
N2 2022-2252	SLUP-22-1246038 18-063-03-027
1849 Lawrenceville Hwy, Decatur, GA 3003	3
- Please review general comments.	
N3 2022-2253  1251 Robinwood Road, Decatur, GA 30033	Z-22-1245936 18-116-04-008
Amendment  - Please review general comments.	
N4 2022-2254	CZ-22-1246039 15-251-01-028
3458,3468, & 3478 Mountain Drive, Decatur  Amendment	, GA 30032
- Please review general comments	



Development Service Center 178 Sams Street Decatur, GA 30030 www.dekalbcountyga.gov/planning 404-371-2155 (o); 404-371-4556 (f)

Chief Executive Officer
Michael Thurmond

## **DEPARTMENT OF PLANNING & SUSTAINABILITY**

Director

Andrew A. Baker, AICP

## **Zoning Comments – October 2022**

- **N1.** No package to review.
- N2. 1845 Lawrenceville Hwy. Lawrencville Hwy is a state route. GDOT review and approval required prior to permitting. Lawrenceville Hwy is classified as a major arterial. Requires a right of way dedication of 50 feet from centerline OR such that all public infrastructure is within right of way, whichever greater. Add ADA Ramps and a pedestrian crossing across Jordan Lane. Requires a 5-foot landscape strip with a 10 foot multi-use path. No poles may remain within the limits of the path. Requires pedestrian scale streetlights. Jordan Lane is classified as a local road. Requires a right of way dedication of 27.5 feet from centerline OR such that all public infrastructure is within right of way, whichever greater. Requires 12-foot travel lane from centerline with curb and gutter. Requires a 5-foot landscape strip with a 5-foot sidewalk. Requires pedestrian scale streetlights. No poles may remain within the limits of the sidewalk. Driveway on Jordan Lane cannot be relocated without Transportation approval- proposed location acceptable.
- N3. 1251 Robinwood Rd. Build 5 foot sidewalks in front of the subject property and extend to Lawrenceville Hwy within the current right of way. Robinwood Rd is classified as a local road. Requires a right of way dedication of 27.5 feet from centerline OR such that all public infrastructure is within right of way, whichever greater. Requires 12 foot travel lane from centerline with curb and gutter. Requires a 5 foot landscape strip with a 5 foot sidewalk on right of way. Requires pedestrian scale streetlights. Street parking within the right of way must be approved by Roads & Drainage prior to permitting. No poles may remain within the limits of the sidewalk. Interior streets/alleys must be private.
- N4. 3458 Mountain Drive. Mountain Drive is a state route and requires GDOT review and approval prior to permitting. Requires traffic study to determine required number of lanes and queue lengths at entrances. The study will also determine the need for left turn lanes into the development. Mountain Drive is classified as a collector road. Requires a right of way dedication of 35 from centerline OR such that all public infrastructure is within right of way, whichever greater. Requires a 5 foot landscape strip with a 10 foot multi-use path. No poles may remain within the limits of the path. Requires pedestrian scale streetlights. Speed Limit is 45 mph (per plans). Watch minimum driveway separation spacing in Sec 14-200(6). Speed Limits between 36 to 45mph requires 245 feet of separation between driveways. Developments with 151-300 residential units require 3 access points (Land development Code Sec 14-200(5).) Suggest that if you are seeking a variance that you do it within the zoning process. Interior street must be private.
- **N5. 6168 Marbut Rd.** No parking allowed on Marbut Road.
- **N6/N7. 2179 Bouldercrest Road.** Bouldercrest Road is classified as a major arterial. Requires a right of way dedication of 50 from centerline OR such that all public infrastructure is within right of way, whichever greater. Replace curbing along property frontage. Requires a 5 foot landscape strip with a 10 foot mulituse path. No poles may remain within the limits of the path. Requires pedestrian scale streetlights. No Parking allowed within the right of way.
- **N8. 3507 Memorial Drive.** Memorial Drive is a state route. GDOT review and approval required prior to permitting. No comment. Based on the plan, this site it interior to the property and not adjacent to a right of way.

- N9. 311 South Howard St. (They have the wrong address on the application. It is 211 South Howard Street.) Memorial Drive is a state route within the City of Atlanta. Both agencies will have to review and approve the requirements prior to permitting. For DeKalb: Memorial Drive requires a right of way dedication of 50 foot from centerline OR such that all public infrastructure is within right of way, whichever greater. Requires a 5 foot landscape strip with a 10 foot mulituse path. No poles may remain within the limits of the path. Requires pedestrian scale streetlights. DeKalb Transportation will defer to the City of Atlanta comments for right of way improvements. South Howard St is classified as a collector street. South Howard Street requires a right of way dedication of 35 feet from centerline OR such that all public infrastructure is within right of way, whichever greater. Requires a 5 foot landscape strip with a 10 foot mulituse path. No poles may remain within the limits of the path. Requires pedestrian scale streetlights. Access point must remain at the southern property line on South Howard St. Interior private alley (instead of a shared drive for permitting) must be private. Shared drives not allowed for 6 lots, private alley in this case is allowed.
- N10. 1347 Bermuda Road. By Code- shared driveways can only be for 2 lots. A variance will be necessary to have 6 lots on a shared driveway. Suggestion: widen to 24 feet and make it a private road. Bermuda Road is classified as a collector road. requires a right of way dedication of 35 from centerline OR such that all public infrastructure is within right of way, whichever greater. Requires a 5 foot landscape strip with a 10 foot mulituse path. No poles may remain within the limits of the path. Requires pedestrian scale streetlights. Watch minimum separation of drives/roads in section 14-200(6) based on the speed limit of the road.
- **N11. 8067 Rockbridge Road.** No Access on The Trace. Rockbridge Road is classified as a major arterial. Requires a right of way dedication of 50 feet from centerline OR such that all public infrastructure is within right of way, whichever greater. Requires a 5 foot landscape strip with a 10 foot mulituse path. No poles may remain within the limits of the path. Requires pedestrian scale streetlights. The Trace is classified as a local road. Requires a right of way dedication of 27.5 feet from centerline OR such that all public infrastructure is within right of way, whichever greater. Requires a 5 foot landscape strip with a 5 foot sidewalk path. No poles may remain within the limits of the sidewalk. Requires pedestrian scale streetlights. This property is within the interior of a curve. Intersection sight distance exiting the property (based on AASHTO guidance and sealed by a professional engineer) must be met prior to permitting. Guardrail resign must also take place by a professional engineer along the Rockbridge frontage.
- N12. 1065 Fayetteville Rd. Fayetteville Road is classified as a collector road. Requires a right of way dedication of 35 feet from centerline OR such that all public infrastructure is within right of way, whichever greater. Requires a 5 foot landscape strip with a 10 foot mulituse path. No poles may remain within the limits of the path. Requires pedestrian scale streetlights. Graham Circle is classified as a local road. Requires a right of way dedication of 27.5 feet from centerline OR such that all public infrastructure is within right of way, whichever greater. Requires a 12 foot travel lane from centerline of road. Requires a 5 foot landscape strip with a 5 foot sidewalk path. No poles may remain within the limits of the sidewalk. Requires pedestrian scale streetlights. Interior streets are shown on site plan as private. If they become public: Requires a right of way dedication of 55 feet. Requires a 5 foot landscape strip with a 6 foot sidewalk. No poles may remain within the limits of the sidewalk. Requires pedestrian scale streetlights.
- **N13. 2255, 3375, 3395 Northeast Expressway.** All access is from GDOT right of way. GDOT review and permits required. Further discussions required around the Peachtree Greenway Trail connection. All public infrastructure must be on right of way.
- N14. 1602 Scott Blvd. Scott Blvd is a state route. GDOT review and approval required prior to permitting. Scott Blvd is classified as a major arterial. Requires a right of way dedication of 50 feet from centerline OR such that all public infrastructure is within right of way, whichever greater. Requires a 5 foot landscape strip with a 10 foot mulituse path. Extend Path to and along Blackmon Drive frontage. No poles may remain within the limits of the path. Requires pedestrian scale streetlights. All interior streets to be private. No access allowed on Blackmon Drive Right in right out only allowed on Scott Blvd- with proper design to prohibit restricted movements.
- **N15. 2739 Craigie Ave.** No comment.
- **N16. 1259 Sheppard Ct.** No comment.

N17/N18. Not in package to review.

**N19.** No comment.

#### DeKalb County School District Development Review Comments

 Submitted to:
 DeKalb County
 Case #:
 Z-22-1246039

 Parcel #:
 15-251-01-028

Name of Development: Avondale Park

**Location:** 3458,3468,3478 Mountain Dr

**Description:** New plan for the commercial component to include 202 apartment units.

Impact of Development: When fully constructed, this development would be expected to generate 8 students: 3 at Avondale

Elementary School, 1 at Druid Hills Middle School, 2 at Druid Hills High School, 1 at other DCSD schools, and 1 at private school. All three neighborhood schools have capacity for additional

Analysis Date:

10/14/2022

students.

Current Condition of Schools	Avondale Elementary School	Druid Hills Middle School	Druid Hills High School	Other DCSD Schools	Private Schools	Total
Capacity	648	1,170	1,395			
Portables	0	0	0			
Enrollment (Oct. 2022)	382	938	1,352			
Seats Available	266	232	43			
Utilization (%)	59.0%	80.2%	96.9%			
New students from development	3	1	2	1	1	8
New Enrollment	385	939	1,354	]		
New Seats Available	263	231	41			
New Utilization	59 4%	80.3%	97 1%			

		Attend	Attend other		
		Home	DCSD	Private	
Yield Rates		School	School	School	Total
Elementary		0.0172	0.0025	0.0022	0.0219
Middle		0.0027	0.0000	0.0007	0.0034
High		0.0103	0.0008	0.0015	0.0127
Total		0.0302	0.0033	0.0044	0.0379
Student Calculations					
Proposed Units		202			
Unit Type	ı	APT			
Cluster	Druid Hill	s High School			
		Attend	Attend other		
		Home	DCSD	Private	
Units x Yield		School	School	School	Total
Elementary		3.48	0.50	0.44	4.42
Middle		0.55	0.00	0.13	0.68
High		2.08	0.17	0.31	2.56
Total		6.11	0.67	0.88	7.66
		Attend	Attend other		
		Home	DCSD	Private	
Anticipated Stude	ents	School	School	School	Total
Avondale Elementary School		3	1	1	5
Druid Hills Middle School		1	0	0	1
Druid Hills High Sc	hool	2	0	0	2
Total	_	6	1	1	8



## DEKALB COUNTY GOVERNMENT PLANNING DEPARTMENT DISTRIBUTION FORM

The following areas below may warrant comments from the Development Division. Please respond accordingly as the issues relate to the proposed request and the site plan enclosed as it relates to Chapter 14. You may address applicable disciplines.

#### **DEVELOPMENT ANALYSIS:**

#### Storm Water Management

Compliance with the Georgia Stormwater Management Manual, DeKalb County Code of Ordinances 14-40 for Stormwater Management and 14-42 for Storm Water Quality Control (sections have been amended recently; please request the amended chapter), to include Runoff Reduction Volume where applicable is required as a condition of land development permit approval. Use Volume Three of the G.S.M.M. for best maintenance practices. Use the NOAA Atlas 14 Point Precipitation Data set specific to the site. Recommend Low Impact Development features/ Green Infrastructure be included in the proposed site design to protect as much as practicable the statewaters and special flood hazard areas.

#### • Flood Hazard Area/Wetlands

The presence of FEMA Flood Hazard Area was not indicated in the County G.I.S. mapping records for the site; and should be noted in the plans at the time of any land development permit application. Encroachment of flood hazard areas require compliance with Article IV of Chapter 14 and FEMA floodplain regulations

#### • Landscaping/Tree Preservation

Landscaping and tree preservation plans for any building, or parking lot must comply with DeKalb County Code of Ordinances 14-39 as well as Chapter 27 Article 5 and are subject to approval from the County Arborist.

#### • Tributary Buffer

State water buffer was not reflected in the G.I.S. records for the site. Typical state waters buffer have a 75' undisturbed stream buffer and land development within the undisturbed creek buffer is prohibited without a variance per DeKalb County Code of Ordinances 14-44.1.



## DEKALB COUNTY GOVERNMENT PLANNING DEPARTMENT DISTRIBUTION FORM



NOTE: PLEASE RETURNALL COMMENTS VIA EMAIL OR FAX TO EXPEDITE THE PROCESS TO MADOLYN SPANN MISPANN® DEKALBCOUNTYGA.GOV OR JOHN REID FREID® DEKALBCOUNTYGA.GOV

# COMMENTS FORM: PUBLIC WORKS TRAFFIC ENGINEERING

Case No.: <u>CZ-22-1246039</u> Parcel I.D. #: <u>15-</u>	251-01-028
Address: 3458, 3468, 3478	
Mountain Dr	
Decatur, GA 30032	
30036	
Adjacent Ro	adway (s):
(classification)	(classification)
Capacity (TPD)	Capacity (TPD)
Latest Count (TPD) Hourly Capacity (VPH)	Latest Count (TPD)
Hourly Capacity (VPH)	Hourly Capacity (VPH) Peak Hour. Volume (VPH)
Peak Hour. Volume (VPH)  Existing number of traffic lanes	Peak Hour. Volume (VPH)
Existing number of traffic lanes	Existing number of traffic lanes
Existing right of way width Proposed number of traffic lanes	Existing right of way width Proposed number of traffic lanes
Proposed right of way width	Proposed number of traffic tanes Proposed right of way width
Please provide additional information relating to the following state  According to studies conducted by the Institute of Traffic Engineers generate an average of fifteen (15) vehicle trip end (VTE) per 1, 000 factor. Based on the above formula, the square foot place of with approximately peak hour vehicle trip ends.  Single Family residence, on the other hand, would generate ten (10) peak hour factor. Based on the above referenced formula, the a maximum of units per acres, and the given fact that the projection of the peak hour vehicle trip end would be generated.	s (ITE) 6/7 <sup>TH</sup> Edition (whichever is applicable), churches 0 square feet of floor area, with an eight (8%) percent peak hour of worship building would generate vehicle trip ends,  0 VTE's per day per dwelling unit, with a ten (10%) percent (Single Family Residential) District designation which allows
COMMENTS:	
Plan and field Reviewed. No	problem That
would Interfere with Traffic	Flow.
	Signature: VerniWLt



404.371.2155 (o) 404.371.4556 (f) DeKalbCountyGa.gov

178 Sams Street Decatur, GA 30030

# DEPARTMENT OF PLANNING & SUSTAINABILITY

MAJOR MODIFICATION APPLICATION
Existing Conditional Zoning No.: 215 - 19943
APPLICANT NAME: Avondole Park, LLC Corlos Arenos
Daytime Phone#: 4049573207 Fax #: E-mail: earlos Deroteros.us
Mailing Address: 1355 Tenell Mill Rd Bldg. 1474 Soile 200 Marietts GA 30067
OWNER NAME: A word sle Pork, LLC one owner, attach contact information for each owner)  (If more than
Daytime Phone#: 4049573207 Fax #: E-mail:
Mailing Address: 1355 Terrell M: 11 Rd Bldg 1474 Soite 200, Marrietta GA 30067
SUBJECT PROPERTY ADDRESS OR LOCATION: 3458-3468-3478 Mountain Drive
Decator , DeKalb County, GA, 30032
District(s):
Acreage or Square Feet: Commission District(s): 4 Existing Zoning: MU-5
I hereby authorize the staff of the Planning and Development Department to inspect the property that is the subject of this application.
Have you, the applicant, made a campaign contribution of \$250.00 or more to a DeKalb County government official within the two year period that precedes the date on which you are filing this application?  Yes No If "yes", see page 4. (Conflict of Interest in Zoning Act, O.C.G.A., Chapter 36-67A)
Owner: Agent: Agent: Signature of Applicant:
Printed Name of Applicant: Major Modification Application

404.371.2155 (o) 404.371.4556 (f) DeKalbCountyGa.gov Clark Harrison Building 330 W. Ponce de Leon Ave Decatur, GA 30030

**Chief Executive Officer** Michael Thurmond

DEPARTMENT OF PLANNING & SUSTAINABILITY

Director

Andrew A. Baker, AICP

## **PRE-APPLICATION FORM** REZONE, SPECIAL LAND USE PERMIT, MODIFICATION, AND LAND USE

(Required prior to filing application: signed copy of this form must be submitted at filing)

Applicant Name(s): Avondale Park, LLC / Carlos Avenas
Phone: Email: carlos @ proterra us
Property Address: 3458, 3468, 3418 Mountain Drive
Tax Parcel ID: 45 - 251 - 61 - 628 Comm. District(s): 456 Acreage: 9.304
Existing Use: Townhomes, 4-F, Mixed (se Proposed Use Mixed Use (see description below)
Supplemental Regs: No Overlay District: No DRI: No bdow)
Rezoning: Yes No
Existing Zoning: Mu-5 afamploposed Zoning: Mu5 w/consequare Footage/Number of Units: 202 wifs.
Rezoning Request: Major Modification of CZ-1245061 to develop
the front (south) portion of the site for an 8- Story, L- shaped
bldg. W underground plane i approx. 43,000 s.f. of ground fl./2 mo for commercial.  Land Use Plan Amendment: Yes_No X
Land Use Plan Amendment: YesNo_K
Existing Land Use: RC Proposed Land Use: Consistent Inconsistent
Special Land Use Permit: Yes No 🔀
Special Land Use Request(s)
- The second
Major Modification: Yes
Existing Case Number(s): <u>CZ - 2[ - 124566</u> [
Condition(s) to be modified:



## **DEPARTMENT OF PLANNING & SUSTAINABILITY**

WHAT TO KNOW BEFORE YOU FILE YOUR A	PPLICATION					
Pre-submittal Community Meeting: Review Calendar Dates:	PC: BOC:					
Letter of Intent: Impact Analysis: Owner Authorization(s):	Campaign Disclosure:					
Coning Conditions: Community Council Meeting: Public Notice, Signs:						
Tree Survey, Conservation: Land Disturbance Permit (LDP):	Sketch Plat:					
Bldg. Permits: Fire Inspection: Business License:	State License:					
Lighting Plan: Tent Permit: Submittal Format: NO STAPLE	S, NO BINDERS PLEASE					
Review of Site Plan						
Density: Density Bonuses: Mix of Uses: Ope	en Space: Enhanced					
Open Space: Setbacks: front sides side corner	rear Lot Size:					
Frontage: Street Widths: Bicycle Lanes: Landscape S	trips: Buffers:					
Parking Lot Landscaping: Parking - Auto: Parking - B Streetscapes: Sidewalks: Fencing/Walls: Orientation: Bldg. Separation: Bldg. Materials: Roofs: Façade Design: Garages: Pedestrian Plan: Perim Possible Variances: None apparent from concept  presented at muting:	Bldg. Height: Bldg Fenestration: eter Landscape Strip:					
Planner: Mulora Firencau	Date 6/14/22					
riamer. June a June	Date te 17 22					
Filing Fees						
REZONING: RE, RLG, R-100, R-85, R-75, R-60, MHP, RSM, MR-1 RNC, MR-2, HR-1, HR-2, HR-3, MU-1, MU-2, MU-3, MU-4, MU-5 OI, OD, OIT, NS, C1, C2, M, M2	\$500.00 \$750.00 \$750.00					
LAND USE MAP AMENDMENT	\$500.00					
SPECIAL LAND USE PERMIT	\$400.00					



404.371.2155 (o) 404.371.4556 (f) DeKalbCountyGa.gov Clark Harrison Building 330 W. Ponce de Leon Ave Decatur, GA 30030

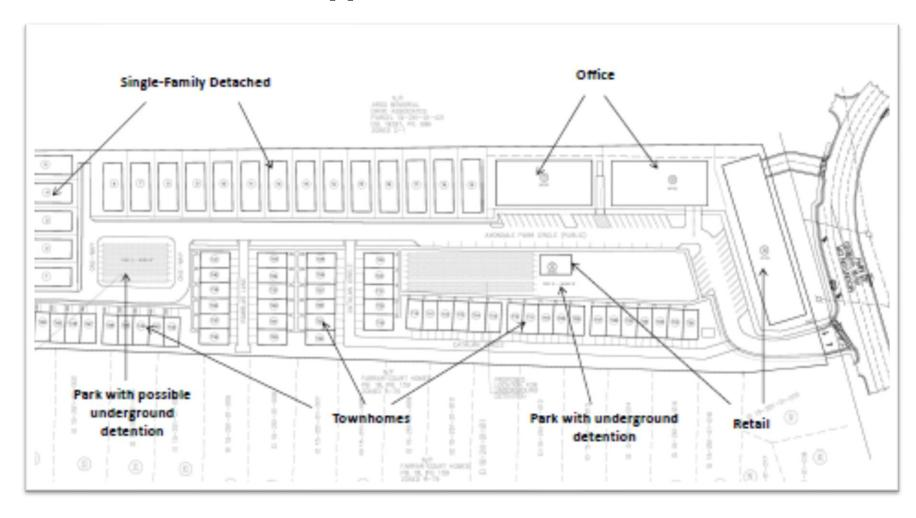
## DEPARTMENT OF PLANNING & SUSTAINABILITY

### **AUTHORIZATION**

The property owner should complete this form or a similar, signed and notarized form if the individual who will file the application with the County is not the property owner.

Date: 06/14/22		
TO WHOM IT MAY CONCERN:		
(I), (WE), Avandale Park Name of Owner(s)	, ue	-
being (owner) (owners) of the subject pro	operty described below or attached hereby deleg	gate authority to
Carlos Arenas		
*	Name of Applicant or Representative	WINDREA PARIL
to file an application on (my), (our) beha	lf.	AND TARE
Notary Public	Owner	EXPIRES GEORGIA 03/23/2026
Notary Public	Owner	
Notary Public	Owner	
Notary Public	Owner	

## **Approved Site Plan**



# Conditions CZ-21-1245061 Major Modification of CZ-18-22125

- 1. The project site shall be developed in general conformity with the location of streets, land uses and buildings as shown on the site plan "Proposed Development at Avondale Park", prepared by Proterra Development LLC, dated June 13, 2018. A buffer with a depth of 10 to 20 feet shall be provided between the proposed alley ("Catalan Circle") of the proposed townhomes and the western property line (abutting the Farrar Court single-family subdivision) as shown on the aforementioned site plan. Existing trees within the transitional buffer shall be preserved and supplemented with new trees to form an effective visual screen as approved by the County Arborist. Invasive species such as bamboo may be removed from the buffer and additional plantings can be added to form a visual screen. Where invasive species are removed from the buffer, special consideration shall be given to prevent erosion and sedimentation during construction. A screen shall be installed along the entire length of the west property line and at the rear property lines of the single-family homes along the east property line, which shall consist of 1) an opaque fence with the finished side facing outwards and with a height of a minimum of six feet and 2) sufficient numbers of the following trees to provide a solid screen at maturity: arbor vitae, cryptomeria, or giant arbor vitae.
- 2. The landscape plan shall be in substantial compliance to Exhibit E Avondale Park and shall comply with Article 5 and Chapter 14 of the DeKalb County Code. If trees are replaced in the buffer, the preferred trees are one of or a combination of white oak, shumard red oak, southern red oak, or northern red oak. These are also the preferred trees for street trees within the development. The final landscaping plan shall be approved by the County arborist and shall take into consideration the recompense required under the tree ordinance. Within the development, street trees may be planted off the right-of-way if they would otherwise interfere with buried utilities. Recompense should take place within the immediate vicinity of the development along Mountain Drive or along Farrar Court.
- 3. The development shall comply with Sketch Plan requirements for subdivision prior to the issuance of a Land Disturbance Permit.
- 4. An outdoor lighting plan shall be submitted, reviewed, and approved by the Planning and Sustainability Department for compliance to the regulations of Section 27-5.6.1 of the County Code prior to the issuance of any building permits. The residential fixtures will be the "Savannah" lamp. Drop dish refractors are prohibited.
- 5. During construction, the Developer shall post a contact phone number that nearby residents can call to discuss development and construction issues. The developer shall use temporary Best Management Practices (BMPs) for run-off and temporary sedimentation storage in compliance with Section 14.38 (Soil Erosion and Sediment Control), subject to approval of the Land Development Division of the Department of Planning and Sustainability. If the Land Development Division determines that the property owners of Farrar Court (in particular those who will not have the benefit of an undisturbed buffer) are susceptible to damage from erosion, the Department may require, at a minimum, additional row(s) of silt fencing and bales of straw to protect the adjacent properties.
- 6. Provide compliance with Section 14-40 and Section 14-42 of the DeKalb County Code regarding storm water management and water quality control.
- 7. Open space and park space shall be as shown on the site plan cited in Condition No. 1.

- 8. The townhomes and single-family detached units shall have a minimum floor area of 1,200 square feet.
- 9. All residential buildings shall be designed to have a pitched roof.
- 10. The building materials shall be those listed in Exhibit B Construction Details of CZ-15-19943. Single-family attached townhomes shall be substantially similar in design to those depicted in *Atl T204 Elevation Plans dated 8/12/21, Elevation Plans Front Elevations, Elevation Plans Rear Elevations, and Elevation Plans Side Elevations*. Single-family detached homes shall be similar to those depicted in *Atl E128 and Atl E129*. The facades of the parking decks shall be consistent with the remainder of the building and shall use the same building materials. The side elevations of all single-family attached townhomes and single-family detached homes shall have windows and architectural detailing as required in Section 27-5.7.6(I)(1) of the County Code.
- 11. Commercial uses shall be limited to those permitted in the NS (Neighborhood Shopping) District. The following uses are prohibited within the Project Site:
  - a. Animal hospital, veterinary clinic, or boarding or breeding kennels
  - b. Convent or monastery
  - c. Private elementary, middle, or high school
  - d. Hotel, motel, extended stay hotel/motel, or boarding or rooming house
  - e. Movie theater or bowling alley
  - f. Farm or garden supply store
  - g. Liquor store, including retail liquor store as accessory use to hotels, motels and high-rise office building
  - h. Adult entertainment establishment or adult service facility
  - i. Nightclubs or late-night establishments
  - j. Coin-operated laundry or dry-cleaning store (specifically excluding dry-cleaning pressing establishments or pick-up stations and coin-operated laundry facilities within the interior of any multifamily apartment building)
  - k. Home appliance repair or service establishment
  - I. Special events facility
  - m. Drive-through facility (other than dry-cleaning pick-up station)
  - n. Pawn shop
  - o. Check cashing establishment
  - p. Place of worship
  - g. Convenience store
  - r. Gas station
- 12. Maximum building heights of non-residential buildings shall be eight stories. The townhomes along the west side of the site shall be no more than 40 feet high.
- 13. Subject to Georgia Department of Transportation approval, the developer shall provide a 6-foot wide sidewalk and a 10-foot wide landscape strip within the Mountain Drive right-of-way prior to the issuance of any certificates of occupancy. Within the landscape strip, provide a minimum of one street tree for every 50 feet of street frontage along Mountain Drive or as approved by the County Arborist so long as there is a minimum of seven trees.

- 14. Refuse areas shall be screened from public streets and shall be fenced or screened with a combination of materials and colors to match building materials of primary buildings.
- 15. Recycle collection bins shall be provided for the tenants residing in the townhome and multifamily buildings.
- 16. No direct vehicular access shall be permitted from the subject property to Farrar Court.
- 17. Secure bicycle storage lockers shall be provided within the parking deck of the stacked flat residential buildings. The space shall be sufficient for a minimum of 20 bikes.
- 18. No more than one ground sign shall be permitted on the Mountain Drive frontage. The ground sign shall be amonument style sign with a base and framework made of brick or stone and a maximum height of 6 feet.
- 19. The approval of this rezoning application by the Board of Commissioners has no bearing on the requirements for other regulatory approvals under the authority of the Historic Preservation Commission, the Zoning Board of Appeals, or other entity whose decision should be based on the merits of the application under review by such entity.
- 20. A sidewalk shall be extended from the east property line of the subject property to the sidewalk stub located approximately 70 feet from the eastern edge of the driveway into the Tax Commissioner's office.
- 21. In order to save as many significant trees as possible, utilities shall be installed by tunneling under tree roots, subject to approval by the County Arborist.
- 22. The developer shall have a soil study and a water percolation test performed before clearing trees and shall submit the study and test results to the DeKalb County staff, who shall determine whether the site is suitable for land disturbance.
- 23. The developer shall notify residents of properties on Farrar Court, by way of mailbox flyers, 24 hours in advance of any blasting.
- 24. The proposed sidewalk along Mountain Drive shall be completed in the first phase of construction, pending GDOT approval.



Avondale Park Bldg. A—D Zoning MU—5 Site Data		
Commercial ————————————————————————————————————	201769	
<u>Parking Provided</u>		
Ground Floor		
Parking Garage		
Total Parking  Parking Required		- +20
Residential 1.5 per unit — 25%	reduction MARTA	227
Commercial 1 parking per 300 s	sft gross	165
Total spaces required—————	- – – – – – – – .	_ 392

MAY\_09\_2022

revised:



MAY\_09\_2022



MAY\_09\_2022

revised:

comm no.

sheet no.

**A-9** 



Avondale Park Major Modification Letter of Intent

**Letter of Application** Identifying the proposed zoning classification, the reason for the modification request, the existing and proposed use of the property, and detailed characteristics of the proposed use (e.g., floor area, height of buildings, number of units, mix of unit types, hours of operation, etc.

#### Overview

The property was rezone to PC3 case number CZ-15-19943, and two major modifications case Numbers CZ-18-22125, CZ-21-1245061

Current zoning classification for the parcel is MU-5. This classification allows a mix of uses and a variety of housing, office and commercial choices on parcels within close proximity to the Kensington Marta Station. This development strategy also aligns with those set forth in the 2013 Kensington LCI which promotes Transit Oriented Development. The proposed site plan promotes walkability, connectivity and traditional neighborhood development principles.

#### Modification

The prosed site plan does not vary, much form the previously approved site plan: roads, green spaces and building location will remain the same, this modification is to change the use of buildings originally shown on site plan as A.B and C as office and retail to combine them in to one mix use structure with 49k sf of commercial space and approx. 202 apartment units.

Approved Conditions
Unofficial until ratified by the Board

Item No.2018-1912 Date: 8 /28/18

Clerk's Office

Comm. ALL

RECOMMENDED CONDITIONS

CZ-18-22125

Major Modification of Zoning Conditions of CZ-15-19943

- 1. The project site shall be developed in substantial conformity with the location of streets, land uses and buildings as shown on the site plan titled "Proposed Development at Avondale Park", prepared by Proterra Development LLC, dated June 13, 2018. A buffer with a depth of 10 to 20 feet shall be provided between the proposed alley ("Catalan Circle") of the proposed townhomes and the western property line (abutting the Farrar Court single-family subdivision) as shown on the aforementioned site plan. Existing trees within the transitional buffer shall be preserved and supplemented with new trees to form an effective visual screen as approved by the County Arborist. Invasive species such as bamboo may be removed from the buffer and additional plantings can be added to form a visual screen. Where invasive species are removed from the buffer, special consideration shall be given to prevent erosion and sedimentation during construction. A screen shall be installed along the entire length of the west property line and at the rear property lines of the single-family homes along the east property line, which shall consist of 1) an opaque fence with the finished side facing outwards and with a height of a minimum of six feet and 2) sufficient numbers of the following trees to provide a solid screen at maturity: arbor vitae, cryptomeria, or giant arbor vitae.
- 2. The landscape plan will be in substantial compliance to Exhibit E Avondale Park, comply with Article 5 and Chapter 14 of the DeKalb County Code. If trees are replaced in the buffer, the preferred trees are one of or a combination of white oak, shumard red oak, southern red oak, or northern red oak. These are also the preferred trees for street trees within the development. The final landscaping plan shall be approved by the County arborist and shall take into consideration the recompense required under the tree ordinance. Within the development street trees may be planted off the right-of-way if they would otherwise interfere with buried utilities. Recompense should take place within the-immediate vicinity of the development along Mountain Drive or along Farrar Court.
- 3. The development shall comply with Sketch Plan requirements for subdivision prior to the issuance of a Land Disturbance Permit.
- 4. An outdoor lighting plan shall be submitted, reviewed, and approved by the Planning and Sustainability Department for compliance to the regulations of Section 27-5.6.1 of the County Code prior to the issuance of any building permits. The residential fixtures will be the "Savannah" lamp. Drop dish refractors are prohibited.
- 5. During construction, the Developer shall post a contact phone number that nearby residents can call to discuss development and construction issues. The developer shall use temporary Best Management Practices (BMPs) for run-off and temporary sedimentation storage in compliance with Section 14.38 (Soil Erosion and Sediment Control) subject to approval of the Land Development Division of the Planning and Sustainability Department. If the Land Development Division determines that the property owners of Farrar Court (in particular those who will not have the benefit of an undisturbed buffer) are susceptible to damage from erosion, the Department may require, at a minimum, additional row(s) of silt fencing and bales of straw to protect the adjacent properties.

Page 1

- 6. Provide compliance with Section 14-40 and Section 14-42 of the DeKalb County Code regarding storm water management and water quality control.
- 7. Open space and park space shall be as shown on the site plan cited in Condition No. 1.
- 8. The townhomes and single-family detached units shall have a minimum floor area of 1,200 square feet.
- 9. All residential buildings shall be designed to have a pitched roof.
- 10. The building materials shall be those listed in Exhibit B Construction Details of CZ-15-19943. The building elevations shall be substantially similar to those depicted in Exhibit C and Exhibit D of CZ-15-19943, as attached. The facades of the parking decks shall be consistent with the remainder of the building and shall use the same buildings materials. The side elevations of all residential buildings shall have windows and architectural detailing as required in Section 275.6(I)(1) of the County Code.
- 11. Commercial uses shall be limited to those uses allowed in the NS (Neighborhood Shopping) uses district. The following uses are prohibited within the Project Site:
  - a. Animal hospital, veterinary clinic, or boarding or breeding kennels
  - b. Convent or monastery
  - c. Private elementary, middle, or high school
  - d. Hotel, motel, extended stay hotel/motel, or boarding or rooming house
  - e. Movie theater or bowling alley
  - f. Farm or garden supply store
  - g. Liquor store, including retail liquor store as accessory use to hotels, motels and high rise office building
  - h. Adult entertainment establishment or adult service facility
  - i. Nightclubs or late-night establishments
  - j. Coin-operated laundry or dry-cleaning store (specifically excluding dry-cleaning pressing establishments or pick-up stations and coin-operated laundry facilities within the interior of any multi-family apartment building)
  - k. Home appliance repair or service establishment
  - 1. Special events facility
  - m. Drive-through facility (other than dry-cleaning pick-up station)
  - n. Pawn shop
  - o. Check cashing establishment
  - p. Place of worship
  - q. Convenience store
  - r. Gas station
- 12. Maximum building heights of non-residential buildings shall be eight stories. The townhomes along the west side of the site shall be no more than 40 feet high.
- 13. Subject to Georgia Department of Transportation approval, the developer shall provide a 6-foot wide sidewalk and a 10-foot wide landscape strip within the Mountain Drive right-of-way prior to the

issuance of any certificates of occupancy. Within the landscape strip, provide a minimum of one street tree for every 50 feet of street frontage along Mountain Drive or as approved by the County Arborist so long as there is a minimum of seven trees.

- 14. Refuse areas shall be screened from public streets and shall be fenced or screened with a combination of materials and colors to match building materials of primary buildings.
- 15. Recycle collection bins shall be provided for the tenants residing in the townhome and multifamily buildings.
- 16. No direct vehicular access shall be permitted from the subject property to Farrar Court.
- 17. Secure bicycle storage lockers shall be provided within the parking deck of the stacked flat residential buildings. The space shall be sufficient for a minimum of 20 bikes.
- 18. No more than one ground sign shall be permitted on the Mountain Drive frontage. The ground sign shall be a monument style sign with a base and framework finished with brick or stone and a maximum height of 6 feet.
- 19. The approval of this rezoning application by the Board of Commissioners has no bearing on the requirements for other regulatory approvals under the authority of the Historic Preservation Commission, the Zoning Board of Appeals, or other entity whose decision should be based on the merits of the application under review by such entity.
- 20. A sidewalk shall be extended from the east property line of the subject property to the sidewalk stub located approximately 70 feet from the eastern edge of the driveway into the Tax Commissioner's office.
- 21. In order to save as many significant trees as possible, utilities shall be installed by tunneling under tree roots, subject to approval or waiver by the County Arborist.
- 22. The developer shall have a soil study and a water percolation test performed before clearing trees, shall submit the study and test results to the DeKalb County staff, who shall determine whether the site is suitable for land disturbance.
- 23. The developer shall notify residents of properties on Farrar Court, by way of mailbox flyers, 24 hours in advance of any blasting.
- 24. The proposed sidewalk along Mountain Drive shall be completed in the first phase of construction, pending GDOT approval.

PATEL NEHA 114 GLENN ST DECATUR GA 30030 LAMB GEORGE S 2252 LEAFMORE DR DECATUR GA 30033 BEAZER HOMES LLC 6455 SHILOH RD E STE A ALPHARETTA GA 30005

WEEKS AND ASSOCIATES LLC 6581 CRESTBROOK DR MORRISON CO 80465 4280 MEMORIAL DRIVE LLC 3300 NORTHEAST EXPRESSWAY BLDG 3 ATLANTA GA 30341 BEAZER HOMES LLC 6455 SHILOH RD E STE A ALPHARETTA GA 30005

BEAZER HOMES LLC 6455 SHILOH RD E STE A ALPHARETTA GA 30005 4280 MEMORIAL DRIVE LLC 3300 NORTHEAST EXPRESSWAY BLDG 3 ATLANTA GA 30341 MARTA 2424 PIEDMONT RD NE ATLANTA GA 30324

BEAZER HOMES LLC 6455 SHILOH RD E STE A ALPHARETTA GA 30005 A1 DENTAL LAB LLC 6224 AVERY ST COVINGTON GA 30014 DEKALB COUNTY BUILDING AUTH 1330 COMMERCE DR # 6 DECATUR GA 30030

BEAZER HOMES LLC 6455 SHILOH RD E STE A ALPHARETTA GA 30005 2MDS INVESTMENTS LLC 129 S 129 11TH STREET NASHVILLE TN 37206 WEEKS AND ASSOCIATIES LLC 6581 CRESTBROOK DR MORRISON CO 80465

BEAZER HOMES LLC 6455 SHILOH RD E STE A ALPHARETTA GA 30005 BAUGH JOHN D 3272 INMAN DR NE ATLANTA GA 30319 CRAIG RAY D 669 FARRAR CT DECATUR GA 30032

SMITH JASON M 13097 REGION TRCE ALPHARETTA GA 30004

PEDROSA PROPERTY GROUP LLC 2107 N DECATUR RD STE 355 DECATUR GA 30033 KOLOSI ISTVAN 629 FARRAR CT DECATUR GA 30032

PATEL NEHA 114 GLENN ST DECATUR GA 30030 BEAZER HOMES LLC 6455 SHILOH RD E STE A ALPHARETTA GA 30005 LOVE FRANCITA 1663 ANNIE LOVE WAY LOGANVILLE GA 30052

JAMES WINSTON 3939 SABLE DR STONE MOUNTIAN GA 30083 BEAZER HOMES LLC 6455 SHILOH RD E STE A ALPHARETTA GA 30005 A-ACTION BAIL BONDS LLC 800 AIRPORT RD # 105 LAWRENCEVILLE GA 30046

4280 MEMORIAL DRIVE LLC 3300 NE EXPRESSWAY BLDG 3 ATLANTA GA 30341 BEAZER HOMES LLC 6455 SHILOH RD E STE A ALPHARETTA GA 30005 ALIGN ATLANTA LLC 4292 MEMORIAL DR B DECATUR GA 30032 CHILD SERVICE & FAMILY PO BOX 7948 ATLANTA GA 30357 4280 MEMORIAL DRIVE LLC 3300 NORTHEAST EXPRESSWAY BLDG 3 ATLANTA GA 30341 BEAZER HOMES LLC 6455 SHILOH RD E STE A ALPHARETTA GA 30005

ROTH DAVID 674 FARRAR CT DECATUR GA 30032 4280 MEMORIAL DRIVE LLC 3300 NE EXPRESSWAY BLDG 3 ATLANTA GA 30341 BEAZER HOMES LLC 6455 SHILOH RD E STE A ALPHARETTA GA 30005

WEEKS AND ASSOCIATES LLC 6581 CRESTBROOK DR MORRISON CO 80465

4280 MEMORIAL DRIVE LLC 3300 NORTHEAST EXPRESSWAY BLDG 3 ATLANTA GA 30341 PEDROSA PROPERTY GROUP LLC 2107 N DECATUR RD STE 355 DECATUR GA 30033

BEAZER HOMES LLC 6455 SHILOH RD E STE A ALPHARETTA GA 30005

4280 MEMORIAL DRIVE LLC 3300 NE EXPRESSWAY NE BLDG 3 ATLANTA GA 30341 JEFFERSON FREDDIE B 641 FARRAR CT DECATUR GA 30032

BEAZER HOMES LLC 6455 SHILOH RD E STE A ALPHARETTA GA 30005

ROACH JOHN M 4298 MEMORIAL DR # C DECATUR GA 30032 4280 MEMORIAL DRIVE LLC 3300 NORTHEAST EXPRESSWAY BLDG 3 ATLANTA GA 30341

BEAZER HOMES LLC 6455 SHILOH RD E STE A ALPHARETTA GA 30005 WALKER MARIA L 5071 SNAPFINGER WOODS DR DECATUR GA 30035 4280 MEMORIAL DRIVE LLC 3300 NORTHEAST EXPRESSWAY BLDG 3 ATLANTA GA 30341

BEAZER HOMES LLC 6455 SHILOH RD E STE A ALPHARETTA GA 30005 MOUNT MAX JR 634 FARRAR CT DECATUR GA 30032 4280 MEMORIAL DRIVE LLC 3300 NE EXPRESSWAY BLDG 3 ATLANTA GA 30341

DEKALB COUNTY BUILDING AUTH 1330 COMMERCE DR # 6 DECATUR GA 30030 REM-KIKS GROUP LLC 3448 MOUNTAIN DR DECATUR GA 30032 4280 MEMORIAL DRIVE LLC 3300 NE EXPRESSWAY BLDG 3 ATLANTA GA 30341

ANDERSON SCOTT F 697 FARRAR CT DECATUR GA 30032 BEAZER HOMES LLC 6455 SHILOH RD E STE A ALPHARETTA GA 30005 CONSTANCE A WHITE LIVING TRUST 652 FARRAR CT DECATUR GA 30032

LOISEL JOSEPH ROBERT 681 FARRAR CT DECATUR GA 30032 BEAZER HOMES LLC 6455 SHILOH RD E STE A ALPHARETTA GA 30005 SHAHAN WILLIAM ANDREW 664 FARRAR CT DECATUR GA 30032 ARONSON NEAL DAVID 690 FARRAR CT DECATUR GA 30032 4280 MEMORIAL DRIVE LLC 3300 NORTHEAST EXPRESSWAY BLDG 3 ATLANTA GA 30341 I N D Z HOLDINGS LLC 3591 STEWART RD DORAVILLE GA 30340

MUELLER-ROUGIER MIKA 702 FARRAR CT DECATUR GA 30032 POUND THOMAS G 11 STONEY KNOB HEIGHTS WEAVERVILLE NC 28787 LEE DANIEL R 717 FARRAR CT DECATUR GA 30032

BEAZER HOMES LLC 6455 SHILOH RD E STE A ALPHARETTA GA 30005 CHILD SERVICE & FAMILY PO BOX 7948 ATLANTA GA 30357

703 FARRAR CT LLC 1949 LAKE LUCERNE WAY SW LILBURN GA 30047

BEAZER HOMES LLC 6455 SHILOH RD E STE A ALPHARETTA GA 30005 280 NORTHERN LLC 280 NORTHERN AVE OFC AVONDALE ESTATES GA 30002 WALKER MARIA L 5071 SNAPFINGER WOODS DR DECATUR GA 30035

BEAZER HOMES LLC 6455 SHILOH RD E STE A ALPHARETTA GA 30005 BEAZER HOMES LLC 6455 SHILOH RD E STE A ALPHARETTA GA 30005

HOOD BARBARA 665 FARRAR CT DECATUR GA 30032

BEAZER HOMES LLC 6455 SHILOH RD E STE A ALPHARETTA GA 30005 BEAZER HOMES LLC 6455 SHILOH RD E STE A ALPHARETTA GA 30005 CALLINS WILLIS P 4288 MEMORIAL DR # D DECATUR GA 30032

BEAZER HOMES LLC 6455 SHILOH RD E STE A ALPHARETTA GA 30005

BEAZER HOMES LLC 6455 SHILOH RD E STE A ALPHARETTA GA 30005 CALLINS WILLIS P 4288 MEMORIAL DR # D DECATUR GA 30032

RICK JOACHIM 623 FARRAR CT DECATUR GA 30032 BEAZER HOMES LLC 6455 SHILOH RD E STE A ALPHARETTA GA 30005 C A Y REAL ESTATE GROUP INC 4292 MEMORIAL DR # C DECATUR GA 30032

PARK PLAZA ASSOCIATION INC 4286 MEMORIAL DR STE B DECATUR GA 30032 BEAZER HOMES LLC 6455 SHILOH RD E STE A ALPHARETTA GA 30005 4280 MEMORIAL DRIVE LLC 3300 NE EXPRESSWAY BLDG 3 ATLANTA GA 30341

LOVE FRANCITA 1663 ANNIE LOVE WAY LOGANVILLE GA 30052 BEAZER HOMES LLC 6455 SHILOH RD E STE A ALPHARETTA GA 30005 ARCA HOLDINGS LC 120 INTERSTATE NORTH PKWY STE 404 ATLANTA GA 30339 HOLLIFIELD CHERYL 640 FARRAR CT DECATUR GA 30032 4280 MEMORIAL DRIVE LLC 3300 NORTHEAST EXPRESSWAY BLDG 3 ATLANTA GA 30341 BEAZER HOMES LLC 6455 SHILOH RD E STE A ALPHARETTA GA 30005

GREEAR DANA L 3438 MOUNTAIN DR DECATUR GA 30032 4280 MEMORIAL DRIVE LLC 3300 NORTHEAST EXPRESSWAY BLDG 3 ATLANTA GA 30341 BEAZER HOMES LLC 6455 SHILOH RD E STE A ALPHARETTA GA 30005

ARGO MEMORIAL DRIVE ASSOCIATES 330 W PONCE DE LEON AVE DECATUR GA 30030

MORRISON JOHN M 4294 MEMORIAL DR # B DECATUR GA 30032

BEAZER HOMES LLC 6455 SHILOH RD E STE A ALPHARETTA GA 30005

BEAZER HOMES LLC 6455 SHILOH RD E STE A ALPHARETTA GA 30005 4280 MEMORIAL DRIVE LLC 3300 NE EXPRESSWAY BLDG 3 ATLANTA GA 30341 WEEKS AND ASSOCIATES LLC 6581 CRESTBROOK DR MORRISON CO 80465

BEAZER HOMES LLC 6455 SHILOH RD E STE A ALPHARETTA GA 30005 MCQUEEN INVESTMENT GROUP LLC 4695 CHEVIOT WAY SE SMYRNA GA 30080 HALEVY EMILY V 659 FARRAR CT DECATUR GA 30032

BEAZER HOMES LLC 6455 SHILOH RD E STE A ALPHARETTA GA 30005 WEEKS AND ASSOCIATES LLC 6581 CRESTBROOK DR MORRISON CO 80465 FARRAR COURT TRUST 233 MONTAGUE PL SOUTH ORANGE NJ 7079

BEAZER HOMES LLC 6455 SHILOH RD E STE A ALPHARETTA GA 30005

ROWE MORGAN JANE 658 FARRAR CT DECATUR GA 30032 FREDERICK OPAL C 1232 SHARONTON DR STONE MOUNTAIN GA 30083

BEAZER HOMES LLC 6455 SHILOH RD E STE A ALPHARETTA GA 30005 MCCLELLAN COURTNEY 696 FARRAR CT DECATUR GA 30032 4280 MEMORIAL DRIVE LLC 3300 NORTHEAST EXPRESSWAY BLDG 3 ATLANTA GA 30341

BRENNAN NUMI R 1124 MORNINGSIDE PL NE ATLANTA GA 30306 BEAZER HOMES LLC 6455 SHILOH RD E STE A ALPHARETTA GA 30005 4280 MEMORIAL DRIVE LLC 3300 NE EXPRESSWAY BLDG 3 ATLANTA GA 30341

DECAMP CYNTHIA C 635 FARRAR CT DECATUR GA 30032 BEAZER HOMES LLC 6455 SHILOH RD E STE A ALPHARETTA GA 30005 4280 MEMORIAL DRIVE LLC 3300 NE EXPRESSWAY BLDG 3 ATLANTA GA 30341 280 NORTHERN LLC 280 NORTHERN AVE AVONDALE ESTATE GA 30002

MEETING SIGN-IN SHEET  Project: Avandale Park Major Modification				
Project:	Avondale Park Major Modification		2/26/2018	
Facilitator:	Carlos Arenas	Place/Room:	Avondale Pizza Cafe	

Name		Accipess 100A	Proje		WEINER CONTRACTOR	
Mika	Mueller-Ragi	er 402 Farrar G	4.)664-6	<b>23</b>	mvellernougierd	<u>@</u>
Natus Nien	Patel.	668 Farror	464 660		nirupatel 1	- [
Andrew Shaha	7 6	64 Farray Con	+ 404- 742		hetm Orewshaknehor	0
Mon da Rous		658 FC			organoone bandage	
Ke's	Cran	669 Farrice	4.210.7600	· r	and craig@qu-	٨.
Connie	White	652	375.0380	Can	eWLik 652 0	m
Courtrey	McClella	n 696 Far	404923 car 6182		CRM.GEOREIA	96
Barbar Dort	Done		973-315	2	CRM.GEORGIA Blanelocton	d'a
Hat tore		709 Forma	1237238 (561)			
Will Transneck		690 Farrar	667.4 3)		trangood@	
mily Hadasay			580-2178 470-		evh271@gnu anneitaliano16	J.
		vas farrar	532-8658		gmail, com	
i I I I I I I I I I I I I I I I I I I I		37 ROCCERUBLE	404.64° e78) 362-		CÉFV RIOUS DIREAM	
Meagan Husse		081 Farrar	6343	10-14-1	m·e.husseg@gm	ail
			Ti Veltadari da antara apada (al-la da antara apada (al-la da antara apada (al-la da antara apada (al-la da an	09/19-41 Mr Iarram e annuae sciochadala (m. m. m. casa annuae annuae	J	
				and the same to the purpose of the first between the same and the same		
			- The state of the	The state of the last terminal and the state of the state	MACAMO (A VALLE) AND	

**AVONDALE PARK LLC** 133 JOHNSON FERRY RD, STE 500 MARIETTA GA 30068



Smyrna, GA

001236 64-2098/611

PAY TO THE PEKALB COUNTY
TWO HONDRED AND FIFTHY Polars

DATE 6/29/2022

DOLLARS

1

Memo App FEE Hape Hop Awade Paz

AUTHOR ZED SIGNATURE

"OO1236" "O61120987" 252

AVONDALE PARK LLC

001236

AVONDALE PARK LLC

001236

# **Avondale Park Construction Materials**

During construction contact

Felipe Castellanos

Tel: 404-857-1369 Fax: 888-419-1191

## **CONSTRUCTION DETAILS**

RESIDENTIAL SINGLE FAMILY ATTACHED			
	Brick (soldier details, 45 angle details, stone detail)		
	Concrete composite siding (hardie plank siding, panels, shingles)		
	Natural Stone (stack stone, slate stone, tile stone and others)		
	Sintetic Stone and Sintetic Stone Panels		
	Real Stucco		
Mix-Use-Commertial/Multi-Family BLDG			
	Cladding & Breakmetal (aluminum and metal panel systems)		
	Concrete composite panels		
	Glass venners and/or panels		
	Real Stucco		
	Brick		
	Natural Stone (stack stone, slate stone, tile stone and others)		
	Sintetic Stone and Sintetic Stone Panels		
RETAIL BUILDINGS			
	Cladding & Breakmetal (panel systems)		
	Concrete composite panels		
	Glass venners and/or panels		
	Real Stucco		
	Brick		
	Natural Stone (stack stone, slate stone, tile stone and others)		
	Sintetic Stone and Sintetic Stone Panels		



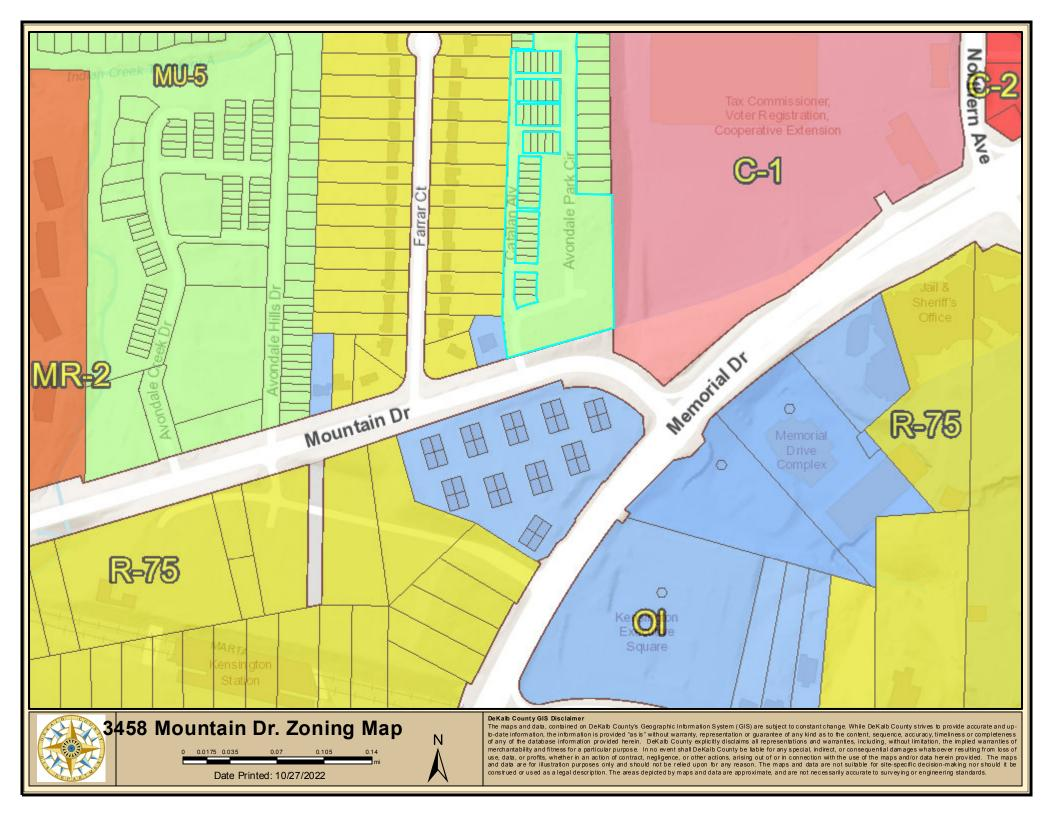
404.371.2155 (o) 404.371.4556 (f) DeKalbCountyGa.gov Clark Harrison Building 330 W. Ponce de Leon Ave Decatur, GA 30030

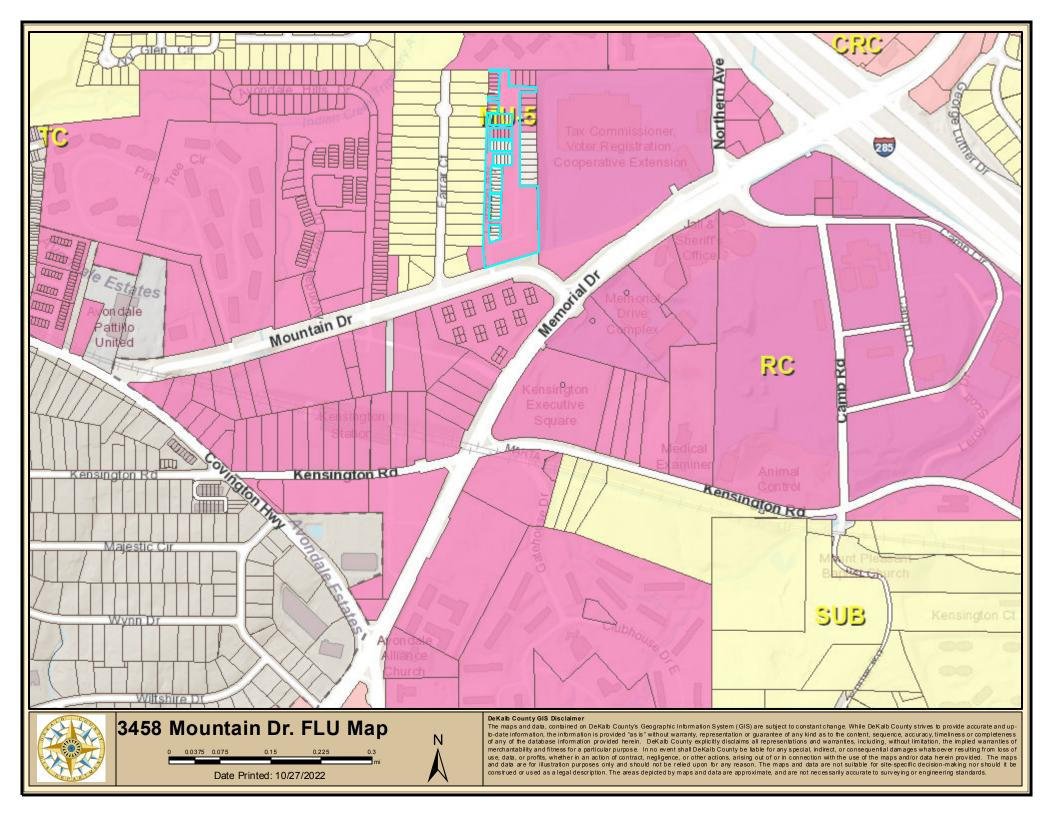
## DEPARTMENT OF PLANNING & SUSTAINABILITY

### **AUTHORIZATION**

The property owner should complete this form or a similar, signed and notarized form if the individual who will file the application with the County is not the property owner.

Date: 06/14/22		
TO WHOM IT MAY CONCERN:		
(I), (WE), Avandale Park Name of Owner(s)	, ue	-
being (owner) (owners) of the subject pro	operty described below or attached hereby deleg	gate authority to
Carlos Arenas		
*	Name of Applicant or Representative	WINDREA PARIL
to file an application on (my), (our) beha	lf.	AND TARE
Notary Public	Owner	EXPIRES GEORGIA 03/23/2026
Notary Public	Owner	
Notary Public	Owner	
Notary Public	Owner	









## 3458 Mountain Dr. Aerial Map

0 0.0175 0.035 0.07 0.105 0.14

Date Printed: 10/27/2022



#### DeKalb County GIS Disclaimer

The maps and data, contained on DeKab County's Geographic Information System (GIS) are subject to constant change. While DeKab County strives to provide a courate and up-date information, the information is provided "as is" without warranty, representation or guarantee of any kind as to the content, sequence, accuracy, timeliness or completeness of any of the database information provided herein. DeKab County explicitly disclaims all representations and warrantes, including, without limitation, the implied warrantles of merchantability and fitness for a particular purpose. In no event shall DeKaib County be liable for any special, indirect, or consequential damages what soever resulting from loss of use, data, or profits, whether in an action of contract, negligence, or other actions, anising out of or in connection with the use of the maps and/or data herein provided. The maps and data are for illustration purposes only and should not be relied upon for any reason. The maps and data are not suitable for site-specific decision-making nor should it be construed or used as a legal description. The areas depicted by maps and data are approximate, and are not necessarily accurate to surveying or engineering standards.