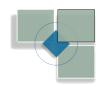


DeKalb County Department of Planning & Sustainability

178 Sams Street Decatur, GA 30030

(404) 371-2155 / plansustain@dekalbcountyga.gov



Michael Thurmond Chief Executive Officer

> Planning Commission Hearing Date: May 2, 2023 Board of Commissioners Hearing Date: May 25, 2023

STAFF ANALYSIS

Case No.:		Z-23-1246384	Agenda #: 2023-0338	
Location	/Address:	2001 River Road and 2938 Bouldercrest Road Ellenwood, Georgia 30294	Commission District: 3 Super District: 6	
Parcel II):	15 053 03 001 & 15 044 09 030		
Request:	To rezone properties from Bouldercrest Overlay District Tier 5 with underlying zoning of R-100 (Res. Medium Lot-100) and C-1 (Local Commercial) to Bouldercrest Overlay District Tier 3 with underlying zoning of C-1 (Local Commercial) to allow for the expansion of an existing Safe Haven office building.			
Property	Property Owner: Safe Haven Transitional Incorporated			
Applican	ıt/Agent:	Safe Haven Transitional Incorporated		
Acreage:		1.5 acers		
Existing Land Use: Office building and vacant		Office building and vacant land.		
	Surrounding Properties: Single-family homes to the north, east, and south; vacant land and single-family homes to west across Bouldercrest Road.		n; vacant land and single-family homes to the	
Adjacent Zoning: North: Tier 5, Corridor 1/C-1 South: Tier 5, Corridor 1/R-100 East: Tier 5/R-1 Tier 5, Corridor 1/R-100 & R-75 Comprehensive Plan SUB (Suburban) Consistent Inconsistent				
Comprei	ichsive i lai	isob (subtrout) consistent in	Consistent	
1		ed Units/Square Ft.: Proposed office building footage not shown on plan)	Existing Units/Square Feet: Office building and vacant land.	

Staff Recommendation: Disapproval.

The applicant proposes to rezone from Tier 5 (single-family) to Tier 3 (low intensity mixed-use) of the Bouldercrest Overlay District (BOD) to allow expansion of their existing office building. Tier 3 of the BOD is intended to provide a small-scale mixture of commercial and residential uses around the Bouldercrest/Cedar Grove Road intersection. The subject properties are located one mile away from that intersection and are within and surrounded

by Tier 5 overlay zoning which restricts land use to primarily single-family, detached residential uses and calls for the protection of stable neighborhoods. There are no Tier 3 areas in the surrounding vicinity. A text amendment to Section 3.39.2.C of the Bouldercrest Overlay District would be required to extend Tier 3 to the subject property.

Additionally, the proposed development does not provide a 50-footwide undisturbed buffer along the eastern property line abutting a single-family neighborhood as required by the *Zoning Ordinance* (Section 27-5.4.5). Although the existing business has operated at this location without apparent adverse effect, rezoning these two parcels to Tier 3 would be inconsistent with the surrounding Tier 5 zoning and may be inconsistent with the policies and strategies of the Suburban (SUB) character area to protect stable neighborhoods from incompatible development that could alter established single-family residential development patterns (Residential Protection Policy, Page 115 2035 Comprehensive Plan). The rezoning proposal is also not consistent with the intent of the BOD to focus Tier 3 development around the Bouldercrest/Cedar Grove Road intersection.

While the Planning Department acknowledges that the applicant is wanting to expand an existing essential community service, the proposed expansion of those services on the subject properties is not an appropriate location based on the goals of the SUB Character area of the Comprehensive Plan and the purpose and intent of the BOD.

Staff recommends denial of the request.

04/03/2023 Prepared By: JLR Page 2 Z-23-1246384/N5



DEKALB COUNTY GOVERNMENT PLANNING DEPARTMENT DISTRIBUTION FORM

NOTE: PLEASE RETURN ALL COMMENTS VIA EMAIL OR FAX TO EXPEDITE THE PROCESS TO RACHEL BRAGG RLBRAGG @ DEKALBCOUNTYGA.GOV OR JOHN REID JREID@DEKALBCOUNTYGA.GOV

COMMENTS FORM: PUBLIC WORKS WATER AND SEWER

Case No.: Z-23-1246384	
Parcel I.D. #: 15-053-03-001, 15-044-09-030	
Address: 2001 RIVER RD & 2938 BOULDERCREST	RD
ELLENWOOD, GA 30294	
WATER: 6" Cl Size of existing water main:	(adeq i Yate/inadequate)
Distance from property to nearest main: _adajce	ent
Size of line required, if inadequate:	
SEWER:	
Outfall Servicing Project: Sugar Creek	
Is sewer adjacent to property: Yes () No ⋈ If n	o, distance to nearest line:
Water Treatment Facility: Snapfinger	() adequate () inadequate
Sewage Capacity; 36 (MGPD)	Current Flow: 28 (MGPD)
COMMENTS:	
Sewer capacity required	
	Signature: Yola Lewis

DEKALB COUNTY

Board of Health

4/14/2023

To: Mr. John Reid, Senior Planner

From: Ryan Cira, Environmental Health Manager

Cc: Alan Gaines, Environmental Health Deputy Director

Re: Rezone Application Review

General Comments:

DeKalb County Health Regulations prohibit use of on-site sewage disposal systems for

- multiple dwellings
- food service establishments
- hotels and motels
- commercial laundries
- funeral homes
- schools
- nursing care facilities
- personal care homes with more than six (6) clients
- child or adult day care facilities with more than six (6) clients
- residential facilities containing food service establishments

If proposal will use on-site sewage disposal, please contact the Land Use Section (404) 508-7900.

Any proposal, which will alter wastewater flow to an on-site sewage disposal system, must be reviewed by this office prior to construction.

This office must approve any proposed food service operation or swimming pool prior to starting construction.

Public health recommends the inclusion of sidewalks to continue a preexisting sidewalk network or begin a new sidewalk network. Sidewalks can provide safe and convenient pedestrian access to a community-oriented facility and access to adjacent facilities and neighborhoods.

DEKALB COUNTY

Board of Health

For a public transportation route, there shall be a 5ft. sidewalk with a buffer between the sidewalk and the road. There shall be enough space next to sidewalk for bus shelter's concrete pad installation.

Since DeKalb County is classified as a Zone 1 radon county, this office recommends the use of radon resistant construction.

N1 2023-0334

SLUP 23-1246378

16-183-02-003, 16-202-02-005

4449 Rockbridge Road, Stone Mountain, GA 30083

- Please review general comments.
- Note: There are several properties of septic in this area.

N2 2020-0335

Z-23-1246378

16-183-02-003, 16-202-02-005

8361 & 8637 Covington Highway, Lithonia, GA 30058

Please review general comments.

N3 2023-0335

SLUP 23-1246382

18-053-02-036

1500 North Decatur Road, Atlanta, GA 30306

Please review general comments.

N4 2023-0337

CZ 23-1246383

18-103-03-017, 18-103-03-018

1799 & 1805 Clairmont Road, Decatur, GA 30033

- Please review general comments.
- Our record indicates a septic system installed on surrounding property at 1788 Clairmont. No record in our office for 1799 or 1805 Clairmont Road. This property may have a septic system.

Board of Health

N5 2023-0338

Z -23-1246384

15-053-03-001, 15-044-09-030

2001 River Road & 2938 Bouldercrest Road, Ellenwood, GA 30394

- Please review general comments.
- Note: Septic system indicated on surrounding areas.

N6 2023-0339

SLUP 23-1246386

15-200-02-040 15-200-02-040

3507 Memorial Drive, Decatur, GA 30032

- Please review general comments.
- This establishment should contact Health Department Division of Environmental Health

N7 2023-0340

Z 23-1246390

15-021-01-010, 15-021-02-015, 15-021-01-016

2098 & 2124 Cedar Grove Road, Conley, GA 30288

- Please review general comments.
- Note: Septic system location on this property installed on 11/08/1985.

N8 2023-0341 SLUP 23-1246391

15-021-01-010, 15-021--01-015, 15-021-021-01-016

2098 & 2124 Cedar Grove Road, Conley, GA 30288

- Please review general comments.
- Note: Septic system location on this property installed on 11/08/1985.

N9 2023-0342

Z-23-1246379

15-201-01-010

1439 Conway Road, Decatur, GA 30030

Please review general comments



Development Services Center 178 Sams Street Decatur, GA 30030 www.dekalbcountyga.gov/planning 404-371-2155 (o); 404-371-4556 (f)

Chief Executive Officer
Michael Thurmond

DEPARTMENT OF PLANNING & SUSTAINABILITY

Interim Director Cedric Hudson

Zoning Comments - April 2023

N1. 4449 Rockbridge Road - Rockbridge Road is classified as a major arterial. Requires a right of way dedication of 50 feet from centerline OR such that all public infrastructure is within right of way, whichever greater. Requires a 5-foot landscape strip from back of curb with a 10-foot multiuse path. Street Lighting required. (hefowler@dekalbcountyga.gov) No poles may remain within the limits of the path. (See Zoning Code 5.4.3 and Land Development Code 14-190 for infrastructure requirements.) Only one access point allowed on Rockbridge Rd. Watch required driveway spacing in Code Section 14-200(6).

N2. 8361 Covington Hwy/8367 Covington Hwy - Stonecrest Overlay District Tier 1. Covington Hwy is classified as a major arterial. (This section is not a state route.) Requires a right of way dedication of 50 feet from centerline OR such that all public infrastructure is within right of way, whichever greater. Requires a 5-foot landscape strip from back of curb with a 10-foot multiuse path. Street Lighting required. (hefowler@dekalbcountyga.gov) No poles may remain within the limits of the path. (See Zoning Code 5.4.3 and Land Development Code 14-190 for infrastructure requirements.) Only one access point allowed on Rockbridge Rd. Please provide sheet C-112 (as referenced) for the ROW improvements.

N3. 1526 North Decatur Road - Within the Druid Hills Historic District. North Decatur Road is a minor arterial. Requires a right of way dedication of 40 feet from centerline OR such that all public infrastructure is within right of way, whichever greater. Requires a 5-foot landscape strip from back of curb with a 10-foot multiuse path (dependent on Historic District Review). No poles may remain within the limits of the path. Requires pedestrian scale streetlights of the historic district street lighting standard. (hefowler@dekalbcountyga.gov)

N4. 1799/1805 Clairmont Road - Clairmont Road is SR 155. DeKalb County standards apply unless more restrictive standards are required by GDOT. GDOT review and approval required prior to permitting. (mwilson@dot.ga.gov) GDOT Right of way AND Signal upgrade permits required. Upgrade pedestrian signal head/crosswalks at the signalized intersection. Clairmont Road is classified as a major arterial. Requires a right of way dedication of 50 feet from centerline OR such that all public infrastructure is within right of way, whichever greater. Requires a 5-foot landscape strip from back of curb with a 10-foot multiuse path. Street Lighting required. (hefowler@dekalbcountyga.gov) No poles may remain within the limits of the path. (See Zoning Code 5.4.3 and Land Development Code 14-190 for infrastructure requirements.)

N5. 2001 River Road - Project within the Bouldercrest Overlay District Tier Corr 1. Bouldercrest Road is classified as a major arterial. Requires a right of way dedication of 50 feet from centerline OR such that all public infrastructure is within right of way, whichever greater. Requires a 5-foot landscape strip from back of curb with a 10-foot multiuse path. Street Lighting required. (hefowler@dekalbcountyga.gov) No poles may remain within the limits of the path. (See Zoning Code 5.4.3 and Land Development Code 14-190 for infrastructure requirements.) River Road is classified as a minor arterial. Requires a right of way dedication of 40 feet from centerline OR such that all public infrastructure is within right of way, whichever greater. Requires a 5-foot landscape strip from back of curb with a 10-foot multiuse path. Old Street Lighting required. (hefowler@dekalbcountyga.gov) No poles may remain within the limits of the path. (See Zoning Code 5.4.3 and Land Development Code 14-190 for infrastructure requirements.) Old River Road is classified as a local residential road. Requires a right of way dedication of 27.5 feet from centerline OR such that all public infrastructure is within right of way, whichever greater. Requires a 5-foot landscape strip from back of curb with a 5-foot sidewalk. Street Lighting required. (hefowler@dekalbcountyga.gov) No poles may remain within the limits of the path. (See Zoning Code 5.4.3 and Land Development Code 14-190 for infrastructure requirements.)



N6. 3507 Memorial Drive - Memorial Drive a state route. DeKalb County standards apply unless more restrictive standards are required by GDOT. GDOT review and approval required prior to permitting. (mwilson@dot.ga.gov. Memorial Drive is classified as a major arterial. Requires a right of way dedication of 50 feet from centerline OR such that all public infrastructure is within right of way, whichever greater. Requires a 5-foot landscape strip from back of curb with a 10-foot multiuse path. Street Lighting required. (hefowler@dekalbcountyga.gov) No poles may remain within the limits of the path. (See Zoning Code 5.4.3 and Land Development Code 14-190 for infrastructure requirements.) Connect sidewalks in front of outparcels, as right of way allows. Coordinate with the Transportation Division.

N7. & N8. 3345 Bouldercrest Rd/2098 Cedar Grove Road - Bouldercrest overlay Dist. Tier 3. Soapstone Hist District (2098). Bouldercrest Road is classified as a major arterial. Requires a right of way dedication of 50 feet from centerline OR such that all public infrastructure is within right of way, whichever greater. Requires a 5-foot landscape strip from back of curb with a 10-foot multiuse path. Street Lighting required. (hefowler@dekalbcountyga.gov) No poles may remain within the limits of the path. (See Zoning Code 5.4.3 and Land Development Code 14-190 for infrastructure requirements.) Cedar Grove Road is classified as a Minor Arterial. Requires a right of way dedication of 40 feet from centerline OR such that all public infrastructure is within right of way, whichever greater. Requires a 5-foot landscape strip from back of curb with a 10-foot multiuse path. Street Lighting required. (hefowler@dekalbcountyga.gov) No poles may remain within the limits of the path. (See Zoning Code 5.4.3 and Land Development Code 14-190 for infrastructure requirements.) Extend sidewalks to Clark Street, as right of way allows. Coordinate with the Transportation Division. Relocate guest parking away from Bouldercrest Road to reduce conflicts with entering/exiting space, driveway, and Bouldercrest Rd.

N9. 1439 Conway Drive - Conway Drive is classified as a local road. Extend road along property frontages. Requires a right of way dedication of 27.5 feet from centerline OR such that all public infrastructure is within right of way, whichever greater. Requires a 5-foot landscape strip from back of curb with a 5-foot sidewalk. Street Lighting required. (hefowler@dekalbcountyga.gov) No poles may remain within the limits of the path. (See Zoning Code 5.4.3 and Land Development Code 14-190 for infrastructure requirements.)



DEKALB COUNTY GOVERNMENT PLANNING DEPARTMENT DISTRIBUTION FORM

The following areas below may warrant comments from the Development Division. Please respond accordingly as the issues relate to the proposed request and the site plan enclosed as it relates to Chapter 14. You may address applicable disciplines.

DEVELOPMENT ANALYSIS:

Storm Water Management

Compliance with the Georgia Stormwater Management Manual, DeKalb County Code of Ordinances 14-40 for Stormwater Management and 14-42 for Storm Water Quality Control (sections have been amended recently; please request the amended chapter), to include Runoff Reduction Volume where applicable is required as a condition of land development permit approval. Use Volume Three of the G.S.M.M. for best maintenance practices. Use the NOAA Atlas 14 Point Precipitation Data set specific to the site. Recommend Low Impact Development features/ Green Infrastructure be included in the proposed site design to protect as much as practicable the statewaters and special flood hazard areas.

<u>Site plan doesn't show or indicate how stormwater management requirements will be</u> <u>addressed. Key important items of County requirements:</u>

- ✓ The county codes require the hydrology study to model the existing conditions as wooded
- ✓ Runoff Reduction Volume shall be provided unless technical justification is provided regarding the unfeasibility. Strongly recommend investigating the site and identify location where RRv can be provided and re-design/revise the layout to comply with the RRv requirement.
- ✓ <u>Discharge from the stormwater management facility shall not create adverse</u> <u>effect downstream of the property(ies)</u>

• Flood Hazard Area/Wetlands

The presence of FEMA Flood Hazard Area was not in the County G.I.S. mapping records for the site; and should be noted in the plans at the time of any land development permit application.

Encroachment of flood hazard areas require compliance with Article IV of Chapter 14 and FEMA floodplain regulations

• Landscaping/Tree Preservation

Landscaping and tree preservation plans for any building, or parking lot must comply with DeKalb County Code of Ordinances 14-39 as well as Chapter 27 Article 5 and are subject to approval from the County Arborist.

Tributary Buffer

State water buffer was not reflected in the G.I.S. records for the site. Typical state waters buffer have a 75' undisturbed stream buffer and land development within the undisturbed creek buffer is prohibited without a variance per DeKalb County Code of Ordinances 14-44.1.





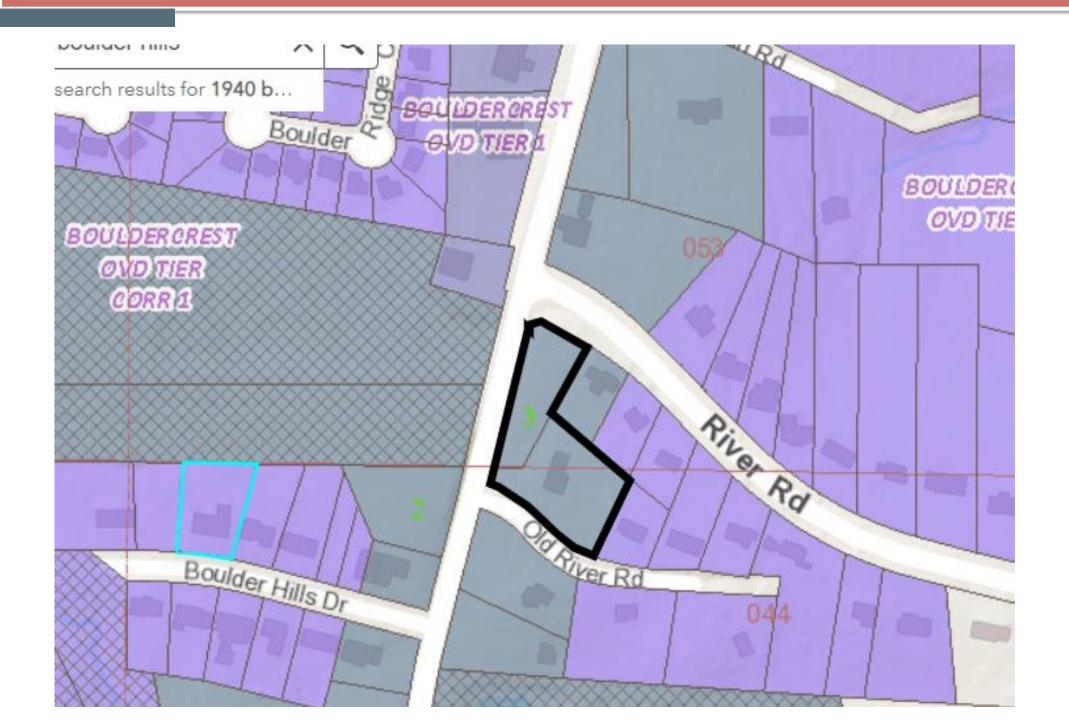
DEKALB COUNTY GOVERNMENT PLANNING DEPARTMENT DISTRIBUTION FORM

NOTE: PLEASE RETURN ALL COMMENTS VIA EMAIL OR FAX TO EXPEDITE THE PROCESS TO RACHEL BRAGG RLBRAGG@DEKALBCOUNTYGA.GOV OR JOHN REID JREID@DEKALBCOUNTYGA.GOV

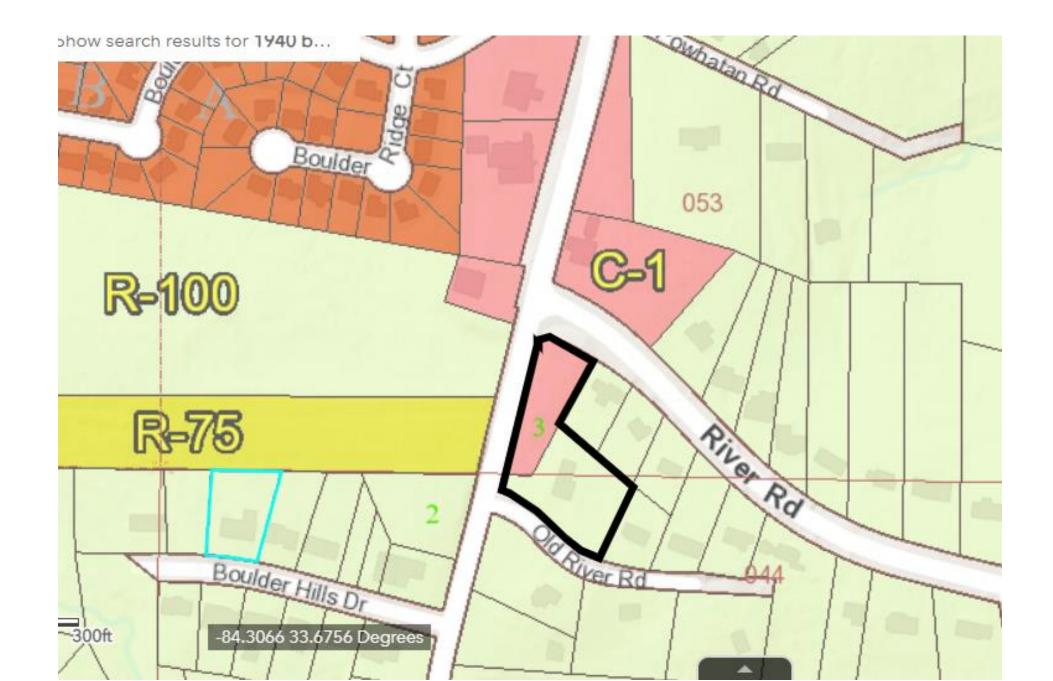
COMMENTS FORM: PUBLIC WORKS TRAFFIC N-5-2013-0338 Adjacent Roadway (s): (classification) (classification) Capacity (TPD) Capacity (TPD)_ Latest Count (TPD) Latest Count (TPD) Hourly Capacity (VPH) Hourly Capacity (VPH) Peak Hour. Volume (VPH) Peak Hour. Volume (VPH) Existing number of traffic lanes Existing number of traffic lanes Existing right of way width Existing right of way width Proposed number of traffic lanes Proposed number of traffic lanes Proposed right of way width Proposed right of way width Please provide additional information relating to the following statement. According to studies conducted by the Institute of Traffic Engineers (ITE) 6/7TH Edition (whichever is applicable), churches generate an average of fifteen (15) vehicle trip end (VTE) per 1, 000 square feet of floor area, with an eight (8%) percent peak hour factor. Based on the above formula, the ______square foot place of worship building would generate ______vehicle trip ends, with approximately ____peak hour vehicle trip ends. Single Family residence, on the other hand, would generate ten (10) VTE's per day per dwelling unit, with a ten (10%) percent peak hour factor. Based on the above referenced formula, the _____(Single Family Residential) District designation which allows a maximum of ____units per acres, and the given fact that the project site is approximately ____ acres in land area, ____daily vehicle trip end, and ____peak hour vehicle trip end would be generated with residential development of the parcel. COMMENTS:

Signature:

Z 23 1246384 ZONING MAP



Z 23 1246384 ZONING MAP

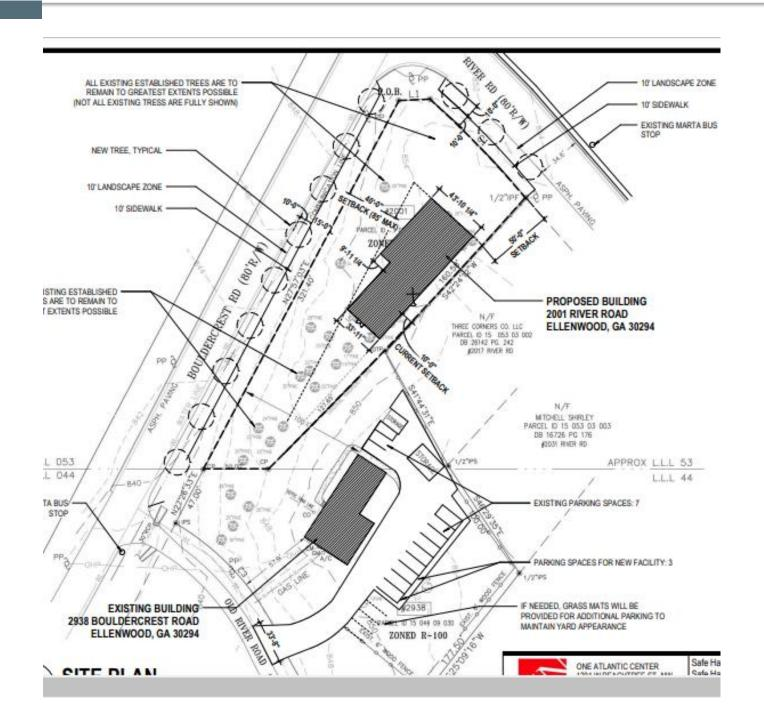




Z 23 1246384 Aerial



Z 23 1246384 Site Plan



Valeria Kilgore/DBA
Personal Preference Total Care Salon
2480 Bouldercrest Rd. SE
Atlanta, GA 30316
404.244.0205
valeriakilgore@aol.com

April 3, 2023

DeKalb County Planning & Sustainability Board of Community Council 300 Commerce Dr. Decatur, GA 30030

RE: Case Number: N5: Z-23-1246384 (Safe Haven Transitional Inc.)

Dear DeKalb County Community Council,

It is my pleasure to write in support of the application of Safe Haven Transitional Inc. I am writing to recommend approval of this application.

I have been a business owner in DeKalb County District 3 for 36 years. On multiple occasions, I have observed the outstanding leadership of the executive director, Mary Winfrey. She has unselfishly served this community for 26 years, providing a safe place for abused women and their children. Safe Haven Transitional also provides basic human resources for anyone in need of a hand-up. Because of her impeccable stewardship, Safe Haven is a valuable asset to our community. Safe Have is considered a pillar of the community. It is evident that this kind of community service is desperately needed. In addition to prioritizing her leadership, Mary Winfrey leads by example. It is due to her unwavering commitment and her dedication to this cause that she has acquired many notable accomplishments that are greatly admired and appreciated.

The DeKalb County District 3 community is counting on the Board of Community Council to approve this application. We thank you for your consideration.

Sincerely,

Valeria Kilgore

April 7. 2023

Patricia Culp

Dear Community Council Members,

It is our pleasure to write a letter supporting Mary Winfrey, Executive Director of Safe Haven Transitional. Mrs. Winfrey has been a community member for many years serving battered women and providing legal and community education projects for those transitioning through difficult times. Moreover, Mary has provided access to information for families to connect with other networks such as Youth Intervention Program, Teen Girls Support Groups, Life Skills for Parenting, and Job Readiness Training. Her impact has made a difference in the lives of many families. For these reasons, Cedar Grove Neighborhood Association strongly supports Mary Winfrey in her effect to build the Safe Haven Transitional Office Center.

Pat Culp,

President CGNA / Board of Directors

To Whom It May Concern:

This letter is sent as a testimonial to the outstanding work Apostle Mary Winfrey, and the staff of Safe Haven have done for the Metropolitan areas.

Her diligence and determination have touched the lives of many families in our community and beyond. Knowing the work that is done by this organization and the impact it has, it is a privilege and great joy to be able to recommend the work that she now undertakes to expand the reach and service through improved and updated facilities.

Our interactions with SafeHaven have always been positive. We have been privileged to witness her work and it's efficacy across many years. It is without hesitancy that I recommend her and the project that she undertakes to improve and optimize the reach of Safe Haven.

Bishop Richard W. Green, Established Mentarian

New Covenant Metropolitan Ministries, Inc.

Atlanta, Georgia

Rezoning Application to Amend the Official Zoning Map of DeKalb County, Georgia

Date Received:	Received: Application No:		
Proceedings and the second sec		12	
Applicant Name: Safe			
Applicant E-Mail Address:	vmwinfrey@yahoo.c	mos	
Applicant Mailing Address: _	P.O.Box 501 Conle	ey, GA 30288	
Applicant Daytime Phone:	404 241-8740-offic	e Fax: 404 2	241-8660
Owner Name: Safe Ha			
		er, attach list of owners.	
Owner Mailing Address: P	.O.Box 501 Conley	, GA 30288	
Owner Daytime Phone:6	78 492 1254-Cell o	r 404 241-8740	Office
Address of Subject Property:	2001 River Road	, Ellenwood GA	30294
2938 Boulde	ercrest Road Ellen	wood GA 30294	
Parcel ID#: 15 053 03	001 & 15 044	09 030	
River Rd=0.6a Acreage: 0.924 ac (1.	524 acres Total)	Commission District: _	3
Present Zoning District(s): _C	-1(2001 River RD)	& R-100(2938 B	ouldercrest RD)
Proposed Zoning District:	Tier 3		4.
Present Land Use Designation	n: 2001 River RD is	undeveloped,	2938 Bouldercrest
Proposed Land Use Designal		fice	·

REZONING APPLICATION SAFE HAVEN TRANSITIONAL

MARCH 9, 2023

CONTENTS

- A. APPLICATION FORM
- B. PRE-SUBMITTAL COMMUNITY MEETING NOTICE & SIGN-IN SHEET
- C. LETTER OF APPLICATION AND IMPACT ANALYSIS
- D. AUTHORIZATION FORM NOT APPLICABLE / NOT INCLUDED
- E. CAMPAIGN DISCLOSURE STATEMENT
- F. LEGAL BOUNDARY SURVEY
- G. SITE PLAN
- H. REDUCED SITE PLAN
- I. WRITTEN LEGAL DESCRIPTION
- J. BUILDING FORM INFORMATION
- K. COMPLETED, SIGNED PRE-APPLICATION FORM

B. PRE-SUBMITTAL COMMUNITY MEETING NOTICE & SIGN-IN SHEET

COMMUNITY ECONOMIC DEVELOPMENT MEETING CGNA

February 16, 2023, @ 6:00 pm - 7:30 pm

Cedar Grove United Methodist Church 3430 Bouldercrest Road, Conley, GA 30288

Agenda:

Introduction of Guests
Mary Winfrey, Executive Director of Safe Haven
Transitional
Senator Gail Devenport (District 44)
Saira Draper Representative GA House (District 90)
Commissioner Ted Terry Super District (6)
Commissioner Larry Johnson District (3)
Geoffrey Loften Decide Dekalb (Economic
Development Authority)

Questions/ Answers

Adjournment

"Working together can bring about change."

Community Meeting
Thursday, February 16, 2023
(P.O. Box 209. Ellenwood, Ga 30294/cgnbhdassoc2012@gmail.com/www.cedargroveassociation.org)

NAME	PHONE NUMBER/S	EMAIL ADDRESS (Only if new)
1,		
GERALDINE STOVALL	(4) 244-8311	
2.		
Mary Irvin	4) 243-8263	
3. Stacoy M. Armstron	(4) 241-1427	-2
4. Special Guest		100
· Paula V. Tate	(4) 286-7955(0)	prtate detalls county
5.		
Annette White	4)217-4933	apwhite 201000 gmul.com
6.		/
GARY PARROW	C78-898-4529	
7. spechal Guest botten	404.687-2792	gloffen adeidedekall
8. Sharon Colvin	404-243-8491	
9. Alicia Dover.	678779-3403	acdover@bellswithet
10. Mary Winfrey	678492-1254	Vmwinfrey@Yahoodom
11. Dia Le Brown	404-731857	>
12. Serion Officia NATHON	404.900.8274	
13. Michael South	404-243-1426	
14. EUANS Dowdy	404 655-2799	edoudy@ Bellsouth. Net

Community Meeting

inursday, reoruary 10, 2023 (P.O. Box 209. Ellenwood, Ga 30294/cgnbhdassoc2012@gmail.com/www.cedargroveassociation.org)

NAME	PHONE NUMBER/S	EMAIL ADDRESS (Only if new)
Lackie S. Malcom	404-309-6323	malcompackies bellsouth no
Dianu Mcgee James Colvin	404.790-2012	downeger@delcarb complex.
James Colvin	404-317-5960	scolvin 11200 gmail. Com
4.	404-731-8835	Dianebanogizegnation
Diane Brown 5. Delines Jenkins	404-366-6725	W51720 DJe bellsouth net
6. ALONZO W. EVRNS	404-271-8374	aw E0513@gmail.ton
8. m	404-387-3700	
Earnestine Manning	678-933-1459	
10 1	404565-0623	NA
1 10.	770 2984017	DRJLRZON@Hotmail.com
Marie Delva	305-201e-2972	hemalialine concert new
12. Chery a Rodney Green	HO4)241-1106	erroa-weavere
Erica Weaver	770-634-284	LYAHOO. COM
MENTELL GLENN		

Community Meeting

Thursday, February 16, 2023 (P.O. Box 209. Ellenwood, Ga 30294/cgnbhdassoc2012@gmail.com/www.cedargroveassociation.org)

NAME	PHONE NUMBER/S	EMAIL ADDRESS (Only if new)
1. Special Guest Saira Draper	4047863190	Sairaovotesaira.com
2. Martin Bass	678 975 5089	martin basse ymail.com
3. Willie Ferkins	(404)243-5339	
Sherryl Perkins	404-372-5817	Sherry 1-perkins@yahao
5. LULA COBB	404-587-2248	I UBQUELTY QYALOO COM
6. Regenia Cobels	4/313-9082	
Alison Clark	7)776-8881	alison Miller equail
8. Hail Daverport	4/463-560	Geil Daneyput
Sandra Holms	4-516-1435	
LaiDell Nitcle	48519912	Littel
11. Elizabeth Healey	6284385444	51/
12. Tim Hardy	404-687-3469	tchandy Didetalb countyge;
13. Sherry B. Williams	678.453.6891	Sherry 6920 gmail, con
14. Nafeesah Madyun	(404)583-7453 (404)583-74524	made un @ bollsouth, not

Community Meeting
Thursday, February 16, 2023
(P.O. Box 209. Ellenwood, Ga 30294/cgnbhdassoc2012@gmail.com/www.cedargroveassociation.org)

NAME	PHONE NUMBER/S	EMAIL ADDRESS (Only if new)
1. Venonia Jackson	404 566-0692	Vennicudurden 53 agmail aon
2. Randolph Jackson		
3. Lakuse Raston	404-713-6357	11raston 1980 @gma:1. com
	404-860-8224	
5. Wilban Lane	404-213-05 42	
Datalie McCant	404 313 703	indinceants 0 mare
WILMA 6, bsa	404-985-5442	Wilmagibson9/20 grave.com
Sharon Kelly	678 485-7889	Sakelly 4267@ gmailcom
9. G. L. Benefield	404-392-0002	
10. Robert A. Moseley	404-680-4108	rbtide @bellsouth. Net
11. Vikhi Willis	(RO) 95+2965	Quanwille aus, can
12. Julia Scott	8	Escott @Moodynolan.com
13. 1 Shinson	470-480-7597	emily johnsonemoodynchna
14. Juillians	470-310-1795	
) Comail con

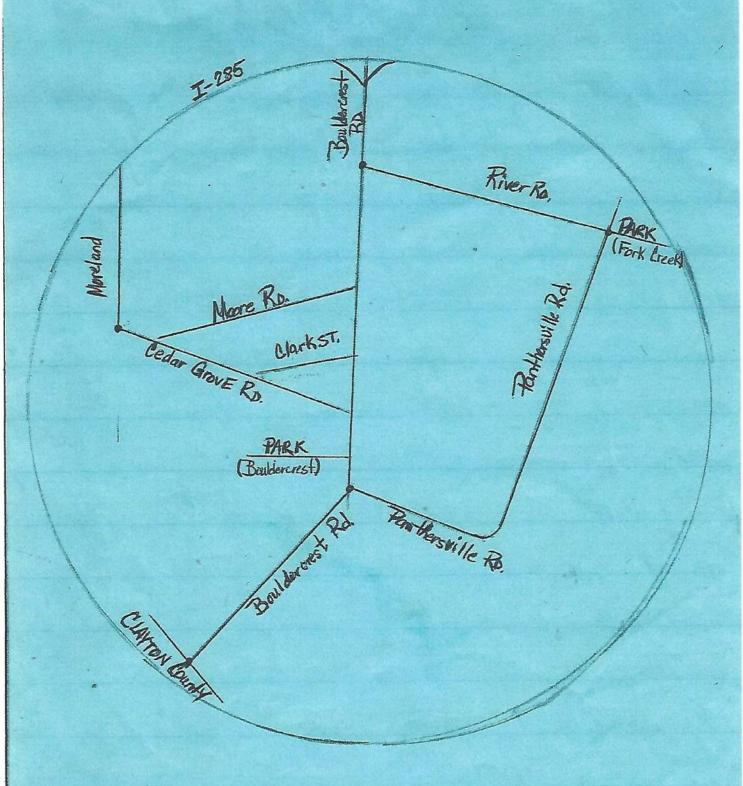
2BL GOLF8@ GMAIL.COM ELLISON BERNALD KELLY Willic Arnold 6784807296 404241-4636 edsan @ bellsouth. Not +ededehakcontge.ya 215-208-133 Tes Ten special ruthieanderson intech Dyalos Valeric XII john of an 1782 Jay of Ave 678-551-5261 Ruthre Anderson Valeria Kilgor Newson Tucent Winfrey 404-599-2057

* * *

\$ P

MAP Of Ceder Grove ASSO





SAFE HAVEN TRANSITIONAL

REZONING PROPOSAL

Pre-Submittal Community Meeting March 7, 2023 – 5:30pm EST

WHO:

- Mary Winfrey, Owner of Safe Haven Transitional
- Emily Johnson, Project Architect at Moody Nolan
- Tulia Scott, Project Manager at Moody Nolan
- All neighbors and community stakeholders within 500' feet of the property (2001 River Rd)

WHAT:

Pre-Submittal Community Meeting for the proposed rezoning of 2001 River Rd (southeast corner lot of River Rd & Bouldercrest Rd). Mary Winfrey and Moody Nolan team will overview the rezoning proposal and the preliminary building design to allow for community feedback prior to submitting the application for rezoning.

WHERE:

Join Zoom Meeting:

https://us06web.zoom.us/j/81367381435

Meeting ID: 813 6738 1435

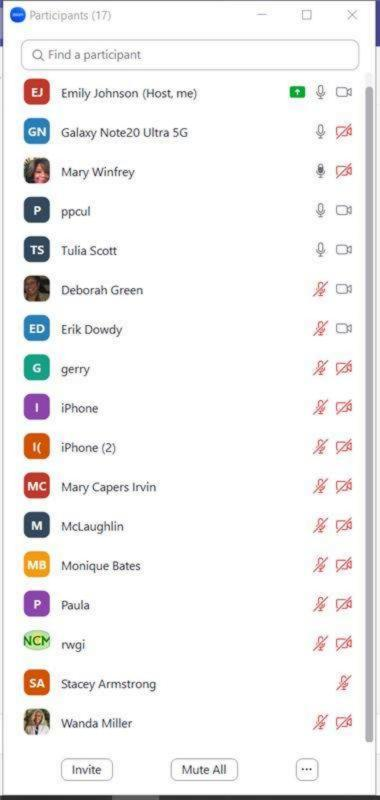
WHEN:

Tuesday, March 7th, 2023, at 6:30pm-7:30pm EST

WHY:

Safe Haven Transitional has been providing meaningful services to the community for almost 30 years and has recently acquired the corner lot at River Rd & Bouldercrest, adjacent to their existing facility. The desire is to utilize this lot for a new building to expand these services. However, rezoning is required to allow the new building to serve office functions.

The lot is currently zoned as C-1 Bouldercrest Overlay District, Tier 5. The proposal is to modify the zoning to C-1 Bouldercrest Overlay District, Tier 3.





Safe Haven Transitional has been a pillar and active leader in its community, providing urgent and longer-term housing and a variety of services to domestic violence victims as well as outreach services to the community from 2938 Bouldercrest Road for almost 30 years. Being an active provider in the community has made Safe Haven aware of the demand for additional services. Therefore, this rezoning proposal will allow a new facility to positively impact the community by allowing these long-standing services to be expanded to meet these growing needs.

LETTER OF APPLICATION

- a) The proposed zoning classification
 - a. 2001 River Rd currently C-1, Tier 5; proposed C-1, Tier 3
 - b. 2938 Bouldercrest currently R-100; proposed C-1
- b) The reason for the rezoning or special use or modification request the current vacant parcel is unusable with the current zoning designation and the owner, Safe Haven, would like to utilize the land to extend its community services.
- c) The existing and proposed use of the property
 - a. 2001 River Rd currently vacant; proposed commercial building
 - b. 2938 Bouldercrest currently used as an office building; proposed to remain as-is
- d) The detailed characteristics of the proposed use (e.g. floor area, height of building(s), number of units, mix of unit types, number of employees, manner and hours of operation),
 - a. floor area **4128 SF**
 - b. height of building(s) 32' 7" new at River Rd; approx. 16' existing at Bouldercrest
 - c. number of units none; the proposal use is for a small, commercial office building
 - d. mix of units N/A
 - e. number of employees six employees
 - f. manner business operations and counseling services
 - g. hours of operation 8am to 5pm
- e) (optional) Statement of conditions discussed with the neighborhood or community, if any **none**

IMPACT ANALYSIS

- A. The zoning proposal is in conformity with the Comprehensive Plan because it supports the following goals identified within the Plan:
 - a. ISSUES OPPORTUNITES & GOALS
 - Natural Resources and Sustainability the proposal seeks to preserve as many
 of the existing trees and landscape as possible while also replanting native
 species to support local environments and ecosystems, and slow water runoff;
 limited parking also seeks to reduce paved areas for stormwater runoff;
 - ii. Economic Development the proposal supports the expansion of existing local business
 - iii. Transportation utilizing existing public transportation and providing limited parking for new development
 - iv. Equity providing supportive services for the existing community's stability & wellbeing
 - v. Community Health, Wellness & Safety the proposal seeks to maintaining greenspaces; Safe Haven has a long record of maintaining the existing property, supporting well-kept community spaces
 - vi. Coordination and Communication Safe Haven has been an active member of the local HOA, supporting communication with local government / Dekalb County

b. GUIDING PRINCIPLES

- Protect Existing Single-Family Neighborhoods the lower density commercial development adapts the residential scale, form and surrounding building materials
- ii. Density Bonuses extends supportive community services without adversely affecting the surrounding single-family neighborhood
- iii. Environment & Sustainability / Tree & Greenspace Preservation the development will seek to limit disturbance of existing trees and shrubs, maintain as much greenspace as possible, and replant native species
- B. The proposal will not affect the suitability or development of adjacent and nearby properties because the new development adapts the scale, form, and building materials of neighboring properties, and merely extends the services that have been provided in the neighborhood for almost 30 years.
- C. The Bouldercrest property has been used as a non-profit facility. The economic use of the River Rd property will afford Safe Haven. the opportunity to expand services in an upgraded office with additional functions.
- D. The zoning proposal doesn't adversely affect the existing use or usability of adjacent or nearby properties because of the proposed scale and form of the building. While the building will function as commercial development, it's a non-profit and doesn't add heavy traffic to the neighborhood. The proposal also supports the use of Safe Haven's existing adjacent property at 2938 Bouldercrest Rd.

- E. There are no existing or changing conditions, however, the updated facility will activate the corner of Bouldercrest and River Rd, and positively impacts the community both economically and aesthetically.
- F. It will not adversely affect historic building, sites, districts, or archeological resources because none exists in the immediate area.
- G. The zoning proposal will not result in a sure which will cause excessive or burdensome use of existing streets, transportation facilities, utilities, or schools. No additional curb cuts for vehicular access will be provided, while easy access will be provided to existing nearby public transportation. The new office facility will not increase traffic to the area or be burdensome to the residents. The property is adjacent to two existing bus stops which provides and will provide transportation for many of our clients.
- H. The zoning proposal will not adversely impact the environment or surrounding natural resources because the building design seeks to retain as much existing trees and green space as possible, and seeks to replant native species. This helps to manage and slow stormwater runoff. The building will accommodate minimal parking, reducing the amount of typical commercial paving which adversely affects stormwater runoff.

E. CAMPAIGN DISCLOSURE STATEMENT

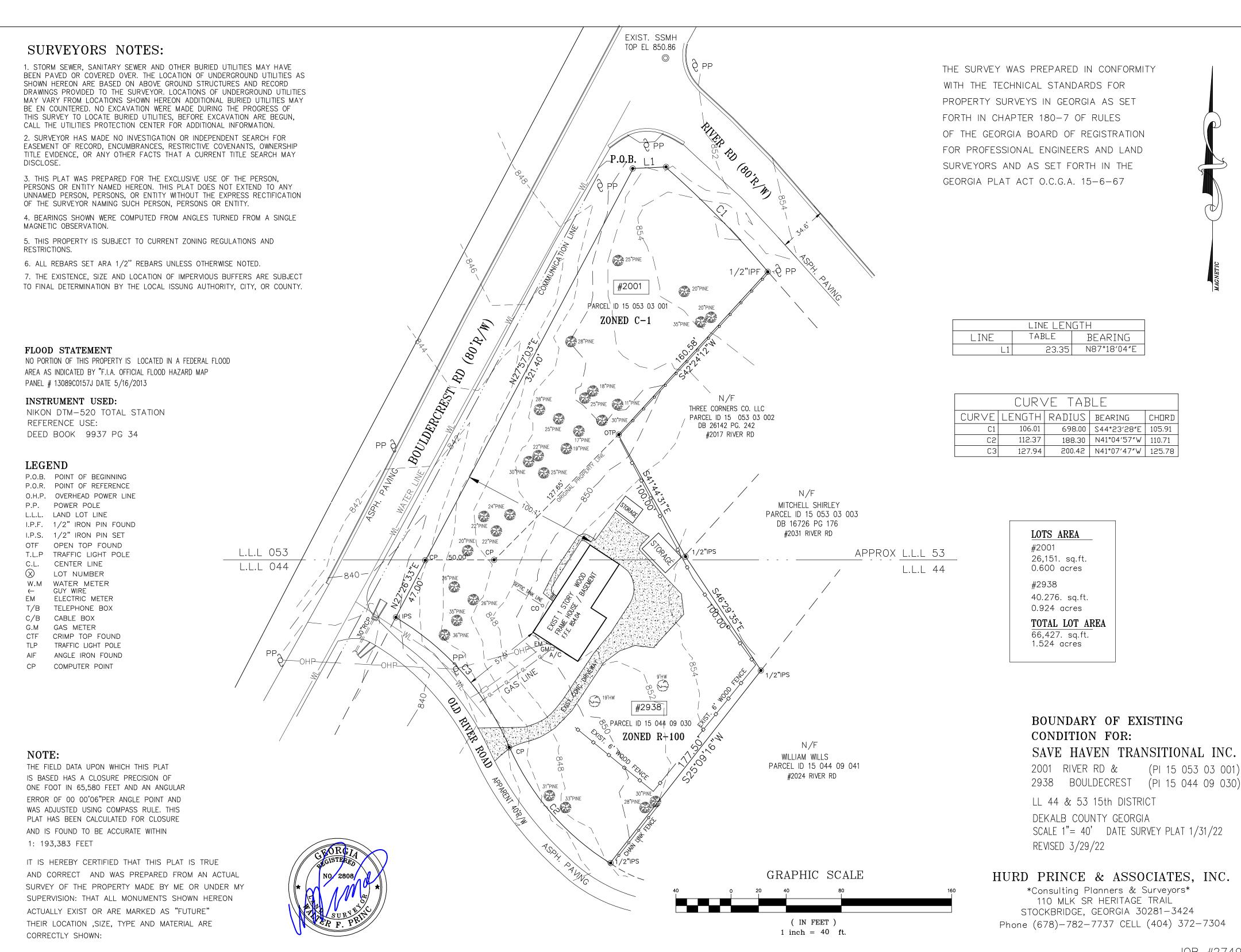


DEPARTMENT OF PLANNING & SUSTAINABILITY

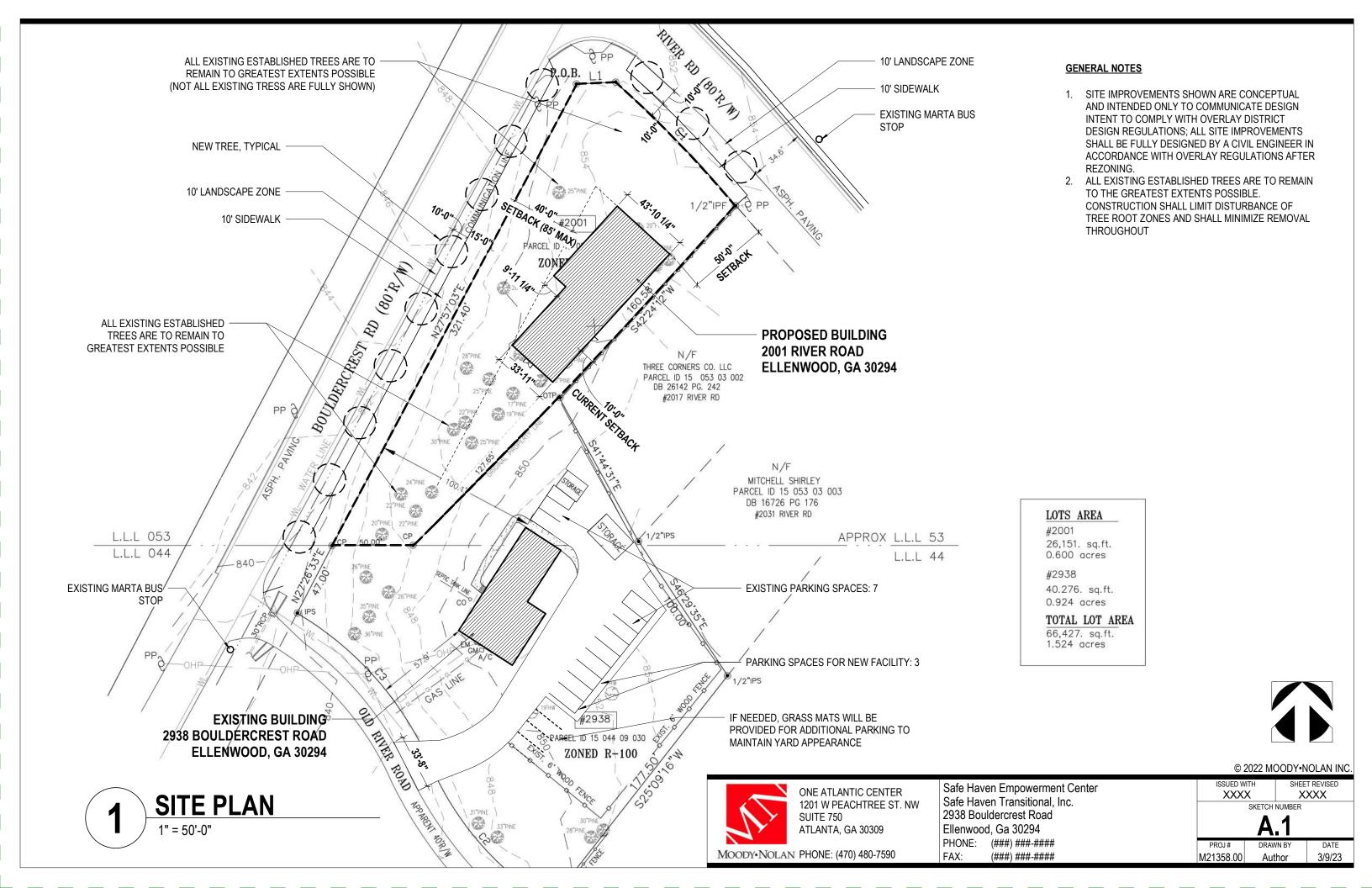
DISCLOSURE OF CAMPAIGN CONTRIBUTION

In accordance with the Conflict of questions must be answered.	of Interest in Zoning Act, OCGA Chapter 36-67A, the following					
Have you, the applicant, made \$2 official within two years immedia	250.00 or more in campaign contribution to a local government ately preceding the filling of this application?					
Yes No_X						
If the answer is yes, you must file showing:	a disclosure report with the governing authority of DeKalb County					
 The name and official 						
The dollar amount an years immediately procontribution.	years immediately preceding the filing of this application and the date of each such					
The disclosure must be filed withit to the C.E.O. and to the Board of GA 30030.	in 10 days after the application is first filed and must be submitted Commissioners of DeKalb County, 1300 Commerce Drive, Decatur,					
ν						
Notary	Signature of Applicant / Date					
	Check one: Owner Agent					
Expiration Date/ Seal						
x .	* •					
*Notary seal not needed if answer	is "no".					

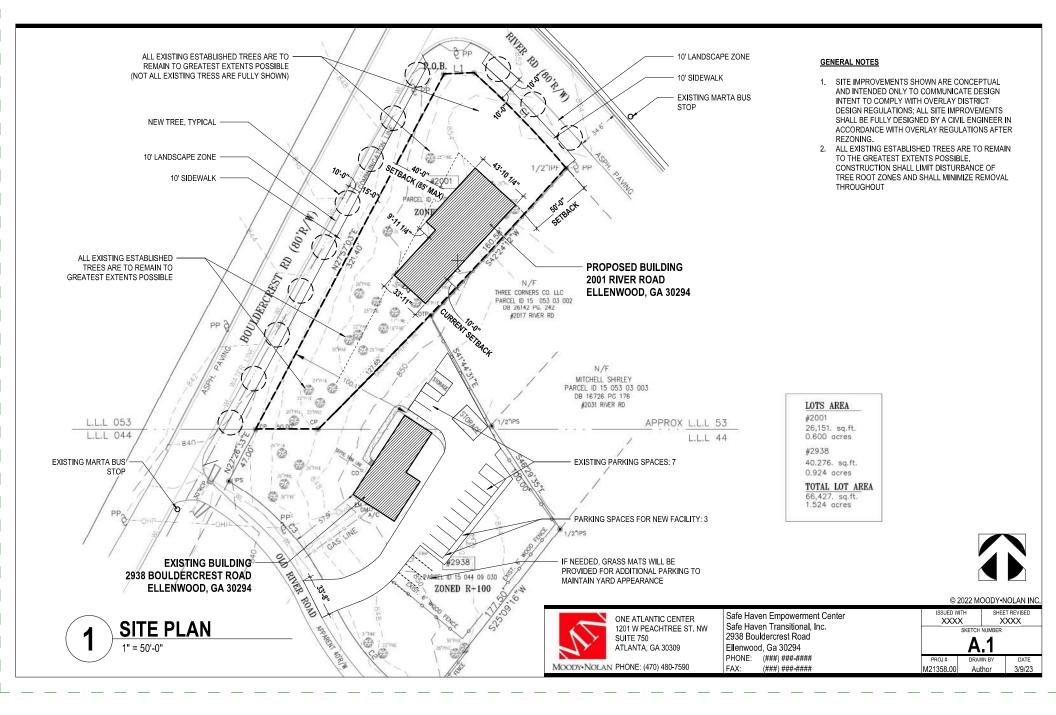
F. LEGAL BOUNDARY SURVEY



G. SITE PLAN



H. REDUCED SITE PLAN



I. WRITTEN LEGAL DESCRIPTION

REZOING APPLICATION TO AMEND THE OFFICIAL ZONING MAP OF DEKALB COUNTY LETTER OF APPLICATION SAFE HAVEN 3/8/2023

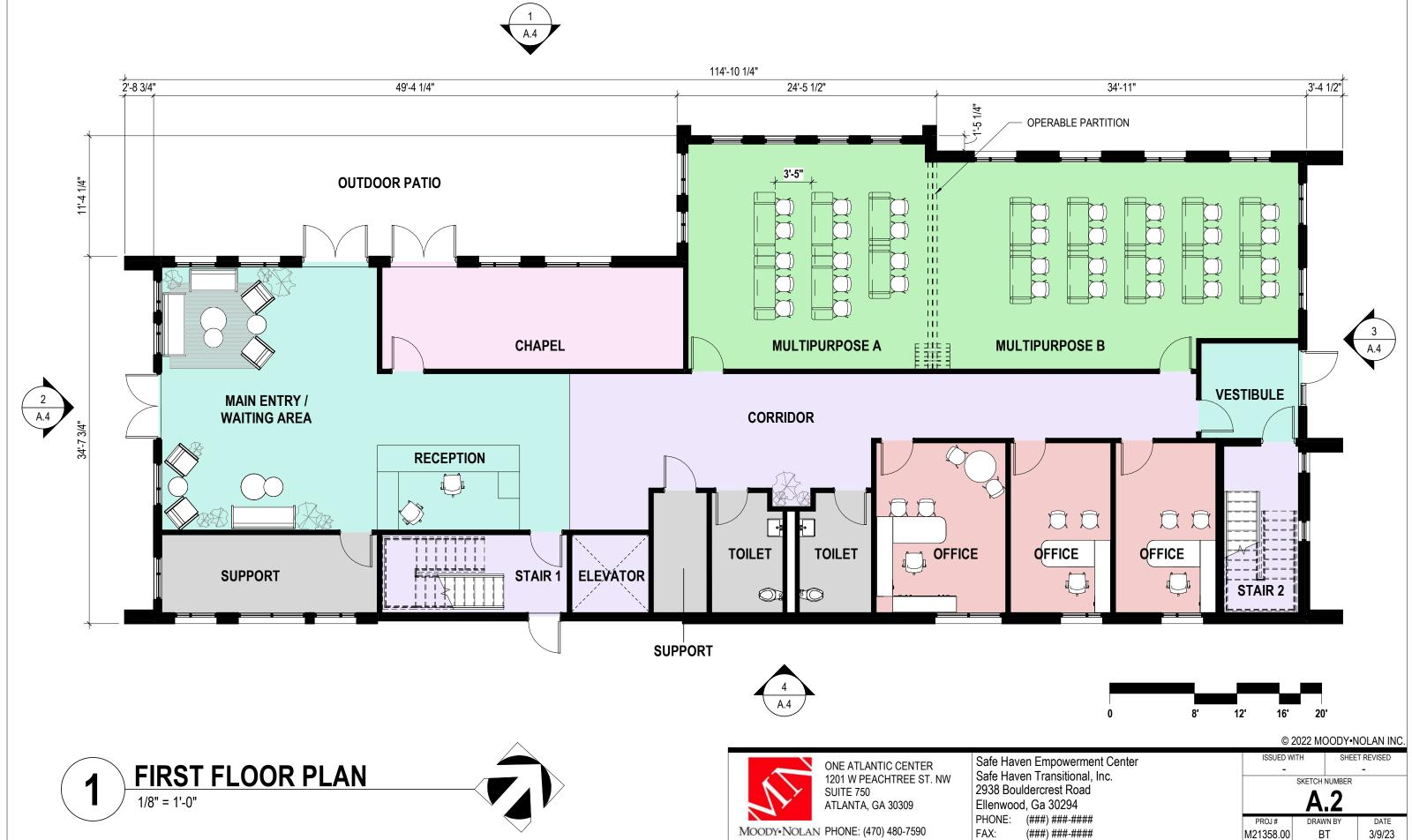
The Legal Description of property

ALL THAT TRACT OR PARCEL OF LAND lying and being in Land Lots 44 and 53 of the 15th District of DeKalb County, Georgia and being more particularly described as follows:

BEGINNING at a 1/2" re-bar located at the intersection of the Northeasterly right of way line of Old River Road and the Easterly right of way line of Bouldercrest Road; run thence North 15 degrees, 57 minutes, 28 seconds East along the Easterly right of way line of Bouldercrest Road a distance of 47.0 feet to a 1/2" re-bar; continue thence North 17 degrees, 10 minutes, 03 seconds East along the Easterly right of way line of Rouldercrest Road a distance of 395.9 feet to a 1/2" re-bar located on the Southwesterly right of way line of River Road; run thence South 35 degrees, 13 minutes, 12 seconds East along he Southwesterly right of way line of River Road a distance of 157.60 feet to a 1/2" re-bar; run thence South 29 degrees, 44 minutes West a distance of 160.39 feet to a 2" pipe; run thence South 41 degrees; 44 minutes, 31 seconds East a distance of 100.0 feet to a 2 1/2" post; run thence South 45 dagrees, 29 minutes, 35 seconds East a distance of 100.0 feet to a post; run thence South 25 degrees, 09 minutes, 16 seconds West a distance of 177.5 feet to a 1/2" re-bar located on the Northeasterly right of way line of Old River Road; run thence. in a Northwesterly direction along the Northeasterly right of way line of Old River Road and following the curvature thereof an arc distance of 257.0 feet (said arc being subtended by a chord bearing North 54 degrees, 01 minutes, 32 seconds West a distance of 253.13 feat) to a 1/2" re-bar located at the intersection of the Northeasterly right of way line of Old River Road and the Easterly right of way line of Bouldercrest Road and the Point of Beginning; being more fully shown on survey prepared for Faith Deliverance . Tabernacle by Eston Pendley & Assoc., Inc., dated June 4, 1996, which survey shows the tract contains 1.766 acres.

J. BUILDING FORM INFORMATION









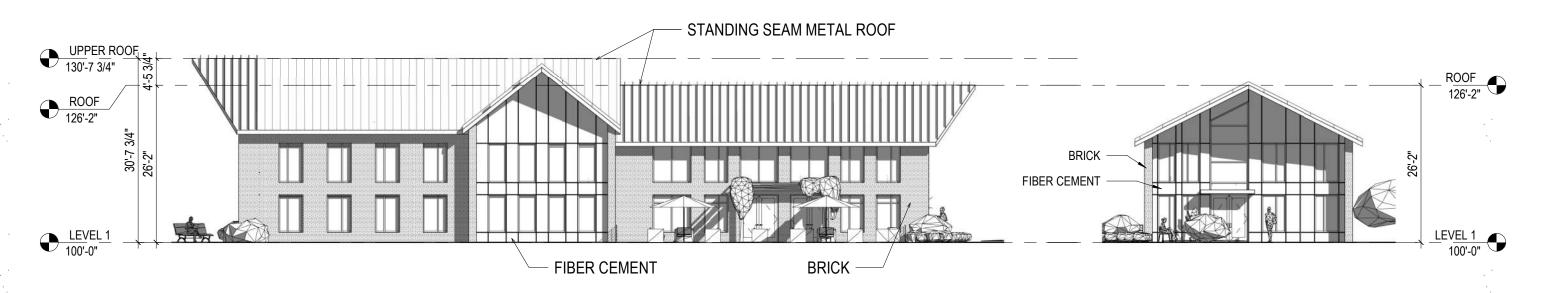
Ellenwood, Ga 30294 PHONE: (###) ###-####

(###) ###-####

M21358.00

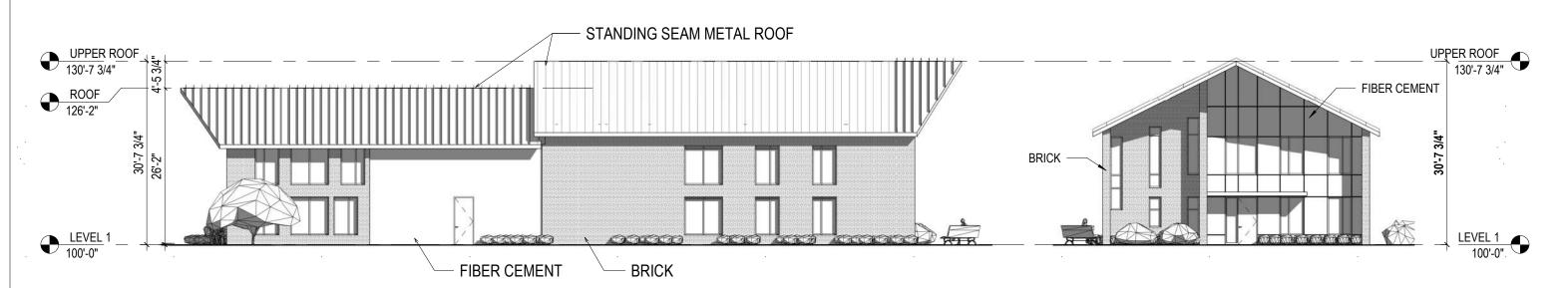
3/9/23

MOODY•NOLAN PHONE: (470) 480-7590



1 WEST ELEVATION (BOULDERCREST RD)_
1/16" = 1'-0"


2 NORTH ELEVATION (RIVER RD)_
1/16" = 1'-0"



4 EAST ELEVATION 1/16" = 1'-0"

3 SOUTH ELEVATION - MAIN ENTRY_
1/16" = 1'-0"

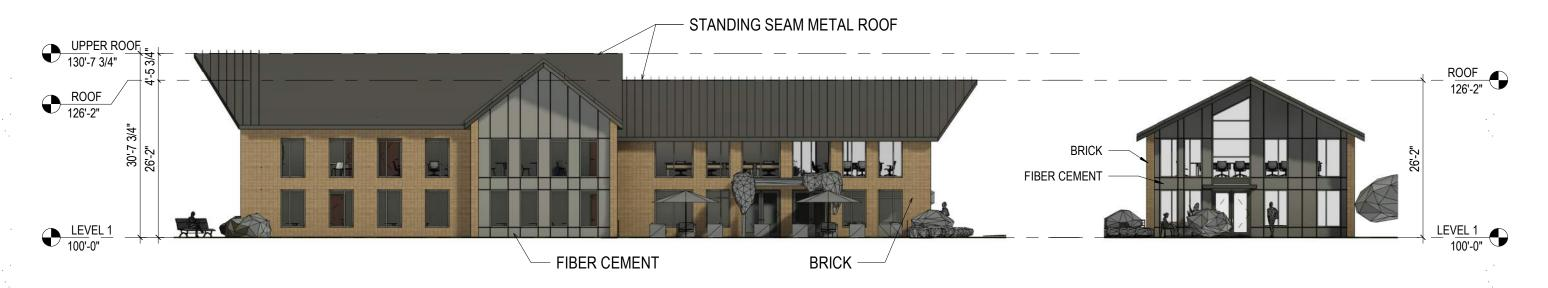
© 2022 MOODY•NOLAN INC.



Safe Haven Empowerment Center Safe Haven Transitional, Inc. 2938 Bouldercrest Road Ellenwood, Ga 30294 PHONE: (###) ###-####

(###) ###-####

ISSUED W	/ITH	SHEET REVISED				
-		-				
SKETCH NUMBER						
A.4						
PROJ#	DRAW	/N BY	DATE			
M21358.00	EP.	/EJ	3/9/23			



1 WEST ELEVATION (BOULDERCREST RD)

1/16" = 1'-0"

2 NORTH ELEVATION (RIVER RD)
1/16" = 1'-0"



4 EAST ELEVATION
1/16" = 1'-0"

3 SOUTH ELEVATION - MAIN ENTRY

© 2022 MOODY•NOLAN INC.



Safe Haven Empowerment Center Safe Haven Transitional, Inc. 2938 Bouldercrest Road Ellenwood, Ga 30294 PHONE: (###) ###-####

(###) ###-###

⊌ .	ZUZZ IVI	יוי ו טטכ	IOLAN INC		
ISSUED W	/ITH	SHEET REVISED			
-		-			
SKETCH NUMBER					
	A	.5			
PROJ#	DRAWN BY		DATE		
M21358.00	EP.	/EJ	3/9/23		



SOUTHWEST PERSEPCTIVE

VIEW FROM BOULDERCREST ROAD



NORTHEAST PERSEPCTIVE

VIEW FROM RIVER ROAD

- NOTE: FENCE DESIGN SHOWN IS TO BE UPDATED (RECONFIGURED & REDUCED) TO ALIGN WITH OVERLAY DISTRICT DESIGN REGULATIONS



ONE ATLANTIC CENTER 1201 W PEACHTREE ST. NW SUITE 750 ATLANTA, GA 30309

MOODY•NOLAN PHONE: (470) 480-7590

Safe Haven Empowerment Center Safe Haven Transitional, Inc. 2938 Bouldercrest Road Ellenwood, Ga 30294 PHONE: (###) ###-####

(###) ###-####

© 2022 MOODY•NOLAN INC.

SKETCH NUMBER **A.6**

M21358.00 EP/EJ





WEST ELEVATION

VIEW FROM BOULDERCREST ROAD

SOUTH ELEVATION

VIEW FROM OLD RIVER ROAD

2938 BOULDERCREST RD EXISTING FACILITY

© 2022 MOODY•NOLAN INC.



Safe Haven Empowerment Center Safe Haven Transitional, Inc. 2938 Bouldercrest Road Ellenwood, Ga 30294 PHONE: (###) ###-#### FAX: (###) ###-##### ISSUED WITH SHEET REVISED
- SKETCH NUMBER
A7
PROJ# DRAWN BY DATE

EP/EJ

M21358.00

K. COMPLETED, SIGNED PRE-APPLICATION FORM

PRE-APPLICATION FORM WAS NOT PROVIDED AT EITHER PRE-APPLICATION MEETING.

THE FIRST MEETING WAS HELD ON THURSDAY 2/16/2023 WITH RACHEL BRAGG (DEKALB DEPT OF PLANNING & SUSTAINABILITY), TULIA SCOTT (MOODY NOLAN) AND EMILY JOHNSON (MOODY NOLAN).

THE SECOND MEETING WAS HELD ON THURSDAY 2/24/2023 AT 11AM EST WITH RACHEL BRAGG, MARY WINFREY (SAFE HAVEN), ERIK DOWDY (SAFE HAVEN), TULIA SCOTT, AND EMILY JOHNSON. MEETING INVITE AND NOTES FOLLOW.

Johnson, Emily

Subject: Rezoning Virtual Pre-App

 Start:
 Thu 2/23/2023 11:00 AM

 End:
 Thu 2/23/2023 12:00 PM

Recurrence: (none)

Meeting Status: Accepted

Organizer: DeKalb Co. Planning & Sustainability Pre-Apps

DeKalb Co. Planning & Sustainability Pre-Apps 4043712155

https://www.dekalbcountyga.gov/planning-and-sustainability/planning

Manage Booking

.....

Join Teams Meeting

en-US

https://teams.microsoft.com/l/meetup-

join/19%3ameeting MWEzZjkxOTYtYTJhMi00OWEzLWI4YzQtMzYxNzQ2MGI0NTUz%40thread.v2/0?context=%7b%22Tid %22%3a%22292d5527-abff-45ff-bc92-b1db1037607b%22%2c%22Oid%22%3a%22dbfcc30b-06ff-4e07-b378-

764b788240f5%22%7d Meeting ID: 233 115 049 360

Passcode: RhkxRU

If you need a local number, get one here. And if you've forgotten the dial-in PIN, you can reset it.

Learn More https://aka.ms/JoinTeamsMeeting | Meeting options:

https://teams.microsoft.com/meetingOptions/?organizerId=dbfcc30b-06ff-4e07-b378-

764b788240f5&tenantId=292d5527-abff-45ff-bc92-

b1db1037607b&threadId=19_meeting_MWEzZjkxOTYtYTJhMi00OWEzLWI4YzQtMzYxNzQ2MGI0NTUz@thread.v2&mess

ageId=0&language=en-US |

.....

Johnson, Emily

From: Scott, Tulia

Sent: Friday, February 24, 2023 12:14 AM

To: Johnson, Emily

Subject: RE: Safe Haven -- Pre-Application Conference PT2 -- Meeting Notes 2/23/23

I reviewed and changed the blue parts.

TULIA SCOTT

AIA, NCARB, NOMA, LEED AP BD+C ASSOCIATE PROJECT MANAGER

DIRECT: 470.480.7593

From: Johnson, Emily <emily.johnson@moodynolan.com>

Sent: Thursday, February 23, 2023 11:40 AM **To:** Scott, Tulia <tscott@moodynolan.com>

Subject: Safe Haven -- Pre-Application Conference PT2 -- Meeting Notes 2/23/23

Tulia,

Here are my notes from today's meeting. I wasn't completely sure about the highlighted portion below. Please review this and the rest and advise on edits so we can forward along to Mary.

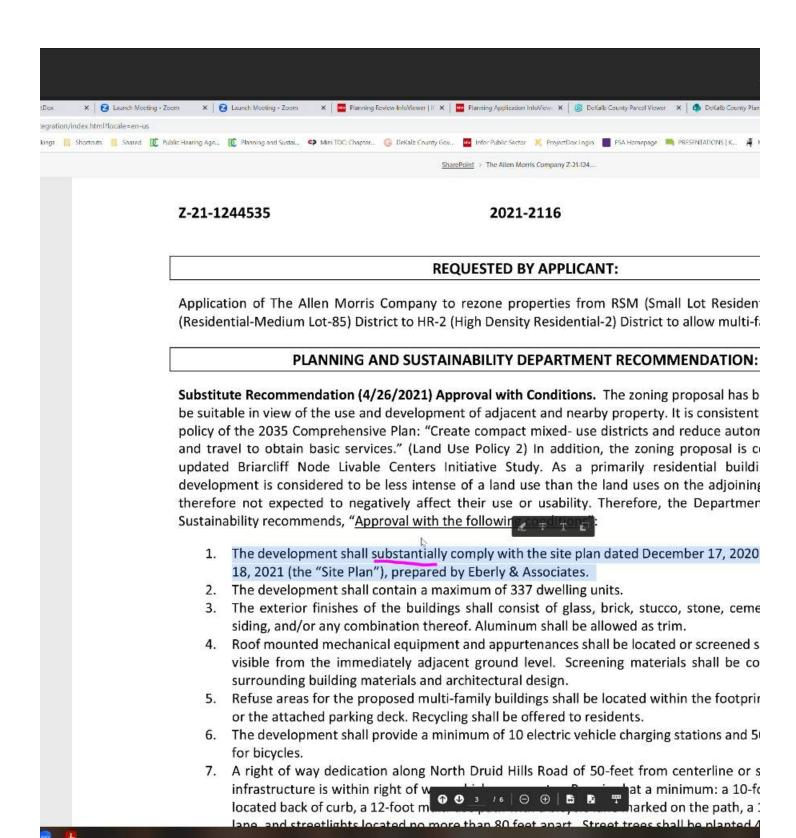
ATTENDEES

- Rachel Bragg, Zoning Administrator, Dekalb County Dept of Planning & Sustainability
- Mary Winfrey, Owner, Safe Haven Transitional
- Erik Dowdy, Board President, Safe Haven Transitional
- Tulia Scott, Project Manager, Moody Nolan
- Emily Johnson, Project Architect, Moody Nolan

NOTES

- Impact Analysis
 - o P&S wants to see that you've addressed all of the prompts
 - o Responding to each bullets specifically isn't required but it makes it easier for the reviewer
 - o Mary has started this way, Rachel advised to keep it as such
 - The team will address some of the general concerns as it relates to impact of the development the
 existing neighborhood and tie in information related to the Comprehensive Plan. Also indicate the
 longevity of Safe Haven in the community without any concerns from neighbors.
- Pre-submittal Community Meeting:
 - o Definitely include any letters of support from the community
 - In addition to the upcoming Zoom meeting, the HOA Newsletter is also being email with the meeting notice & presentation
- Building / Site Design
 - The team expressed that the exact footprint and rendering are not final and that there may be some tweaks as the design is developed.
 - o Team was advised to stay in standard conditions, standard compliance with submitted site plan.

- Team to review the language indicated in the recommendation with conditions to make sure it has the appropriate language eg. It shouldn't include "substantially comply" since it is conceptual.
- Parking
 - Rezoning to a different Tier may have different requirements/allowances double check these requirements
 - Note in the Impact Analysis: that Safe Haven carefully schedules events and meetings which further reduces parking and traffic
- Questions about how to fill out page one:
 - "Safe Haven Transitional" = both Applicant Name & Owner Name
 - o Planning on rezoning both properties is the best way to move forward
 - Existing building at Bouldercrest location would only need a photo included in the application, no drawings
 - o Address of subject property = List both addresses 2001 River Rd & 2938 Bouldercrest Rd
 - Present land use = vacant
 - o District 3, Super district 6
 - o FYI, commissioners = Larry Johnson, District 3; Ted Terry, District 6)
 - o Rezoning 2001 to = 2001 River Rd rezoning to "Tier 3"; 2938 Bouldercrest Rd rezoning to "C1 Tier 3"
 - o If SH combines lots after application, GIS assigns the new property address
 - 2938 Bouldercrest address would be easiest based on historical function
 - SH to advocate at that point in time
- Survey confirmed existing survey includes both properties
- Filing Fees one fee for C1 (\$750)



EMILY JOHNSON

PROJECT ARCHITECT

MOODY•NOLAN

DIRECT: 470.480.7597 moodynolan.com