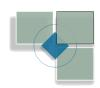


DeKalb County Department of Planning & Sustainability

178 Sams Street, Suite 3600 Decatur, GA 30030





Michael Thurmond Chief Executive Officer

Planning Commission Hearing Date: September 12, 2023
Board of Commissioners Hearing Date: September 28, 2023

STAFF ANALYSIS

| Case No.: | 2023-0340 | | Agenda #: D3 | |
|--|---|------------------------------------|---|--|
| Location/ Address: | The southwest side of Bouldero the northwest side of Cedar Gro 3345 Bouldercrest Road and 20 Cedar Grove Road in Ellenwood | ove Road at 198 and 2124 | Commission District: 3 Super District: 6 | |
| Parcel ID: | 15-021-01-010, 15-021-01-015,15-021-01-016 | | | |
| Request: | To rezone properties from Bouldercrest Overlay District Tier 3 & Soapstone Historic District with underlying zoning of R-100 (Residential Medium Lot) & C-1 (Local Commercial) to Bouldercrest Overlay District Tier 3 with underlying zonin district of RSM (Residential Small Lot Mix) to allow for the construction of single family attached townhomes. | | | |
| Property Owner: | Bouldercrest Holdings, LLC | | | |
| Applicant/Agent: | KBD Development c/o Battle Law P.C. | | | |
| Acreage: | 12.2 | | | |
| Existing Land Use: Surrounding Properties: | Vacant Land Commercial and Single-Family Residential | | | |
| Adjacent Zoning: | North: Bouldercrest Overlay T 100 East: MR-2 West: C-1 & HR | | th: Bouldercrest Overlay Tier 3/R | |
| Comprehensive Plan: | SUB (Suburban) & NC (Neighborhood Center) | Consistent | Inconsistent _ | |
| Proposed Density: 8 du/ac Proposed Units/Square Ft.: townhomes | | Existing Densit Existing Units/ | sy: NA Square Feet: Vacant | |

Proposed Lot Coverage: NA

Existing Lot Coverage: NA

STAFF RECOMMENDATION: DENIAL

This request was deferred from the May 25, 2023 Board of Commissioners meeting. Based on the submitted information, the RSM zoning proposal within Tier 3 of the Bouldercrest Overlay District with a density of 7.29 units per acre is *generally* consistent with the Suburban (SUB) and Neighborhood Center (NC) Character Areas calling for protection of established residential neighborhood at densities up to eight units per acre. There is also a companion request for a Special Land Use Permit (SLUP) to allow townhomes within the Tier 3 of the Bouldercrest Overlay District (see case SLUP 23 1246391). The proposed townhomes appear to be an appropriate transitional land use between the commercial zoning around the Bouldercrest Rd/Cedar Grove intersection and the single-family detached subdivision (Smithfield Grove) to the north. A stream, 20-foot undisturbed transitional buffer, and a 100-year floodplain separate the proposed townhome development from that single-family subdivision. Additionally the plan profers four pocket parks and two open courtyards with convenient pedestrian and vehicular connectivity throughout the project. There has been no indication from reviewing agencies and departments that the proposed development would be excessively burdensome on the existing infrastructure. The County Transportation Department has provided infrastructure requirements relating to right-of-way expansion, sidewalks, landscape strips and street lighting (see attached). Therefore it appears that the request is compatible with surrounding uses.

While the proposed land use, transitional buffers, pocket parks, and open space appears to be compatible with the surrounding area, the Conceptual Plan will need to be redesigned to comply with Section 3.39.6.C.9.a of the *Zoning Ordinance* which requires that all townhome developments must be accessed from the rear via a private alley or private drive. This rear access requirement would be in addition to providing street access within the entire project site which comply with public right-of-way standards. Additionally, the following information needs to be provided to demonstrate compliance with Tier 3 BOD requirements in order to confirm that the zoning proposal is compatible with adjacent and surrounding properties:

- 1. The proposed units on the plan need to indicate which are fee-simple, stand-alone lots (i.e. lot lines extending beyond the building envelope) and which ones will be in a condominium ownership arrangement so that zoning compliance can be confirmed.
- 2. The applicant needs to provide tabular data showing the square footage of the proposed guest parking areas and proposed driveways so that the Floor Area Ratio (FAR) of the project can be reviewed for compliance (Max FAR allowed is 1.0)
- 3. For units 27 29 verify compliance with the required 20- foot side yard setback

No new information has been submitted since the May 25th, 2023 BOC meeting to address the aforementioned deficiencies. Therefore, it is the recommendation of the Planning & Sustainability Department that the application be "Denied".



DEKALB COUNTY GOVERNMENT PLANNING DEPARTMENT DISTRIBUTION FORM

NOTE: PLEASE RETURN ALL COMMENTS VIA EMAIL OR FAX TO EXPEDITE THE PROCESS TO RACHEL BRAGG RLBRAGG @DEKALBCOUNTYGA.GOV OR JOHN REID JREID@DEKALBCOUNTYGA.GOV

COMMENTS FORM: PUBLIC WORKS WATER AND SEWER

| Case No.: | | | |
|--|------------------------------|---------------|--------------|
| Parcel I.D. #: | | | |
| Address: | - | | |
| | | | |
| | | | |
| WATER: | | | |
| Size of existing water main: | (adequate/inadeq | uate) | |
| Distance from property to nearest main: | | | |
| Size of line required, if inadequate: | | | |
| SEWER: | | - | |
| Outfall Servicing Project: | | <u></u> | |
| Is sewer adjacent to property: Yes () No () If n | o, distance to nearest line: | : | |
| Water Treatment Facility: | | () adequate (|) inadequate |
| Sewage Capacity;(MGPD) | | Current Flow: | (MGPD) |
| COMMENTS: | | | |
| | | | |
| | | | |
| | | | |
| | | | |
| | | | |
| | | | |
| | | | |

Signature: ___

DEKALB COUNTY

Board of Health

4/14/2023

To: Mr. John Reid, Senior Planner

From: Ryan Cira, Environmental Health Manager

Cc: Alan Gaines, Environmental Health Deputy Director

Re: Rezone Application Review

General Comments:

DeKalb County Health Regulations prohibit use of on-site sewage disposal systems for

- multiple dwellings
- food service establishments
- hotels and motels
- commercial laundries
- funeral homes
- schools
- nursing care facilities
- personal care homes with more than six (6) clients
- child or adult day care facilities with more than six (6) clients
- residential facilities containing food service establishments

If proposal will use on-site sewage disposal, please contact the Land Use Section (404) 508-7900.

Any proposal, which will alter wastewater flow to an on-site sewage disposal system, must be reviewed by this office prior to construction.

This office must approve any proposed food service operation or swimming pool prior to starting construction.

Public health recommends the inclusion of sidewalks to continue a preexisting sidewalk network or begin a new sidewalk network. Sidewalks can provide safe and convenient pedestrian access to a community-oriented facility and access to adjacent facilities and neighborhoods.

DEKALB COUNTY

Board of Health

For a public transportation route, there shall be a 5ft. sidewalk with a buffer between the sidewalk and the road. There shall be enough space next to sidewalk for bus shelter's concrete pad installation.

Since DeKalb County is classified as a Zone 1 radon county, this office recommends the use of radon resistant construction.

N1 2023-0334

SLUP 23-1246378

16-183-02-003, 16-202-02-005

4449 Rockbridge Road, Stone Mountain, GA 30083

- Please review general comments.
- Note: There are several properties of septic in this area.

N2 2020-0335

Z-23-1246378

16-183-02-003, 16-202-02-005

8361 & 8637 Covington Highway, Lithonia, GA 30058

• Please review general comments.

N3 2023-0335

SLUP 23-1246382

18-053-02-036

1500 North Decatur Road, Atlanta, GA 30306

Please review general comments.

N4 2023-0337

CZ 23-1246383

18-103-03-017, 18-103-03-018

1799 & 1805 Clairmont Road, Decatur, GA 30033

- Please review general comments.
- Our record indicates a septic system installed on surrounding property at 1788 Clairmont. No record in our office for 1799 or 1805 Clairmont Road. This property may have a septic system.

Board of Health

N5 2023-0338

Z -23-1246384

15-053-03-001, 15-044-09-030

2001 River Road & 2938 Bouldercrest Road, Ellenwood, GA 30394

- Please review general comments.
- Note: Septic system indicated on surrounding areas.

N6 2023-0339

SLUP 23-1246386

15-200-02-040 15-200-02-040

3507 Memorial Drive, Decatur, GA 30032

- Please review general comments.
- This establishment should contact Health Department Division of Environmental Health

N7 2023-0340

Z 23-1246390

15-021-01-010, 15-021-02-015, 15-021-01-016

2098 & 2124 Cedar Grove Road, Conley, GA 30288

- Please review general comments.
- Note: Septic system location on this property installed on 11/08/1985.

N8 2023-0341 SLUP 23-1246391

15-021-01-010, 15-021--01-015, 15-021-021-01-016

2098 & 2124 Cedar Grove Road, Conley, GA 30288

- Please review general comments.
- Note: Septic system location on this property installed on 11/08/1985.

N9 2023-0342

Z-23-1246379

15-201-01-010

1439 Conway Road, Decatur, GA 30030

Please review general comments



Development Services Center 178 Sams Street Decatur, GA 30030 www.dekalbcountyga.gov/planning 404-371-2155 (o); 404-371-4556 (f)

Chief Executive Officer
Michael Thurmond

DEPARTMENT OF PLANNING & SUSTAINABILITY

Interim Director Cedric Hudson

Zoning Comments – April 2023

N1. 4449 Rockbridge Road - Rockbridge Road is classified as a major arterial. Requires a right of way dedication of 50 feet from centerline OR such that all public infrastructure is within right of way, whichever greater. Requires a 5-foot landscape strip from back of curb with a 10-foot multiuse path. Street Lighting required. (hefowler@dekalbcountyga.gov) No poles may remain within the limits of the path. (See Zoning Code 5.4.3 and Land Development Code 14-190 for infrastructure requirements.) Only one access point allowed on Rockbridge Rd. Watch required driveway spacing in Code Section 14-200(6).

N2. 8361 Covington Hwy/8367 Covington Hwy - Stonecrest Overlay District Tier 1. Covington Hwy is classified as a major arterial. (This section is not a state route.) Requires a right of way dedication of 50 feet from centerline OR such that all public infrastructure is within right of way, whichever greater. Requires a 5-foot landscape strip from back of curb with a 10-foot multiuse path. Street Lighting required. (hefowler@dekalbcountyga.gov) No poles may remain within the limits of the path. (See Zoning Code 5.4.3 and Land Development Code 14-190 for infrastructure requirements.) Only one access point allowed on Rockbridge Rd. Please provide sheet C-112 (as referenced) for the ROW improvements.

N3. 1526 North Decatur Road - Within the Druid Hills Historic District. North Decatur Road is a minor arterial. Requires a right of way dedication of 40 feet from centerline OR such that all public infrastructure is within right of way, whichever greater. Requires a 5-foot landscape strip from back of curb with a 10-foot multiuse path (dependent on Historic District Review). No poles may remain within the limits of the path. Requires pedestrian scale streetlights of the historic district street lighting standard. (hefowler@dekalbcountyga.gov)

N4. 1799/1805 Clairmont Road - Clairmont Road is SR 155. DeKalb County standards apply unless more restrictive standards are required by GDOT. GDOT review and approval required prior to permitting. (mwilson@dot.ga.gov) GDOT Right of way AND Signal upgrade permits required. Upgrade pedestrian signal head/crosswalks at the signalized intersection. Clairmont Road is classified as a major arterial. Requires a right of way dedication of 50 feet from centerline OR such that all public infrastructure is within right of way, whichever greater. Requires a 5-foot landscape strip from back of curb with a 10-foot multiuse path. Street Lighting required. (hefowler@dekalbcountyga.gov) No poles may remain within the limits of the path. (See Zoning Code 5.4.3 and Land Development Code 14-190 for infrastructure requirements.)

N5. 2001 River Road - Project within the Bouldercrest Overlay District Tier Corr 1. Bouldercrest Road is classified as a major arterial. Requires a right of way dedication of 50 feet from centerline OR such that all public infrastructure is within right of way, whichever greater. Requires a 5-foot landscape strip from back of curb with a 10-foot multiuse path. Street Lighting required. (<a href="https://neeroom.neero



N6. 3507 Memorial Drive - Memorial Drive a state route. DeKalb County standards apply unless more restrictive standards are required by GDOT. GDOT review and approval required prior to permitting. (mwilson@dot.ga.gov. Memorial Drive is classified as a major arterial. Requires a right of way dedication of 50 feet from centerline OR such that all public infrastructure is within right of way, whichever greater. Requires a 5-foot landscape strip from back of curb with a 10-foot multiuse path. Street Lighting required. (hefowler@dekalbcountyga.gov) No poles may remain within the limits of the path. (See Zoning Code 5.4.3 and Land Development Code 14-190 for infrastructure requirements.) Connect sidewalks in front of outparcels, as right of way allows. Coordinate with the Transportation Division.

N7. & N8. 3345 Bouldercrest Rd/2098 Cedar Grove Road - Bouldercrest overlay Dist. Tier 3. Soapstone Hist District (2098). Bouldercrest Road is classified as a major arterial. Requires a right of way dedication of 50 feet from centerline OR such that all public infrastructure is within right of way, whichever greater. Requires a 5-foot landscape strip from back of curb with a 10-foot multiuse path. Street Lighting required. (hefowler@dekalbcountyga.gov) No poles may remain within the limits of the path. (See Zoning Code 5.4.3 and Land Development Code 14-190 for infrastructure requirements.) Cedar Grove Road is classified as a Minor Arterial. Requires a right of way dedication of 40 feet from centerline OR such that all public infrastructure is within right of way, whichever greater. Requires a 5-foot landscape strip from back of curb with a 10-foot multiuse path. Street Lighting required. (hefowler@dekalbcountyga.gov) No poles may remain within the limits of the path. (See Zoning Code 5.4.3 and Land Development Code 14-190 for infrastructure requirements.) Extend sidewalks to Clark Street, as right of way allows. Coordinate with the Transportation Division. Relocate guest parking away from Bouldercrest Road to reduce conflicts with entering/exiting space, driveway, and Bouldercrest Rd.

N9. 1439 Conway Drive - Conway Drive is classified as a local road. Extend road along property frontages. Requires a right of way dedication of 27.5 feet from centerline OR such that all public infrastructure is within right of way, whichever greater. Requires a 5-foot landscape strip from back of curb with a 5-foot sidewalk. Street Lighting required. (hefowler@dekalbcountyga.gov) No poles may remain within the limits of the path. (See Zoning Code 5.4.3 and Land Development Code 14-190 for infrastructure requirements.)

DeKalb County School District Development Review Comments

Submitted to: DeKalb County **Case #**: Z-23-124390

Parcel #: 15-021-01-010/-015/-016

Analysis Date:

4/13/2023

Name of Development: Bouldercrest Rd @ Cedar Grove Rd

Location: 2098 & 2124 Cedar Grove Road, 3345 Bouldercrest Rd

Description: Three single-family parcels proposed to be redeveloped into 94 attached units.

Impact of Development: When the units are fully constructed, this development would be expected to generate 37 students: 8

at Cedar Grove Elementary School, 12 at Cedar Grove Middle School, 11 at Cedar Grove High School, 6 at other DCSD schools, and 0 at private school. All three neighborhood schools have

capacity for additional students.

Cedar Grove Cedar Grove

| | | | - | | | |
|-------------------------------------|------------|--------|-------------|------------|---------|-------|
| | Elementary | Middle | Cedar Grove | Other DCSD | Private | |
| Current Condition of Schools | School | School | High School | Schools | Schools | Total |
| Capacity | 672 | 1,290 | 1,271 | | | |
| Portables | 0 | 0 | 0 | | | |
| Enrollment (Oct. 2022) | 553 | 780 | 1,126 | | | |
| Seats Available | 119 | 510 | 145 | | | |
| Utilization (%) | 82.3% | 60.5% | 88.6% | | | |
| New students from development | 8 | 12 | 11 | 6 | 0 | 37 |
| New Enrollment | 561 | 792 | 1,137 | | | |
| New Seats Available | 111 | 498 | 134 | | | |
| New Utilization | 83.5% | 61.4% | 89.5% | | | |

| | | Attend | Attend other | | |
|---------------------------------------|----------------------|---------------|--------------|-------------|-----------------|
| | | Home | DCSD | Private | |
| Yield Rates | | School | School | School | Total |
| Elementary | | 0.0868 | 0.0385 | 0.0014 | 0.1267 |
| Middle | | 0.1309 | 0.0114 | 0.0028 | 0.1451 |
| High | | 0.1124 | 0.0100 | 0.0014 | 0.1238 |
| Total | | 0.3301 | 0.0598 | 0.0057 | 0.3956 |
| Student Calculations | | | | | |
| Proposed Units | | 94 | | | |
| Unit Type | - | TH | | | |
| Cluster | Cedar Grov | e High School | | | |
| | | Attend | Attend other | | |
| | | Home | DCSD | Private | |
| Units x Yield | i | School | School | School | Total |
| Elementary | | 8.16 | 3.62 | 0.13 | 11.91 |
| Middle | | 12.30 | 1.07 | 0.27 | 13.64 |
| High | | 10.57 | 0.94 | 0.13 | 11.64 |
| Total | | 31.03 | 5.63 | 0.53 | 37.19 |
| | | Attend | Attend other | | |
| | | Home | DCSD | Private | |
| | | поше | 5005 | | |
| Anticipated Stud | lents | School | School | School | Total |
| Anticipated Stud Cedar Grove Elementa | | | | | Total 12 |
| | ary School | School | School | School | |
| Cedar Grove Elementa | ary School School | School 8 | School | School 0 | 12 |





DEKALB COUNTY GOVERNMENT PLANNING DEPARTMENT DISTRIBUTION FORM



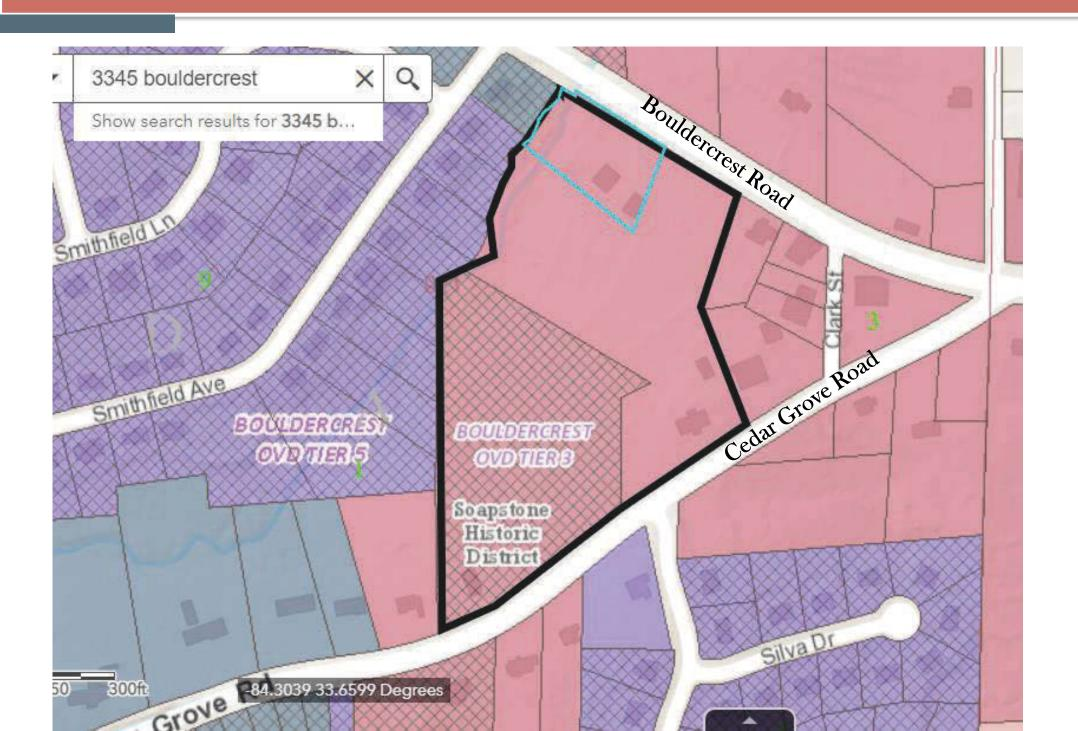
NOTE: PLEASE RETURN ALL COMMENTS VIA EMAIL OR FAX TO EXPEDITE THE PROCESS TO RACHEL BRAGG RLBRAGG@DEKALBCOUNTYGA.GOV ORJOHNREID JREID@DEKALBCOUNTYGA.GOV

COMMENTS FORM:

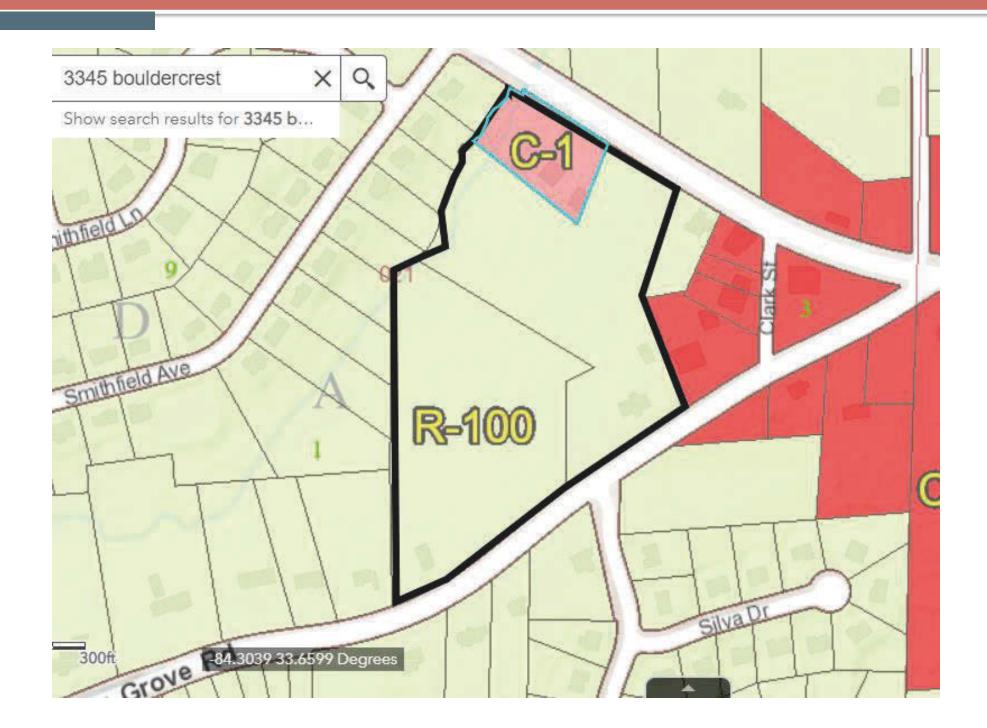
PUBLIC WORKS TRAFFIC EN Adjacent Roadway (s): (classification) (classification) Capacity (TPD)_ Capacity (TPD)_ Latest Count (TPD) Latest Count (TPD) Hourly Capacity (VPH) Hourly Capacity (VPH) Peak Hour. Volume (VPH) Peak Hour. Volume (VPH) Existing number of traffic lanes Existing number of traffic lanes Existing right of way width Existing right of way width Proposed number of traffic lanes Proposed number of traffic lanes Proposed right of way width Proposed right of way width Please provide additional information relating to the following statement. According to studies conducted by the Institute of Traffic Engineers (ITE) 6/7TH Edition (whichever is applicable), churches generate an average of fifteen (15) vehicle trip end (VTE) per 1, 000 square feet of floor area, with an eight (8%) percent peak hour factor. Based on the above formula, the _____square foot place of worship building would generate _____vehicle trip ends, with approximately ____peak hour vehicle trip ends. Single Family residence, on the other hand, would generate ten (10) VTE's per day per dwelling unit, with a ten (10%) percent peak hour factor. Based on the above referenced formula, the _____(Single Family Residential) District designation which allows a maximum of ___units per acres, and the given fact that the project site is approximately ___acres in land area, ___daily vehicle trip end, and ____peak hour vehicle trip end would be generated with residential development of the parcel. **COMMENTS:** CONCERNS Frach

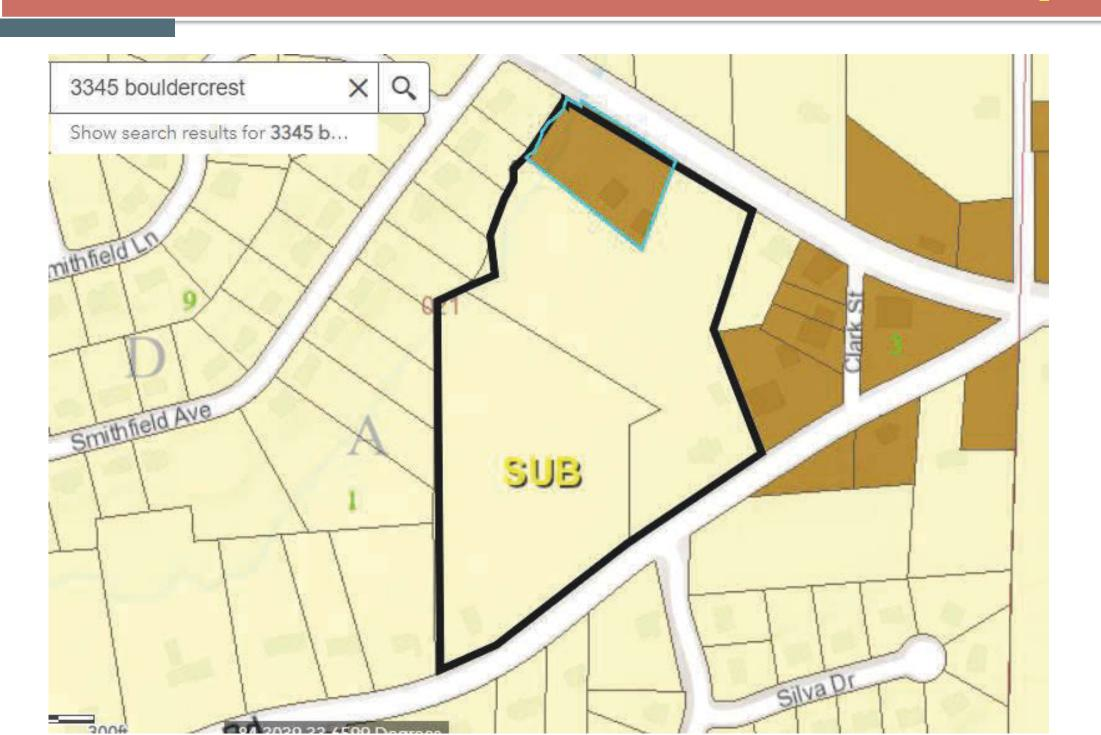
Signature:

ZONING MAP

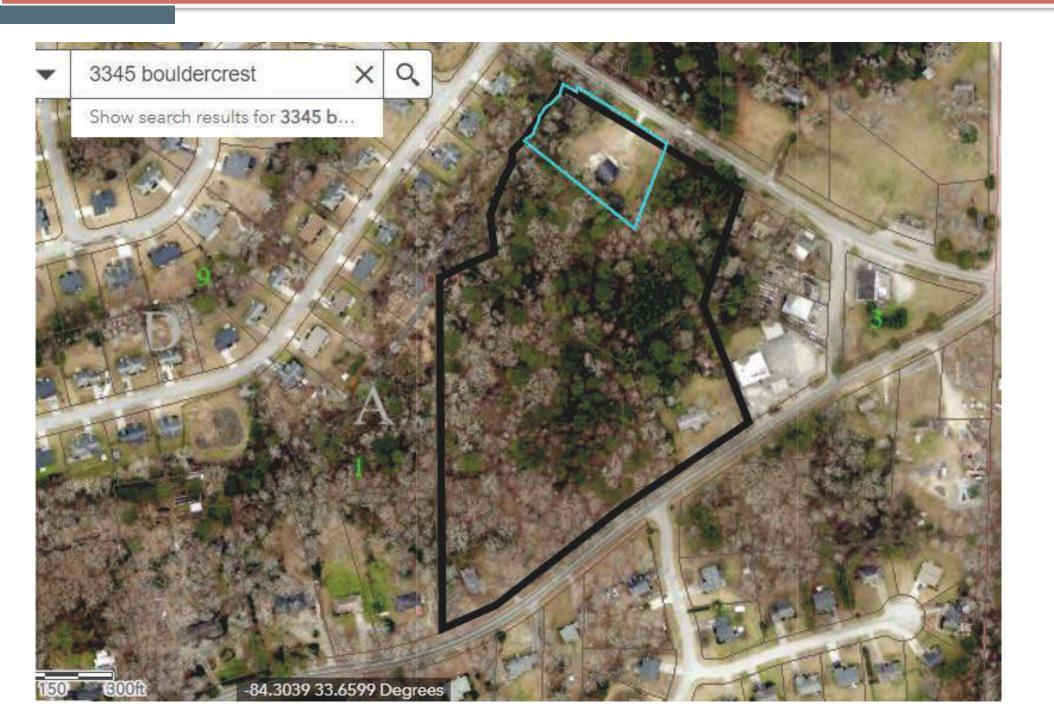


ZONING MAP





Aerial



Site Plan





Chief Executive Officer

DEPARTMENT OF PLANNING & SUSTAINABILITY

Director

Michael Thurmond Andrew A. Baker, AICP

REZONING APPLICATION CHECKLIST

Submit 4 printed, collated sets of the complete application (no staples, no binders) and a PDF version on a flash drive 1. Schedule a mandatory Pre-Application Conference with Planning & Sustainability staff by appointment. Obtain Pre-Application form (to be completed in pre-application meeting). Please call 404-371-2155 for appointment. 2. Hold a Pre-Submittal Community Meeting with surrounding neighborhood associations and residents. Provide documentation of the meeting (meeting notice and sign in sheets). Letter(s) from homeowners association(s) may also be provided. 3. Submit Application (Submit 4 printed, collated sets and a PDF version on a flash drive. Please assemble materials in the following order.) A. Application form with name and address of applicant and owner, and address of subject property; ____ B. Pre-submittal community meeting notice and sign-in sheet and other documentation of meeting, if any; _C. Letter of application and impact analysis 1. Letter of application identifying a) the proposed zoning classification, b) the reason for the rezoning or special use or modification request, c) the existing and proposed use of the property, d) detailed characteristics of the proposed use (e.g. floor area, height of building(s), number of units, mix of unit types, number of employees, manner and hours of operation), d)(optional) statement of conditions discussed with the neighborhood or community, if any. Impact analysis of the anticipated impact of the proposed use and rezoning on the surrounding properties in response to the standards and factors specified in Article 7.3 of the DeKalb County Zoning Ordinance, as attached. If a Major Modification, please include previously approved conditions and Board of Commissioner meeting minutes. **D.** Authorization Form, if applicant is not the owner. Must be signed by all owners of the subject property and notarized. Authorization must contain the mailing address and phone number of any applicant or agent who is authorized to represent the owner(s) of the subject property. Please include warranty deed, if property ownership is less than 2 years. **E. Campaign disclosure statement** (required by State law). F. Legal boundary survey of the subject property, (showing boundaries, structures, and improvements), prepared and sealed within the last year by a professional engineer or land surveyor registered in the State of Georgia. (If survey shows property on opposite sides of a public street right-of-way, file a separate application for each property.) G. Site Plan, printed to scale, folded, of any existing and or proposed development/redevelopment. For projects larger than 1 acre, site plan should be at least 1:50 scale. The site plan must include the following: a. complete boundaries of subject property; __ b. dimensioned access points and vehicular circulation drives; c. location of all existing and proposed buildings, structures, setbacks and parking; d. location of 100 year floodplain and any streams; ____ e. notation of the total acreage or square footage of the subject property; f. landscaping, tree removal and replacement, buffer(s); and g. site plan notes of building square footages, heights, density calculations, lot coverage of impervious surfaces, parking ratios, open space calculations, and other applicable district standards. H. Reduced Site Plan, reduced to 8.5" x 11". __ I. Written Legal Description of metes and bounds of the subject property (can be printed on site plan or survey). J. Building Form Information. Elevation (line drawing or rendering), or details of proposed materials, in compliance with Article 5 of the Zoning Ordinance.

INCOMPLETE APPLICATIONS WILL NOT BE ACCEPTED

K. Completed, signed Pre-application Form (Provided at pre-application meeting.)



Rezoning Application to Amend the Official Zoning Map of DeKalb County, Georgia

| Date Received: | Application No: |
|--|---|
| Applicant Name: KBD Development c/o Battle | e Law P.C. |
| | |
| Applicant E-Mail Address: mlb@battlelawpc.c | om |
| Applicant Mailing Address: 3562 Habersham a | t Northlake Tucker, Building J, Suite 100 , Georgia 30084 |
| Applicant Daytime Phone: 404-601-7616 ex.8 | Fax: N/A |
| Owner Name: Bouldercrest Holdings LLC | |
| If more than o | one owner, attach list of owners. |
| Owner Mailing Address: P.O Box 20465 Atlan | ta , GA 30325 |
| Owner Daytime Phone: | |
| | |
| Address of Subject Property: * Please see at | tached |
| Parcel ID#: | |
| Acreage: | Commission District: |
| Present Zoning District(s): | |
| Proposed Zoning District: | |
| Present Land Use Designation: | |
| Proposed Land Use Designation (if applicable): | |

Subject Properties:

3345 Bouldercrest Road, Dekalb County GA, 30294

Acreage- 1.15 acres

Parcel #-15 021 01 010

Land Lot- 21

Block-1

Parcel- 10

Commission District- 3

Current Zoning- C-1

Proposed Zoning- RSM

2098 Cedar Grove Road Conley, GA 30288

Acreage-5.57 acres

Parcel #- 15 021 01 016

Land Lot-21

Block-1

Commission District-3

Current Zoning- R-100

Proposed Zoning-RSM



3562 Habersham at Northlake, Bldg. J, Ste 100 Tucker, Georgia 30084

Zoom Instructions:

Go to https://otago.zoom.us/join and Enter the Meeting ID that you have been provided with in the appropriate field and click "Join". To join by phone, please dial (646) 558-8656. If you are unable to attend or would like to learn more about the proposed project, please call our office at the number below.

We encourage you to come out and participate!

For More Information Contact Jordan Battle at: Phone: 404-601-7616 ext. 8 Fax: 404-745-0045 Email: jnb@battlelawpc.com COMMUNITY MEETING TO DISCUSS SPECIAL LAND USE APPLICATION TO ALLOW FOR THE DEVELOPMENT OF FEE SIMPLE SINGLE FAMILY ATTACHED TOWNHOMES

Project Title: 2098 Cedar Grove Road

When: March 1st, 2023

Time: 6:00 PM Eastern (US and Canada)

Register in advance for this meeting:

https://otago.zoom.us/join

Meeting ID: 822 5867 1251

Password: 313760

PROPOSED LOCATION(S): 2098 & 2124 CEDAR GROVE ROAD AND 3345 BOULDER-CREST ROAD FREDRIKSEN STEVE J JR 9300 SE 157TH PL BOULDERCREST HOLDINGS LLC P O BOX 20465

JORDON TWILLA J 2004 CEDAR GROVE RD CEDAR GROVE INVESTMENT HOLDING LLC 1833 LAWRENCEVILLE HWY **TATUM YVONNE** 3306 BOULDERCREST RD SHAW MARY ANN 303 TRAIL SPRINGS CT FORTE SHANNON M 4165 OLD HOUSE DR **BOLDEN CAMILLE KUULEI** 4185 OLD HOUSE DR JOY JUANITA T EST PERS REP AND HEIRS 325 CHESTNUT RD **CARTER LINDA JOYCE** 4150 OLD HOUSE DR **JONES SHUPIER** 2144 SILVA DR

RNTR 2 LLC 3495 PIEDMONT RD NE BLDG/STE 11/300 PFIN II F LLC 6300 POWERS FERRY RD STE 600 142

SMITH CHERRY L

BOOKMAN KEVIN PAUL

REAMS VERLINDA N

ROBINSON SAMUEL

MITCHELL TIFFANY C

GREEN SUSIE M

DENT ELLIE GLENN

2136 SILVA WAY

4050 SMITHFIELD TRL

4066 SMITHFIELD TRL

1991 SMITHFIELD AVE

5672 REYNARD TRL

3993 SMITHFIELD LN

3435 BOULDERCREST RD

JOHNSON DARRYL PO BOX 144

DOMAIN INVESTMENTS LLC 950 EAGLES LANDING PKWY STE 487

AKG FUTURE INVESTMENT INC 562 CASCADE DR DRB GROUP GEORGIA LLC 160 WHITNEY ST

BURRELL EARL GORDON 2107 CEDAR GROVE RD

DOWORG NETWORKS LLC
WEST ADRIANE
2150 SILVA DR
FLOWERS RICKEY
4184 OLD HOUSE DR
CARSON MARTY D
2134 SILVA CT

WILLIAMS NAAMA ROZIANE

INGS JEROME F

NEXPOINT SFR SPE 3 LLC 8615 CLIFF CAMERON DR STE 200

2133 SILVA CT

4221 OLD HOUSE DR

GIDDENS DAMIYON 4058 SMITHFIELD TRL **THOMAS LARRY** 4048 SMITHFIELD LN **GILL STEPHEN B** 4077 SMITHFIELD LN **HOLNESS HA WON SHIN** 1983 SMITHFIELD AVE FLETCHER JOHN W 4069 SMITHFIELD LN 4054 CEDAR GROVE PL LOPEZ LIDIA ILLESCAS HARRIS ROBERT 3451 BOULDERCREST RD WRIGHT ALEXIS 2036 CEDAR GROVE RD 2020 CEDAR GROVE RD LEE NAN-HSIUNG **HOLLAND BOBBY D** 1992 SMITHFIELD AVE **ERVIN MICHAEL LANCE** 1966 SMITHFIELD AVE LYONS ILINA 2085 CEDAR GROVE RD **ROBBINS JAMES** 2097 CEDAR GROVE RD WATTERS LINZY 4195 OLD HOUSE DR

SAFARI ONE ASSET COMPANY LLC 5001 PLAZA ON THE LAKE STE 200

SMITH SAMUEL D 2132 SILVA DR ELLIS THOMAS JR 2152 SILVA CT SMITH TREASA L 2151 SILVA CT

JACKSON DONNIE T 4000 SMITHFIELD LN
TYNER MARLON D 4083 SMITHFIELD TRL
HENDRIX GRADY L 4064 SMITHFIELD LN

MILE HIGH BORROWER 1 VALUE LLC PO BOX 4090

CARTER REBECCA 1959 SMITHFIELD AVE TRUSTEES OF CEDAR GROVE UNITED 3430 BOULDERCREST RD NICHOLSON DERRICK T 4060 CEDAR GROVE PL

THOMAS EDWARD L P.O. BOX 963
BOULDERCREST HOLDINGS LLC P O BOX 20465

CARHUAMACA MARIO HINOSTROZA 2008 SMITHFIELD AVE TATUM YVONNE 3306 BOULDERCREST RD

GEORGIA CUMBERLAND ASSOCITION OF P.O. BOX 12000
FREEMAN ERIK 4175 OLD HOUSE DR

SIMMONS ELLIS 4698 TARA WOODS WAY

TIGER REVOCABLE TRUST 2137 SILVA DR
BEMBRY LINDA V 2124 SILVA CT
SHACK DARRELL 2147 SILVA CT

HOLLAND MARK 4042 SMITHFIELD TRL **GROSS DAVETA** 4056 SMITHFIELD LN RESICAP GEORGIA OWNER II LLC 3630 PEACHTREE RD NE ANDREWS ANGELA A 4001 SMITHFIELD LN JEWELL CLARA J 4047 SMITHFIELD LN TRUSTEES OF CEDAR GROVE UNITED 3420 BOULDERCREST RD JACKSON TERRY A 4018 CEDAR GROVE PL RS RENTAL II LLC 31 HUDSON YARDS PARKS ROBYN 1982 SMITHFIELD AVE SINCLAIR DAVID A JR 1974 SMITHFIELD AVE AKG FUTURE INVESTMENT INC 562 CASCADE DR

BLACK JAMES H

2065 CEDAR GROVE RD

DRB GROUP GEORGIA LLC

TURNER DONNA U

4205 OLD HOUSE DR

HAMILTON BRITTNEY N

FISHER FELICIA

4160 OLD HOUSE DR

BAILEY MAURICE 2138 SILVA DR
DANIELS APRIL 2140 SILVA CT

BAF 3 LLC 5001 PLAZA ON THE LK STE 200

LOVE STACEY M 4075 SMITHFIELD TRL
A TO Z MANAGEMENT LLC P O BOX 370189

JORDAN SHANNA D 1967 SMITHFIELD AVE
HANDS OF FAITH DELIVERANCE CENTER 8512 N POND DR

TRUSTEES OF CEDAR GROVE UNITED 3430 BOULDERCREST RD SMITH JEANINE S 3431 BOULDERCREST RD CARPENTER ERIC W 4034 CEDAR GROVE PL

PROGRESS RESIDENTIAL BORROWER 18 LLC POBOX 4090

FRAZIER BELINDA 2000 SMITHFIELD AVE

OLYMPUS BORROWER 1 LLC P O BOX 4090
AKG FUTURE INVESTMENT INC 562 CASCADE DR
CJ SCHMIDT HOLDINGS LLC 2639 BRICKELL SQ

DRB GROUP GEORGIA LLC 2099 GAITHER RD STE 600

DRB GROUP GEORGIA LLC

CURRIE ANTHONY W

2110 SILVA CT

MERCHARLES CARLO

TRUE NORTH PROPERTY OWNER B LLC

PO BOX 4090

SILVA COURT LLC 100 GLENDALOUGH CT D2
FIFE JOHN ERIC 4044 SMITHFIELD LN
PORTRESS ANTHONY 4052 SMITHFIELD LN

WILSON JEFFREY 1445 WOODMONT LN # 4403

SMITHFIELD LLC 200 MISTLETOE RD
SENIOR LEORA M 2171 BARBARA LN
BOULDERCREST HOLDINGS LLC P O BOX 20465

REINIER GOMEZ

USHER DWIGHT ANTOINE

TAH 2017 1 BORROWER LLC

WARKA INVESTMENTS LLC

3375 BOULDERCREST RD

2058 SMITHFIELD AVE

1508 BROOKHOLLOW DR

3619 WALNUT CREEK WAY

AKG FUTURE INVESTMENT INC

BUILDERS PROFESSIONAL GROUP LLC

MULLEN JIMMIE J

PO BOX 563

FERGUSON ERICA S

BELL WILLIE FRANK JR

BOOKER MARILYN V

COX MEOCHE

NOLTON LAYONDRA EVONNE

562 CASCADE DR

160 WHITNEY ST

PO BOX 563

2131 SILVA DR

2117 SILVA DR

2121 SILVA CT

2128 SILVA WAY

NOLTON LAYONDRA EVONNE 4088 SMITHFIELD TRL **HUTCHERSON CAROL E** 4036 SMITHFIELD LN **BRUNSON JACKSON SHELIA** 2023 SMITHFIELD AVE WHITE CEOLA R 2007 SMITHFIELD AVE 4009 SMITHFIELD LN KING KEONKA M JOHNSON DONNA 4025 SMITHFIELD LN BANKS DEXTER B 4035 SMITHFIELD LN **ROYAL GRAHAM** 4008 CEDAR GROVE PL **RUCKER RICKY** 2170 BARBARA LN OMODELE AYODELE A 4203 CLARK ST FREDRIKSEN STEPHEN J JR 9300 SE 157TH PL **MEADOWS DAVID** 2048 SMITHFIELD AVE

MIMS CELESTE RENEE

AXOM ENTERPRISES LLC

PO BOX 433

THOMAS EDWARD L

P.O. BOX 963

NALL EZELL

2125 SILVA DR

HARRIS BROWN CYDRENA YVONNE

HARKNESS TRACY

2109 SILVA CT

CUNEGIN DONALD 2116 SILVA WAY
BESEBEDA LLC 950 EAGLES LANDING PKWY # 487

OWENS ELENTEE
TAH MS 2 BORROWER LLC
CERRIO DONNA
THOMAS KERON O
WILLIAMS GLORIA
FKH SFR PROPCO B HLD LP

4028 SMITHFIELD LN 1508 BROOKHOLLOW DR 2015 SMITHFIELD AVE 4017 SMITHFIELD LN 4029 SMITHFIELD LN 1850 PARKWAY PL STE 900 SUMMERFIELD FL 34491

ATLANTA GA 30325

CONLEY GA 30288

DECATUR GA 30033

ELLENWOOD GA 30294

MCDONOUGH GA 30253

CONLEY GA 30288

CONLEY GA 30288

COVINGTON GA 30016

CONLEY GA 30288

CONLEY GA 30288

ATLANTA GA 30305

ATLANTA GA 30339

CONLEY GA 30288

ELLENWOOD GA 30294

ELLENWOOD GA 30294

ELLENWOOD GA 30294

LITHONIA GA 30038

ELLENWOOD GA 30294

CONLEY GA 30288

CONLEY GA 30288

STOCKBRIDGE GA 30281

LILBURN GA 30047

FAYETTEVILLE GA 30214

ATLANTA GA 30310

LITHONIA GA 30038

CONLEY GA 30288

CONLEY GA 30288

CONLEY GA 30288

CONLEY GA 30288

CHARLOTTE NC 28269

ELLENWOOD GA 30294

CONLEY GA 30288

CONLEY GA 30280

CONLEY GA 30288

ELLENWOOD GA 30294

ELLENWOOD GA 30294

CONLEY GA 30288

CONLEY GA 30288

CONLEY GA 30288

CONLEY GA 30288

AUSTIN TX 78746

CONLEY GA 30288

CONLEY GA 30288

CONLEY GA 30288

ELLENWOOD GA 30294

ELLENWOOD GA 30294

ELLENWOOD GA 30294

SCOTTSDALE AZ 85261

ELLENWOOD GA 30294

CONLEY GA 30288

ELLENWOOD GA 30294

REX GA 30273

ATLANTA GA 30325

ELLENWOOD GA 30294

ELLENWOOD GA 30294

CALHOUN GA 30703

CONLEY GA 30288

ELLENWOOD GA 30294

CONLEY GA 30288

CONLEY GA 30288

CONLEY GA 30288

ELLENWOOD GA 30294

ELLENWOOD GA 30294

ATLANTA GA 30326

ELLENWOOD GA 30294

ELLENWOOD GA 30294

CONLEY GA 30288

ELLENWOOD GA 30294

NEW YORK NY 10001

ELLENWOOD GA 30294

ELLENWOOD GA 30294

LILBURN GA 30047

CONLEY GA 30288

ROCKVILLE MD 20850

CONLEY GA 30288

AUSTIN TX 78746

ELLENWOOD GA 30294

DECATUR GA 30037

ELLENWOOD GA 30294

RIVERDALE GA 30274

CONLEY GA 30288

CONLEY GA 30288

ELLENWOOD GA 30294

SCOTTSDALE AZ 85261

ELLENWOOD GA 30294

SCOTTSDALE AZ 85261

LILBURN GA 30047

ATLANTA GA 30341

ROCKVILLE MD 20850

FAYETTEVILLE GA 30214

CONLEY GA 30288

CONLEY GA 30288

SCOTTSDALE AZ 85261

TYRONE GA 30290

ELLENWOOD GA 30294

ELLENWOOD GA 30294

ATLANTA GA 30318

LOS GATOS CA 95032

ELLENWOOD GA 30294

ATLANTA GA 30325

ELLENWOOD GA 30294

ELLENWOOD GA 30294

SANTA ANA CA 92705

LITHONIA GA 30038

LILBURN GA 30047

FAYETTEVILLE GA 30214

STOCKBRIDGE GA 30281

CONLEY GA 30288

CONLEY GA 30288

CUMMING GA 30028

CONLEY GA 30288

ELLENWOOD GA 30294

ELLENWOOD GA 30294

ELLENWOOD GA 30294

ELLENWOOD GA 30294

ELLENWOOD GA 30294

ELLENWOOD GA 30294

ELLENWOOD GA 30294 ELLENWOOD GA 30294

ELLENWOOD GA 30294

CONLEY GA 30288

SUMMERFIELD FL 34491

ELLENWOOD GA 30294

ELLENWOOD GA 30294

LITHONIA GA 30058

REX GA 30273

CONLEY GA 30288

CONLEY GA 30288

CONLEY GA 30288

CONLEY GA 30288

STOCKBRIDGE GA 30281

ELLENWOOD GA 30294 SANTA ANA CA 92705 ELLENWOOD GA 30294 ELLENWOOD GA 30294 ELLENWOOD GA 30294 MARIETTA GA 30067 First Name Last Name Email

AW alexis.wright@outlook.com
Verlinda Reams verlinda.reams@yahoo.com
R rmariephotos@gmail.com
Delois Robinson Delois10@yahoo.com

Calvin cmcholdingsandinvestments@gmail.com

Mj Tatum melissa30312@gmail.com
Chad Lambeth clambeth@pec.plus
Michele Battle mlb@battlelawpc.com
Chris Davis chris.davis294@gmail.com
Mya king Myacking@Gmail.com
Brandon Woods Brandon@edgelineatl.com

2124 Cedar Grove Road Conley, GA 30288

Acreage-5.50 acres

Parcel #-15 021 01 015

Land Lot-21

Block -1

Commission District-3

Current Zoning- R-100

Proposed Zoning-RSM

2124 Cedar Grove Road Conley, GA 30288

Acreage-5.50 acres

Parcel #-15 021 01 015

Land Lot-21

Block -1

Commission District-3

Current Rezoning- R-100

Proposed Zoning-RSM



STATEMENT OF INTENT

and

Other Material Required by
DeKalb County Zoning Ordinance
For
A Rezoning from R-100 and C-1 to RSM and a Special Land Use Permit
To Allow Townhomes

of

KBD DEVELOPMENT c/o Battle Law, P.C.

for

+/-12.22 Acres of Land

Being 3345 Bouldercrest Road, and 2098, 2124 Cedar Grove Road DeKalb County, Georgia and Parcel Nos. 15 021 01 016, 15 021 01 015, 15 021 01 010

Submitted for Applicant by:

Michèle L. Battle, Esq.
Battle Law, P.C.
Habersham at Northlake, Building J, Suite 100
Tucker, Georgia 300384
(404) 601-7616 Phone
(404) 745-0045 Facsimile
mlb@battlelawpc.com



I. LETTER OF INTENT

KBD Development (the "Applicant") is seeking to develop on +/- 12.22 acres of land being Tax Parcel No. 15 021 01 016, 15 021 01 015, 15 021 01 010 having frontage on 3345 Bouldercrest Road, and 2098, 2124 Cedar Grove Road (the "Subject Property") with 94 single family attached townhomes on private right of way. The Applicant is seeking a Rezoning from R-100 and C-1 to RSM and a Special Land Use Permit of the Subject Property.

This document serves as a statement of intent, analysis of the criteria under the DeKalb County Zoning Ordinance and contains notice of constitutional allegations as a reservation of the Applicant's rights.

II. REZONING CRITERIA

A. Whether the zoning proposal is in conformity with the policy and intent of the comprehensive plan;

The zoning proposal is in conformity with the policy and intent of the comprehensive plan. The future land use map shows that the Subject Property has Suburban and Neighborhood Commercial future land use designations. Both future land use designations permit the RSM zoning district, which in turn permits the single family attached townhomes. Therefore, the zoning proposal is in conformity with the policy and intent of the comprehensive plan.

B. Whether the zoning proposal will permit a use that is suitable in view of the use and development of adjacent and nearby property or properties;

The zoning proposal will permit a use that is suitable in view of the use and development of adjacent and nearby property or properties. The Subject Property is near the corner of Bouldercrest Road and Cedar Grove Road where a significant commercial node exists. The zoning proposal would allow for a transition from that commercial node into the less intense residential uses that abut the Subject Property. A transition from the commercial node to less intense residential by way of a moderately intense residential use is a common practice that helps to support the nearby businesses with additional rooftops and protect the less intense, single-family detached homes from commercial encroachment. In fact, this zoning proposal would remedy this very issue. One parcel that is part of the zoning proposal is zoned C-1 and being used as a motorcycle bar. This parcel immediately abuts property zoned R-100 that is being used for a single-family detached home. The zoning proposal would remove the motorcycle bar and buffer the existing residential subdivision from the proposed townhomes. This, in turn, would provide much needed protection for the single family homes from the existing commercial and the proposed townhomes. Therefore, the zoning proposal will permit a use that is suitable in view of the use and development of adjacent and nearby property or properties.

C. Whether the property to be affected by the zoning proposal has a reasonable economic use as currently zoned;



The Subject Property does not have a reasonable economic use as currently zoned.

D. Whether the zoning proposal will adversely affect the existing use or usability of adjacent or nearby property or properties;

The zoning proposal will not adversely affect the existing use or usability of adjacent or nearby property or properties. The zoning proposal will only affect those properties included in the application. The commercial properties to the east will not be adversely affected by the townhomes. In fact, they might benefit from the additional customers that can take advantage of the nearby businesses. The single-family detached homes to the west and northwest will not be adversely affected as there will be a significant buffer between the townhomes and the existing single-family detached homes. Therefore, the zoning proposal will not adversely affect the existing use or usability of adjacent or nearby properties.

E. Whether there are other existing or changing conditions affecting the use and development of the property which give supporting grounds for either approval or disapproval of the zoning proposal;

The Applicant is not aware of other existing or changing conditions affecting the use and development of the Subject Property which give supporting grounds for either approval or disapproval of the zoning proposal.

F. Whether the zoning proposal will adversely affect historic buildings, sites, districts, or archaeological resources;

The zoning proposal will not adversely affect historic buildings, sites, districts, or archaeological resources. One parcel that is part of the zoning proposal lies within the Soapstone Historic Overlay District. The Applicant will complete all due diligence required by the County to ensure that no sensitive historic artifacts are on the Subject Property. If there are, then the Applicant will satisfy all County requirements to protect those assets. Therefore, the zoning proposal will not adversely affect historic buildings, sites, districts, or archaeological resources.

G. Whether the zoning proposal will result in a use which will or could cause an excessive or burdensome use of existing streets, transportation facilities, utilities, or schools; and

The zoning proposal will not result in a use which will or could cause an excessive or burdensome use of existing streets, transportation facilities, utilities, or schools. The zoning proposal is for 94 single-family attached townhomes. So, any traffic impact will be low. Thus, there will not be an excessive or burdensome use of existing streets. Additionally, there are two bus stops nearby for residents to take advantage of. However, with the number of units proposed, there will not be an excessive or burdensome use of transportation facilities. Lastly, there will not be an excessive or burdensome use of schools.

H. Whether the zoning proposal adversely impacts the environment or surrounding natural resources.



The zoning proposal will not adversely impact the environment or surrounding natural resources. The zoning proposal will result in some trees being cut down, but any development would require the same. While there is a stream that runs along the northwest portion of the property, along with some flood plain, the development will stay away from that area. The stream will be protected by following the County's code for streams and stream buffers. Therefore, the zoning proposal will not adversely impact the environment or surrounding natural resources.

III. SPECIAL LAND USE PERMIT CRITERIA

A. Adequacy of the size of the site for use contemplated and whether or not adequate land area is available for the proposed use including provision of all required yards, open space, off-street parking, and all other applicable requirements of the zoning district in which the use is proposed to be located;

The size of the site is adequate for the proposed use. The zoning proposal will satisfy all County requirements for yards, open space, off-street parking, and all other applicable requirements of the RSM zoning district.

B. Compatibility of the proposed use with adjacent properties and land uses and with other properties and land uses in the district, and whether the proposed use will create adverse impacts upon any adjoining land use by reason of traffic volume/congestion, noise, smoke, odor, dust, or vibration generated by the proposed use;

The zoning proposal will permit a use that is compatible with adjacent and nearby property or properties and the zoning proposal will not create an adverse impact on any adjoining land use by reason of traffic volume/congestion, noise, smoke, odor, dust, or vibration. The Subject Property is near the corner of Bouldercrest Road and Cedar Grove Road where a significant commercial node exists. The zoning proposal would allow for a transition from that commercial node into the less intense residential uses that abut the Subject Property. A transition from the commercial node to less intense residential by way of a moderately intense residential use is a common practice that helps to support the nearby businesses with additional rooftops and protect the less intense, single-family detached homes from commercial encroachment. In fact, this zoning proposal would remedy this very issue. One parcel that is part of the zoning proposal is zoned C-1 and being used as a motorcycle bar. This parcel immediately abuts property zoned R-100 that is being used for a single-family detached home. The zoning proposal would remove the motorcycle bar and buffer the existing residential subdivision from the proposed townhomes. This, in turn, would provide much needed protection for the single family homes from the existing commercial and the proposed townhomes. Therefore, The zoning proposal will permit a use that is compatible with adjacent and nearby property or properties.

Additionally, the zoning proposal will not adversely affect the existing use or usability of adjacent or nearby property or properties. The zoning proposal will have some, but a minimal, impact on traffic, and will not create any odor, dust, vibration, or any other issues that could adversely impact the surrounding properties.



Therefore, the zoning proposal will permit a use that is compatible with adjacent and nearby property or properties and the zoning proposal will not create an adverse impact on any adjoining land use by reason of traffic volume/congestion, noise, smoke, odor, dust, or vibration.

C. Adequacy of public services, public facilities, and utilities to serve the use contemplated;

There are adequate public services, facilities, and utilities to serve the contemplated use.

D. Adequacy of the public street on which the use is proposed to be located and whether or not there is sufficient traffic carrying capacity for the use proposed so as not to unduly increase traffic and create congestion in the area;

The public street on which the use is proposed to be located is adequate and there is sufficient traffic carrying capacity for the use proposed. The Subject Property fronts on two arterial streets. Bouldercrest Road is classified as a Major Arterial, while Cedar Grove Road is classified as a Minor Arterial. Thus, there is plenty of carrying capacity on the abutting roadways.

E. Adequacy of ingress and egress to the subject property and to all proposed buildings, structures, and uses thereon, with particular reference to pedestrian and automotive safety and convenience, traffic flow and control, and access in the event of fire or other emergency.

There is adequate ingress and egress to the subject property and to all proposed buildings, structures, and uses thereon. There are two points of ingress/egress to the Subject Property. One point is off Bouldercrest Road and the other is off Cedar Grove Road. The Subject Property is laid out to allow the flow of traffic through the proposed community so that residents can enter or exit from either ingress/egress point.

F. Whether or not the proposed use will create adverse impacts upon any adjoining land use by reason of the hours of operation of the proposed use;

The proposed use will not create adverse impacts upon any adjoining land use by reason of the hours of operation of the proposed use. The proposed use is residential whereas the surrounding properties are either residential or commercial. The proposed residential use will not have any "hours of operation." Therefore, the proposed use will not create adverse impacts upon any adjoining land use by reason of the hours of operation.

G. Whether or not the proposed use will create adverse impacts upon any adjoining land use by reason of the manner of operation of the proposed use;

The proposed use will not create adverse impacts upon any adjoining land use by reason of the manner of operation of the proposed use. The use is residential. The property owners will use the land merely for residential purposes.

H. Whether or not the proposed use is consistent with, advances, conflicts, or detracts from the policies of the Comprehensive Plan;



The proposed use is consistent with and advances the policies of the Comprehensive Plan. The future land use map shows that the Subject Property has Suburban and Neighborhood Commercial future land use designations. Both future land use designations permit the RSM zoning district, which in turn permits the single family attached townhomes.

Additionally, the zoning proposal reserves space for public pocket parks. This serves to create a open green space for the community to enjoy.

I. Whether or not there is adequate provision of refuse and service areas;

There is adequate provision of refuse and service areas.

J. Whether the length of time for which the special land use permit is granted should be limited in duration:

The length of time for which the special land use permit is granted should not be limited in duration. The Applicant intends to develop this site for property owners to purchase homes. If the Special Land Use Permit were to expire, the property would suddenly become non-conforming and the property owners would bear that burden at no fault of their own.

K. Whether or not the size, scale and massing of proposed buildings are appropriate in relation to the size of the subject property and in relation to the size, scale and massing of the adjacent and nearby lots and buildings;

The size, scale, and massing of proposed buildings is appropriate in relation to the size of the Subject Property and in relation to the size, scale, and massing of the adjacent and nearby lots and buildings.

L. Whether the proposed plan will adversely affect historic buildings, sites, districts, or archaeological resources;

The zoning proposal will not adversely affect historic buildings, sites, districts, or archaeological resources. One parcel that is part of the zoning proposal lies within the Soapstone Historic Overlay District. The Applicant will complete all due diligence required by the County to ensure that no sensitive historic artifacts are on the Subject Property. If there are, then the Applicant will satisfy all County requirements to protect those assets. Therefore, the zoning proposal will not adversely affect historic buildings, sites, districts, or archaeological resources.

M. Whether the proposed use satisfies the requirements contained within the Supplemental Regulations for such special land use permit.

The proposed use satisfies the requirements contained within the Supplemental Regulations for such special land use permit.



N. Whether the proposed use would be consistent with the needs of the neighborhood or of the community as a whole, as expressed and evidenced during the review process.

The proposed use is consistent with the needs of the neighborhood or the community as a whole. The zoning proposal will allow for additional consumers to frequent the nearby businesses, it will provide a public pocket park for the community to enjoy, and the zoning proposal will provide for additional housing to combat the ongoing housing crisis.

IV. CONCLUSION

For the foregoing reasons, the Applicant hereby requests that the applications for a Rezoning from R-100 and C-1 to RSM and Special Land Use Permit be approved. The Applicant welcomes any questions and feedback from the planning staff.

V. NOTICE OF CONSTITUTIONAL ALLEGATIONS AND PRESERVATION OF CONTITUTIONAL RIGHTS

The portions of the DeKalb County Zoning Ordinance, facially and as applied to the Subject Property, which restrict or classify or may restrict or classify the Subject Property so as to prohibit its development as proposed by the Applicant are or would be unconstitutional in that they would destroy the Applicant's property rights without first paying fair, adequate and just compensation for such rights, in violation of the Fifth Amendment and Fourteenth Amendment of the Constitution of the United States and Article I, Section I, Paragraph I of the Constitution of the State of Georgia of 1983, Article I, Section III, Paragraph I of the Constitution of the State of Georgia of 1983, and would be in violation of the Commerce Clause, Article I, Section 8, Clause 3 of the Constitution of the United States.

The application of the DeKalb County Zoning Ordinance to the Subject Property which restricts its use to any classification other than that proposed by the Applicant is unconstitutional, illegal, null and void, constituting a taking of Applicant's Property in violation of the Just Compensation Clause of the Fifth Amendment to the Constitution of the United States, Article I, Section I, Paragraph I, and Article I, Section III, Paragraph I of the Constitution of the State of Georgia of 1983, and the Equal Protection and Due Process Clauses of the Fourteenth Amendment to the Constitution of the United States denying the Applicant an economically viable use of its land while not substantially advancing legitimate state interests.

A denial of this Application would constitute an arbitrary irrational abuse of discretion and unreasonable use of the zoning power because they bear no substantial relationship to the public health, safety, morality or general welfare of the public and substantially harm the Applicant in violation of the due process and equal protection rights guaranteed by the Fifth Amendment and Fourteenth Amendment of the Constitution of the United States, and Article I, Section I, Paragraph I and Article I, Section III, Paragraph 1 of the Constitution of the State of Georgia.

A refusal by the DeKalb County Board of Commissioners to amend the land use and/or rezone the Subject Property to the classification as requested by the Applicant would be unconstitutional and



discriminate in an arbitrary, capricious and unreasonable manner between the Applicant and owners of similarly situated property in violation of Article I, Section I, Paragraph II of the Constitution of the State of Georgia of 1983 and the Equal Protection Clause of the Fourteenth Amendment to the Constitution of the United States. Any Rezoning or Special Land Use Permit of the Property subject to conditions which are different from the conditions requested by the Applicant, to the extent such different conditions would have the effect of further restricting Applicant's utilization of the property, would also constitute an arbitrary, capricious and discriminatory act in zoning the Subject Property to an unconstitutional classification and would likewise violate each of the provisions of the State and Federal Constitutions set forth hereinabove.

A refusal to allow the land use amendment and/or Rezoning and Special Land Use Permit in questions would be unjustified from a fact-based standpoint and instead would result only from constituent opposition, which would be an unlawful delegation of authority in violation of Article IX, Section II, Paragraph IV of the Georgia Constitution.

A refusal to allow the land use amendment and/or Rezoning and Special Land Use Permit in question would be invalid inasmuch as it would be denied pursuant to an ordinance which is not in compliance with the Zoning Procedures Law, O.C.G.A Section 36-66/1 et seq., due to the manner in which the Ordinance as a whole and its map(s) have been adopted.

The existing land use designation and/or zoning classification on the Subject Property is unconstitutional as it applies to the Subject Property. This notice is being given to comply with the provisions of O.C.G.A. Section 36-11-1 to afford the County an opportunity to revise the Property to a constitutional classification. If action is not taken by the County to rectify this unconstitutional land use designation and/or zoning classification within a reasonable time, the Applicant is hereby placing the County on notice that it may elect to file a claim in the Superior Court of Fulton County demanding just and adequate compensation under Georgia law for the taking of the Subject Property, diminution of value of the Subject Property, attorney's fees and other damages arising out of the unlawful deprivation of the Applicant's property rights.

Michele L. Battle, Esq. Attorney for the Applicant



404.371.2155 (o) 404.371.4556 (f) DeKalbCountyGa.gov

178 Sams Street Decatur, GA 30030

DEPARTMENT OF PLANNING & SUSTAINABILITY

AUTHORIZATION

The property owner should complete this form or a similar signed and notarized form if the individual who will file the application with the County is not the property owner.

| A SEC 200 A SEAS SEC RECEIVED CONTRACT THE GREAT CONTRACTOR CONTRACTOR | , | opera, citinon | |
|--|---------------------------|----------------------------|--|
| Date: 03/08/2023 | | | |
| TO WHOM IT MAY CONCERN: | | | |
| (I) (WE) | | | |
| | Name of ov | vner(s) | |
| being (owner) (owners) of the authority to | subject property describe | ed below or attached herel | oy delegate |
| | Battle Law P.0 | C. | |
| According to the second | Name of Agent or | Representative | |
| to file an application on (my) (| our) behalf. | | |
| Notary Public | | Ch Ref. | LEAH LOVING NOTARY PUBLIC Douglas County State of Georgia My Comm Expires Aug. 15, 2026 |
| | | | 200 200 200 200 200 200 200 200 200 200 |
| Notary Public | | Owner | |
| Notary Public | | Owner | |
| Notary Public | | Owner | THE CONTROL BY THE CONTROL OF THE CO |



DISCLOSURE OF CAMPAIGN CONTRIBUTION

In accordance with the Conflict of Interest in Zoning Act, OCGA Chapter 36-67A, the following questions <u>must</u> be answered.

Have you, the applicant, made \$250.00 or more in campaign contribution to a local government official within two years immediately preceding the filling of this application?

| | | | 1 |
|-----|----|---|---|
| Yes | No | 1 | * |

If the answer is yes, you must file a disclosure report with the governing authority of DeKalb County showing:

- 1. The name and official position of the local government official to whom the campaign contribution was made.
- The dollar amount and description of each campaign contribution made during the two years immediately preceding the filing of this application and the date of each such contribution.

The disclosure must be filed within 10 days after the application is first filed and must be submitted to the C.E.O. <u>and</u> to the Board of Commissioners of DeKalb County, 1300 Commerce Drive, Decatur, GA 30030.

Notary

LEAH LOVING NOTARY PUBLIC Douglas County State of Georgia

My Comm. Expires Aug. 15, 2026

Expiration Date/ Seal

Signature of Applicant /Date

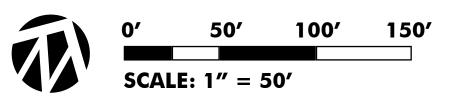
Check one: Owner Agent

^{*}Notary seal not needed if answer is "no".















| WHAT TO KNOW BEFORE YOU FILE YOUR APPLICATION |
|---|
| Pre-submittal Community Meeting:X Review Calendar Dates:X PC: _** BOC: |
| Letter of Intent:X Impact Analysis: _X Owner Authorization(s):X Campaign |
| Disclosure:X Zoning Conditions: _na Community Council Meeting:** Public |
| Notice, Signs:X Tree Survey, Conservation: Land Disturbance Permit (LDP): |
| X Sketch Plat:X Bldg. Permits:X Fire Inspection:X Business |
| License:X State License: Lighting Plan: Tent Permit: Submittal |
| Format: NO STAPLES, NO BINDERS PLEASE |
| |
| **Filing Deadline for complete application to be considered for May 2023 zoning cycle is March 2, 2023 |
| Last day to hold community meeting with 15 days notice to be considered for May 2023 cycle is March 1 |
| 2023. If there are more than 20 cases on May 2023 agenda cycle then case would be heard in July 2023. |
| |
| |
| |
| Review of Site Plan |
| |
| Density:X Density Bonuses:X Mix of Uses: Open Space:X |
| Density:X Density Bonuses:X Mix of Uses: Open Space:X Enhanced Open Space:X sidesX_ side corner rear |
| Density:X Density Bonuses:X Mix of Uses: Open Space:X Enhanced Open Space:X Setbacks: frontX sidesX side corner rear Lot Size: _X Frontage:X Street Widths:X_ Landscape Strips:X |
| Density:X Density Bonuses: _X Mix of Uses: Open Space:X Enhanced Open Space: _X Setbacks: front _X sides _X side corner rear Lot Size: _X Frontage:X Street Widths:X_ Landscape Strips: _X Buffers: _X_ Parking Lot Landscaping: _X_ Parking - Auto: _X_ Parking - Bicycle: |
| Density:X Density Bonuses:X Mix of Uses: Open Space:X Enhanced Open Space:X Setbacks: frontX sidesX side corner rear Lot Size:X Frontage:X Street Widths:X Landscape Strips:X Buffers:X Parking Lot Landscaping:X Parking - Auto:X Parking - Bicycle: X Screening:X Streetscapes:X Sidewalks:X Fencing/Walls: |
| Density:X Density Bonuses: _X Mix of Uses: Open Space:X Enhanced Open Space: _X Setbacks: front _X sides _X side corner rear Lot Size: _X Frontage:X Street Widths:X_ Landscape Strips: _X Buffers: _X_ Parking Lot Landscaping: _X_ Parking - Auto: _X_ Parking - Bicycle:X_ Screening: _X_ Streetscapes: _X_ Sidewalks: _X_ Fencing/Walls: Bldg. Height: _X_ Bldg. Orientation: _X_ Bldg. Separation: Bldg. Materials: _X_ Roofs: |
| Density:X Density Bonuses:X Mix of Uses: Open Space:X Enhanced Open Space:X Setbacks: frontX sidesX side corner rear Lot Size:X Frontage:X Street Widths:X Landscape Strips:X Buffers:X Parking Lot Landscaping:X Parking - Auto:X Parking - Bicycle: X Screening:X Streetscapes:X Sidewalks:X Fencing/Walls: |
| Density:X Density Bonuses: _X Mix of Uses: Open Space:X Enhanced Open Space: _X Setbacks: front _X sides _X side corner rear Lot Size: _X Frontage: _X Street Widths: _X_ Landscape Strips: _X_ Buffers: _X Parking Lot Landscaping: _X Parking - Auto: _X Parking - Bicycle: X_ Screening: _X_ Streetscapes: _X_ Sidewalks: _X_ Fencing/Walls: _ Bldg. Height: _X_ Bldg. Orientation: _X_ Bldg. Separation: Bldg. Materials: _X_ Roofs: Fenestration: _X_ Façade Design: _X_ Garages: _X_ Pedestrian Plan: _X_ |



Comments: ___. The proposed single-family attached townhomes will require a Special Land Use Permit (SLUP) since properties fall within Tier 3 of the BOD and abuts residential zoning/Tier 5 of BOD. Because 3345 Bouldercrest is tied to a specific commercial land use via zoning conditions (lawn sales and repair per CZ 86187), a rezoning to RSM for all the properties in the application (if RSM is chosen as the desired zoning district) is also required in addition to the SLUP. The maximum base density will depend on the underlying zoning district chosen (for example, if RSM is chosen maximum base density is 4 units per acre). Anything above the base density of the underlying zoning district will require density bonuses as illustrated in Article 2 of the Zoning Ordinance. The maximum density allowed in Suburban character area is 8 units per acre with provision of density bonuses.

Applicant will need to show compliance with zoning ordinance and bouldercrest overlay district requirements including but not limited to building material requirements, maximum building height and transitional height plane requirements of zoning ordinance, parking, parking lot landscaping, street trees and sidewalks and landscape strip along Cedar Grove Rd and Bouldercrest Rd, and a transitional buffer where site abuts R-100 residential zoning. While not a zoning issue, there appears to be a stream on the northwest side of the property which could impact buildability due to required stream buffers and floodplain areas. Other requirements per Article 5 and Article 2 of the Zoning Ordinance. It appears that a portion of the properties fall within the Soapstone Historic District which has additional requirements. Please contact Historic Planner for more information.

Applicant will need to provide justification as to how the proposed RSM zoning district (if chosen) is compatible with the surrounding area.

| This only a preliminary review and is not a complete li | ist of zoning requirements, a final and complete |
|---|--|
| review will be done upon official submission of a SLUI | P & Rezone application and concept plan |
| | |
| | |
| | |
| Planner:_John Reid | Date_01/31/23 |

Filing Fees

\$400.00





SPECIAL LAND USE PERMIT

DEPARTMENT OF PLANNING & SUSTAINABILITY

OI, OD, OIT, NS, C1, C2, M, M2 \$750.00

LAND USE MAP AMENDMENT \$500.00



5/24/2023 VIA: EMAIL Z-23-1246390 and SLUP-23-1246391

ATTN: Brandon White (blwhite@dekalbcountyga.gov)

Current Planning Manager White:

On behalf of the Applicant for the proposed Rezoning and Special Land Use Permit applications for property located at 2098 and 2124 Cedar Grove Road, and 3345 Bouldercrest Road, being parcel numbers 15-021-01-010, 15-021-01-015, and 15-021-01-016 pertaining to petition numbers Z-23-1246390 and SLUP-23-1246391, I respectfully request to defer this application two cycles.

Prepared By:

Joshua Mahoney

For Battle Law, P.C.