

DeKalb County Department of Planning & Sustainability 178 Sams Street.

Decatur, GA 30030

(404) 371-2155 / www.dekalbcountyga.gov/planning

Planning Commission Hearing Date: March 5, 2024 Board of Commissioners Hearing Date: March 28, 2024

STAFF ANALYSIS

Case No.:	Z-23-1246804	Agenda #: 2024-0109		
Address:	2020 & 2030 Moreland Ave and 1022 & 1032 Hillcrest Drive	Commission District: 03 Super District: 06		
Parcel ID(s):	15-081-01-003, 15-081-01-004, 15-081-01-036, 15-081-01-006, 15-081-01-007			
Request:	A Special Land Use Permit (SLUP) for a self-storage (multi) facility in the C-2 (General Commercial) Zoning District.			
Property Owner(s):	Metro Capital Investment, LLC			
Applicant/Agent:	Brad Noble with Metro Capital Investment, LLC			
Acreage:	2.24 acres			
Existing Land Use:	Vacant Parcel			
Surrounding Properties:	North: M (Industrial) East: C-2, R-75 (Residential Medium Lot-75) South: C-2, R-75 West: City of Atlanta			
Comprehensive Plan:	LIND (Light Industrial), South Moreland LCI (Livable Centers Initiative)			
	Consistent	Inconsistent X		

Staff Recommendation: Denial.

The applicant, Brad Noble with Metro Capital Investment, LLC, is seeking a SLUP to acquire and combine five (5) parcels within the C-2 (General Commercial) Zoning District for the construction and operation of a two (2) story, self-storage (multi) facility.

The existing site(s) are undeveloped and partially wooded properties. While the proposal is not necessarily inconsistent with the C-2 Zoning District, the requirements of *Section 4.2.35 Self-Storage Supplemental Regulations* were updated in 2021 to restrict locations of self-storage (mini and multi) to M and M-2 industrial zoning districts or within C-2 or OD (Office-Distribution) zoning districts with an approved SLUP. The update was to ensure compatible development of future storage facilities both in design and land use. The subject site is in a LIND (Light Industrial) character area, as specified by the *2050 Unified Plan*, which calls for industrial uses that preserve the appeal of residential neighborhoods. The proposal may not meet the policies and strategies of the *2050 Unified Plan*. Additionally,

the parcels are located within the new *Southwest Tax Allocation District* (TAD) *5 Redevelopment Plan* which is set to stem growth and revitalization along this corridor.

The proposal appears inconsistent with 2050 Unified Plan. LIND character area suggests that such areas are suitable for industrial uses while preserving the appeal of nearby residential and commercial zones. The LIND character area also encourages the integration of appropriate light industrial uses, such as breweries, maker spaces, or live/work, into new mixed use and re-purposed development (Pg. 45). The applicant has updated the site plan (CP5 - enclosed) as of 3/11/24 to address site deficiencies. While the applicant has reduced the proposed area of the facility (111,300 square feet to 109,700 square feet) the proposed use could still disrupt the balance of the neighborhood and adjacent land uses. The proposed size and scale (basement with 2-stories, 109,700 square foot) of the building, still may cause adverse impacts on adjacent land uses and appear out of place. Adjacent to the subject site is Starlight Heights, a single-family neighborhood zoned R-75. Hillcrest Drive is a local residential street within Starlight Heights which faces the southern property line of the proposed facility. Additionally, Chestnut Hill Cemetery borders the northern property line. The building may impact the view from the cemetery for visitors and possibly cause the loss of potential unmarked graves during the shuffle of development. Instead, integrating appropriate LIND uses could act as a buffer between industrial and residential/commercial zones (Pg. 45). As outlined in the Southwest DeKalb TAD Redevelopment Plan, redevelopment projects along Moreland intend to transform light industrial/industrial sites into mixed-use residential areas, potentially adding 827 residential units and 15,000 square feet of retail space, addressing housing needs and revitalizing vacant properties (Pg. 25).

Given the relatively low pedestrian-oriented focus and large building mass of self-storage facilities, this proposal may not provide a need for, or protect the residential appeal of, the surrounding community. Moreover, it may conflict with the long-term planning goals outlined in the South Moreland LCI. The SLUP proposal appears inconsistent with the City of Atlanta & DeKalb County joint LCI Plan. The LCI Plan focuses on the area along Moreland Avenue, which straddles both DeKalb County and City of Atlanta jurisdictions. South of Moreland Plaza, parcels are currently zoned for industrial and general commercial manufacturing uses, housing, warehousing, truck sales and storage, and distribution facilities (Section 4, Pg.16). The plan advocates for future commercial development on the subject properties to adhere to Atlanta's Quality of Life zoning standards, promoting mixed-use buildings with street-oriented commercial spaces on the ground floor and residential units above (Section 5, Pg.19). The proposal, as described, does not adhere to these standards. The LCI encourages the revitalization of the Moreland Avenue corridor into more attractive and valuable commercial areas (Pg.16). Currently, there appears to be adequate provision of self-storage facilities in the surrounding area with two (2) self-storage facilities within one (1) mile of the site and several within a three to five (3-5) mile radius. As ongoing development in the vicinity continues, (including mixed-use projects, like the redevelopment of Moreland Plaza, less than a mile to the

north), the Corridor requires careful attention of oversaturation of self-storage facilities along the industrialized corridor and density management of vacant and/or underutilized parcels along Moreland Avenue, particularly those bordering single-family neighborhoods.

The proposal appears to meet the dimensional requirements of a C-2 zoning district (setbacks, lot coverage, open space, etc.). As of 3/11/24, the applicant has addressed the Self-Storage Supplemental Regulations within Section 4.2.35 (A-M) (see "Applicant Response to Comments"). Storage access for Customers with a key card is 6:00 AM-10:00 PM seven (7) days a week. The applicant has stated standard hours of operation are from 9:30 AM to 6:00 PM from Monday through Saturday, with no standard hours of operation on Sundays. The proposal met the requirement E1. (Transitional Buffers) set forth in 7.4.7 E. Self-storage facilities, the board of commissioners shall also consider each of the following criteria. However, E2 suggests similar architectural detailing to be in harmony with the surrounding community's character, which may require additional consideration. Furthermore, the application does not meet all SLUP criteria of Section 27-7.4.6 (A-N) specifically:

- B The compatibility with adjacent properties.
- F The proposed use will create adverse impacts upon adjoining land uses.
- H Consistency with the Comprehensive Plan (2050 Unified Plan).
- K Size and scale of the building.
- L Adversely affect historic buildings, sites, districts, or archaeological resources.
- M Proposed use satisfies the requirements contained within the Supplemental Regulations.
- N Proposed use is consistent with the needs of the neighborhood.

While the proposal is not necessarily inconsistent with the C-2 zoning district, a SLUP is required to determine compatibility of development of future storage facilities both in design and land use of adjacent properties. Additionally, the proposal does not enhance the policies and strategies of the 2050 Unified Plan, Southwest DeKalb TAD Redevelopment Plan, the South Moreland LCI, or meet all of the Supplemental Regulations and site requirements. Moreover, DeKalb County Land Development Division has requested information regarding stormwater runoff, control, and storage. See comments attached. Therefore, upon review of Sections 7.4.6. (B, F, H, K, L, M,) and 7.4.7 (E.2) of the Zoning Ordinance, staff recommends a denial.



Government Services Center 178 Sams Street Decatur, GA 30030 www.dekalbcountyga.gov/planning 404-371-2155 (o); 404-371-4556 (f)

Chief Executive Officer
Michael Thurmond

DEPARTMENT OF PLANNING & SUSTAINABILITY

Interim Director Cedric Hudson

ZONING COMMENTS FEBRUARY 2024

N1 & N2-3744 Redan Road- This section of Redan Road is classified as a local road. (The Planning Department may want to look into this because I believe it is a typo on the map.) With a local road: Minimum right of way dedication of 27.5 feet from centerline OR such that all required public infrastructure is within right of way, whichever greater. Requires 12 foot travel lane with curb and gutter, a 6 foot landscape strip (with at least 5 feet between the back of curb and the sidewalk), pedestrian scale street lights (Street Light Engineer: Herman Fowler at herman fowler@dekalncountyga.gov). All interior streets are required to be private streets. Be sure to watch the required separation of access points in Code Section 14-200 (6). This minimum spacing applies to access points on both sides of the road. Verify access point has stopping and intersection sight distances at time of permitting.

N3.2209 Lawrenceville Hwy. Add 5 foot sidewalks on White Blvd five feet from the back of curb along property frontage. Add pedestrian scale street lighting on all property frontages. (Street Light Engineer: Herman Fowler at herowler@dekalncountyga.gov) Verify property lines (property corner shown in the roadway). Dedicate right of way to 8 feet behind curb for sidewalk and street light installations.

N4. 6009 Memorial Drive. No comments

N5. 2020 & 2030 Moreland Ave. Moreland Ave is SR 42. Requires GDOT review and approval prior to permitting. Moreland Ave is a major arterial. Requires a right of way dedication of 50 feet from centerline OR such that all public infrastructure is within the State/County right of way, whichever greater. Requires a 10 foot landscape strip (with 5 feet of the landscape strip between the back of the sidewalk and the curb), a 10 foot multiuse path, and pedestrian scale lighting. (Street Light Engineer: Herman Fowler at hefowler@dekalncountyga.gov) Only one access point will be allowed on Hillcrest Drive. Be sure to consult with DeKalb County Code Section 14-200 (6) for minimum driveway spacing. This applies to drives on both sides of the street. Hillcrest Drive is classified as a local road. Right of way dedication of 27.5 feet from centerline OR such that all public infrastructure is within the right of way. A local street requires a 12 foot travel lane with curb and gutter, 6 foot landscape strip and a 5 foot sidewalk. Verify access points have stopping and intersection sight distances at time of permitting.

DEKALB COUNTY



Board of Health

2/5/2024

To: Mr. John Reid, Senior Planner

From: Ryan Cira, Director, Division of Environmental Health Cc: Alan Gaines, Environmental Health Deputy Director

Re: Rezone Application Review

General Comments:

DeKalb County Health Regulations prohibit use of on-site sewage disposal systems for

- multiple dwellings
- · food service establishments
- · hotels and motels
- commercial laundries
- funeral homes
- schools
- nursing care facilities
- personal care homes with more than six (6) clients
- child or adult day care facilities with more than six (6) clients
- residential facilities containing food service establishments

If proposal will use on-site sewage disposal, please contact the Land Use Section (404) 508-7900.

Any proposal, which will alter wastewater flow to an on-site sewage disposal system, must be reviewed by this office prior to construction.

This office must approve any proposed food service operation or swimming pool prior to starting construction.

Public health recommends the inclusion of sidewalks to continue a preexisting sidewalk network or begin a new sidewalk network. Sidewalks can provide safe and convenient pedestrian access to a community-oriented facility and access to adjacent facilities and neighborhoods.

For a public transportation route, there shall be a 5ft. sidewalk with a buffer between the sidewalk and the road. There shall be enough space next to sidewalk for bus shelter's concrete pad installation.

Since DeKalb County is classified as a Zone 1 radon county, this office recommends the use of radon resistant construction.

DEKALB COUNTY

AATA BARRET HATA III HIT AN

Board of Health

DeKalb County Board of Health

404.508.7900 • www.dekalbhealth.net 2/5/2024

- N.1 LP-24-1246832 15-220-01-026 3744 Redan Road, Decatur, GA 30032
 - Please review general comments.
- N.2 Z-24-1246799 15-220-01-026 3744 Redan Road, Decatur, GA 30032
 - Please see general comments.
- N.3 SLUP-24-1246801 / 18-100-01-004 2209 Lawrenceville Hwy, Decatur, GA 30033
 - Please see general comments.
- N.4 SLUP-24-1246803/ 18-072-02-072 6009 Memorial Drive, Ste 10, Stone Mountain, GA 30083
 - Please review general comments.
- N.5 SLUP-24-1246804 15-081-01-003, 15-081-01-004, 15-081-01-036,15-081-01-006, 15-081-01-007 2020 & 2030 MORELAND AVENUE and 1022 & 1032 HILLCREST DRIVE ATLANTA, GA 30316
 - Please review general comments.



DEKALB COUNTY GOVERNMENT PLANNING DEPARTMENT DISTRIBUTION FORM

NOTE: PLEASE RETURN ALL COMMENTS VIA EMAIL TO EXPEDITE THE PROCESS TO JOHN REID jreid@dekalbcountyga.gov AND/OR LASONDRA HILL lahill@dekalbcountyga.gov

The	following areas below may warrant comments from the Development Division. Please respond accordingly as the issues relate to the
pro	posed request and the site plan enclosed as it relates to Chapter 14. You may address applicable disciplines.
DEV	ELOPMENT ANALYSIS:
•	Transportation/Access/Row
•	Storm Water Management
•	Flood Hazard Area/Wetlands
•	Landscaping/Tree Preservation
•	Tributary Buffer

Fire Safety			



DEKALB COUNTY GOVERNMENT PLANNING DEPARTMENT DISTRIBUTION FORM

NOTE: PLEASE RETURN ALL COMMENTS VIA EMAIL TO EXPEDITE THE PROCESS TO JOHN REID <u>jreid@dekalbcountyga.gov</u> AND/OR LASONDRA HILL <u>lahill@dekalbcountyga.gov</u>

COMMENTS FORM: PUBLIC WORKS WATER AND SEWER

Case No.:	Parcel I.D. #:	
Address:		
WATER:		
Size of existing water main:		(<u>adequate</u> /inadequate)
Distance from property to nearest main:	Size of l	ine required, if inadequate:
SEWER:		
Outfall Servicing Project:		
Is sewer adjacent to property: Yes	No If no, distance to nearest lin	ne:
Water Treatment Facility:	adequate inade	quate
Sewage Capacity:	(MGPD) Current Flow:	(MGPD)
COMMENTS:		

Signature:



DEKALB COUNTY GOVERNMENT PLANNING DEPARTMENT DISTRIBUTION FORM

NOTE: PLEASE RETURN ALL COMMENTS VIA EMAIL TO EXPEDITE THE PROCESS TO JOHN REID <u>ireid@dekalbcountyga.gov</u> AND/OR LASONDRA HILL <u>lahill@dekalbcountyga.gov</u>

COMMENTS FORM: PUBLIC WORKS TRAFFIC ENGINEERING

Address: 2010+0030 Morelan	Parcel I.D. #s: 15-081 01-009 nd Avenue SE 10-224 1032 Hillcrest David 2 30316 Adjacent Roadway (s):
	(classification) (classification)
Capacity (TPD)	Capacity (TPD) Latest Count (TPD)
Hourly Capacity (VPH)	Hourly Capacity (VPH)
Peak Hour. Volume (VPH)	Peak Hour. Volume (VPH)
Existing number of traffic lanes	Existing number of traffic lanes
Existing right of way width Proposed number of traffic lanes	Existing right of way width
Proposed number of traffic lanes Proposed right of way width	Proposed number of traffic lanes Proposed right of way width
1 Toposcu Tight of way width	
average of fifteen (15) vehicle trip end (VTE) per 1, 000	ffic Engineers (ITE) 6/7th Edition (whichever is applicable), churches generate an square feet of floor area, with an eight (8%) percent peak hour factor. Based on the worship building would generate vehicle trip ends, with approximately
factor. Based on the above referenced formula, the units per acres, and the given fact that the project peak hour vehicle trip end would be generated wit	rate ten (10) VTE's per day per dwelling unit, with a ten (10%) percent peak hour (Single Family Residential) District designation which allows a maximum of site is approximately acres in land area, daily vehicle trip end, and the residential development of the parcel. Seecing Concerns 4 His Line




DEKALB COUNTY GOVERNMENT PLANNING DEPARTMENT DISTRIBUTION FORM

NOTE: PLEASE RETURN ALL COMMENTS VIA EMAIL OR FAX TO EXPEDITE THE PROCESS TO JOHN REID <u>jreid@dekalbcountyga.gov</u> AND/OR LASONDRA HILL <u>lahill@dekalbcountyga.gov</u>

REZONE COMMENTS FORM:

PUBLIC WORKS ROAD AND DRAINAGE

Case No.: SLUP-24-1246804	Parcel I.D. #: 15-081-01-004
Address: 2020 & 2030 Moreland Avenue, Atlanta, GA 30316	i.
Drainage Basin: South River	
Upstream Drainage Area: N/A	
Percent of Property in 100-Year Floodplain: 0%	
Impact on property (flood, erosion, sedimentation) under e existing on the parcel and flood impact on the subject property callocation in this undeveloped state. Erosion and sedimentation act	in only result from upgradient parcel flowing to the
Required detention facility(s): Detention will be required for	this SLUP application.
COMMENTS:	
This SLUP application will require proper stormwater manager	ment in order to ensure that flooding in the area is
not exacerbated and the existing drainage infrastructure will no	t be overwhelmed. Coordination and consent of
DOT with the development will be required at the Land develop	pment permitting stage regarding its frontage on a
DOT road along Moreland Avenue.	
Signature:	



DEPARTMENT OF PLANNING & SUSTAINABILITY

SPECIAL LAND USE PERMIT APPLICATION

Amendments will not be accepted after 5 working days after the filing deadline.

	Amendment
Date Received:	12/6/23. Application No:
APPLICANT NAME	Brad Noble
	(770)282-9465 E-Mail: bnoble@nfenterprises.com
Mailing Address:	780 Johnson Ferry Road, STE 650, Atlanta, GA 30342
Owner Name: N	Netro Capital Investment LLC
	(If more than one owner, attach contact information for each owner)
Daytime Phone:	678-480-0787 E-Mail: alijoona@Gmail. Com.
Mailing Address	4224 Northeast Expy Atlanta, GA 30340
CLUBIECT DRODE	RTY ADDRESS OR LOCATION: 2020, 2030 Moreland Ave
1022, 1032 H	Hillcrest Drive. Parcels to be combined. DeKalb County, GA 30316
Parcel ID:	ple, see below Acreage or Square Feet: Commission Districts:3
Existing Zoning:	
	High source of Application / Date
I hereby authorithis application.	ize the staff of the Planning and Sustainable Department to inspect the property that is the subject o
Owner:	Agent: X Signature of Applicant: Signature of Applicant:



Notice of Special Land Use Permit Application Community Meeting

To: Property Owner

We are planning to apply for a Dekalb County Special Land Use Permit to construct a self-storage facility at 2030 Moreland Ave SE, Atlanta, GA 30316. Find out more about the project, ask questions, and voice your opinion at the following community meeting:

Date: December 20, 2023

Time: 5:15 PM

Virtual Location: https://bit.ly/HillcrestStorage OR



https://teams.microsoft.com/l/meetup-

90182001bd15%22%2c%22Oid%22%3a%228784ef3a-09f7-4e20-be7e-d1740e3ee31d%22%7d

For help with Microsoft Teams: https://bit.ly/3mdqNJI OR

 $\frac{https://support.microsoft.com/en-us/office/join-a-meeting-without-a-teams-account-c6efc38f-4e03-4e79-b28f-e65a4c039508$

If you have any questions about the meeting, please call (770) 282-9465 or e-mail bnoble@nfenterprises.com. We look forward to seeing you there!

Sincerely,

Noble Family Enterprises



Development Service Center 178 Sams Street Decatur, GA 30030 www.dekalbcountyga.gov/planning 404-371-2155 (o); 404-371-4556 (f)

Chief Executive Officer
Michael Thurmond

DEPARTMENT OF PLANNING & SUSTAINABILITY

Interim Director Cedric Hudson

Property owner mailing list disclaimer for DeKalb County

We are providing a list of property owners as a courtesy. It may or may not contain all property owners. It is the applicant's responsibility to ensure that they are complying with the community meeting requirements, including contacting all property owners within 500 feet of the subject property.

No application for an amendment to the land use plan, an amendment to the official zoning map or special land use permit or a major amendment/modification to a condition of zoning shall be filed and/or accepted for filing until such time as the applicant has conducted a publicized pre-submittal community meeting(s) with surrounding neighborhood association(s)/community groups within one-half (1/2) mile of the subject property and adjacent and nearby property owners within five hundred (500) feet of the subject property.

A notice of the pre-submittal community meeting shall be made in writing. The pre-submittal community meeting shall be held via an online meeting service (e.g. Zoom, Skype, Microsoft Teams, etc.). The online, pre-submittal community meeting shall take place no less than fifteen (15) days after the date of the written notice. Additionally, online, pre-submittal community meetings shall be conducted no earlier than 5:00p.m. on weekdays or between the hours of 9:00a.m. – 5:00p.m. on weekends. Online meetings shall be recorded. Applicants are required to provide documentation that verifies the occurrence of said meeting(s), including but not limited to notice letter, sign-in sheets or correspondence from the neighborhood association(s) or residents from the community before the application can be considered complete by the published Filing Deadline.

2030 Moreland Ave STARKS GUS JR 2733 MEMORIAL DR SE ATLANTA GA 30317 2030 Moreland Ave MCCORD MICHAEL JASON 1353 MONTREAT AVE SW ATLANTA GA 30310 2030 Moreland Ave MODERN GLASS AND MIRROR CO INC 210 HAYDEN LN NEWNAN GA 30265

2030 Moreland Ave DREAM OF SUNSHINE LLC 651 WOODSTONE DR LITHONIA GA 30058 2030 Moreland Ave METRO CAPITAL INVESTMENT LLC 1750 BRECKINRIDGE PKWY 200 DULUTH GA 30096 2030 Moreland Ave E AND N ENTERPRISES OF GA LLC 140 BELAIR TRL STOCKBRIDGE GA 30281

2030 Moreland Ave WALKER ALICIA 1046 HILLCREST DR SE ATLANTA GA 30316 2030 Moreland Ave METRO CAPITAL INVESTMENT LLC 4224 NORTHEAST EXPY ATLANTA GA 30340 2030 Moreland Ave METRO CAPITAL INVESTMENT LLC 4224 NORTHEAST EXPY ATLANTA GA 30340

2030 Moreland Ave MEADOWS CHARLENE E 1034 PLUMA DR SE ATLANTA GA 30316 2030 Moreland Ave BOOGERY CAT LLC PO BOX 89248 ATLANTA GA 30312 2030 Moreland Ave BOOGERY CAT LLC PO BOX 89248 ATLANTA GA 30312

2030 Moreland Ave SALMERON ARTURO 1044 PLUMA DR SE ATLANTA GA 30316 2030 Moreland Ave CHESTNUT HILL CEMETERY ASSOC 1990 JONESBORO RD SE ATLANTA GA 30315 2030 Moreland Ave MODERN GLASS AND MIRROR CO INC 210 HAYDEN LN NEWNAN GA 30265

2030 Moreland Ave MODERN GLASS AND MIRROR CO INC 210 HAYDEN LN NEWNAN GA 30265 2030 Moreland Ave MASTER AUTOMOTIVE 2037 GARDEN CIR DECATUR GA 30032 2030 Moreland Ave CHESTNUT HILL CEMETERY ASSOCIA 1990 JONESBORO RD SE ATLANTA GA 30315

2030 Moreland Ave NEW HOPE METHODIST CHURCH 7994 ALOHA DR JONESBORO GA 30236 2030 Moreland Ave METRO CAPITAL INVESTMENT LLC 3454 GREYSTONE CIR ATLANTA GA 30341

2030 Moreland Ave METRO CAPITAL INVESTMENT LLC 4224 NORTHEAST EXPY ATLANTA GA 30340 2030 Moreland Ave METRO CAPITAL INVESTMENT LLC 1750 1750 BRECKINRIDGE PKWY 200 DULUTH GA 30096

2030 Moreland Ave BUXBAUM INGRID PO BOX 8721 ATLANTA GA 31106 2030 Moreland Ave BAILEY MARK 1040 HILLCREST DR SE ATLANTA GA 30316

2030 Moreland Ave HENDERSON VICKIE 1463 PINECREST DR MEMPHIS TN 38111 2030 Moreland Ave PIERCE ANNIE JAY HER ESTATE PERS REP 614 WILLOWWIND DR LOGANVILLE GA 30052

Meeting title Hillcrest Dr Storage - Special Land Use Permit - Community Meeting

 Viewed registration page
 0

 Registered
 0

 Canceled registrations
 0

 Attended
 5

 Start time
 12/20/23, 4:53:04 PM

 End time
 12/20/23, 5:36:30 PM

Meeting duration 43m 25s Average attendance time 22m 18s

2. Participants

Name	First join	Last leave	In-meeting duration	Email	Participant ID (UPN)	Role
Michael Corcoran - civilogistix	12/20/23, 5:10:54 PM	12/20/23, 5:36:30 PM	25m 35s	michael@civilogistix.com	michael@civilogistix.com	Organizer
Brad Noble	12/20/23, 5:11:44 PM	12/20/23, 5:33:16 PM	21m 31s	bnoble@nfenterprises.com	bnoble@nfenterprises.com	Attendee
Dr. Kenneth Augustus Walker	12/20/23, 5:11:45 PM	12/20/23, 5:33:16 PM	21m 31s			Attendee
James Ergle - civilogistix	12/20/23, 5:11:45 PM	12/20/23, 5:33:28 PM	21m 42s	james@civilogistix.com	james@civilogistix.com	Attendee
Frank Redding	12/20/23, 5:12:02 PM	12/20/23, 5:33:16 PM	21m 13s			Attendee

3. In-Meeting Activities

Name	Join time	Leave time	Duration	Email	Role
Michael Corcoran - civilogistix	12/20/23, 5:10:54 PM	12/20/23, 5:36:30 PM	25m 35s	michael@civilogistix.com	Organizer
Brad Noble	12/20/23, 5:11:44 PM	12/20/23, 5:33:16 PM	21m 31s	bnoble@nfenterprises.com	Attendee
Dr. Kenneth Augustus Walker	12/20/23, 5:11:45 PM	12/20/23, 5:33:16 PM	21m 31s		Attendee
James Ergle - civilogistix	12/20/23, 5:11:45 PM	12/20/23, 5:33:28 PM	21m 42s	james@civilogistix.com	Attendee
Frank Redding	12/20/23, 5:12:02 PM	12/20/23, 5:33:16 PM	21m 13s		Attendee



Michael Corcoran 500 Sun Valley Dr, Ste H3 Roswell, GA 30076

12/21/2023
Planning and Sustainability Department
178 Sams Street
Decatur, GA 30030

Re: Special Land Use Permit Request

To whom it may concern,

The applicant intends to acquire and combine the following 5 parcels for the purposes of development into a self-storage facility: 15 081 01 004, 15 081 01 003, 15 081 01 036, 15 081 01 006, 15 081 01 007. The subject property following lot combinations will contain approximately 2.24 acres; this property fronts Moreland Ave and Hillcrest Drive and is currently zoned C-2. This application contemplates special land use permit of a self-storage facility on the subject parcel. The special land use permit is requested to cover the full length of time of occupation of the property by the business in question.

The proposed use of the property is a +/-111,300 sf self-storage with typical hours of operation from 9:30 AM-6:00 PM, which is a stable and beneficial use to the community and market. The overall project will be served through connection to existing water services and proposed septic for sewer. Due to the low traffic nature of the use, minimal impact on water usage is anticipated.

The property will be depicted as shown on the attached site plan; this will allow efficient access from existing rights of way, internal movement and adequate market-based parking for employees and visitors to the self-storage use depicted on the attached site plan.

There will be one access driveway along Moreland Ave and two along Hill Crest Drive. Moreland Ave is a state road and the driveway will be permitted through GDOT. A sidewalk is proposed that runs the full length of the

subject property. All of these measures will help the additional traffic created by this development to not have an adverse effect on the surrounding area.

To ensure environmental hazards are not increased by the proposed development, a stormwater facility will be included in the design. Fire protection will be provided on site within the buildings, in addition to construction of fire hydrants on site as needed to ensure complete coverage by Dekalb County Fire Department personnel.

The existing property is unsightly and not maintained very well, but it will be improved to be a nicely landscaped parcel. There is a required 50' Type C zoning buffer to the east that will be provided with landscaping to screen the building from the property to the east. The proposed development will bring life to the vacant lot that has been dead and void of activity. The proposed self-storage building will be aesthetically pleasing and a nice contribution to the neighborhood. For these reasons we are confident that the proposed development will not diminish or impair property values of adjacent properties or neighborhood.

If you have any questions, do not hesitate to reach out.

Best regards,

Michael Corcoran

permits@civilogistix.com

Michael Corcoran

(404) 594-4403



<u>Impact Analysis – Dekalb County – Special Land Use Permit- Self Storage</u>

Project: Hillcrest Drive Storage

Address: 2030 Moreland Ave SE, Atlanta, GA 30316

Project # 23413

- 1. Adequacy of the size of the site for the use contemplated and whether or not adequate land area is available for the proposed use including provision of all required yards, open space, off-street parking, transitional buffer zones, and all other applicable requirements of the zoning district in which the use is proposed to be located.
 - a. The 2.4-acre site is adequate for the 111,300 sf self-storage facility proposed. The footprint of the building is 37,100 sf and will have 2 above ground levels as well as a basement level. With the site plan proposed there is still enough space to provide the required buffers to the adjacent residential property. The proposed plan meets of exceeds the required regulations of the C-2 zoning district.
- 2. Compatibility of the proposed use with adjacent properties and land uses and with other properties and land uses in the district, and whether the proposed use will create adverse impacts upon any adjoining land use by reason of traffic volume/congestion, noise, smoke, odor, dust, or vibration generated by the proposed use.
 - a. The property is adjoined by commercial property on all side except to the east. There is a 50' zoning buffer provided in between the residential property and the proposed self-storage that will be heavily landscaped. There are not any major impacts caused from the proposed use. Self-storage facilities generally have very small traffic counts. Compared to other commercial uses, self-storage will produce less traffic, less impact on public utilities, will not create noise, dust, or vibration issues, and will not result in congestion.
- 3. Adequacy of public services, public (or private) facilities, and utilities to serve the proposed use.
 - a. The Property will have water provided by DeKalb County off of Hillcrest Drive and will be on septic for sewer. The facility only has one restroom and has very low water demand.
- 4. Adequacy of the public street on which the use is proposed to be located and whether or not there is sufficient traffic-carrying capacity for the use proposed so as not to unduly increase traffic and create congestion in the area.
 - a. The proposed use has very little traffic generated and usually produces traffic during non-peak hours for other uses. Moreland Ave and Hillcrest Drive have adequate capacity to accommodate traffic generated by this use.

- 5. Adequacy of ingress and egress to the subject property and to all proposed buildings, structures, and uses thereon, with particular reference to pedestrian and automotive safety and convenience, traffic flow and control, and access in the event of fire or other emergency.
 - a. There is a proposed ingress and egress on Moreland Ave and Hillcrest Drive that will accommodate the traffic produced by the use.
- 6. Whether the proposed use will create adverse impacts upon any adjoining land use by reason of the manner and hours of operation of the proposed use.
 - a. There are no adverse impacts on any adjoining land use by the self-storage facility. The typical hours of operation are from 9:30 AM to 6:00 PM from Monday through Saturday, with no standard hours of operation on Sundays.
- 7. Whether the proposed use is otherwise consistent with the requirements of the zoning district classification in which the use is proposed to be located.
 - a. Self-Storage is consistent with the existing commercial zoning district requirements. The use will meet zoning requirements of the C-2 district.
- 8. Whether the proposed use is consistent with, advances, conflicts, or detracts from the policies of the comprehensive plan.
 - a. The comprehensive plan denotes the property as light industrial. Self-storage use is consistent with the light industrial designation of the comprehensive plan.
- 9. Whether there is adequate provision of refuse and service areas.
 - a. Applicant believes there is adequate refuse services in the area.
- 10. Whether the length of time for which the special land use permit is granted should be limited in duration.
 - a. The length of time for this special land use permit should not be limited. The cost to develop this use would not be worth it if the development was restricted by time.
- 11. Whether the size, scale and massing of proposed buildings are appropriate in relation to the size of the subject property and in relation to the size, scale and massing of adjacent and nearby lots and buildings; and whether the proposed use will create any shadow impact on any adjoining lot or building as a result of the proposed building height.
 - a. The height and size of the proposed building is appropriate for the site area provided. The building occupies 35% of the property area leaving the remaining area for drive aisles, parking, loading spaces, and open space. There will be no adverse shadow impacts from our building to adjacent properties, the zoning buffers provide assist with not causing any impact.
- 12. Whether the proposed use will adversely affect historic buildings, sites, districts, or archaeological resources.
 - a. There is no known historical value to the property.
- 13. Whether the proposed use satisfies the requirements contained within the supplemental regulations for such special land use permit.
 - a. The supplemental regulations for self-storage will be met accordingly.



- 14. Whether the proposed use would be consistent with the needs of the neighborhood or the community as a whole, as expressed and evidenced during the review process.
 - a. There is a need for self-storage all around Atlanta. Storage facilities allow for people to downsize and help when transitioning in between housing.





Applicant Response to Comments – Dekalb County

Project: Hillcrest SLUP Response

Staff Review

- 1. Due to the proposed size and scale (basement with 2-stories, 111,300 square foot) of the building, it appears that the proposed SLUP may cause adverse impacts on adjacent land uses.
 - a. The proposed footprint of the building is approximately 36,566 sf since the update to the site plan. The total proposed area for all three levels is 109,700 sf. The height of the building is 26 feet. The cemetery to the north currently sits approximately 25 feet above the proposed finished floor of the storage building. The top of the storage building will be equal to or below the lowest elevation of the cemetery. The proposed storage building is 215 ft away from Moreland Ave so it is far enough away to not be impactful. As for the residential property to the east, there is a 50-foot zoning buffer that will be densely landscaped to prevent any impacts on the neighboring house. The elevations, landscaping, and the way the building is tucked away from Moreland all helps not adversely impacting adjacent properties.
- 2. The building may impact and/or shadow the view from the cemetery for visitors and possibly cause the loss of potential unmarked graves during the shuffle of development.
 - a. The height of the building is 26 feet. The cemetery to the north currently sits approximately 25 feet above the proposed finished floor of the storage building. The top of the storage building will be equal to or below the lowest elevation of the cemetery. The building should not cast any shadows onto the cemetery.
- 3. Currently, there appears to be adequate provision of self-storage facilities in the surrounding area with two (2) self-storage facilities within one (1) mile of the site and several within a three to five (3-5) mile radius.
 - a. The rule of thumb for analyzing a market for self-storage saturation is "SF/Capita" aka "SF/Person." If the SF/Capita is over 7 within a 3-mile radius of the subject site then the market is considered over saturated. The current SF/Capita is 2.37 within a 3-mile radius of the subject site, Meaning the site has an enormous unmet demand for self storage. Going by this, there is adequate demand in the market to comfortably absorb an additional 238,270 NRSF of self-storage within a 3-mile radius before the market would be considered over-saturated my industry standards. There is also only three existing self storage facilities within a 3 miles radius. Only two of which offers any climate controlled units. Both of which are highly occupied. The surrounding population is also growing at 3%+ a year only adding to the demand for additional self-storage space.

- 4. Given the hours of operation and 2 points of ingress and egress along Hillcrest Drive, there may be adverse impacts on adjoining R-75 land uses. The applicant has stated hours of operation are from 9:30 AM to 6:00 PM from Monday through Saturday, with no standard hours of operation on Sundays, which may enhance traffic along Hillcrest Drive.
 - a. Both driveways along Hillcrest Drive have been removed. There is a fire truck turn-around in the parking lot that extends towards hillcrest but does not connect. Customers with a storage unit have access with their key card from 6AM-10PM 7 days a week. The office has an employee working Monday-Saturday from 9:30 AM-6PM. These are normal working hours and would hardly have an impact on traffic along Moreland due to the low traffic generated by the use. Storage is one of the lowest traffic generating uses. According to the ITE Trip gen report to peak hour for the use generates 10 total cars entering the site and 12 cars exiting. Compared to a 2,000-sf coffee shop that would have in the peak hour 88 cars entering and the same 88 cars exiting.

Supplemental Storage Regulations Review

- D Individual storage space not calculated.
 - Max storage unit size is 300 sf. The maximum allowable unit size is 600 sf. The proposed unit sizes meet the regulations.
- E Applicant did not address security cameras.
 - There will be security cameras provided inside and outside of the building.
- F Site access shall not be from roadways designated as local residential streets.
 - Site access only provided along Moreland Ave. Site access removed along Hillcrest Drive.
- G An exterior lighting schedule was not included in the submission package; and
 - Lighting plan now provided and meets requirements set forth.
- J Non-front building façades of all self-storage facilities, where visible from a public street or adjacent residential uses, shall not consist concrete block.
 - There is no concrete block proposed on the building elevations. The building is comprised of fiber cement siding, aluminum, and glass storefront per the building elevations provided.

SLUP Criteria Review

- B The compatibility with adjacent properties.
 - The property is zoned commercial and has a future land use designation of light industrial. This proposed use fits into both commercial and light industrial categories. Among the commercial uses permitted this would be one of the least impactful uses.
- E Adequacy of ingress and egress.
 - One access proposed along Moreland Avenue. This one access is acceptable for fire access and the low traffic nature of the use.
- F The proposed use will create adverse impacts upon adjoining land uses.
 - Self-storage is a very passive use that does not cause adverse impacts to surrounding land uses or any county infrastructure in the area.
- H Consistency with the Comprehensive Plan (2050 Unified Plan).
 - The plan is consistent with the future land use designation as light industrial. We are along a primarily industrial corridor and this use would be consistent with that.



- I Adequate provision Refuse and Services.
 - Dumpster is provided in rear of property with screening that a trash truck can access.
- K Size and scale of the building.
 - The height of the building is 26 feet. The cemetery to the north currently sits approximately 25 feet above the proposed finished floor of the storage building.
- L Adversely affect historic buildings, sites, districts, or archaeological resources.
 - The cemetery to the north currently sits approximately 25 feet above the proposed finished floor of the storage building. The building will sit below the cemetery. There will also be landscaping provided at each property line screening the parking lot and building.
- M Proposed use satisfies the requirements contained within the Supplemental Regulations.
 - Proposed site satisfies supplemental regulations.
- N Proposed use is consistent with the needs of the neighborhood.
 - The rule of thumb for analyzing a market for self-storage saturation is "SF/Capita" aka "SF/Person." If the SF/Capita is over 7 within a 3-mile radius of the subject site then the market is considered over saturated. The current SF/Capita is 2.37 within a 3-mile radius of the subject site, Meaning the site has an enormous unmet demand for self storage. Going by this, there is adequate demand in the market to comfortably absorb an additional 238,270 NRSF of self-storage within a 3-mile radius before the market would be considered over-saturated my industry standards. There is also only three existing self storage facilities within a 3 miles radius. Only two of which offers any climate controlled units. Both of which are highly occupied. The surrounding population is also growing at 3%+ a year only adding to the demand for additional self-storage space.

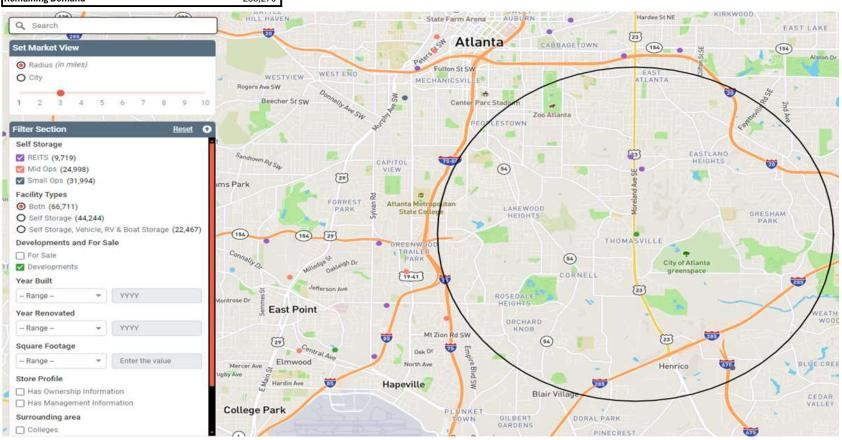


Hello,

My name is Zachry George and I reside in starlight Heights, near the proposed Storage facility on Moreland Ave. After meeting with the development team at our neighborhood meeting, I feel the facility will be a good neighbor for us. I appreciate their willingness to meet with us and adapt their plan to our request. Though it may not be a business I will use, I'm confident the new building will give the Moreland side of our neighborhood a much needed update.

Zach George 1127 Pluma Dr Atlanta, Ga 30316

	3 Mile Radius
Estimated Population	67,783
5-Yr Annual Population Growth	2.97%
5-Yr Estimated Population	69,796
Current NRSF	160,311
Development NRSF	75,900
Current NRSF Per Capita	2.37
NRSF Per Capita w. All Development	3.48
Assumed Demand (7.0 NRSF Per Capita)	474,481
Existing Supply	160,311
Development and Subject	75,900
Remaining Demand	238,270





DEPARTMENT OF PLANNING & SUSTAINABILITY

AUTHORIZATION

The property owner should complete this form or a similar signed and notarized form if the indivi	dual who will
file the application with the County is not the property owner.	

Date: $12-6-2023$.	
Name of owners(s) (If more than o	TINESTMENT LLC one owner, attach a separate sheet) cribed below or attached hereby delegate authority to:
BRAD NOBLE	
Name of Agent or	r Representative
Notary Public To file an application on (pay) Flour Sapkeds. Notary Public COUNTY And	NOOK AU JOOMA Owner
Notary Public	Owner
Notary Public	Owner
Notary Public	Owner
Notary Public	Owner



DISCLOSURE OF CAMPAIGN CONTRIBUTION

In accordance with the Conflict of Interest in Zoning Act, OCGA Chapter 36-67A, the following questions <u>must</u> be answered.

Have you, the applicant, made \$250.00 or more in campaign contribution to a local government official within two years immediately preceding the filling of this application?

Yes______No____*

If the answer is yes, you must file a disclosure report with the governing authority of DeKalb County showing:

- The name and official position of the local government official to whom the campaign contribution was made.
- The dollar amount and description of each campaign contribution made during the two
 years immediately preceding the filing of this application and the date of each such
 contribution.

The disclosure must be filed within 10 days after the application is first filed and must be submitted to the C.E.O. and to the Board of Commissioners of DeKalb County, 1300 Commerce Drive, Decatur, GA 30030.

Kang S. S. D.
Notary

Signature of Applicant /Date

Check one: Owner x Agent____

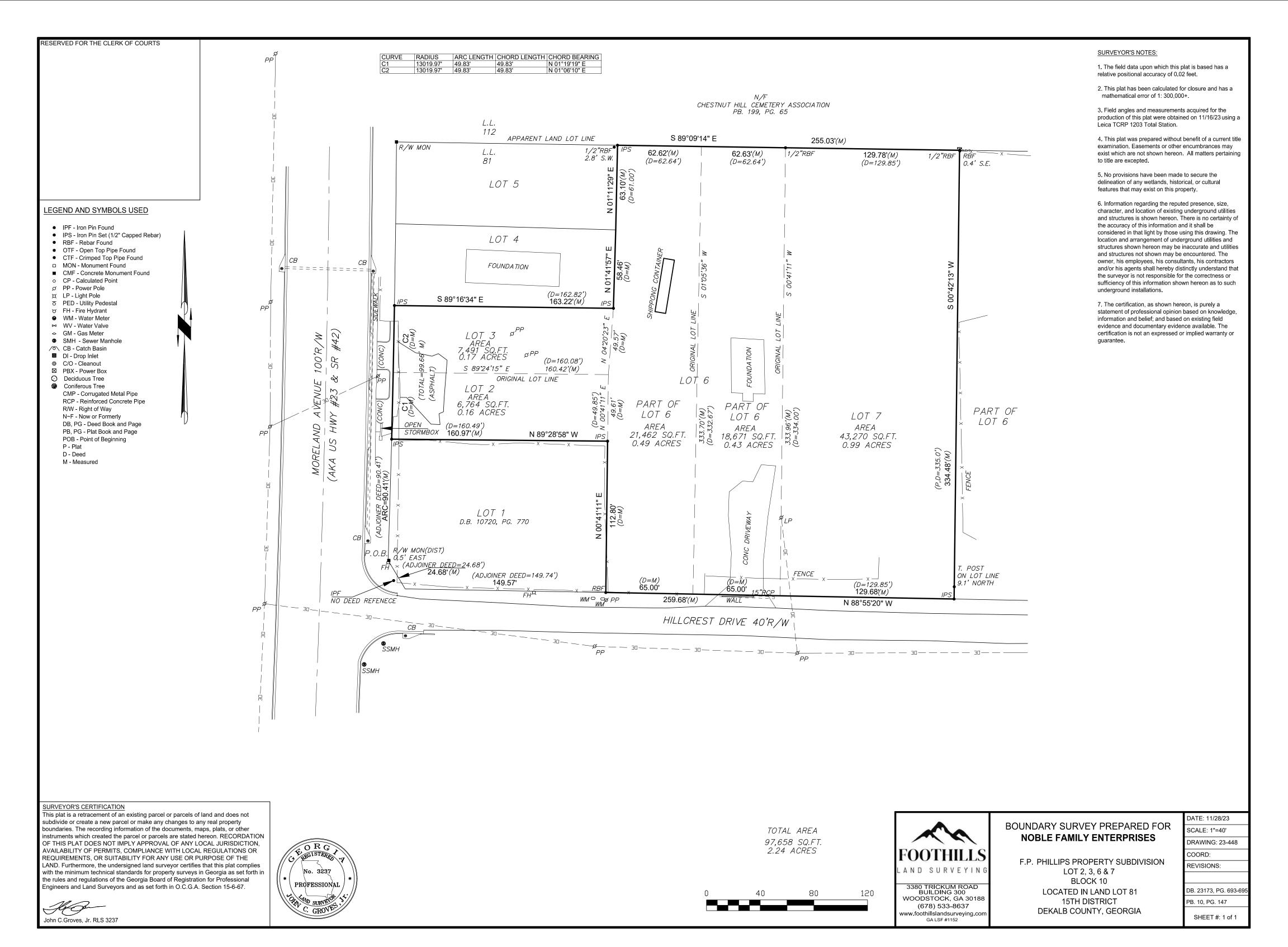
Expiration Date/ Settle Commission & County County

^{*}Notary seal not needed if answer is "no".

DISCLOSURE OF CAMPAIGN CONTRIBUTION

	must be answered.	OCGA Chapter 50-07A, the	Tollowing	
•	the applicant, made \$250.00 or more in campaigning two years immediately preceding the filling	9	vernment	
Yes	No*			
If the answ showing:	ver is yes, you must file a disclosure report with	the governing authority of D	eKalb County	
1.	1. The name and official position of the local government official to whom the campaign contribution was made.			
2.	2. The dollar amount and description of each campaign contribution made during the two years immediately preceding the filing of this application and the date of each such contribution.			
	sure must be filed within 10 days after the appli O. <u>and</u> to the Board of Commissioners of DeKalb			
		Bul	n_	
Notary		Signature of Applicant /I	Date	
		Check one: Owner	Agent	
Expiration	Date/ Seal			

*Notary seal not needed if answer is "no".



COMPOSITE LEGAL DESCRIPTION (Measured)

ALL THAT TRACT OR PARCEL OF LAND LYING AND BEING IN LAND 81 OF THE 15TH DISTRICT OF DEKALB COUNTY, GEORGIA AND BEING MORE PARTICULARLY DESCRIBED AS FOLLOWS:

TO FIND THE TRUE POINT OF BEGINNING, COMMENCE AT THE NORTHWESTERN POINT OR END OF THE MITER FORMED BY THE INTERSECTION OF THE NORTH RIGHT OF WAY OF HILLCREST DRIVE, SE, (40' R/W) WITH THE EAST RIGHT OF WAY OF MORELAND AVENUE, SE, (100' R/W) SAID POINT BEING THE POINT OF COMMENCEMENT.

THENCE FROM SAID POINT OF COMMENCEMENT, IN A NORTHERLY DIRECTION ALONG THE EAST RIGHT OF WAY OF MORELAND AVENUE, SE, AND THE ARC OF A CURVE TO THE LEFT FOR AN ARC DISTANCE OF 90.41 FEET TO A POINT ON SAID RIGHT OF WAY, SAID POINT BEING **THE TRUE POINT OF BEGINNING**.

THENCE FROM SAID TRUE POINT OF BEGINNING AS THUS ESTABLISHED AND CONTINUING IN A NORTHERLY DIRECTION ALONG THE EAST RIGHT OF WAY OF MORELAND AVENUE, SE, AND THE ARC OF A CURVE TO THE LEFT FOR AN ARC DISTANCE OF 49.83 FEET, SAID ARC HAVING A RADIUS OF 13,019.97 FEET AND BEING SUBTENDED BY A CHORD HAVING A BEARING OF NORTH 01 DEGREES 19 MINUTES 19 SECONDS EAST FOR A CHORD DISTANCE OF 49.83 FEET TO A POINT ON SAID RIGHT OF WAY;

THENCE CONTINUING IN A NORTHERLY DIRECTION ALONG SAID RIGHT OF WAY, AND THE ARC OF A CURVE TO THE LEFT FOR AN ARC DISTANCE OF 49.83 FEET, SAID ARC HAVING A RADIUS OF 13,019.97 FEET AND BEING SUBTENDED BY A CHORD HAVING A BEARING OF NORTH 01 DEGREES 06 MINUTES 10 SECONDS EAST FOR A CHORD DISTANCE OF 49.83 FEET TO A POINT ON SAID RIGHT OF WAY;

THENCE DEPARTING SAID RIGHT OF WAY, SOUTH 89 DEGREES 16 MINUTES 34 EAST FOR A DISTANCE OF 163.22 FEET TO A POINT;

THENCE NORTH 01 DEGREES 41 MINUTES 57 SECONDS EAST FOR A DISTANCE OF 58.46 FEET TO A POINT;

THENCE, NORTH 01 DEGREES 11 MINUTES 29 SECONDS EAST FOR A DISTANCE OF 63.10 FEET TO A POINT;

THENCE, SOUTH 89 DEGREES 09 MINUTES 14 SECONDS EAST FOR A DISTANCE OF 62.62 FEET TO A POINT;

THENCE CONTINUING, SOUTH 89 DEGREES 09 MINUTES 14 SECONDS EAST FOR A DISTANCE OF 62.63 FEET TO A POINT:

THENCE CONTINUING, SOUTH 89 DEGREES 09 MINUTES 14 SECONDS EAST FOR A DISTANCE OF 129.78 FEET TO A POINT:

THENCE, SOUTH 00 DEGREES 42 MINUTES 13 SECONDS WEST FOR A DISTANCE OF 334.48 FEET TO A POINT ON THE NORTH RIGHT OF WAY OF HILLCREST DRIVE, SE;

THENCE IN A WESTERLY DIRECTION ALONG SAID RIGHT OF WAY, NORTH 88 DEGREES 55 MINUTES 20 SECONDS WEST FOR A DISTANCE OF 129.68 FEET TO A POINT ON SAID RIGHT OF WAY;

THENCE CONTINUING ALONG SAID RIGHT OF WAY, NORTH 88 DEGREES 55 MINUTES 20 SECONDS WEST FOR A DISTANCE OF 65.00 FEET TO A POINT ON SAID RIGHT OF WAY;

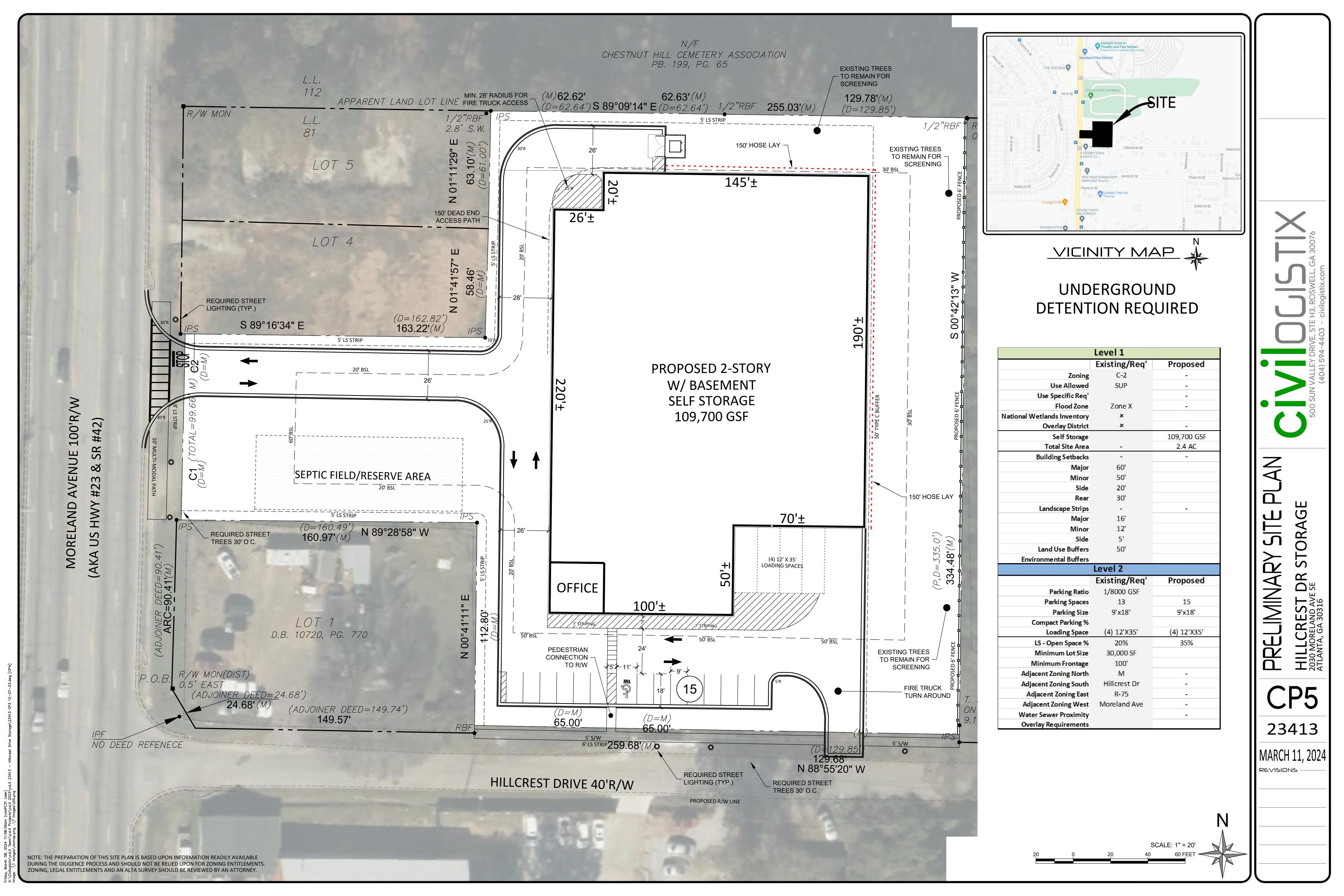
THENCE CONTINUING ALONG SAID RIGHT OF WAY, NORTH 88 DEGREES 55 MINUTES 20 SECONDS WEST FOR A DISTANCE OF 65.00 FEET TO A POINT ON SAID RIGHT OF WAY;

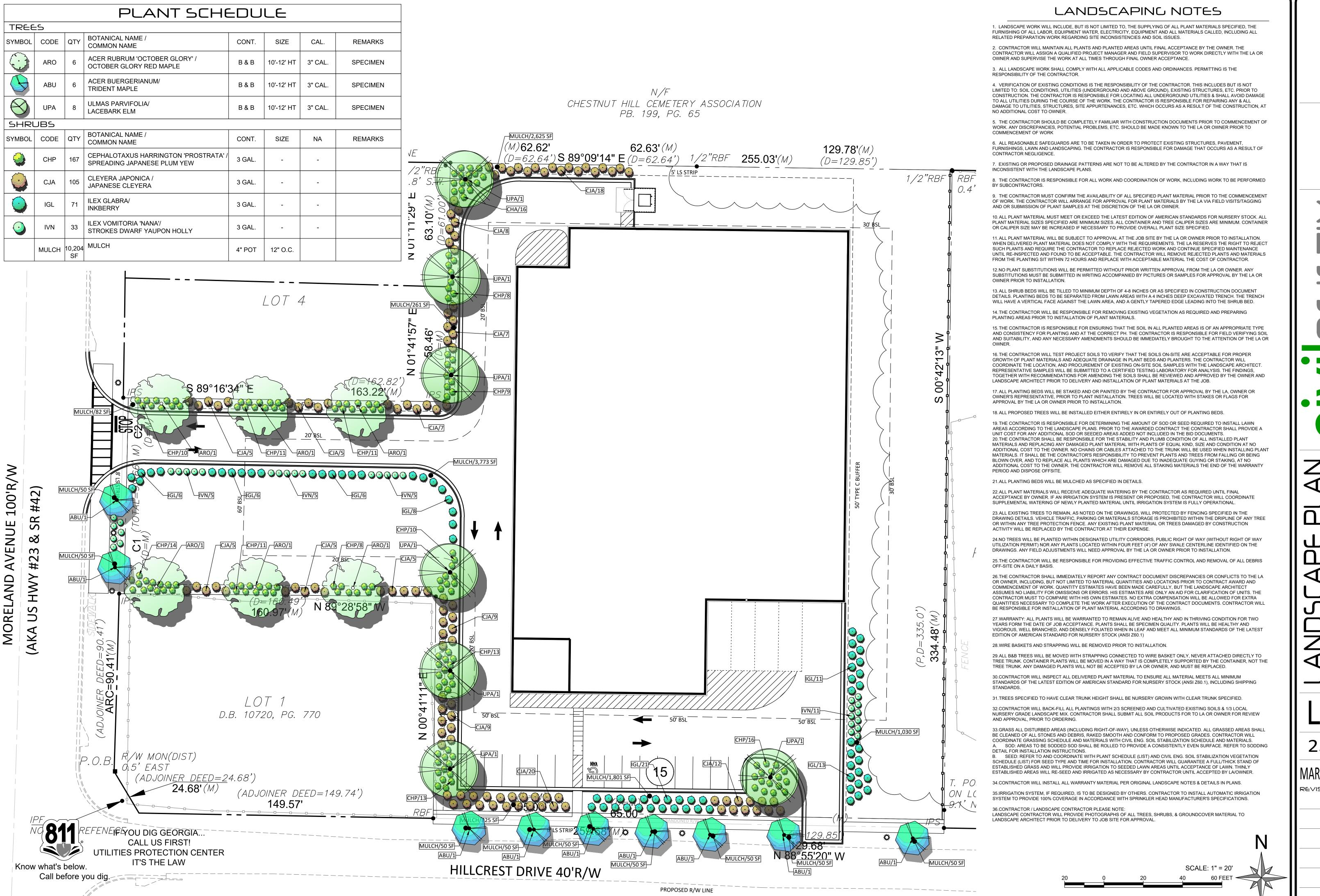
THENCE DEPARTING SAID RIGHT OF WAY, NORTH 00 DEGREES 41 MINUTES 11 SECONDS EAST FOR A DISTANCE OF 112.80 FEET TO A POINT;

THENCE, NORTH 89 DEGREES 28 MINUTES 58 SECONDS WEST FOR A DISTANCE OF 160.97 FEET TO A POINT ON THE EAST RIGHT OF WAY OF MORELAND AVENUE, SE, SAID POINT BEING **THE TRUE POINT OF BEGINNING**.

THE ABOVE-DESCRIBED, COMPOSITE AREA CONTAINS **97,658 SQ. FT.** OR **2.24 ACRES** AND IS INCLUSIVE OF THE FOLLOWING, INDIVIDUAL, DEKALB COUNTY, GEORGIA TAX PARCELS:

15 081 01 003; 15 081 01 004; 15 081 01 036; 15 081 01 006 AND 15 081 01 007.





23413

MARCH 11, 2024

REVISIONS -

& DAYLIGHT

RECEPTACLE

TOP VIEW

LIGHT

OUTPUT

SCALE: NONE

LUMINARIE SCHEDULE

LABEL	MANUFACTURE	MODEL	QTY
LP	LSI INDUSTRIES	SLM-LED-12L-SIL-FT-40-70CRI	5
WP	LSI INDUSTRIES	XWM-3-LED-06-40	8

SITE UTILITY NOTES

1. THE LOCATION AND ELEVATION OF EXISTING UTILITIES SHALL BE VERIFIED IN FIELD PRIOR TO INSTALLATION OF ANY NEW PIPE LINES AND ALL CONFLICTS SHALL BE BROUGHT TO THE ENGINEER'S ATTENTION. DRAWINGS DO NOT PURPORT TO SHOW ALL EXISTING UTILITIES.

2. LINES UNDERGROUND SHALL BE INSTALLED, TESTED AND APPROVED BEFORE BACKFILLING.

3. CONTRACTOR SHALL BE RESPONSIBLE FOR ANY NECESSARY RELOCATION OF EXISTING UTILITIES SUCH AS POWER AND TELEPHONE POLES AND THE COORDINATION OF SUCH THE PROPER UTILITY OWNER.

4. THE CONTRACTOR SHALL BE RESPONSIBLE FOR MAINTAINING A MARKED-UP SET OF DESIGN DRAWINGS SHOWING "AS-BUILT" CONDITIONS. THESE "RECORD DRAWINGS" SHALL BE MADE AVAILABLE TO THE DESIGNER AND/ OR THE CITY INSPECTOR UPON REQUEST. THE MARK-UPS SHALL BE AT THE SITE AT ALL TIMES AND SHALL BE UTILIZED TO DEVELOP FINAL RECORD

5. CONTRACTOR SHALL MARK ALL UNDERGROUND UTILITIES PRIOR TO CONSTRUCTION.

6. ALL PROPOSED UTILITIES SHALL BE LOCATED UNDERGROUND.

PHOTOMETRIC NOTES

1. LUMINARIES MUST BE SHIELDED TO LIMIT GLARE, SKY GLOW, AND LIGHT TRESPASS CASE BY EMISSION FROM LUMINARIES.

2. NEGATIVE IMPACTS OF THE SITE LIGHTING ON NEIGHBORING PROPERTIES WERE REDUCED VIA THE FOLLOWING METHODS:

1. LED LUMINAIRE FIXTURES WERE UTILIZED BECAUSE OF THEIR DIRECTIONAL LIGHTING CHARACTERISTICS WHICH LIMITS EXCESS LIGHT ON ADJACENT PROPERTIES

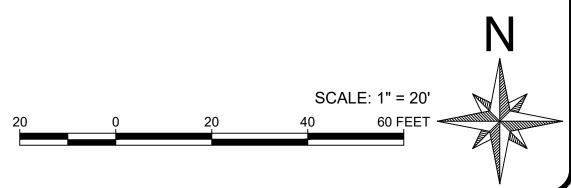
2. A CAREFUL PHOTOMETRIC ANALYSIS WAS PREFORMED TO ENSURE ADEQUATE LIGHTING ON THE SITE AND TO ENSURE THAT PROPER LEVELS WERE ACHIEVED AT THE BOUNDARY OF THE PROPERTY (AGI32 18.2 ILLUMINATION ENGINEERING SOFTWARE WAS USED FOR THIS ANALYSIS)

3. PARKING LIGHTING SHALL BE MOUNTED AT 25'-0".

4. WALL PACK LIGHTING SHALL BE MOUNTED AT 15'-0".

PHOTOMETRIC DISCLAIMER

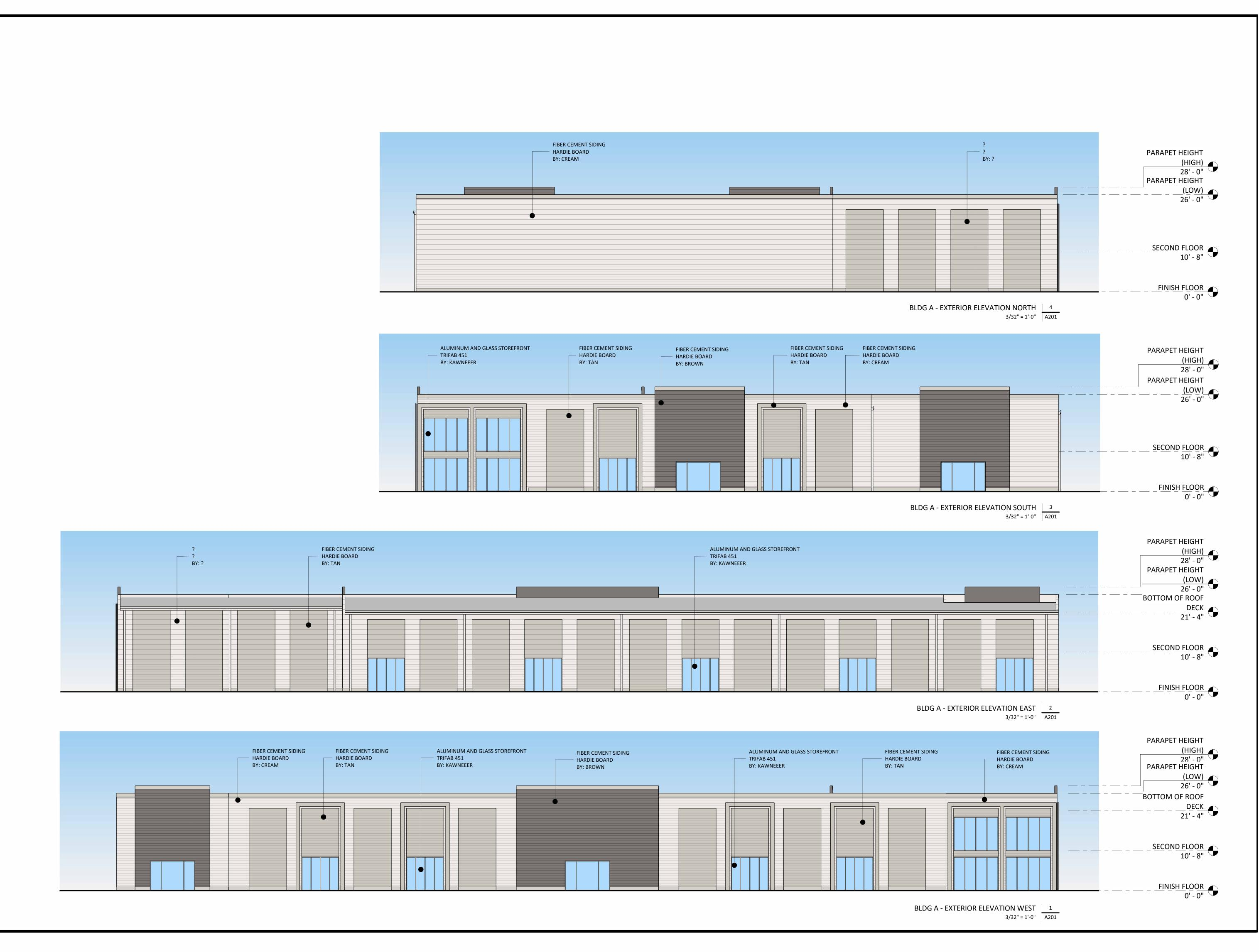
PHOTOMETRIC VALUES ARE A COMPUTER GENERATED PREDICTION OF THE AMOUNT OF LIGHT FOR THIS SPECIFIC PROJECT. THIS PREDICTION DOES NOT TAKE INTO ACCOUNT SITE ELEVATIONS OR CHANGES IN GRADE. IT IS BASED ON THE SPECIFIC FIXTURES LISTED IN THE LUMINAIRE SCHEDULE. OTHER FACTORS THAT CAUSE ACTUAL LIGHT LEVELS TO DIFFER FROM THE LIGHT LEVELS PREDICTED INCLUDE, BUT ARE NOT LIMITED TO, ELECTRICAL SUPPLY, EQUIPMENT TOLERANCES, INSTALLATION DETAILS, LAMP/BALLAST INTERACTION, THERMAL FACTORS, OBSTRUCTIONS, AND OTHER FACTORS BEYOND THE DESIGNER'S



23413

MARCH 11, 2024

REVISIONS




ARCHITECTURE & DESIGN

WWW.H2ACO.COM

ISSUED FOR CONSTRUCTION

COPYRIGHT NOTICE. NO PART OF THIS DOCUMENT MAY BE REPRODUCED OR TRANSMITTED IN ANY FORM OR BY ANY MEANS, ELECTRONIC, MECHANICAL, PHOTOCOPYING, RECORDING, OR OTHERWISE, WITHOUT PRIOR WRITTEN PERMISSION OF H2A CORPORATION.



EXTERIOR ELEVATIONS
STORAGE TEMPLATE
V. PIKE PLACE AVE. ANYTOWN, GA 45896

DRAWING TITLE
PROJECT

ISSUES / REVISIONS
DESCRIPTION

PROJECT NO: 2023-0026

DATE: 12-19-2023

SCALE: 3/32" = 1'-0"

DRAWN BY: PH
CHECKED BY: PH

A201







Government Services Center 178 Sams Street Decatur, GA 30030 www.dekalbcountyga.gov/planning 404-371-2155 (o); 404-371-4556 (f)

Chief Executive Officer
Michael Thurmond

DEPARTMENT OF PLANNING & SUSTAINABILITY

Interim Director Cedric Hudson

PRE-APPLICATION FORM REZONE, SPECIAL LAND USE PERMIT, MODIFICATION, AND LAND USE

(Required prior to filing application: signed copy of this form must be submitted at filing)

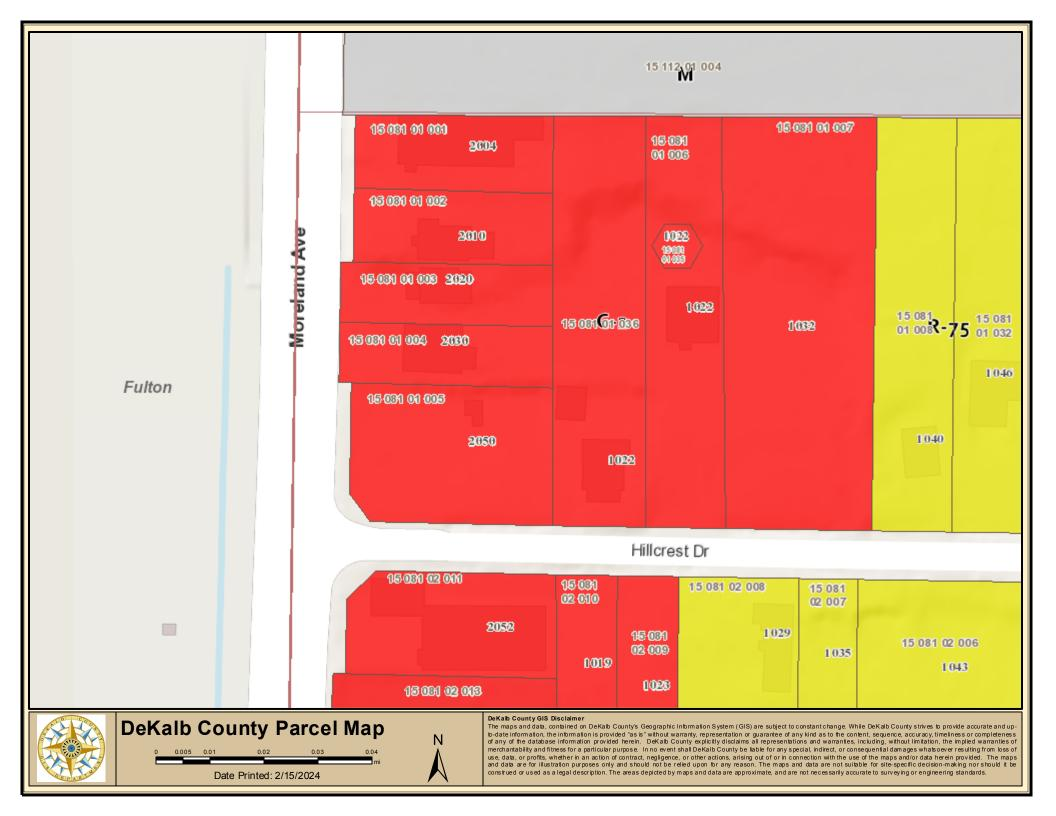
Applicant Name:	Phone:	Email:		
Property Address:				
Tax Parcel ID:	Comm. District(s): _	Acreage:		
Existing Use:	isting Use: Proposed Use:			
Supplemental Regs:	Overlay District:	DRI:		
Rezoning: Yes No	_			
Existing Zoning:	Proposed Zoning:	_ Square Footage/Number of	Units:	
Rezoning Request:				
Land Use Plan Amendment: Y	es No			
Existing Land Use:	Proposed Land Use:	Consistent	Inconsistent	
Special Land Use Permit: Yes No Article Number(s) 27				
Special Land Use Request(s):				
Major Modification:				
Existing Case Number(s):				
Condition(s) to be modified:				
				

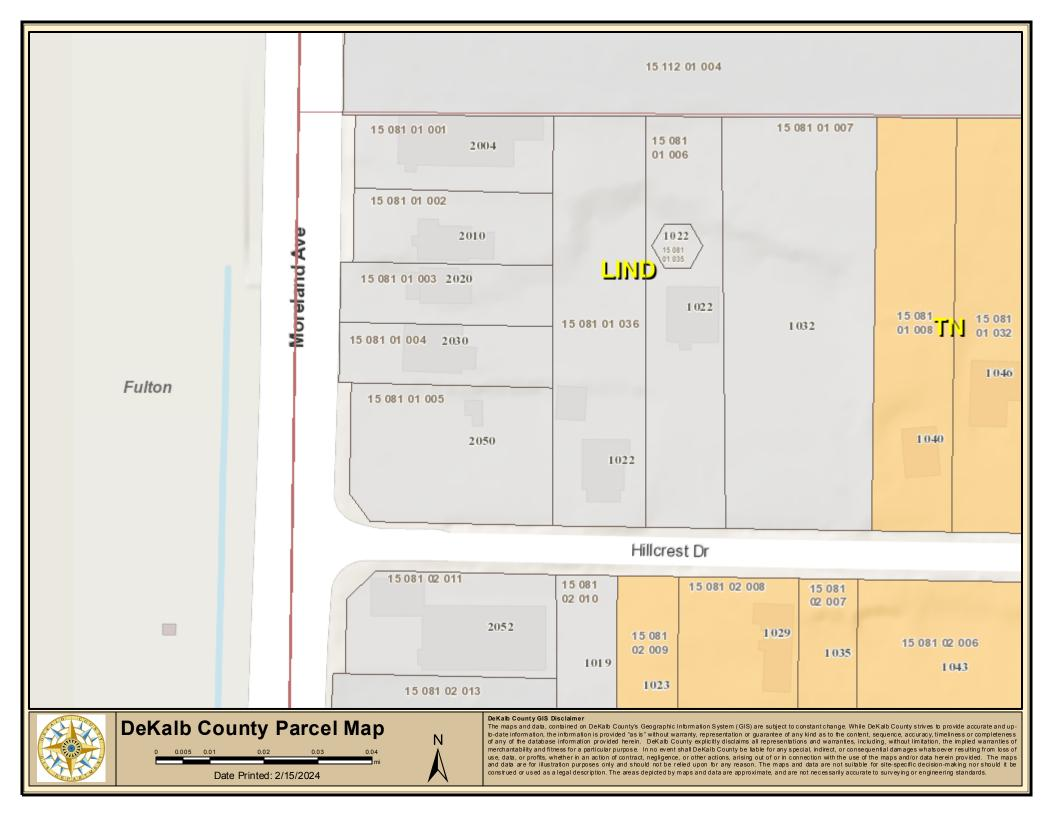


DEPARTMENT OF PLANNING & SUSTAINABILITY

WHAT TO KNOW BEFORE YOU FILE YOUR APPLICATION

Pre-submittal C	ommunity Meeting:	Review Calendar Dates:	PC:BOC:	
Letter of Intent:	Impact Analysis:	Owner Authorization(s):	Campaign Disclosure:	
Zoning Condition	ons: Community	Council Meeting:	Public Notice, Signs:	
Tree Survey, Co	onservation: Land	Disturbance Permit (LDP): _	Sketch Plat:	
Bldg. Permits:	Fire Inspection:	Business License:	State License:	
Lighting Plan: _	Tent Permit:	Submittal Format: NO STA	PLES, NO BINDERS PLEASE	
		Review of Site Plan		
Density:	Density Bonuses:	Mix of Uses:	Open Space:	_
Enhanced Open	Space: Setbac	ks: front sidess	side corner rear	
Lot Size:	_ Frontage:S	Street Widths: Land	dscape Strips:	
Buffers:	_ Parking Lot Landscaping:	Parking - Auto:	Parking - Bicycle:	
Screening:	Streetscapes:	Sidewalks:Fencir	g/Walls:	
Bldg. Height: _	Bldg. Orientation:	Bldg. Separation:B	ldg. Materials:	
Roofs: F	enestration: Façade	e Design: Garages:	Pedestrian Plan:	
Perimeter Land	scape Strip:			
Possible Varian	ces:			
Comments				
Comments.				
Planner:	Date:			
		FILING FEES		
REZONING: RE, RLG, R-100, R-85, R-75, R-60, MHP, RSM, MR-1 RNC, MR-2, HR-1, HR-2, HR-3, MU-1, MU-2, MU-3, MU-4, MU-5 OI, OD, OIT, NS, C1, C2, M, M2		\$500.00		
		\$750.00 \$750.00		
LAND USE MAP	AMENDMENT		\$500.00	
SPECIAL LAND			\$400.00	









use, data, or profits, whether in an action of contract, negligence, or other actions, arising out of or in connection with the use of the maps and/or data herein provided. The maps and data are for illustration purposes only and should not be relied upon for any reason. The maps and data are not suitable for site-specific decision-making nor should it be construed or used as a legal description. The areas depicted by maps and data are approximate, and are not necessarily accurate to surveying or engineering standards.