DeKalb County

DeKalb County Department of Planning & Sustainability

330 Ponce De Leon Avenue, Suite 500 Decatur, GA 30030

(404) 371-2155 / plandev@dekalbcountyga.gov

Planning Commission Hearing Date: July 10, 2018, 6:30 P.M. Board of Commissioners Hearing Date: July 24, 2018, 6:30 P.M.

STAFF ANALYSIS

| Case No.: | CZ-18-22125 | Agenda #: D. 4 |
|-----------|-------------|----------------|
|-----------|-------------|----------------|

Location/Address: 3458, 3468, and 3478 Mountain Drive Commission District: 4 Super District: 6

Parcel ID(s): 15-251-01-020, -027, & -028

Request: A Major Modification of conditions of zoning pursuant to CZ-15-19943, for a mixed

commercial, multifamily residential, and single-family residential development in an MU-5 (Mixed Use-5) district. The requested Major Modification would allow changes to the mixture of uses and housing types in the proposed development and change the layout of

streets and buildings on the site plan.

Property Owner(s): Avondale Park, LLC

Applicant/Agent: Carlos Arenas/Avondale Park, LLC

Acreage: 9.32 acres

Existing Land Use: Undeveloped, wooded

Surrounding Properties: To the northwest, north, and northeast: the Oak Creek Apartment Homes; to the east:

the DeKalb County Tax Commissioner's Office; to the southeast: DeKalb County Juvenile Court; to the south and southwest: the Park Plaza office park; to the west: the Farrar

Court single-family subdivision.

Adjacent Zoning: North: MR-2 South: O-I East: C-1 West: R-75 Northeast: MR-2 Northwest: MR-2

Southeast: O-I Southwest: O-I

Comprehensive Plan: RC (Regional Center) X Consistent Inconsistent

| Proposed Density: 7.5 units/acre | Existing Density: N.A. (undeveloped) |
|---|--|
| Proposed Units/Square Ft.: 70 units/184,800 s.f. nonresidential floor area | Existing Units/Square Feet: N.A. (undeveloped) |
| Proposed Lot Coverage: Not applicable Proposed Open Space: 21.6% | Existing Lot Coverage: None (undeveloped) |

Zoning History: In 2015, the Board of Commissioners approved a redevelopment proposal for the site, pursuant to CZ-15-19943, which consisted of 11 single-family lots, 35 townhome units, 60 multifamily residential units, 149,100 square feet of office space, and 35,700 square feet of retail space. The BOC approved conditions

regarding the site plan, a buffer on the west side of the property, the landscape plan, light fixtures, runoff and sedimentation, stormwater management, open space, floor area of residential units, building form, and allowed uses. The conditions are included in the staff recommendation at the end of this report.

Because of its proximity to a MARTA station, the proposal was reviewed by the ARC as an "Area Plan" and was approved with no zoning conditions. A letter from MARTA dated May 20, 2016, states: "The pedestrian network along Mountain Drive to the station is poor. No sidewalks currently exist along Mountain Drive in front of the development. We urge the developer to work with the local jurisdiction, GDOT, and MARTA to improve the pedestrian connections to the station along Mountain Drive." Similar conditions exist today, except that the current development proposal includes sidewalks along the front of the property. However, there appears to be no safe way for pedestrians to cross from the north side of Mountain Drive to the MARTA station entrance on the south side of Mountain Drive.

The 2015 proposal rezoned the property from C-1 (Local Commercial) to PC-3 (Pedestrian Community). PC-3 was converted to MU-5 when the zoning map was updated in September, 2015. The property acquired the C-1 classification in 1985 when the Board of Commissioners rezoned the property from R-75 with no conditions.

The applicant has requested the Major Modification to allow changes to the mixture of uses and housing types in the proposed development, compared to the 2015 site plan. During the deferral period, the application has been revised to increase the office and retail square footage back to 2015 amounts and decrease the residential units. The revisions are as follows:

- Reduced residential from 271 townhome and live-work units to 70 units, consisting of 19 single-family detached units and 51 fee-simple, single-family attached townhomes;
- Revised the layout of the townhomes so that 41 units are now located 15 36 feet from the west property line and 10 units are located 10 feet from the west property line. Formerly, 39 townhomes were located 10 feet from the west property line, forming almost a solid wall along the west side of the site.
- Increased office square footage from 84,000 square feet to 149,100 square feet;
- Decreased retail square footage from 115,200 square feet to 35,700 square feet;
- Indicated that stormwater detention would be accomplished in underground pipes, located beneath the largest park and the smaller park in necessary.

The following table compares the current proposal (as revised since May) with the 2015 proposal.

| Current Proposal | 2015 Proposal |
|---|---|
| Residential Uses: (Total units) | Residential Uses: |
| 19 single-family detached homes | 35 single-family attached townhomes |
| 51 fee-simple attached townhomes | 60 multi-family units |
| Total: 70 units | 11 single-family detached units |
| | Total: 106 units |
| Non-residential Uses: | Non-residential Uses: |
| Office – 149,100 s.f. | Office 149,100 s.f. |
| Retail – 35,700 s.f. | Retail – 115,200 s.f. |
| Open Space: | Open Space: |
| 21.6% | 20.1% |
| All residential units w/in .25 mile from park | All residential units w/in .25 mile from park or square |

PROJECT ANALYSIS

The subject property is a 9.32 acre site on the north side of Mountain Drive, a four-lane collector. The property is comprised of three parcels that appear to have once been developed with single-family homes. Although the properties are vacant, the remnants of three driveway entrances from Mountain Lane, and cleared areas, approximately 150 feet from each front property line, indicate that homes were formerly located on the parcels. Around the cleared areas, the lots are densely wooded.

The property is located slightly less than a quarter of a mile northeast of the Kensington-Memorial Drive MARTA station. It is included in the 2035 Comprehensive Plan as part of the "Business Lifestyle Center Tier", which suggests use for office space or office-related land uses. It was not included in the 2013 Kensington-Memorial Drive LCI Supplement (which followed a 2002 LCI study), but was shown to be adjacent to a mixed office and commercial center. Adjoining and surrounding land uses include the DeKalb County Tax Commissioner's office to the east, the Park Plaza office park across Mountain Drive to the south, single-family residential developments to the west, and the Avondale Hills mixed use development, under construction, to the west.

The modified proposal under consideration consists of 70 residential units, two buildings that each contain 74,550 square feet of office space and 1,500 square feet of retail, a 31,200 square foot retail building located at the front of the site, and a 1,500 square foot retail building in the larger of two parks. A 36,560 square foot park is located at the front third of the site, and a 9,255 square foot park is located in the rear third of the site. 290 spaces for non-residential uses are provided in a parking deck; 56 surface spaces for non-residential parking are provided next to the non-residential buildings and the larger park. Vehicular access to the site is provided by two curb cuts on Mountain Drive. Interior vehicular circulation is provided by 16 – 28-foot wide private streets and alleys. All except ten of the townhome units have a pedestrian circulation system that allows the front doors to face one of the parks or the front of another townhome.

The townhomes are proposed to be a maximum of 35 feet high. Although the majority of units along the western property line are farther away from the property line than shown on the previous site plan, they still need to be screened with a combination evergreen landscape screen and opaque wall. In addition, because the rear yards of the single-family homes on the eastern side of the site will overlook the County Tax Commissioner's office and parking lot, they should be screened to provide privacy to the residents of the homes.

Staff has advised the developer that if any of the buildings are more than 30 feet high, the International Fire Code requires adjoining streets to have a paved width of at least 26 feet. Because some of the streets and alleys are 16 and 24 feet wide, some modifications to the site plan might be necessary when the plan is reviewed by Fire Department staff for the land development permit.

Access and Transportation Considerations

The Transportation Division of Public Works has commented that Mountain Drive has adequate capacity to absorb vehicular traffic that is expected to be generated by the proposed development. The Georgia Regional Transportation Authority (GRTA) approved the Area Plan Review for the 2015 mixed-use development, which included more office and commercial space, without transportation conditions. However, the County's Transportation Division reviewed the 2015 proposal and recommended that two lanes be removed from Mountain Drive, as follows: "Provide the traffic study and the conceptual design for a road diet (road lanes reduced) on Mountain Drive to include the removal of two vehicular lanes and the addition of bicycle lanes and enhanced pedestrian crosswalks to the Kensington MARTA station based on CTP Project 6031 prior to the issuance of any land disturbance permits." These or similar improvements are not included in the list of currently-funded SPLOST projects, which appears to be the only funding source for such projects at this time. The proposal for the development was submitted to the Transportation Division, which recommends that the developer extend a

sidewalk along the front of the property to the stub of a sidewalk that ends approximately 70 feet east of the driveway to the Tax Commissioner's building. From there, pedestrians may walk to the intersection of Mountain Drive and Memorial Drive and then on a sidewalk along the north side of Memorial Drive to the Kensington-Memorial MARTA station.

LAND USE AND ZONING ANALYSIS

Section 27-832 of the Zoning Ordinance, "Standards and factors governing review of proposed amendments to the official zoning map" states that the following standards and factors shall govern the review of all proposed amendments to the zoning maps.

A. Whether the zoning proposal is in conformity with the policy and intent of the comprehensive plan:

The mixture of non-residential and residential uses in the proposal is consistent with the following policies of the 2035 Comprehensive Plan: "Create compact mixed use districts and reduce automobile dependency and travel to obtain basic services." (Regional Center Character Area Policy No. 5) and "Allow increased density to encourage urban lifestyles that support mixed use in activity centers." (Land Use Policy No. 3)

B. Whether the zoning proposal will permit a use that is suitable in view of the use and development of adjacent and nearby properties:

The zoning proposal will permit development of a mixed-use project that is suitable in consideration of its location across the street from a MARTA station. If adequately screened, it will be compatible with the adjoining single-family properties to the west.

C. Whether the property to be affected by the zoning proposal has a reasonable economic use as currently zoned:

The property has reasonable economic use as currently zoned; however the site plan under consideration is preferable to the site plan approved in 2015.

D. Whether the zoning proposal will adversely affect the existing use or usability of adjacent or nearby property:

Staff has recommended that the townhomes along the west property line and the single-family homes along the east property line be screened with a combination evergreen screen and solid fence. If developed in accordance with these recommendations, the proposal is not expected to adversely affect the use or usability of the single-family properties that adjoin the west property line of the subject site, and the single-family properties will be more livable. The residential lots at the north end of the site are compatible with the multifamily residential development on the adjoining property to the north.

E. Whether there are other existing or changing conditions affecting the use and development of the property, which give supporting grounds for either approval or disapproval of the zoning proposal:

The proposal is consistent with the 2013 Kensington Livable Centers Initiative (LCI) Study, which calls for mixed use development near the Kensington-Memorial MARTA station. The residential component of the development is expected to increase the number of MARTA riders, thereby supporting the MARTA rapid transit system.

F. Whether the zoning proposal will adversely affect historic buildings, sites, districts, or archaeological resources:

No historic buildings, sites, districts, or archaeological resources are located on the property or in the surrounding area.

G. Whether the zoning proposal will result in a use which will or could cause an excessive or burdensome use of existing streets, transportation facilities, utilities, or schools:

Comments by the Transportation Division in 2015 and, more recently, by the Traffic Engineering Division, indicate that the surrounding street system will not be excessively burdened by traffic that would be generated by the proposed development. The DeKalb County School Board has commented that there is adequate capacity in the designated high, middle, and elementary schools to accommodate new students who are expected to live in the development.

H. Whether the zoning proposal adversely impacts the environment or surrounding natural resources:

The 2035 Comprehensive Plan identifies shrinking green spaces due to development as a continuing trend. It contains a goal to "Preserve trees and other natural resources to protect the environment." (Natural Resource Policy No. 4) The tree ordinance allows the replacement of 8-inch or larger trees with 4-inch trees, and allows the arborist to determine the number of replacement trees as "the maximum number of trees that can be sustained on the parcel less the impervious area on the parcel." (14-39(m))

Compliance with District Standards:

| MU-5 STANDARD | REQUIRED/ALLOWED | PROVIDED/PROPOSED | COMPLIANCE |
|---|---|--|--|
| MAX. D.U.s/ACRE (BASE, W/BONUSES) | Base: 40 d.u.s/acre; w/bonuses: 60 d.u.s/ac. | 7.5 units/acre | Yes |
| MIN. STREET FRONTAGE | 50 | 358 | Yes |
| OVERALL SITE SETBACK | Rear: Min. 10 ft. | 10 ft. | Yes |
| MIN. OPEN SPACE (corrected) | 10% of total parcel acreage All residential units w/in .25 mile from park | 21.6% All units w/in 305 ft. from park or closer | Yes Yes |
| MIN. TRANSITIONAL BUFFER | 50 ft. with fence | 10 feet | Variance will be necessary for some portions of the buffer along the west property line. |
| MIX OF USES (SQUARE FOOTAGE OF BUILDING(S)) | Min. 20% non-residential | 36.03% non-residential | Yes |
| BUILDING SEPARATION | As per Fire Code | S-F detached: 14 ft. Townhomes: 10 ft. – 45 ft. | Will be determined at bldg. permit review |

| MU-5 STANDARD | REQUIRED/ALLOWED | PROVIDED/PROPOSED | COMPLIANCE |
|---|---|---|--|
| MIN. LOT AREA, WIDTH, MAXIMUM LOT COVERAGE | Single-family residential: Not allowed in MU-5 but approved as part of the 2015 proposal | Single-family residential: 3,500 s.f.; 35 ft. width; 55% lot coverage | Compliance cannot be determined; single-fam. approved as part of the 2015 proposal |
| | Townhomes: Not applicable to proposed feesimple townhomes. | Townhomes: Not applicable | Not applicable |
| MINIMUM UNIT SIZE | S-F detached: Not allowed in MU-5 but approved as part of the 2015 proposal | S-F detached: Not allowed in MU-5 but approved as part of the 2015 proposal | Yes |
| | S-F attached: 850 s.f. | S-F attached: 850 s.f. | |
| PARKING | Retail: min. 1/500 sf.; max. 1/200 s.f. = min. 71.4; max. 178.5 | | |
| | Office: min. 1/500 sf.; max. 1/250 sf = min. 298; max. 596 | | |
| | Combined retail and office parking: min. 369; max. 775 (25% reduction for MARTA proximity = min. 276 spaces; max. 581 spaces) | Combined retail and office parking = 348 spaces | Yes |
| | S-F Attached: min. 1.25/unit = 64 spaces; max. 3.25/unit = 166 spaces | S-F Attached: 1.45 spaces/unit = 102 spaces | Yes |
| | S-F Detached: min. 2/unit; max. 4/unit = min. 38; max. 76 | S-F Detached: 4/unit = 38 spaces | Yes |
| | Bicycle parking: 1 space/20 vehicular parking spaces = 24 spaces | No information provided re: bicycle parking | Bicycle parking must be provided or a variance must be granted. |
| TREE ISLANDS IN PARKING LOT | One island for every 10 pkng. spaces = one island required in surface pkng. lot | Four islands shown on site plan | Yes |

| MU-5 STANDARD | REQUIRED/ALLOWED | PROVIDED/PROPOSED | COMPLIANCE |
|--|---|--|---|
| MAX. BLDG. HEIGHT w/out bonuses) | Mixed use, non-residential: 8 stories or 100 ft., whichever is less | Mixed use: max. 8 stories | Yes |
| | S-F Attached: max. 35 ft. | S-F Attached: max. 35 ft. | Yes |
| TRANS'L HEIGHT PLANE | Applicable if subject property adjoins an "R" district such as the R-75 district to the west. | Information not provided. | Information not provided; however, limitation of the height to no more than 35 feet will enable compliance. |
| PERIMETER LANDSCAPE STRIP (Sec. 5.4.4(C)) | Min. 5 ft. wide; required along north property line | Not drawn but buildings are 11.5 – 20 feet from property line. | A five-foot strip next to the property line must be landscaped, or a variance must be obtained. |
| ACCESS POINTS | 1 access point | Two access points | Yes |

STAFF RECOMMENDATION: APPROVAL WITH CONDITIONS

The mixture of non-residential and residential uses in the proposal is consistent with the following policies of the 2035 Comprehensive Plan: "Create compact mixed use districts and reduce automobile dependency and travel to obtain basic services." (Regional Center Character Area Policy No. 5) and "Allow increased density to encourage urban lifestyles that support mixed use in activity centers." (Land Use Policy No. 3) Comments by the Transportation Division in 2015 and in May 2018, indicate that the surrounding street system will not be excessively burdened by traffic that would be generated by the proposed development. The DeKalb County School Board commented that there is adequate capacity in the designated high, middle, and elementary schools to accommodate the new students who were expected to live in the previously-proposed development for the May zoning cycle, which contained 201 more units than the current proposal as revised. Therefore, the Department of Planning and Sustainability recommends "Approval" with the following conditions. The conditions have been revised to be relevant to the modified site plan and to eliminate redundancy or reiteration of established procedures of the Department of Planning & Sustainability.

NEXT STEPS

Following an approval of this zoning action, one or several of the following may be required:



- Land Disturbance Permit (Required for of new building construction on non-residential properties, or land disturbance/improvement such as storm water detention, paving, digging, or landscaping.)
- **Building Permit** (New construction or renovation of a building (interior or exterior) may require full plan submittal or other documentation. Zoning, site development, watershed and health department standards will be checked for compliance.)



- **Certificate of Occupancy** (Required prior to occupation of a commercial or residential space and for use of property for a business. Floor plans may be required for certain types of occupants.)
- **Plat Approval** (Required if any parcel is being subdivided, re-parceled, or combined. Issued "administratively"; no public hearing required.)



- **Sketch Plat Approval** (Required for the subdivision of property into three lots or more. Requires a public hearing by the Planning Commission.)
- Overlay Review (Required review of development and building plans for all new construction or exterior modification of building(s) located within a designated overlay district.)
- **Historic Preservation** (A Certificate of Appropriateness is required for any proposed changes to building exteriors or improvements to land when located within the Druid Hills or the Soapstone Geological Historic Districts. Historic Preservation Committee public hearing may be required.)
- **Variance** (Required to seek relief from any development standards of the Zoning Ordinance. A public hearing and action by the Board of Appeals are required for most variances.)
- Minor Modification (Required if there are any proposed minor changes to zoning conditions that were approved by the Board of Commissioners. The review is administrative if the changes are determined to be minor as described by Zoning Code.)
- **Major Modification** (Required submittal of a complete zoning application for a public hearing if there are any proposed major changes to zoning conditions that were approved by the Board of Commissioner for a prior rezoning.)
- **Business License** (Required for any business or non-residential enterprise operating in Unincorporated DeKalb County, including in-home occupations).
- Alcohol License (Required permit to sell alcohol for consumption on-site or packaged for off-site consumption. Signed and sealed distance survey is required. Background checks will be performed.)

Each of the approvals and permits listed above requires submittal of application and supporting documents, and payment of fees. Please consult with the appropriate department/division.

- 1. The 9.32 acres tract (the "Project Site") project site shall be developed in general conformity with the location of streets, land uses and buildings as shown on the conceptual site plan "Proposed Development at Avondale Park", prepared by Proterra Development LLC, dated June13, 2018. A screen shall be installed along the entire length of the west property line and at the rear property lines of the single-family homes along the east property line, which shall consist of 1) an opaque fence with the finished side facing outwards and with a height of a minimum of six feet and 2) sufficient numbers of the following trees to provide a solid screen at maturity: arbor vitae, cryptomeria, or giant arbor vitae. The latter shall be added to existing trees where existing trees help provide a screen. The area within which the screen shall be established shall not be disturbed except where necessary to remove bamboo or other invasive plants. attached Exhibit A as Buildings A, A1, B, C, D, & E and entitled Avondale Park and dated November 13, 2015. Provide a transitional buffer between zero and twenty five feet wide between the alley of the proposed townhomesand the western property line (abutting the Farrar Court single-family subdivision) as shown on the conceptual plan. Existing trees within the transitional buffer shall be preserved and supplemented with newtrees to form an effective visual screen as approved by the County Arborist prior to the issuance of any Land-Disturbance Permits. The buffer along the western property line from townhouse 18 to the southeast corner of parcel 15, 251, 01, 016 shall be an undisturbed buffer of at least 25, feet and shall not be graded. The onlyexception for grading in this undisturbed buffer shall be to remove bamboo which is spreading eastwardfrom one lot on Farrar Court. Invasive species may be removed from the buffer and additional plantings can be added to form a visual screen. Where invasive species [are] removed from the buffer, special consideration shall be given to prevent erosion and sedimentation during construction. An 8-foot tallopaque wooden fence shall be installed along the north and west property line.
- 2. The landscape plan will be in substantial compliance to Exhibit E Avondale Park. comply with Article 5 and Chapter 14 of the DeKalb County Code. Preferred trees for streetscaping within the development are white oak, shumard red oak, southern red oak, or northern red oak. Trees planted for recompense of removed trees shall be planted within the If trees are replaced in the buffer, the preferred trees are one of or a combination of white oak, shumard red oak, southern red oak, or northern red oak. These are also the preferred trees for street trees within the development. The final landscaping plan shall be approved by the County arborist and [shall] take into consideration the recompense required under the tree ordinance. Within the development street trees may be planted off the right-of-way if they would otherwise interfere with buried utilities. Recompense should take place within the immediate vicinity of the development along Mountain Drive or along Farrar Court.
- 3. Comply with Sketch Plan requirements for subdivision prior to the issuance of a Land Disturbance Permit.
- 4. An outdoor lighting plan shall be submitted, reviewed, and approved by the Planning and Sustainability Department for compliance to the regulations of Section 27-5.6.1 of the County Code prior to the issuance of any building permits. The residential fixtures will be the "Savannah" lamp. Lighting shall be established such that no direct light is cast upon or adversely affects adjacent properties and roadways. Light fixtures shall limit direct rays onto adjacent residential properties. All lighting fixtures (luminaries) shall be cutoff luminaries whose source is completely concealed with an opaque housing. Fixtures shall be recessed in the opaque housing. Drop dish refractors are prohibited. Approval of the lighting fixtures will be subject to review by the Planning and Sustainability Department.

- 5. During construction, the Developer shall post a contact phone number that nearby residents can call to discuss development and construction issues. The developer shall use temporary Best Management Practices (BMPs) for run off and temporary sedimentation storage in compliance with Section 14.38 (Soil Erosion and Sediment Control) subject to approval of the Land Development Division of the Planning and Sustainability Department. If the Land Development Division determines that the property owners of Farrar Court (in particular those who will not have the benefit of an undisturbed buffer) are susceptible to damage from erosion, the Department may require, at a minimum, additional row(s) of silt fencing and bales of straw to protect the adjacent properties.
- 6. Provide compliance with Section 14-40 and Section 14-42 of the DeKalb County Code regarding storm water management and water quality control as approved by. [incomplete]
- 7.6. A minimum of 20% open space shall be provided. A minimum of 7.6% of the open space shall be provided in pedestrian usable parks or squares. Open space and park space shall be as shown on the site plan cited in Condition No. 1.
- 8.7. The townhomes shall have a minimum floor area of 1,200 square feet.
- 9.8. All residential buildings shall be designed to have a pitched roof.
- 10.9. The building materials shall be those listed in Exhibit B Construction Details [of CZ-15-19943]. The building elevations shall [be substantially similar to those depicted in] Exhibit C and Exhibit D [of CZ-15-19943]. The rear elevations of the stacked flats and the commercial buildings shall be similar to the front facades and [shall be] comprised of similar materials. The facades of the parking decks shall be consistent with the remainder of the building and [shall] use the same buildings materials. The side elevations of all residential buildings shall not be solid, and will shall have windows and architectural detailing as required in Section 27-5.6(I)(1) of the County Code.
- 11.10. Commercial uses [shall be] limited to [those permitted in the] NS (Neighborhood Shopping) uses. The following uses are prohibited within the Project Site:
 - a. Animal hospital, veterinary clinic, or boarding or breeding kennels
 - b. Convent or monastery
 - c. Private elementary, middle, or high school
 - d. Hotel, motel, extended stay hotel/motel, or boarding or rooming house
 - e. Movie theater or bowling alley
 - f. Farm or garden supply store
 - g. Liquor store, including retail liquor store as accessory use to hotels, motels and high rise office building
 - h. Adult entertainment establishment or adult service facility
 - i. Nightclubs or late-night establishments
 - j. Coin-operated laundry or dry-cleaning store (specifically excluding dry-cleaning pressing establishments or pick-up stations and coin-operated laundry facilities within the interior of any multi-family apartment building)
 - k. Home appliance repair or service establishment
 - I. Special events facility
 - m. Drive-through facility (other than dry-cleaning pick-up station)
 - n. Pawn shop
 - o. Check cashing establishment
 - p. Place of worship
 - q. Convenience store
 - r. Gas station

- 11. Maximum building height of Buildings D and E shall be three stories. Maximum building heights of Buildings B and C non-residential buildings shall be eight stories. Maximum building height of Building A shall be two stories, and maximum building height of Building A1 shall be one story. Locations of Buildings A, A1, B, C, D, and E shall be in general compliance with the locations shown on the concept plan Exhibit A entitled "Avondale Park and dated 11/13/15. The only deviation of these building locations pertains to Building A, which can be shifted to more closely align to the curve of Mountain Drive. The townhomes along the west side of the site shall be no more than 35 feet high.
- Subject to Georgia Department of Transportation approval, the developer shall provide and maintain a 6-foot wide sidewalk and a 10-foot wide landscape strip within the Mountain Drive right-of-way prior to the issuance of any certificates of occupancy. Within the landscape strip, the developer shall provide a minimum of one street tree for every 50 feet of street frontage along Mountain Drive or as approved by the County Arborist so long as there are a minimum of seven trees.
- 13. Refuse areas shall be screened from public streets and shall be fenced or screened with a combination of material[s] and colors to match building materials of primary buildings.
- 14. Recycle collection bins shall be provided for the tenants residing in the townhome and multifamily buildingsresidents.
- Limit access to two access points on Mountain Drive. Locations of curb cuts is subject to GDOT permits. Written confirmation of approval from Georgia Department of Transportation (GDOT) and the Transportation Division of Public Works is required prior to the issuance of any Land Disturbance Permits. No direct vehicular access shall be permitted from the subject property to Farrar Court.
- Provide the traffic study and the conceptual design on Mountain Drive from Covington Highway to Memorial Drive to include the removal of two vehicular lanes and the addition of bicycle lanes and enhanced pedestrian crosswalks across Mountain Drive to reach the subject property, Farrar Court and the Kensington MARTA station based on CTP Project 6031 prior to the issuance of an Land Disturbance Permits subject to approval of the Georgia Department of Transportation and the Transportation Division of Public Works.
 [Note: Traffic study was completed.]
- 17.16. Secure bicycle storage lockers shall be provided within the parking deck of the stacked flat-multi-family residential buildings. The space shall be sufficient for a minimum of 20 bikes.
- 18.17. No more than two one ground signs shall be permitted on the along. Mountain Drive frontage shall be permitted. The ground sign shall be a and they will be monument style signs with a base and framework made of brick or stone and a maximum height of 6 feet.
- 19.18. The approval of this rezoning application by the Board of Commissioners has no bearing on the requirements for other regulatory approvals under the authority of the Historic Preservation Commission, the Zoning Board of Appeals, or other entity whose decision should be based on the merits of the application under review by such entity.
- 20.19. A sidewalk shall be extended from the east property line of the subject property to the sidewalk stub located approximately 70 feet from the eastern edge of the driveway into the Tax Commissioner's office.
- 21.20. In order to save as many significant trees as possible, utilities shall be installed by tunneling under tree roots, subject to approval or waiver by the County Arborist.

For recommended conditions without redlining, see the next page.

- 1. The project site shall be developed in general conformity with the location of streets, land uses and buildings as shown on the site plan "Proposed Development at Avondale Park", prepared by Proterra Development LLC, dated June 13, 2018. A screen shall be installed along the entire length of the west property line and at the rear property lines of the single-family homes along the east property line, which shall consist of 1) an opaque fence with the finished side facing outwards and with a height of a minimum of six feet and 2) sufficient numbers of the following trees to provide a solid screen at maturity: arbor vitae, cryptomeria, or giant arbor vitae. The latter shall be added to existing trees where existing trees help provide a screen. The area within which the screen shall be established shall not be disturbed except where necessary to remove bamboo or other invasive plants.
- 2. The landscape plan shall comply with Article 5 and Chapter 14 of the DeKalb County Code. Preferred trees for streetscaping within the development are white oak, shumard red oak, southern red oak, or northern red oak. Trees planted for recompense of removed trees shall be planted within the immediate vicinity of the development along Mountain Drive or along Farrar Court.
- 3. An outdoor lighting plan shall be submitted, reviewed, and approved by the Planning and Sustainability Department for compliance to the regulations of Section 27-5.6.1 of the County Code prior to the issuance of any building permits. The residential fixtures will be the "Savannah" lamp. Drop dish refractors are prohibited.
- 4. During construction, the Developer shall post a contact phone number that nearby residents can call to discuss development and construction issues. If the Land Development Division determines that the property owners of Farrar Court (in particular those who will not have the benefit of an undisturbed buffer) are susceptible to damage from erosion, the Department may require, at a minimum, additional row(s) of silt fencing and bales of straw to protect the adjacent properties.
- 5. Open space and park space shall be as shown on the site plan cited in Condition No. 1.
- 6. The townhomes shall have a minimum floor area of 1,200 square feet.
- 7. All residential buildings shall be designed to have a pitched roof.
- 8. The building materials shall be those listed in the chart that is attached to these conditions, titled "Construction Details." The building elevations shall be substantially similar to those depicted in Exhibit C and Exhibit D of CZ-15-19943, as attached. The side elevations of all residential buildings shall have windows and architectural detailing as required in Section 27-5.6(I)(1) of the County Code.
- 9. Commercial uses shall be limited to those permitted in the NS (Neighborhood Shopping) District. The following uses are prohibited within the Project Site:
 - a. Animal hospital, veterinary clinic, or boarding or breeding kennels
 - b. Convent or monastery
 - c. Private elementary, middle, or high school
 - d. Hotel, motel, extended stay hotel/motel, or boarding or rooming house
 - e. Movie theater or bowling alley
 - f. Farm or garden supply store
 - g. Liquor store, including retail liquor store as accessory use to hotels, motels and high rise office building
 - h. Adult entertainment establishment or adult service facility
 - i. Nightclubs or late-night establishments
 - j. Coin-operated laundry or dry-cleaning store (specifically excluding dry-cleaning pressing establishments or pick-up stations and coin-operated laundry facilities within the interior of any

- multi-family apartment building)
- k. Home appliance repair or service establishment
- I. Special events facility
- m. Drive-through facility (other than dry-cleaning pick-up station)
- n. Pawn shop
- o. Check cashing establishment
- p. Place of worship
- a. Convenience store
- r. Gas station
- 10. Maximum building height of non-residential buildings shall be eight stories. The townhomes along the west side of the site shall be no more than 35 feet high.
- 11. Subject to Georgia Department of Transportation approval, the developer shall provide a 6-foot wide sidewalk and a 10-foot wide landscape strip within the Mountain Drive right-of-way prior to the issuance of any certificates of occupancy. Within the landscape strip, the developer shall provide a minimum of one street tree for every 50 feet of street frontage along Mountain Drive or as approved by the County Arborist so long as there are a minimum of seven trees.
- 12. Refuse areas shall be screened from public streets and shall be fenced or screened with a combination of materials and colors to match building materials of primary buildings.
- 13. Recycle collection bins shall be provided for the residents.
- 14. No direct vehicular access shall be permitted from the subject property to Farrar Court.
- 15. No more than one ground sign shall be permitted on the Mountain Drive frontage. The ground sign shall be a monument style sign with a base and framework made of brick or stone and a maximum height of 6 feet.
- 16. A sidewalk shall be extended from the east property line of the subject property to the sidewalk stub located approximately 70 feet from the eastern edge of the driveway into the Tax Commissioner's office.
- 17. In order to save as many significant trees as possible, utilities shall be installed by tunneling under tree roots, subject to approval by the County Arborist.

Attachments:

- 1. Department and Division Comments
- 2. Board of Health Comments
- 3. Board of Education Comments
- 4. Application
- 5. Site Plan
- 6. Zoning Map
- 7. Land Use Plan Map
- 8. Aerial Photograph
- 9. Site Photographs

Avondale Park Construction Materials

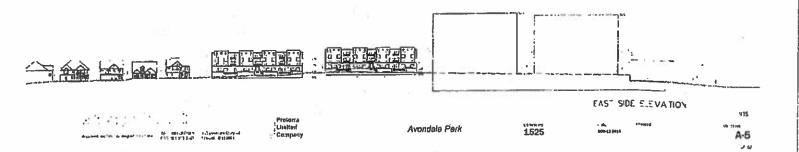
During construction contact

Felipe Castellanos

Tel: 404-857-1369 Fax: 888-419-1191


CONSTRUCTION DETAILS

| RESIDENTIAL SINGLE FAMILY ATTACHED | |
|--------------------------------------|---|
| | Brick (soldier details, 45 angle details, stone detail) |
| | Concrete composite siding (hardie plank siding, panels, shingles) |
| | Natural Stone (stack stone, slate stone, tile stone and others) |
| | Sintetic Stone and Sintetic Stone Panels |
| | Real Stucco |
| Mix-Use-Commertial/Multi-Family BLDG | |
| | Cladding & Breakmetal (aluminum and metal panel systems) |
| | Concrete composite panels |
| | Glass venners and/or panels |
| | Real Stucco |
| | Brick |
| | Natural Stone (stack stone, slate stone, tile stone and others) |
| | Sintetic Stone and Sintetic Stone Panels |
| RETAIL BUILDINGS | |
| ···· | Cladding & Breakmetal (panel systems) |
| | Concrete composite panels |
| | Glass venners and/or panels |
| | Real Stucco |
| | Brick |
| | Natural Stone (stack stone, slate stone, tile stone and others) |
| | Sintetic Stone and Sintetic Stone Panels |





PRONT ELEVATION TOWNHOUSES



REAR ELEVATION TOWNHOUSES



SIDE ELEVATION TOWNHOUSES

2015 APPROVED CONDITIONS

November 12, 2015

DEKALB COUNTY

ITEM NO. DI

HEARING TYPE
PUBLIC HEARING

BOARD OF COMMISSIONERS

ZONING AGENDA / MINUTES

MEETING DATE: November 17, 2015

ACTION TYPE ORDINANCE

SUBJECT: Rezoning Z-15-19943 Felipe Castellano

COMMISSION DISTRICTS: 4 & 6

DEPARTMENT: Planning & Sustainability

PUBLIC HEARING: x YES NO

ATTACHMENT:

x YES NO

56

INFORMATION

CONTACT:

Marian Eisenberg, Zoning

PHONE NUMBER:

(404) 371-2155

Admin.

PETITION NO:

PAGES:

Z-15-19943

PROPOSED USE: Mixed Use Development (Commercial, Office & Residential)

LOCATION: 3458, 3468 & 3478 Mountain Drive, Decatur, Georgia

PARCEL No.: 15-251-01-020, 15-251-01-027, 15-251-01-028

PURPOSE: To rezone property from C-1 (Local Commercial) to PC-3 (Pedestrian Community) District to allow a mixed-use development consisting of a maximum of 11 single-family detached units, 35 fee-simple townhomes, 60 multi-family units, 35,700 square feet of retail, and 149,100 square feet of office development. The property is on the north side of Mountain Drive, approximately 250 feet east of Farrar Court at 3458, 3468, and 3478 Mountain Drive in Decatur, Georgia. The property has approximately 361 feet of frontage along Mountain Drive and contains 9.3 acres.

RECOMMENDATIONS:

PLANNING COMMISSION: DENIAL

COMMUNITY COUNCIL: DEFERRAL

PLANNING STAFF: APPROV.

APPROVAL WITH CONDITIONS

PLANNING COMMISSION MEETING (11/05/15): On November 5, 2015, the Planning Commission recommended "Denial".

PLANNING STAFF ANALYSIS:

The proposed rezoning request is to develop the site for a mixed-use project consisting of fee-simple townhomes, single-family detached homes, multi-family apartments, offices, and retail uses under the PC (Pedestrian

Petition Number: Z-15-19943 Board of Commissioners: 11/17/15

JLR

FOR USE BY COMMISSION OFFICE/CLERK ONLY

ACTION: 2015-11-17 Item D1 Felipe Castellanos Z 15 19943

MOTION was made by Sharon Barnes Sutton, seconded by Kathie Gannon and passed 7-0-0-0 to approve with 20 revised conditions submitted by Commissioner Gannon dated November 17, 2015, D1 Z-19943, the rezoning application of Felipe Castellano. Commissioner Jester voted via telephone conference.

NOV 1 7 2015 ADOPTED:

(DATE)

DEKALB COUNTY BOARD OF

COMMISSIONERS

NOV 1 7 2015

CERTIFIED:

(DATE)

CLERK.

DEKALB COUNTY BOARD

OF COMMISSIONERS

MINUTES:

Felipe Casellanos, 133 Johnson Ferry Road, Marietta, Ga. 30068, Ron Bivins, 230 E. Ponce DeLeon Avenue, Decatur, Ga. 30030, Matt Lentherman, 659 Farrar Court, Decatur, Ga. 30032, spoke in support.

Courtney McClellan, 696 Farrar Court, Decatur, Ga. 30032, spoke in opposition of the application.

FOR:

Nancy Jester, Jeff Rader, Larry Johnson, Stan Watson, Sharon Barnes Sutton.

Mereda Davis Johnson, Kathie Gannon

AGAINST:

None

ABSTAIN:

None

ABSENT:

None

Comm. Dio Grannon Item No. D1 Date: IV 1715 Clerk's Office

D-12/15-BD Banna

Zoning Conditions Avondale Park Z-15-19943 November 17, 2015

1. The 9.32 acre tract (the "Project Site") shall be developed in general conformity with the location of streets, land uses and buildings as shown on the conceptual plan attached Exhibit A as Buildings A, A1, B, C, D, & E and entitled Avondale Park and dated November 13, 2015. Provide a transitional buffer between zero and twenty-five feet wide between the alley of the proposed townhomes and the western property line (abutting the Farrar Court single-family subdivision) as shown on the conceptual plan. Existing trees within the transitional buffer shall be preserved and supplemented with new trees to form an effective visual screen as approved by the County Arborist prior to the issuance of any Land Disturbance Permits. The buffer along the western property line from townhouse 18 to the southeast corner of parcel 15-251-01-016 shall be an undisturbed buffer of at least 25 feet and shall not be graded. The only exception for grading in this undisturbed buffer shall be to remove bamboo which is spreading eastward from one lot on Farrar Court. Invasive species may be removed from the buffer and additional plantings can be added to form a visual screen. Where invasive species is removed from the buffer, special consideration shall be given to prevent erosion and sedimentation during construction. An 8-foot tall opaque wooden fence shall be installed along the north and west property line.

2. The landscape plan will be in substantial compliance to Exhibit E Avondale Park. If trees are replaced in the buffer, the preferred trees are one of or a combination of white oak, shumard red oak, southern red oak or northern red oak. These are also the preferred trees for street trees within the development. The final landscaping plan shall be approved by the County arborist and take into consideration the recompense required under the tree ordinance. Within the development street trees may be planted off the right-of-way if they would otherwise interfere with buried utilities. Recompense should take place within the immediate vicinity of

the development along Mountain Drive or along Farrar Court.

Comply with Sketch Plat requirements for subdivision prior to the issuance of a Land Disturbance Permit.

- 4. An outdoor lighting plan shall be submitted, reviewed, and approved by the Planning and Sustainability Department prior to the issuance of any building permits. The residential fixtures will be the "Savanah" lamp. Lighting shall be established such that no direct light is cast upon or adversely affects adjacent properties and roadways. Light fixtures shall limit direct rays onto adjacent residential properties. All lighting fixtures (luminaries) shall be cutoff luminaries whose source is completely concealed with an opaque housing. Fixtures shall be recessed in the opaque housing. Drop Dish Refractors are prohibited. Approval of the lighting fixtures will be subject to review by the Planning and Sustainability Department.
- 5. During the construction phases the Developer shall post a contact phone number that nearby residents can call to discuss development and construction issues. The developer shall use

temporary 8est Management Practices (BMPs) for run-off and temporary sedimentation storage in compliance with Section 14.38 (Soil Erosion and Sediment Control) subject to approval of the Land Development Division of the Planning and Sustainability Department. If the Land Development Division determines that the property owners of Farrar Court (in particular those who will not have the benefit of an undisturbed buffer) are susceptible to damage from erosion, the Department may require at a minimum additional row of silt fencing and bales of straw to protect the adjacent properties.

- Provide compliance with Section 14-40 and Section 14-42 of the DeKalb County Code regarding storm water management and water quality control as approved by.
- 7. A minimum of 20% open space shall be provided. A minimum of 7.6% of the open space shall be provided in pedestrian usable parks or squares.
- 8. The townhomes and single-family detached units shall have a minimum floor area of 1,200 square feet.
- 9. All residential buildings shall be designed to have a pitched roof.
- 10. The building materials shall be those listed in Exhibit B Construction Details. The building elevations shall closely to Exhibit C and Exhibit D. The rear elevations of the stacked flats and the commercial buildings shall be similar to the front facades and comprised of similar materials. The facades of the parking decks shall be consistent with the remainder of the building and use the same building materials. The side elevations of all residential buildings shall not be solid, and will have windows.
- 11. Commercial uses limited to NS (Neighborhood Shopping) uses. The following uses are prohibited within the Project Site:
 - a. Animal hospital, veterinary clinic, boarding and breeding kennels
 - b. Convent and monastery
 - c. Private elementary, middle and high school
 - d. Hotels, motels, extended stay hotel/motels, boarding and rooming houses.
 - e. Movie theater or bowling alley.
 - f. Farm and garden supply store
 - g. Liquor Store, including retail liquor store as accessory use to hotels, motels and high rise office building.
 - h. Adult Entertainment establishments and adult service facilities
 - i. Nightclubs or late night establishments
 - j. Coin-operated laundry and dry-cleaning store (specifically excluding dry-cleaning pressing establishments or pick-up stations, and coin-operated laundry facilities within the interior of any multi-family apartment building)
 - k. Home appliance repair and service
 - I. Special Events Facilities
 - m. Drive-through facilities (other than dry-cleaning pick-up stations)
 - n. Pawn Shops
 - o. Check Cashing Establishments
 - p. Place of worship
 - q. Convenience store

- r. Gas station.
- 12. Maximum building height of Building D & E shall be three stories. Maximum building height of Bullding B & C shall be eight stories. Maximum building height of Building A shall be two stories, and maximum building height of Building A1 shall be one story. Locations of Buildings A, A1, 8, C, D, & E shall be in general compliance with the locations shown on the concept plan Exhibit A entitled "Avondale Park" and dated 11/13/15. The only deviation of these building locations per tains to Building A, which can be shifted to more closely align to the curve of Mountain Drive.
- 13. Subject to Georgia Department of Transportation approval, provide and maintain a 6-foot wide sidewalk and a 10-foot wide landscape strip within the Mountain Drive right-of-way prior to the issuance of any certificates of occupancy. Within the landscape strip, provide a minimum of one street tree for every 50 feet of street frontage along Mountain Drive or as approved by the County Arborist so long as there are a minimum of seven trees.
- 14. Refuse areas shall be screened from public streets and shall be fenced or screened with a combination of material and colors to match building materials of primary buildings.
- 15. Recycle collection bins shall be provided for the tenants residing in the townhome and multi-family buildings.
- 16. Limit access to two access points on Mountain Drive. Location of curb cuts is subject to GDOT permits. Written confirmation of approval from Georgia Department of Transportation (GDOT) and the Transportation Division of Public Works is required prior to the issuance of any Land Disturbance Permits. No direct vehicular access shall be permitted from the subject property to Far rar Court.
- 17. Provide the traffic study and the conceptual design on Mountain Drive from Covington Highway to Memorial Drive to include the removal of two vehicular lanes and the addition of bicycle lanes and enhanced pedestrian crosswalks across Mountain Drive to reach the subject property, Farrar Court and the Kensington MARTA station based on CTP Project 6031 prior to the issuance of any Land Disturbance Permits subject to approval of the Georgia Department of Transportation and the Transportation Division of Public Works.
- 18. Secure bicycle storage lockers shall be provided within the parking deck of the stacked flat residential buildings. The space shall be sufficient for a minimum of 20 bikes.
- 19. No more than two ground signs along Mountain Drive shall be permitted and they will be monument style signs with a base and framework made of brick or stone and a maximum height of 6 feet.
- 20. The approval of this rezoning application by the Board of Commissioners has no bearing on the requirements for other regulatory approvals under the authority of the Historic Preservation Commission, the Zoning Board of Appeals, or other entity whose decision should be based on the merits of the application under review by such entity.

txhibitA

11 Secretary Materials Desiration
12 Secretary Materials Desiration
13 Secretary Materials Desiration
14 Secretary Materials Desiration
15 Secretary
16 Secretary Secretary
16 Secretary
17 Secretary
18 Secretary
18

Yadinge 19 be about 19 page house 19 page 19 p

AMAZ SAPIT PERS SAP DE BLAVENAN Bergin Lemak Abendud Helseman sinen yank 18 oda Ved eldun normaldik Volumi urpah Dia Wind-ya 1923 Kisi shali vas mener HELDIS IN perse Doublad ya Madahid Lu an IN 198 Amasi wa sapi safi sama 31 1883 K.

SECTIONS SCALE 1"=10'-0"

Ampring Changes
Traphin - I promp service of their bank ECLOS of A. S. Bone Sand
Mydropout Internal Company of their bank ECLOS of A. S. Bone Sand
Mydropout Internal Company of their bank of their Sand
Mydropout Internal Company of their bank of their Sand
Mydropout Internal Company

Mydropout Internal Compan

All thinking any time 5 incits and 5 february from the house of the first hardy department of the second of the se

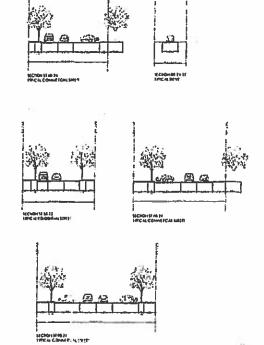
ten 17 official. Prompts substant ground of the PC of 1904s; age; a that the perfect one cannot be at some all aspect count and the PC of 1904s; a very large of the date on counter to be at some all aspect count and the PC official A. It is a PC offici

Commanded (this or i forth trial)
Comman

ZONING PLAN FOR: AVONCIA PARK Slie Area: 9.304 Acres for: Elkon Parlners

by: fSW 11.13.2015

Amillellen.







Avondale Park


During construction contact

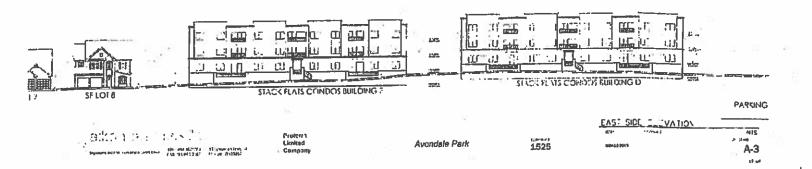
Cristina Carver

Tel: 404-857-1369 Fax: 888-419-1191

CONSTRUCTION DETAILS

| RESIDENTIAL SINGLE FAMILY | MATERIAL DETAILS FOR FASADES | |
|----------------------------|---|----------|
| | Brick (soldier details, 45 angle details, stone detail) | |
| | Concrete composite siding (hardie plank siding, panels, shingles) | |
| 1 A 1 | Natural Stone (stack stone, slate stone, tile stone and others) | |
| | Sintetic Stone and Sintetic Stone Panels | |
| | Real Stucco | |
| | 5) | <u> </u> |
| RESIDENTIAL TOWNHOUSES | | <u> </u> |
| t = 1 | Brick (soldier details, 45 angle details, stone detail) | |
| | Concrete composite siding (hardie plank siding, panels, shingles) | |
| | Natural Stone (stack stone, slate stone, tile stone and others) | _ |
| | Sintetic Stone and Sintetic Stone Panels | <u> </u> |
| | Real Stucco | ļ |
| | | <u> </u> |
| RESIDENTIAL CONDO UNITS | | ├ |
| 4 | Brick (soldier details, 45 angle details, stone detail) | <u> </u> |
| | Concrete composite siding (hardie plank siding, panels, shingles) | |
| | Natural Stone (stack stone, state stone, tile stone and others) | ļ |
| | Sintetic Stone and Sintetic Stone Panels | <u> </u> |
| | Real Stucco | <u> </u> |
| | | <u> </u> |
| OMMERCIAL OFFICE BUILDINGS | Cladding & Breakmetal (aluminum and metal panel systems) | ļ |
| | Concrete composite panels | ļ |
| | Glass venners and/or panels | <u> </u> |
| | Real Stucco | |
| | Brick | |
| | Natural Stone (stack stone, slate stone, tile stone and others) | |
| | Sintetic Stone and Sintetic Stone Panels | |
| | | ļ |
| RETAIL BUILDINGS | Cladding & Breakmetal (panel systems) | |
| | Concrete composite panels | |
| | Glass venners and/or panels | |
| | Real Stucco | |
| | | |





Projects
Limited
Limited
Conspany

Avantale Perk

1525

FAS SIDE I EVATION
Conspany

Constant
Conspany

Avantale Perk

1525

FAS SIDE I EVATION
Conspany

Constant
Conspany

Avantale Perk

Conspany

Avantale Perk

Conspany

Avantale Perk

Conspany


Constant
Conspany

Constant
Conspany

Constant
Conspany


Constant
Conspany

Constant
Con





PRONT ELEVATION TOWNHOUSES

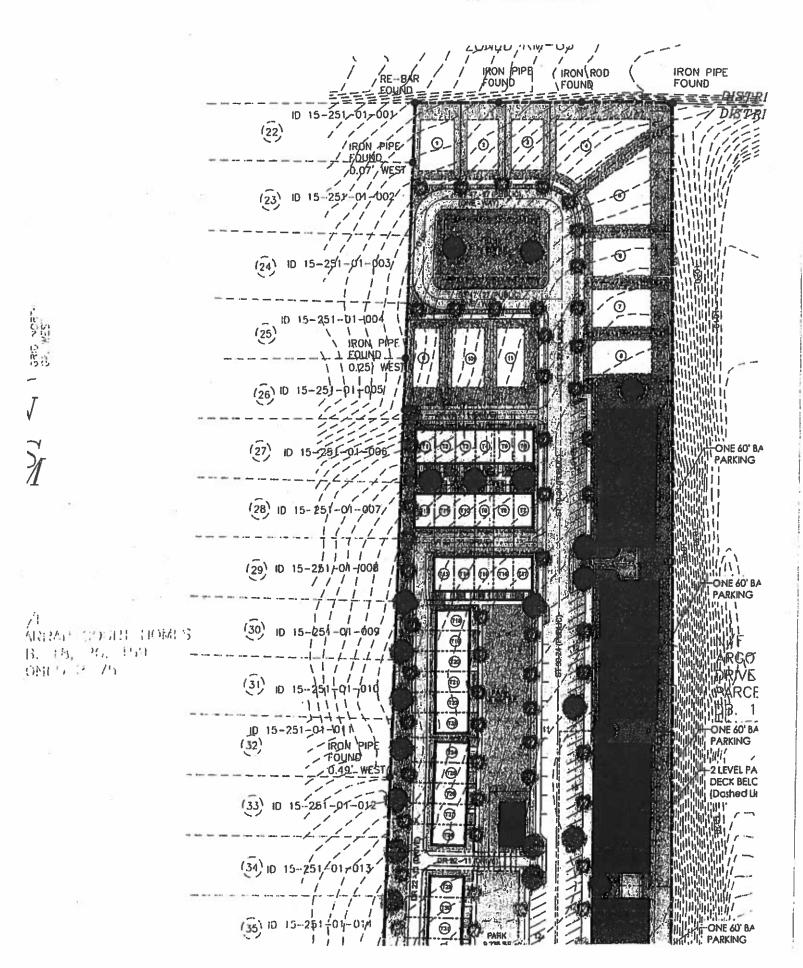


REAR ELEVATION TOWNHOUSES



SIDE ELEVATION TOWNHOUSES

NATION OF THE REPORT OF THE



No N1 in the package. Case numbers are off for the entire package. File N1 has N2 in it.

N2. Midway Road is classified as a collector road (requires 35 feet from centerline, bike lanes or multiuse path, 6 foot sidewalk and street lights). Beech Drive is classified as a local road (requires 27.5 feet right of way dedication from centerline, 5 foot sidewalk, and street lights). Verify that street offsets meet Section 14-200 (6) of the Land Development Code. Verify that intersection and stopping sight distance (per AASHTO) are met.

N3. Moreland Ave is a state route. GDOT review and permits are required. Moreland Ave is classified as a major arterial (requires 50 foot right of way dedication from centerline, bike lanes or multiuse path, 6 foot sidewalk and street lights). Bailey St is a minor arterial (requires 40 foot right of way dedication from centerline, bike lanes or multiuse path, 6 foot sidewalk, and street lights). Restrict parking along frontage of Bailey Street. Relocate existing access point farther from the intersection of Moreland Ave. Only one access point allowed on Bailey Street.

N4. Midway Road is classified as a collector road (requires 35 feet from centerline, bike lanes or multiuse path, 6 foot sidewalk and street lights). Tocoma Way is classified as a local road (requires 27.5 feet of right of way dedication from centerline, 5 foot sidewalks and street lights). Locate driveway on lot 5 away from sharp curve. Extend sidewalks to the intersection of Tocoma Way and Midway Road on Tocoma Way for Midway Elem School access.

N5. ROW is within the City of Atlanta. COA review and permits required. No additional comments.

N6. Mountain Drive is a state route. GDOT review and approval is required. Verify sight distance (per AASHTO standards) for vehicles exiting the site. Mountain Drive is classified as a collector (requires 35 feet from centerline, bike lanes or multiuse path, 6 foot sidewalk and street lights). Verify that site driveway meets offset requirements in code section 14-200 (6). Verify length of queuing area for turn lanes in adequate at the intersection of access point and Mountain Dr. Code section 14-200 (5) requires 3 access points for 271 units. Extend sidewalks to existing sidewalks to the south near the intersection of Mountain Drive at Memorial Drive.

N7. Valley Brook Road is classified as a minor arterial (requires 40 feet from centerline, bike lanes or multiuse path, 6 foot sidewalk and street lights). Verify sight distance (stopping and intersection) for road near JudyLyn. If sight distance is not met, turn lanes or other improvements are required. Private alley may end in a turn around. If the interior streets are planned to be public, public alleys must connect to public streets and local roads require a 55 foot right of way, 6 foot sidewalk and streetlights. It appears that part of the proposed development is located on the existing Ford Place right of way. This will need to be corrected or the right of way abandoned.

N8. No comments.

N9. Parcel 15—62-02-005 is located within the Hidden Hills overlay district. The overlay requirements trump the zoning and land development codes. In areas where the overlay is silent, the zoning then the land development code is applied. Panola Road is a major arterial (requires 50 feet from centerline, bike lanes or multiuse path, 6 foot sidewalk and street lights). Limit access point to right in/right out on Panola Road due to vehicle paths crossing multiple lanes, including 2 left turn lanes for the intersection





DEKALB COUNTY GOVERNMENT PLANNING DEPARTMENT DISTRIBUTION FORM

NOTE: PLEASE RETURN ALL COMMENTS VIA EMAIL OR FAX TO EXPEDITE THE PROCESS TO MADOLYN SPANN MSPANN@DEKALBCOUNTYGA.GOV OR JOHN REID JREID@DEKALBCOUNTYGA.GOV

COMMENTS FORM:

PUBLIC WORKS TRAFFIC ENGINEERING

| 101 | LIC WORKS TRAFFICE | MINEERING |
|---|--|---|
| Address: 3458, 3 | 9-12/25 Parcel I.D. #: 13468 3476 PIN DLIVE | 5-251-01-020 |
| | Adjacent Ro | padway (s): |
| | (classification) | (classification) |
| | Capacity (TPD) Latest Count (TPD) Hourly Capacity (VPH) Peak Hour. Volume (VPH) Existing number of traffic lanes Existing right of way width Proposed number of traffic lanes Proposed right of way width | Capacity (TPD) Latest Count (TPD) Hourly Capacity (VPH) Peak Hour. Volume (VPH) Existing number of traffic lanes Existing right of way width Proposed number of traffic lanes Proposed right of way width |
| Please provide additions | al information relating to the following sta | tement. |
| generate an average of factor. Based on the abo | ifteen (15) vehicle trip end (VTE) per 1, 00 | rs (ITE) <u>6/7^{TII}</u> Edition (whichever is applicable), churches 80 square feet of floor area, with an eight (8%) percent peak ho of worship building would generate vehicle trip ends, |
| peak hour factor. Based a maximum ofunits | on the above referenced formula, the per acres, and the given fact that the pro | l) VTE's per day per dwelling unit, with a ten (10%) percent (Single Family Residential) District designation which allow ect site is approximately acres in land area, daily rated with residential development of the parcel. |
| COMMENTS: | | |
| Field An | S RUPT TA ASP. | Found wothing Hos |
| | | |
| | | |
| | | |
| | | Signature: MANAM Ross |



DEKALB COUNTY GOVERNMENT PLANNING DEPARTMENT DISTRIBUTION FORM

NOTE: PLEASE RETURN ALL COMMENTS VIA EMAIL OR FAX TO EXPEDITE THE PROCESS TO MICHELE M ALEXANDER mmalexander@dckalbcountyga.gov OR JOHN REID IREID@DEKALBCOUNTYGA.GOV

CO COMMENTS FORM: PUBLIC WORKS WATER AND SEWER

| Case No.: <u>CZ-18-22125</u> |
|--|
| Parcel I.D. #: 15-251-01-020, 027 & 028 |
| Address: 3458, 3468 and 3478 Mountain Drive |
| Decatur, GA. |
| VATER: |
| lize of existing water main: 16" D.I. Water Main (adequate/inadequate) |
| Distance from property to nearest main: Adjacent to Property |
| ize of line required, if inadequate: <u>N/A</u> |
| EWER: |
| Outfall Servicing Project: Indian Creek Basin |
| s sewer adjacent to property: Yes (_) No (X) If no, distance to nearest line: <u>Approximately 282 feet Northwest of</u> |
| Vater Treatment Facility: Snapfinger Creek WTF () adequate () inadequate |
| Sewage Capacity; * (MGPD) Current Flow: 21.77 (MGPD) |
| COMMENTS: |
| Please note that the sewer capacity has not been reviewed or approved for this project. A Sewer Capacity Request (SCR) nust be completed and submitted for review. This can be a lengthy process and should be addressed early in the process. |
| |
| |
| Signature: |

DEKALB COUNTY



4/16/2018

To: Ms. Madolyn Spann, Planning Manager

Mr. John Reid, Senior Planner

From: Ryan Cira, Environmental Health Manager Cc: Alan Gaines, Technical Sevices Manager

Re: Rezone Application Review

General Comments:

DeKalb County Health Regulations prohibit use of on-site sewage disposal systems for

- · multiple dwellings
- · food service establishments
- · hotels and motels
- · commercial laundries
- funeral homes
- schools
- nursing care facilities
- personal care homes with more than six (6) clients
- · child or adult day care facilities with more than six (6) clients
- residential facilities containing food service establishments

If proposal will use on-site sewage disposal, please contact the Land Use Section (404) 508-7900.

Any proposal, which will alter wastewater flow to an on-site sewage disposal system, must be reviewed by this office prior to construction.

This office must approve any proposed food service operation or swimming pool prior to starting construction.

Public health recommends the inclusion of sidewalks to continue a preexisting sidewalk network or begin a new sidewalk network. Sidewalks can provide safe and convenient pedestrian access to a community-oriented facility and access to adjacent facilities and neighborhoods.

For a public transportation route, there shall be a 5ft. sidewalk with a buffer between the sidewalk and the road. There shall be enough space next to sidewalk for bus shelter's concrete pad installation.

Since DeKalb County is classified as a Zone 1 radon county, this office recommends the use of radon resistant construction.

DeKalb County Board of Health

404.508.7900 • www.dekalbhealth.net 4/16/2018

| N.5 | CZ-18-22125 2018-1912 15-251-01-020,15-251-01-027,15-251-01-028 |
|--------------------------|--|
| / | |
| 3458,3468, and 3578 Mou | intain Drive, Decatur, GA |
| ☐ Amendment | |
| - Please see genaral con | nments. |
| | |
| N.6 | Z-18-22138/2018-1913/18-064-02-020,18-064-02-022,18-064-02-013,18-064-02-014,18-064-02-015,18-064-02-016,6,18-064-02-017,18-064-02-018,18-064-02-019,18-064-02-021,18-064-02-023,18-064-02-037,18-064-02-038,18-064-02-020,06,18-064-02-152,18-064-02-153, |
| 745,741,731,721,715,713 | ,707,705,701,695,681,675,669 665 Valley Brook Road, Decatur, GA; 742 and 73 |
| Amendment | |
| - Please see general con | nments. |
| Case # 18-064-02- | |
| | |
| | |
| N.7 | SLUP-18-22140 2018-1897 18-091-01-052 |
| | |
| 6198 Memorial Drive | |
| Amendment | |
| - Please see general con | nment letter. |
| | |
| N.8 | Z-18-22137 2018-1853 16-062-02-005, 16-062-02-027, 16-062-02-028, 16-062-02-029 |
| | |
| 1230,1238, and 1248 Par | nola Road and 5636 Redan Road, Stone Mountain, GA |
| ☐ Amendment | |
| - Pleese see general cor | mments. |
| | nstalled: 1230 on 4/8/94, 1238 on 3/25/77,1248 on 06/4/75 and 5636 on 04/05/1962. |

DeKalb County School District Zoning Review Comments

Analysis Date:

4/11/2018

Submitted to:

DeKalb County

Case #: Parcel#: Z-18-22125

15-251-01-020/27/28

Name of Development:

Avondale Park

Location:

3458-3478 Mountain Drive

Description:

Mixed-Use development on currently undeveloped lots on Mountain Drive, including

townhomes and multi-family over commercial space. Seeking modifications to zoning granted in 2015. The proposed development previously had fewer units including a detached product.

Impact of Development:

The new plan is expected to generate 34 students: 14 at Avondale ES, 5 at Druid Hills MS, 9 at

Druid Hills HS, 5 at another DCSD school and 1 in private school. The three zoned schools are

all expected to have capacity for additional students.

| | | Druid Hills | | Other DCSD | Private | |
|-------------------------------|-------------|-------------|----------------|---------------|---------|-------|
| Current Condition of Schools | Avondale ES | MS | Druid Hills HS | Schools | Schools | Total |
| Capacity | 678 | 1,182 | 1,405 | | | |
| Portables | 0 | 1 | 4 | | | |
| Enrollment (Fcst Oct. 2018) | 510 | 947 | 1.302 | | | |
| Seats Available | 168 | 235 | 103 | | | |
| Utilization (%) | 75.2% | 80.1% | 92.7% | | | |
| New students from development | 14 | 5 | 9 | 5 | 1 | 34 |
| New Enrollment | 524 | 952 | 1,311 | | | |
| New Seats Available | 154 | 230 | 94 | | | |
| New Utilization | 77.3% | 80.5% | 93.3% | | | |

Summary of Student Calculations

| | APT (175) | TH (96) | TOTAL |
|--------------------|-----------|---------|-------|
| Avondale ES | 12 | 2 | 14 |
| Druid Hills MS | 4 | 1 | 5 |
| Other DCSD Schools | 7 | 2 | 9 |
| Other DSCD Schools | 4 | 1 | 5 |
| Private Schools | 0 | 1 | 1 |
| Total | 27 | 7 | 34 |


DeKalb County School District Zoning Review Comments

Housing 1: 175 Apartments

| 1700 | ising 1. 175 Apa | Tanionia | | |
|---------------------------|------------------|--------------|----------|----------|
| | Attend Home | Attend other | Private | |
| Yield Rates | School | DCSD School | School | Total |
| Elementary | 0.068574 | 0.013124 | 0.002128 | 0.083826 |
| Middle | 0.025183 | 0.002483 | 0.001419 | 0.029085 |
| High | 0.041736 | 0.002365 | 0.000946 | 0.045046 |
| Total | 0.1355 | 0.0180 | 0.0045 | 0.1580 |
| Student Calculations | | | | |
| Proposed Units 175 | 1 | | | |
| Unit Type APT | • | | | |
| Cluster Druid Hills | i | | | |
| | | | | |
| | Attend Home | Attend other | Private | |
| Units x Yield | School | DCSD School | School | Total |
| Elementary | 12.00 | 2.30 | 0.37 | 14.67 |
| Middle | 4.41 | 0.43 | 0.25 | 5.09 |
| High | 7.30 | 0.41 | 0.17 | 7.88 |
| Total | 23.71 | 3.14 | 0.79 | 27.64 |
| | | | | |
| | A44 | fish and ash | Delivers | |
| A - 41-12 - 4 - 4 - 4 - 4 | Attend Home | Attend other | Private | |
| Anticipated Students | School | DCSD School | School | Total |
| Avondale ES | 12 | 2 | 0 | 14 |
| Druid Hills MS | 4 | 1 | 0 | 5 |
| Druid Hills HS | 7 | 1 | 0 | 8 |
| Total | 23 | 4 | 0 | 27 |

| Housing 2: 96 Townhomes | | | | |
|-------------------------|-----------------------|--------------------------|-------------------|----------|
| Yield Rates | Attend Home School | Attend other DCSD School | Private School | Total |
| Elementary | 0.019850 | 0.012117 | 0.005156 | 0.037123 |
| Middle | 0.009796 | 0.004383 | 0.003130 | 0.037123 |
| High | 0.003730 | 0.004565 | 0.001003 | 0.019850 |
| Total | 0.017015 | 0.0180 | 0.001289 | 0.0730 |
| I Otal | 0.0467 | 0.0100 | 0.0082 | 0.0730 |
| Student Calculations | | | | |
| Proposed Units 96 | 1 | | | |
| Unit Type TH | • | | | |
| Cluster Druid Hills | | | | |
| | | | | |
| | Attend Home | Attend other | Private | |
| Units x Yield | School | DCSD School | School | Total |
| Elementary | 1.91 | 1.16 | 0.49 | 3.56 |
| Middle | 0.94 | 0.42 | 0.17 | 1.53 |
| High | 1.63 | 0.15 | 0.12 | 1.91 |
| Total | 4.48 | 1.73 | 0.78 | 7.00 |
| | | | | |
| | | | | |
| | Attend Home | Attend other | Private | |
| Anticipated Students | School | DCSD School | School | Total |
| Avondale ES | 2 | 1 | 1 | 4 |
| Druid Hills MS | 1 | 0 | 0 | 1 |
| Druid Hills HS | 2 | 0 | 0 | 2 |
| Total | 5 | 1 | 1 | 7 |

Avondale Park Major Modification Letter of Intent



Letter of Application Identifying the proposed zoning classification, the reason for the modification request, the existing and proposed use of the property, and detailed characteristics of the proposed use (e.g., floor area, height of buildings, number of units, mix of unit types, hours of operation, etc.

Overview

The zoning classification for the parcel is MU-5. This classification allow a mix of uses and a variety of housing, office and commercial choices on parcels within close proximity to the Kensington Marta Station. This development strategy also aligns with those set forth in the 2013 Kensington LCI which promotes Transit Oriented Development. The proposed site plan promotes walkability, connectivity and traditional neighborhood development principles.

Uses

Proposed uses within the site include commercial, mixed-use, single family attached, Single family detached, office and Retail the estimated hours of operation for the commercial businesses include: retail uses from 8:30am-9:00pm, and restaurant uses 7:00am-12:00pm.

| _Use | Units | Square Feet | Height |
|------------------------|-------|-------------|-------------------|
| Retail (A) | N/A | 31200 | 26' Min, 120' Max |
| Retail (B and C) | N/A | 3000 | 26' Min, 120' Max |
| Office (C) | N/A | 74,550 | 26' Min, 120' Max |
| Office (B) | N/A | 74550 | 26' Min, 120' Max |
| Office (E) | N/A | 112,000 | 26' Min, 120' Max |
| Retail (D) | N/A | 1500 | 12' |
| Single Family Attached | 51 | N/A | 35' Max |
| Single Family Detached | 19 | N/A | 35' Max |
| Parking Deck | 290 | N/A | 120' Max |

Chief Executive Officer

DEPARTMENT OF PLANNING & SUSTAINABILITY

Director

Michael Thurmond Andrew A. Baker, AICP

| RECEIVED MAJOR MODIFICATION APPLICATION |
|--|
| FEB 2 7 2018 (Z-18-22125 |
| Date By Demitted: Fr. 27 7018 Case No.: 215 1999 |
| Existing Conditional Zoning No.: 715-19943 |
| APPLICANT NAME: AND WOODE BACK LLC (CARDOS ARTENAS) |
| Daytime Phone#: 404 9573207 Fax #: 404 973 2167 E-mail: Carlos Q Profession US |
| Mailing Address: 133 JOHUSOU FERCY R.P. SUITE 501 HARIETTA GA 30068 |
| OWNER NAME: Avonder Pack III. (If more than one owner, attach contact information for each owner) |
| Daytime Phone#: 404 9573207 Fax #: 404 9732167 E-mail: FFIPEQ Profession. US |
| Mailing Address: 404 707 9775 133 JOHNSON FRANK RO HARLELLE GA 300G8 |
| SUBJECT PROPERTY ADDRESS OR LOCATION: 3458/3468/3478/ YOUJAIN Pe |
| PECOTUSE (A 30037 , DeKalb County, GA, 30037 C |
| District(s):6 Land Lot(s): Block(s): Parcel(s): Parcel(s): |
| Acreage or Square Feet: +9 ques Commission District(s): 4 Existing Zoning: <u>MU-5</u> |
| |
| I hereby authorize the staff of the Planning and Development Department to inspect the property that is the subject of this application. |
| Signature of Applicant: |
| Printed Name of Applicant: |

15-251-01-080,007,028



February /27/2018 REF: Avondale Park

Impact Analysis of the anticipated impact of the proposed use on the surrounding properties, in response to the standards and factors specified in **Section 27-7.3.4.** of the DeKalb County Zoning Ordinance.

Section 27-832. Standards and factors governing review of proposed amendments to official zoning maps. The following standards and factors are found to be relevant to the exercise of the County's zoning powers and shall govern the review of all proposed amendments to the official zoning maps:

- A. Whether the zoning proposal is in conformity with the policy and intent of the Comprehensive Plan.
- **B.** Whether the zoning proposal will permit a use that is suitable in view of the use and development of adjacent and nearby properties.
- **C.** Whether the property to be affected by the zoning proposal has a reasonable economic use as currently zoned.
- **D.** Whether the zoning proposal will adversely affect the existing use or usability of adjacent or nearby properties.
- **E.** Whether there are other existing or changing conditions affecting the use and development of the property which give supporting grounds for either approval or disapproval of the zoning proposal.
- **F.** Whether the zoning proposal will adversely affect historic buildings, sites, districts, or archaeological resources.
- **G.** Whether the zoning proposal will result in a use which will or could cause excessive or burdensome use of existing streets, transportation facilities, utilities or schools.

Analysis

- **A.** MU-5 zoning designations are compatible with Neighborhood Center Character/Zoning Area that parcel 15 250 01 020 /027/028 listed under in Table 6-3 of the 2005-2025 DeKalb County Comprehensive Plan.
- B. The proposed site plan respects the adjacent development types. As noted on the plan, single family attached housing lines the North and east boundaries of the parcels, complementing the existing single family detached directly adjacent to the site. The mixed-use and commercial uses face Mountain Drive and the Kensington Marta Station.
- C. The current zoning designation is MU-5. The previously approved site plan contemplated 110 residential units divided in to single family detached, single family attached and fee simple condominiums, The proposed site plan takes a units reduction to 96 residential

units all single family attached, Making a more uniform product that will allow for similar density and an more manageable future HOA.

The approved site plan conserved 3 separate building for office and commercial space, the new propose site plan shows the same building being integrated in to one with a mixture of uses that will allow for section 27-2.18 of the current zoning code to facilitate the flexibility of uses and promote economic development in line with transit oriented development and the Kensington LCI.

- D. The site plan modification will not adversely affect the existing uses. Adjacent uses include single family homes, which are being respected with similar development type on the parcel in question. These homes' usability will not be changed. The area also includes garden office uses, a church and the Kensington Marta Station. Additionally, the usability of these properties will not be adversely affected.
- **E.** The previously approved site plan had dead end streets that conflicted with the operation of DeKalb fire department and DeKalb sanitation the proposed site plan allows for a for an open plan for emergency vehicles to move throughout the site, resolving issues with traffic flow with in the lay out.
- F. This parcel does not contain historic buildings, sites, districts or archeological resources.
- G. The proposed site plan promotes highly connected new streets throughout the parcel. The addition of a variety of housing options will increase the amount of people in the school district, including children, but will not be enough to affect local schools. Also the proximity with Kensington MARTA station will potentially allow for the new community to access massive transit and will bring more ridership to MARTA as contemplated on TOD.

Avondale Park Construction Materials

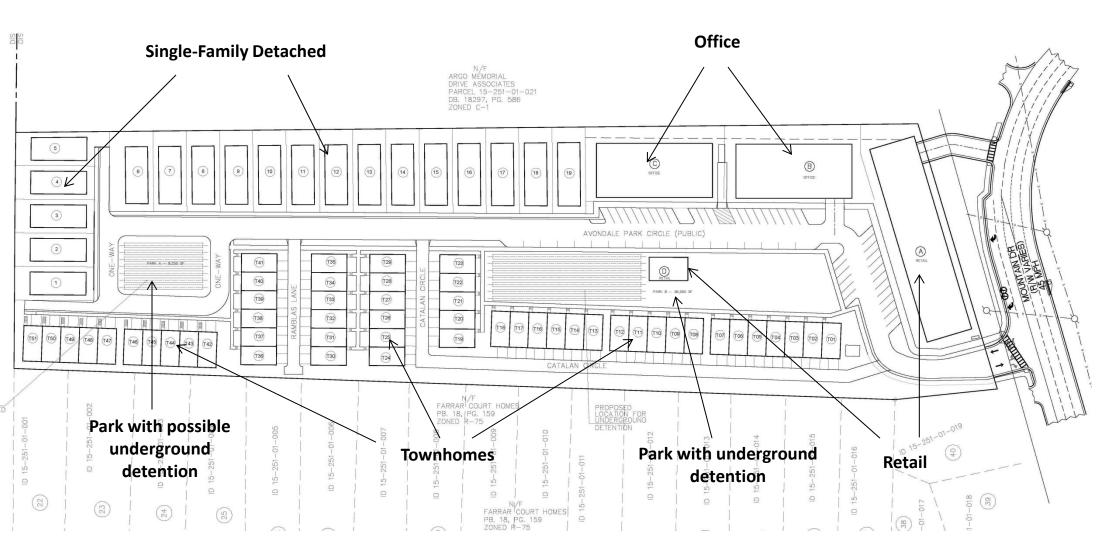
During construction contact

Felipe Castellanos

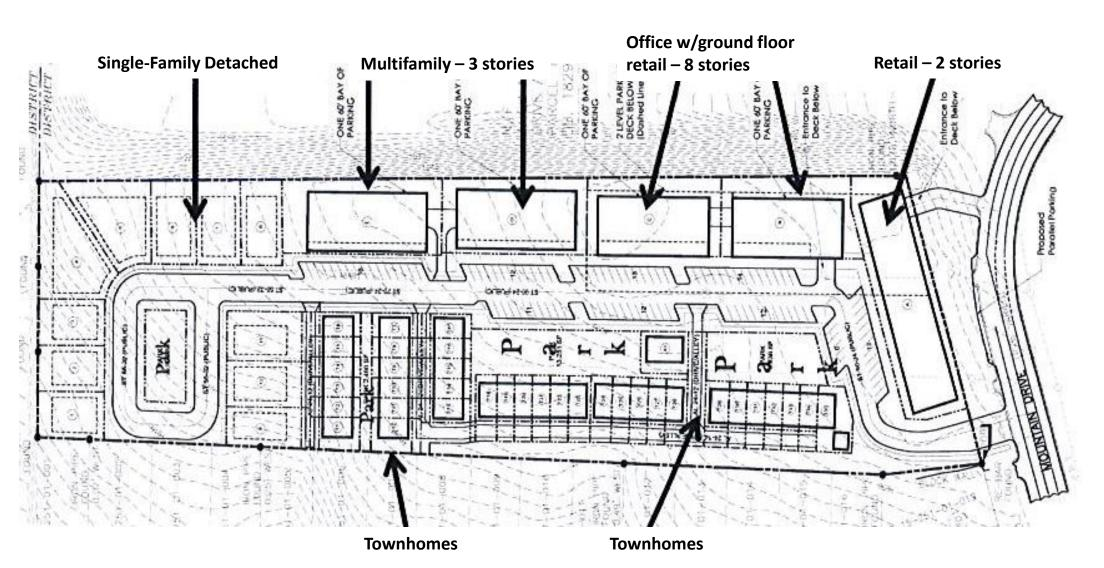
Tel: 404-857-1369 Fax: 888-419-1191

CONSTRUCTION DETAILS

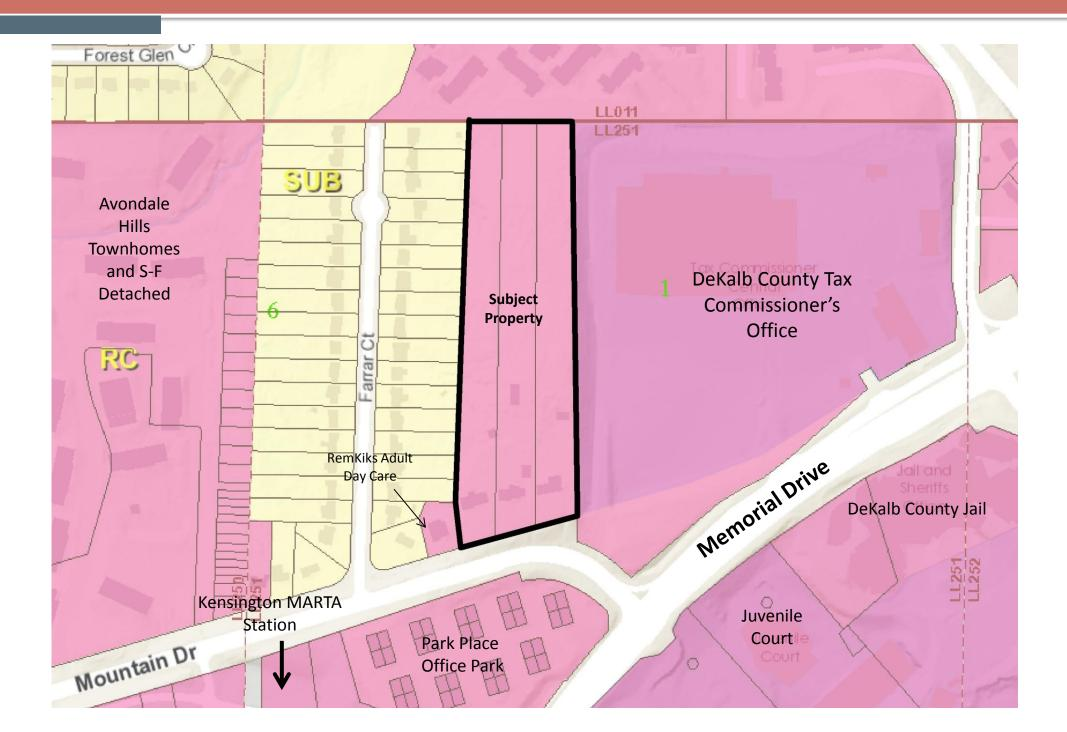
| RESIDENTIAL SINGLE FAMILY ATTACHED | |
|--------------------------------------|---|
| | Brick (soldier details, 45 angle details, stone detail) |
| | Concrete composite siding (hardie plank siding, panels, shingles) |
| | Natural Stone (stack stone, slate stone, tile stone and others) |
| | Sintetic Stone and Sintetic Stone Panels |
| | Real Stucco |
| Mix-Use-Commertial/Multi-Family BLDG | |
| | Cladding & Breakmetal (aluminum and metal panel systems) |
| | Concrete composite panels |
| | Glass venners and/or panels |
| | Real Stucco |
| | Brick |
| | Natural Stone (stack stone, slate stone, tile stone and others) |
| | Sintetic Stone and Sintetic Stone Panels |
| RETAIL BUILDINGS | |
| ···· | Cladding & Breakmetal (panel systems) |
| | Concrete composite panels |
| | Glass venners and/or panels |
| | Real Stucco |
| | Brick |
| | Natural Stone (stack stone, slate stone, tile stone and others) |
| | Sintetic Stone and Sintetic Stone Panels |



Site Plan dated 06-13-18







D. 4 CZ-18-22125 Aerial Photo



D. 4 CZ-18-21828 Site Photos



Front of subject property on Mountain Drive.

East side of subject property, viewed from parking lot of Tax Assessor's Office.