DeKalb County

DeKalb County Department of Planning & Sustainability

330 Ponce De Leon Avenue, Suite 500 Decatur, GA 30030

(404) 371-2155 / plandev@dekalbcountyga.gov

Michael Thurmond Chief Executive Officer Planning Commission Hearing Date: September 10, 2019, 6:30 P.M Board of Commissioners Hearing Date: September 24, 2019, 6:30 P.M.

STAFF ANALYSIS

	STATE ARACISIS				
	Case No.:	Z-19-1243389	Agenda	#: N. 12	
	Location/Address:	316 Wilkinson Drive	Commis	ssion District: 03	Super District: 06
	Parcel ID:	15-179-08-005			
	Request:	To rezone property from R-75 (Residential Medium Lot) District to RSM (Residential Small Lot Mix) District to construct a two-family residence (duplex).			
	Property Owner/Agent:	Natesha Taylor			
	Applicant/Agent:	Investment Realty of Atlanta, LLC			
	Acreage:	0.362 acres			
	Existing Land Use:	Single family residential			
	Surrounding Properties/ Adjacent Zoning:	To the north, south, and east are single family residences. Directly west is the DeKalb Memorial Park and is located within the City of Atlanta.			
	Comprehensive Plan: TN (Traditional Neighborhood)	Consistent	Inconsiste	nt X	
	Proposed Density: N/A		Existing Density	: One single far	mily detached structure
Proposed Units/Square Ft.: 2 attached single fami residences		2 attached single family	Existing Unit/So	quare Feet: 1,53	35 square feet
	Proposed Lot Coverage: 52.	1%	Existing Lot Cov	verage: 14.6%	

SITE AND PROJECT ANALYSIS

The subject property is a single-family residential lot located approximately .21 miles south of the Wilkinson Drive and Memorial Drive intersection in the Parkview subdivision of southwest DeKalb County. The property is located east of Wilkinson Drive which is classified as a local street. Based on the submitted survey, the property has a lot area of approximately 15,751 square feet which exceeds the 10,000 minimum square footage of its R-75 zoning classification. Currently, the lot is developed with a one-story, 1,535 square foot detached house that is currently vacant. A driveway from Wilkinson Drive is located along the interior side property line. The rear yard is enclosed by a wooden privacy fence.

The subject property was platted on April 4, 1940 as Lot 2, Block B of the Parkview Subdivision. The Parkview subdivision consist of lots with widths from 60 feet to 80 feet. Lots located to the north and east has widths of 70 feet, and the lot directly south has a lot widths of 80 feet. The character of the subdivision consists of mainly single family detached homes. Located north, south, and east of the subject property are single family detached homes. Directly west is the DeKalb Memorial Park which is located within the City of Atlanta.

The request is to rezone property from R-75 (Residential Medium Lot District) to RSM (Residential Small Lot Mix) District for a proposed two-family attached residence.

Per the submitted Letter-of-Intent, the goal is to demolish the existing single family detached structure and build two attached single family residences. Each home will be two stories with three bedrooms, two and half baths, with two car garage totaling 2, 862 heated square feet. The site will still access Wilkinson Drive and will meet all the setback and lot coverage requirements per the RSM zoning district.

Per the DeKalb County Zoning Ordinance, the purpose of the R-75 is to provide protections for existing development and to implement the future development map of the county's most current comprehensive plan. The current R-75 district prohibits attached single family structures. This request will would be inconsistent with the surrounding R-75 zoning and would result in spot zoning. In addition this request will also be inconsistent with it its' future land use classification of "Traditional Neighborhood Character Area".

LAND USE AND ZONING ANALYSIS

Section 27-832 of the Zoning Ordinance, "Standards and factors governing review of proposed amendments to the official zoning map" states that the following standards and factors shall govern the review of all proposed amendments to the zoning maps.

A. Whether the zoning proposal is in conformity with the policy and intent of the comprehensive plan:

Per the future land use map, the site is designated as a Traditional Neighborhood Character Area. The Comprehensive Plan states that the intent for Traditional Neighborhood Character Areas is to "preserve the style and appeal of older traditional neighborhood communities." The existing character of the Parkview Subdivision consist of only single family detached homes on each platted lot. The proposal of two attached single family structures on the subject lot would be inconsistent with the character of the subdivision.

B. Whether the zoning proposal will permit a use that is suitable in view of the use and development of adjacent and nearby properties:

If the zoning proposal is granted, the first house will face Wilkerson Drive while the second house will be positioned at the rear of the first house while giving an appearance of a single family detached home facing

Wilkerson Drive. However, the proposed zoning district and the attachment of the buildings will be inconsistent with the existing use and development of the adjacent and nearby properties.

C. Whether the property to be affected by the zoning proposal has a reasonable economic use as currently zoned:

In relation to other adjacent properties under their current R-75 classification indicates that the property has reasonable economic use as currently zoned.

D. Whether the zoning proposal will adversely affect the existing use or usability of adjacent or nearby property:

The approval of the RSM district on the subject site will affect the existing use or usability of adjacent properties.

E. Whether there are other existing or changing conditions affecting the use and development of the property, which give supporting grounds for either approval or disapproval of the zoning proposal:

This request will would be inconsistent with the surrounding R-75 zoning and would result in spot zoning therefore giving supporting grounds for disapproval of the zoning proposal.

F. Whether the zoning proposal will adversely affect historic buildings, sites, districts, or archaeological resources:

No historic buildings, sites, districts, or archaeological resources are located on the property or in the surrounding area.

G. Whether the zoning proposal will result in a use which will or could cause an excessive or burdensome use of existing streets, transportation facilities, utilities, or schools:

Because the zoning proposal would potentially result in only two new homes, it is not expected to generate a burdensome demand on existing infrastructure. The Department of Public Works Traffic Engineering Division has commented that a review of the application and a field inspection revealed no problems that would interfere with traffic flow.

H. Whether the zoning proposal adversely impacts the environment or surrounding natural resources:

There has been no indication that the zoning proposal will have adverse impacts on the environment or surrounding natural resources beyond those that are typical when new development occurs.

COMPLIANCE WITH DISTRICT STANDARDS

The site must comply with minimum development standards of the RSM (Residential Small Lot) District per Table 2.2 of the DeKalb County Zoning Ordinance.

STANDARD)	REQUIREMENT	PROPOSED	COMPLIANCE
UNIT SIZE		Min. 1,200 Square Ft	3,180 Heated Floor Area	Yes
DWELLING	UNITS/ACRE	4 Units Per Acre	N/A	N/A
BUILDING SETBACKS	FRONT SETBACKS	15 feet	20 Feet	Yes
	REAR SETBACKS	Min. 15 Feet	Above 15 Feet	Yes
LOT WIDTH	(Min.)	25 Feet	80.05 Feet	Yes
HEIGHT		Max. 3 Stories or 45 Feet	Max. 2 Stories	Yes
LOT COVER	AGE	Max. 70%	Max 52.1 %	Yes
OPEN SPAC	CE C	Min. 20% based	N/A	N/a
PARKING		Min. One and a half (1.5) spaces per dwelling unit, plus one-quarter (0.25) space per dwelling unit to accommodate guest parking.	Applicant is proposing a two-car garage and driveway	Yes

Staff Recommendation: DENIAL

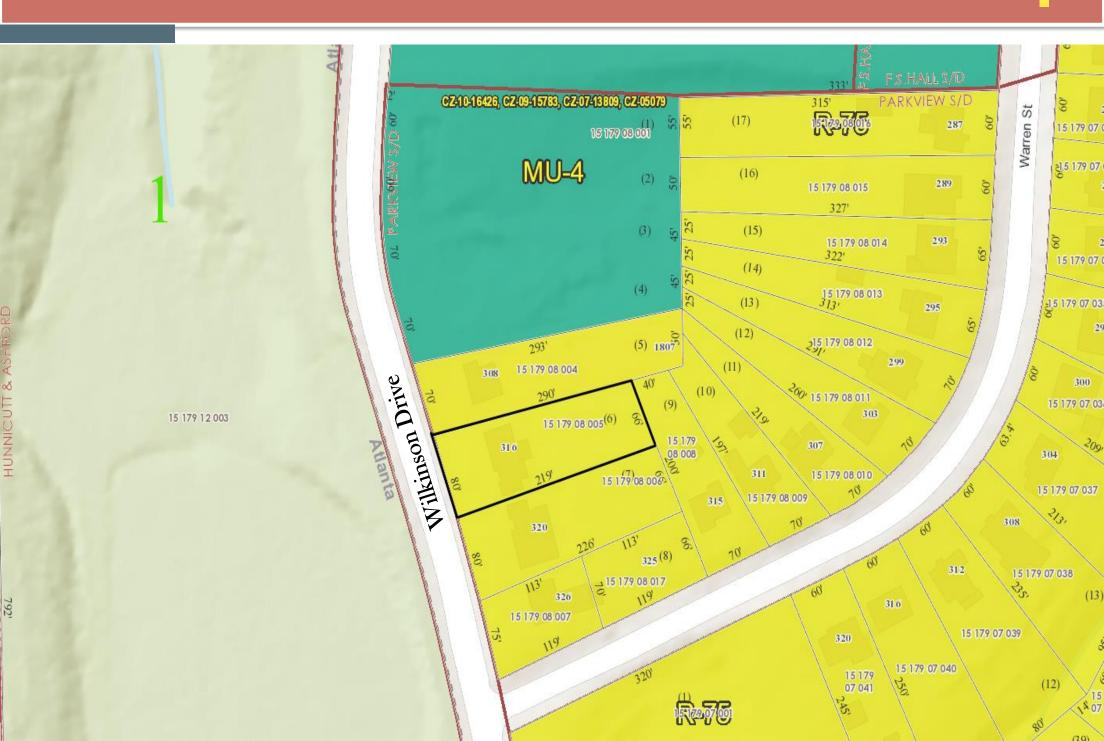
Per the DeKalb County Zoning Ordinance, the purpose of the R-75 is to provide protections for existing development and to implement the future development map of the county's most current comprehensive plan. The current R-75 district prohibits attached single family structures. This request will would be inconsistent with the surrounding R-75 zoning which and would result in spot zoning.

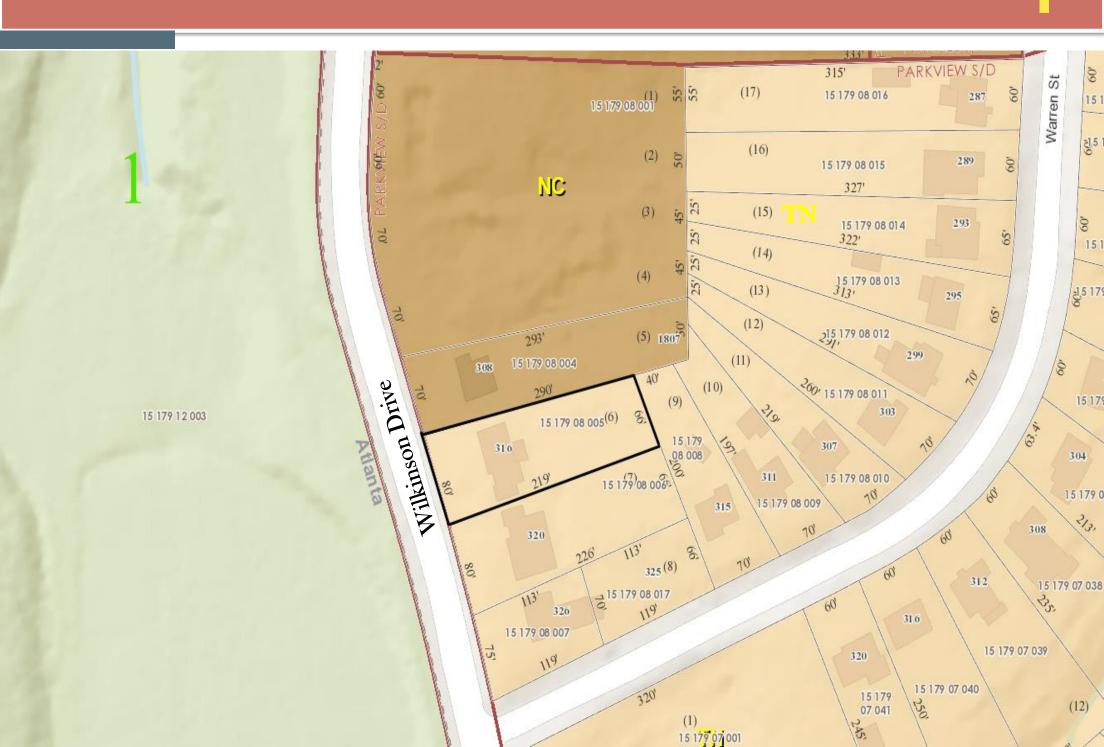
Per the future land use map, this site is designated as part of the Traditional Neighborhood Character Area. The Comprehensive Plan states that the intent for Traditional Neighborhood Character Areas is to "preserve the style and appeal of older traditional neighborhood communities." The existing character of the Parkview Subdivision consist of only single family detached homes on each platted lot. The proposal of two attached single family development on the subject lot would be inconsistent with the character of the subdivision.

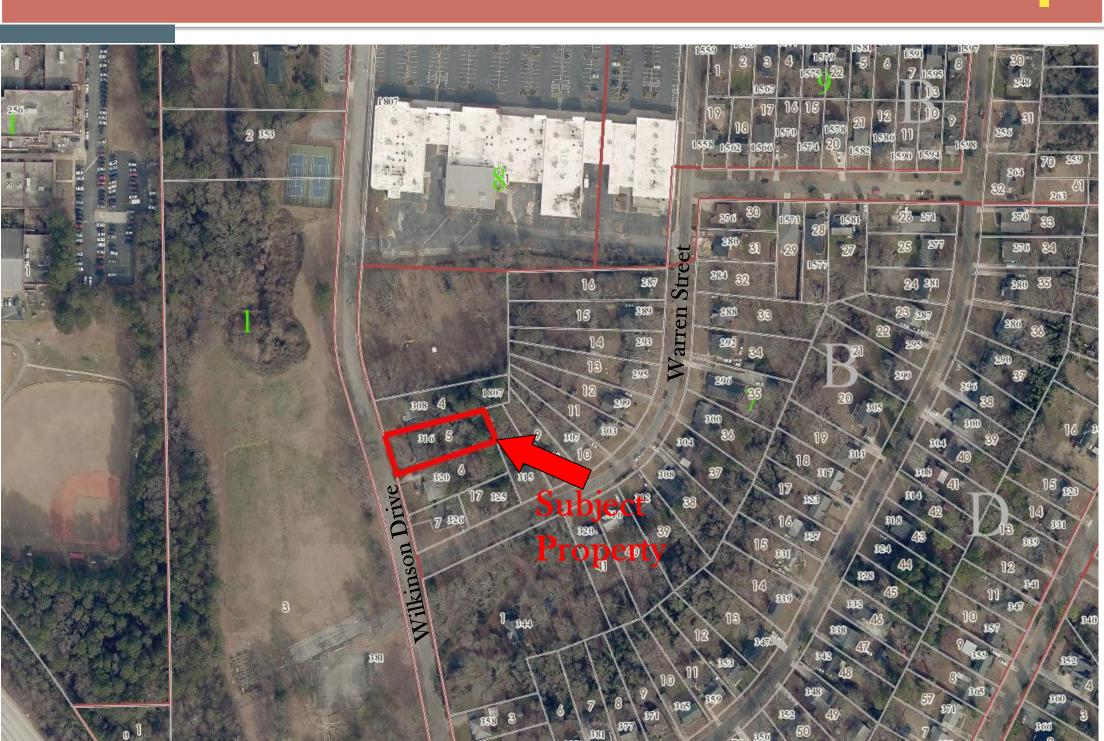
Therefore, for the reasons stated above, the Department of Planning and Sustainability recommends "Denial".

Attachments:

Maps Application Site Plans Proposed Renderings Departmental Comments









404.371.2155 (o) 404.371.4556 (f) DeKalbCountyGa.gov Clark Harrison Building 330 W. Ponce de Leon Ave Decatur, GA 30030

DEPARTMENT OF PLANNING & SUSTAINABILITY

Rezoning Application to Amend the Official Zoning Map of DeKalb County, Georgia
Date Received: 7/4/2019 Application No: 2-19-1343389
Applicant Name: Natesha Taylor Applicant E-Mail Address: Ntaylor Ob/2@gmail.com Applicant Mailing Address: 3379 Peachtree Rd NE Ste 555 Atlanta, 6A 303
Applicant Daytime Phone: (770) 309-8685 Fax:
Owner Name: <u>Investment Realty of Atlanta, LLC</u> If more than one owner, attach list of owners. Owner Mailing Address: <u>3379 Peachtree Rd NE Ste 555 Atlanta</u> Owner Daytime Phone:
Address of Subject Property: 316 Wilkinson Drive AH, GA 30317
Parcel ID#: 15 119 08 005
Acreage: Commission District: 3+6 Present Zoning District(s): R 75
Proposed Zoning District: <u>R5M</u>
Present Land Use Designation:
Proposed Land Use Designation (if applicable): N/A

404.371.2155 (o) 404.371.4556 (f) DeKalbCountyGa.gov

Clark Harrison Building 330 W. Ponce de Leon Ave Decatur, GA 30030

11/01/2018 MMA

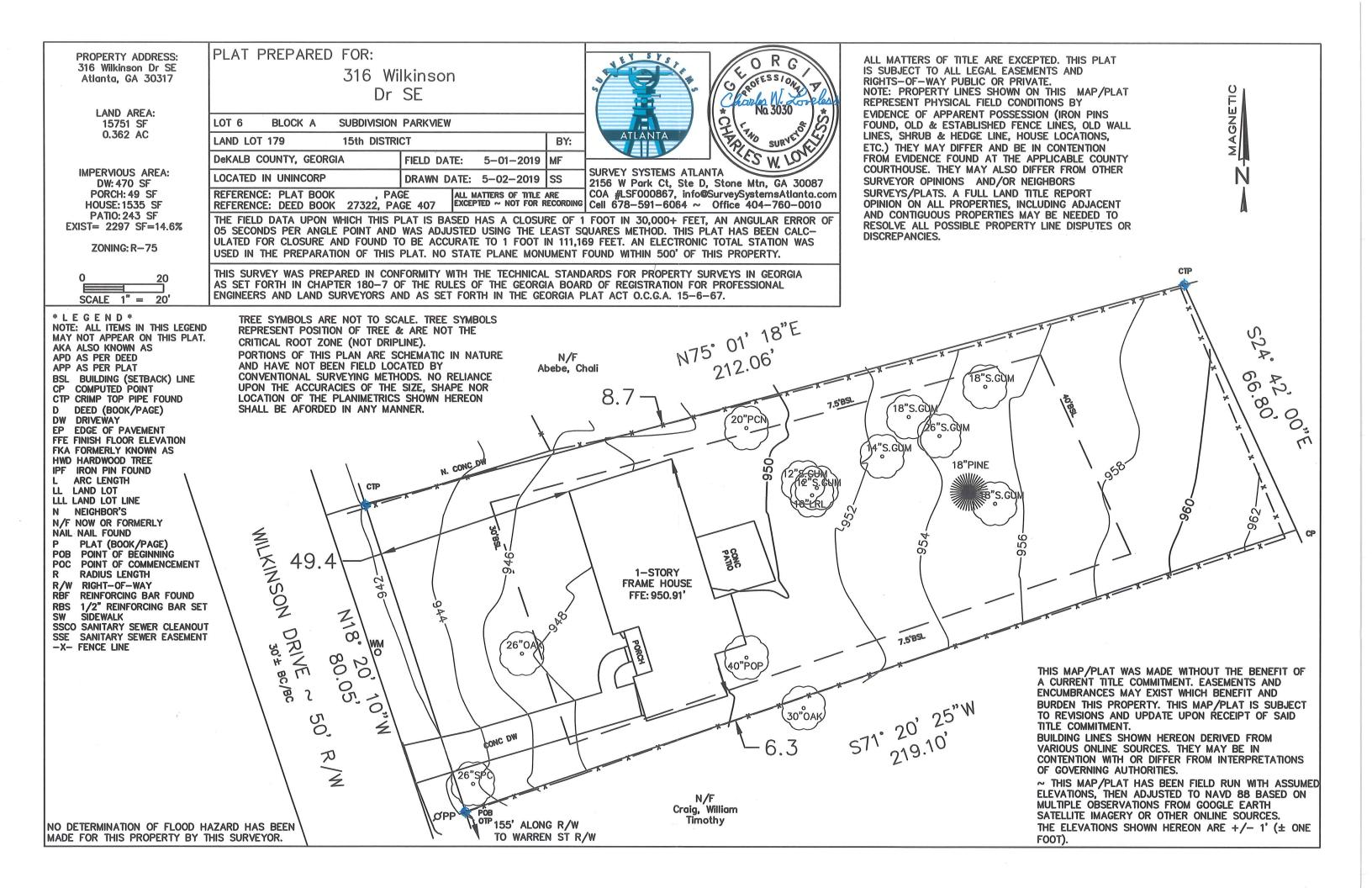
DEPARTMENT OF PLANNING & SUSTAINABILITY

WHAT TO KNOW BEFORE YOU FILE YOUR	APPLICAT	ION
Pre-submittal Community Meeting: Review Calendar Dates:	PC:	BOC:
Letter of Intent:Impact Analysis: Owner Authorization(s):	Campaign D	isclosure:
Zoning Conditions: Community Council Meeting: Pt	ıblic Notice, Sig	ms:
Tree Survey, Conservation: Land Disturbance Permit (LDP):	Sketch P	lat:
Bldg. Permits: Fire Inspection: Business License:	State Licen	ise:
Lighting Plan: Tent Permit: Submittal Format: NO STAPI	ES, NO BINDI	ERS PLEASE
Review of Site Plan		
Density: Density Bonuses: Mix of Uses: O)nen Snace·	Enhanced
Open Space: Setbacks: front sides side corner _	rear	I of Size:
Frontage: Street Widths: Landscape Strip	s: Buff	ers:
Parking Lot Landscaping: Parking - Auto: Parking -	Bicvcle:	Screening
Streetscapes: Sidewalks: Fencing/Walls:	Bldg. Height:	Bldg
Orientation: Bldg. Separation: Bldg. Materials: Roofs:	Fenestrati	ion:
Façade Design: Garages: Pedestrian Plan: Perimete	r Landscane Str	in.
Possible Variances:	- marranda po o a	·P·
	1	-
		
Comments:		
Planner: MBE	Date7	10/19
former some		
REZONING: RE. RLG. R-100. R-85. R-75. R-60. MEID DSM. MD_1		
REZONING: RE, RLG, R-100, R-85, R-75, R-60, MHP, RSM, MR-1 RNC, MR-2, HR-1, HR-2, HR-3, MU-1, MU-2, MU-3, MU-4, MU-5	\$500.00 \$750.00	
OI, OD, OIT, NS, C1, C2, M, M2	\$750.00 \$750.00	
LAND USE MAP AMENDMENT	\$500.00	
SPECIAL LAND USE PERMIT	\$400.00	
p:\current_planning\forms\application forms 2018\pre application conference form.docx		11/01/2018 MMA

MEETING SIGN-IN SHEET	
Project; 3/4 Wilkings Dr. C	
Facilitator: Natesha Taylor Location: 353 Wilkinson Dr. AH, GA 303	17
Name Address Phone E-Mail	
Mary G. Reed 380 Wilkinson An, 4165319. Wanggreed 1050000, m21	
(10 Ndette Poss 1709 FOITWOXHILL DISC (4)377-5756 *	
Thadys Mitchell 362 Wilkinson M. 58/44 379 9721	
Badie Daniel -386 Werkenson DR, 404371-8268	
Biende, MI la cia la 2 (180 c) (180 c) (180 c)	
Brenda Muhammad 400 SHOWard 302-4005	
tranette phrson 365 t/euros st *	
DENCE 5. HOWARD ST. SE.	

IMPACT ANALYSIS RESPONES

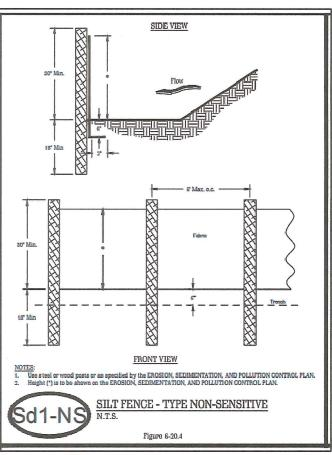
- A. Yes, the zoning proposal is in conformity with the policy and intent of the Comprehensive Plan.
- B. Yes, (2) family residences being built will be suitable of the use and development of adjacent and nearby properties.
- C. No, due to the current condition of the existing property the property value has decreased in comparable to other R-75 homes in the area.
- D. No, the re-zoning of the property will not adversely affect the usability of adjacent or nearby properties.
- E. None that I am aware of.
- F. No, historic buildings, sites, districts, or archaeological resources will be affected by the re-zoning.
- G. No excessive or burdensome use of existing streets, transportation facilities, utilities, or schools will be affected by zoning proposal.
- H. No, impacts to the environment or surrounding natural resources will be adversely affected by the zoning proposal.



PROPERTY ADDRESS: SITE PLAN PREPARED FOR: 316 Wilkinson Dr SE O MAGNETIC Atlanta, GA 30317 316 Wilkinson Dr SE LAND AREA: 15751 SF = 0.362 ACLOT 6 BLOCK A SUBDIVISION PARKVIEW LAND LOT 179 15th DISTRICT BY: IMPERVIOUS AREA: DeKALB COUNTY, GEORGIA PROPOSED FIELD DATE: 5-01-2019 SURVEY SYSTEMS ATLANTA DRIVEWAY: 3546 LOCATED IN UNINCORP 2156 W Park Ct, Ste D, Stone Mtn, GA, 30087 DRAWN DATE: 5-02-2019 SS HOUSES: 3180 SF COA #LSF000867, info@SurveySystemsAtlanta.com Cell 678-591-6064 ~ Office 404-760-0010 GARAGES: 1080 SF ALL MATTERS OF TITLE ARE EXCEPTED ~ NOT FOR RECORDIN REFERENCE: PLAT BOOK PAGE CONC PADS: 406 SF REFERENCE: DEED BOOK 27322, PAGE 407 TOTAL: 8212 SF=52.1% 24 HOUR CONTACT: SURVEY SYSTEMS & ASSOC., INC. ASSUMES NO LIABILITY OR REVISIONS: 7-11-2019 7-11-2019 ~HNL MAXIMUM: 70% Natesha Taylor SITE PLANS. IT IS THE CLIENT'S RESPONSIBILITY TO REVIEW 770.309.8685 **ZONING: RSM** PLANS FOR COMPLETENESS AND ACCURACY. ANY REDLINES, DISTURBED AREA ntaylor0612@gmail.com COMMENTS, CORRECTIONS, ALTERATIONS, ETC. (FROM CTP 11976 SF= ANYONE EXCEPT THE CLIENT) SHALL BE DEEMED AS 0.27493 AC BILLABLE AND ADDITIONAL CHARGES SHALL APPLY. SCALE 1" = 20' N75° 01' 18"E 52R. FLOOD HAZARD STATEMENT I HAVE THIS DATE, EXAMINED THE "FIA FLOOD HAZARD MAP" AND FOUND IN MY OPINION REFERENCED PARCEL IS NOT IN AN AREA HAVING SPECIAL FLOOD HAZARDS. N/F Abebe, Chali 66.80 2 PANEL 13089C0127J EFFECTIVE DATE: SEPTEMBER 23, 2011 ZONE "X" N. CONC DW PROPOSED GARAGE CTP PROPOSED GARAGE MILKINSON N18. DRIVE ~ PROPOSED CONC DRIVEWAY 80 20 ,05 2\$ DUMPSTER 0 50, 2 D POB OTP 155' ALONG R/W Craig, William Timothy TO WARREN ST R/W



IF YOU DIG GEORGIA...
CALL US FIRST!
UTILITIES PROTECTION CENTER
811
IT'S THE LAW
1-800-282-7411



Sd1-S INDICATES SILT FENCE

The installation of erosion and sedimentation control measures and practices shall occur prior to or concurrent with land disturbing activities.

Erosion and sedimentation control measures will be maintained at all times. If full implementation of the approved plan does not provide for effective erosion and sediment control additional erosion and sediment control measures shall be implemented to control or treat the sediment source.

Additional erosion controls shall be installed as deemed necessary by the on—site inspector. All lots/sites with 2' of fill or greater will require a compaction certificate by a professional registered engineer prior to a building permit and/or prior to footers being poured. Locate and field stake all utilities, easements, pipes flood limits, stream buffers, and tree save areas prior to any land disturbing activities.

All tree protection areas to be protected from sedimentation.

All tree protection devices to be installed prior to land disturbance and maintained until final landscaping.

All tree protection fencing to be inspected daily and repaired or replaced as needed.

A final as—built lot survey required prior to issuance of Certificate of Occupancy.

A final as—built water quality certificate required prior to Certificate of Occupancy.

Dumpsters and/or temporary sanitary facilities shall not be located in street or tree protection area or right-of-way.

Water quality BMP(s) to be installed at the time of final landscaping.

All collected water shall be directed to the water quality BMP(s).

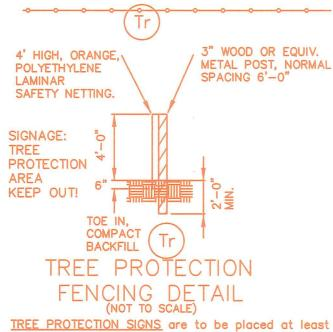
No water quality BMP(s) allowed in undisturbed stream buffers or tree save

No water quality BMP(s) allowed in undisturbed stream buffers or tree save/critical root zone.

Work hours and construction deliveries are: o Monday—Friday 7:00am—7:00pm
o Saturday 8:00am—5:00pm

I <u>Charles W. Loveless</u> certify under penalty of law that this plan was prepared after a site visit to the locations described herein by myself or my authorized agent, under my direct supervision.

INDICATES TREE PROTECTION FENCE



TREE PROTECTION SIGNS are to be placed at least every 50' along the length of the Tree Protection Fence. The signs should be in a language so that all workers on site are able to understand.

TREE PROTECTION AREA KEEP OUT!

TREE ENCLOSED BY THIS FENCE ARE PROTECTION BY PLANNING CONDITIONS AND ARE SUBJECTS OF A TREE PRESERVATION ORDER. TOWN & COUNTRY PLANNING ACT 1980

CONTRAVENTION OF TREE PRESERVATION ORDER MAY LEAD TO CRIMINAL PROSECUTION

THE FOLLOWING MUST BE OBSERVED BY ALL PERSONS

- THE PROTECTION FENCING MUST NOT BE REMOVED
- NO PERSON SHALL ENTER THE PROTECTED AREA

 NO MACHINE OR PLANT SHALL ENTER THE
- NO MACHINE OR PLANT SHALL ENTER THE PROTECTED
- NO MATERIALS SHALL BE STORED IN THE PROTECTED AREA
- NO SPOIL SHALL BE DEPOSITED IN THE PROTECTION AREA
- NO EXCAVATION SHALL OCCUR IN THE PROTECTED
 AREA

ANY INCURSION INTO THE PROTECTED AREA MUST BE WITH THE WRITTEN PERMISSION OF THE LOCAL PLANNING AUTHORITY

TPFINDICATES TREE PROTECTION FENCE

DeKALB COUNTY - NOTES

- 1. ALL LAND DISTURBANCE TO BE STABILIZED WITH VEGETATION UPON COMPLETION OF DEMOLITION.
- 2. ALL TREES TO REMAIN AND HAVE PROPERTY PROTECTION UNLESS APPROVED PLANS INDICATE OTHERWISE.
- 3. ALL DEMOLITION DEBRIS TO BE HAULED OFF SITE.
- 4. DUMPSTERS AND/OR TEMPORARY SANITARY FACILITIES SHALL NOT BE LOCATED IN THE STREET OR TREE PROTECTION AREA OR OTHER RIGHT OF WAY.
- 5. ADDITIONAL EROSION CONTROLS SHALL BE INSTALLED AS DEEMED NECESSARY BY THE ON-SITE INSPECTOR(S).
- 6. CALL FOR FINAL INSPECTION AT (404) 371-4913

EROSION CONTROL LEGEND
APPLY TO ALL DISTURBED AREAS

A. TEMPORARY COVER OF PLANT
RESIDUES APPLIED TO THE SOIL SURFACE
FOR A PERIOD OF (6) MONTHS OR LESS
WHEN SEEDING IS NOT PRACTICAL

ESTABLISHING A TEMPORARY
NEGATIVE COVER WITH FAST
GROWING SEEDING ON DISTURBED
AREAS. SEE EROSION CONTROL NOTES

DS3
COVER SUCH AS TREES, SHRUBS,
VINES, GRASSES OR LEGUMES
ON DISTURBED AREAS. SEE ENLARGED PLANS
DISTURBED AREAS STABILIZATION
(WITH SODDING)

CONTROLLING SURFACE AND AIR
MOVEMENT OF DUST ON LAND
DISTURBING ACTIVITIES

CUT-OFF & CAP ALL UTILITIES AT THE PROPERTY LINE FOR FUTURE USE

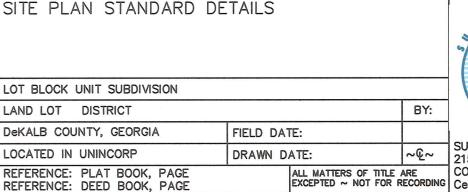
NO UTILITY WORK PROPOSED

NO GRADING NO CUT, NO FILL NO TREES REMOVED PROTECT ALL TREES

NO PROPOSED GRADING EXCEEDING TWO (2)'. CONTOURS SHOWN ARE EXISTING. MAX 3H:1V SLOPES

USE EXIST DW AS CONSTRUCTION OUTLET

REVISIONS:



SURVEY SYSTEMS ATLANTA
2156 W Park Ct, Ste D, Stone Mtn, GA 30087
COA #LSF000867, info@SurveySystemsAtlanta.com
Cell 678-591-6064 ~ Office 404-760-0010

RG


ROFESSIONA

Na 3030


SURVEY SYSTEMS & ASSOC., INC. ASSUMES NO LIABILITY OR RESPONSIBILITY FOR ERRORS OR OMISSIONS ON DEMO OR SITE PLANS. IT IS THE CLIENT'S RESPONSIBILITY TO REVIEW PLANS FOR COMPLETENESS AND ACCURACY. ANY REDLINES, COMMENTS, CORRECTIONS, ALTERATIONS, ETC. (FROM ANYONE EXCEPT THE CLIENT) SHALL BE DEEMED AS BILLABLE AND ADDITIONAL CHARGES SHALL APPLY.

24 HR CONTACT:

Front View of 1st Single Family



7/11/2019









DEKALB COUNTY GOVERNMENT PLANNING DEPARTMENT DISTRIBUTION FORM

NOTE: PLEASE RETURN ALL COMMENTS VIA EMAIL OR FAX TO EXPEDITE THE PROCESS TO MICHELLE ALEXANDER MMALEXANDER@DEKALBCOUNTYGA.GOV OR JOHN REID JREID@DEKALBCOUNTYGA.GOV

COMMENTS FORM: PUBLIC WORKS TRAFFIC ENGINEERING

Case No.: Z-19-1243389 Parcel I.D. #:_/	5-179-08-005
Address: 3/6	
1 11	
MIKINSON UN	
MICANTA, CH	
Adjacent R	oadwav (s):
(classification)	(classification)
(Classification)	(classification)
Capacity (TPD)	Capacity (TPD)
Latest Count (TPD)	Latest Count (TPD)
Hourly Capacity (VPH)	Hourly Capacity (VPH) Peak Hour. Volume (VPH)
Existing number of traffic lanes	Existing number of traffic lanes
Existing right of way width	Existing right of way width Proposed number of traffic lanes
Proposed right of way width	Proposed right of way width
Please provide additional information relating to the following stated According to studies conducted by the Institute of Traffic Engineer generate an average of fifteen (15) vehicle trip end (VTE) per 1, 00 factor. Based on the above formula, the square foot place with approximately peak hour vehicle trip ends. Single Family residence, on the other hand, would generate ten (1 peak hour factor. Based on the above referenced formula, the a maximum of units per acres, and the given fact that the provehicle trip end, and peak hour vehicle trip end would be generated.	ers (ITE) 6/7 TH Edition (whichever is applicable), churches 00 square feet of floor area, with an eight (8%) percent peak hour e of worship building would generatevehicle trip ends, 0) VTE's per day per dwelling unit, with a ten (10%) percent(Single Family Residential) District designation which allows oject site is approximatelyacres in land area,daily
COMMENTS:	
MAN And Sixld REVER	sed found Mothers that
CHOCKETTE THE THE	2 past car.
9 K	# 34.
	1
	Signature: David Moss

DeKalb County Board of Health

404.508.7900 • www.dekalbhealth.net 8/15/2019

N.9	LP-19-1243387 2019-4076 15-090-01-013
3101 Clifto	on Springs Road, Decatur, GA 30034
Amend	lment
- Please	review comments.
:	
N.10	Z-19-1243386 2019-4077 15-090-01-013
3101 Clifto	on Springs Road, Decatur, GA 30034
Amend	
- Plesae	review comments.
-	
N.11	Z-19-1243388 2019-4077 15-090-01-013
3101 Clifto	on Springs Road, Decatur, GA 30034
Amend	
- Please	review comments.
1 10000	
_	
N.12	Z-19-1243389 2019-4079 15-179-08-005
316 Wilkin	nson Drive, Atlanta, GA 30317
Amend	
_	
- Please	review comments.