DeKalb County

DeKalb County Department of Planning & Sustainability

330 Ponce De Leon Avenue, Suite 500 Decatur, GA 30030

(404) 371-2155 / plandev@dekalbcountyga.gov

Michael Thurmond Chief Executive Officer Planning Commission Hearing Date: November 07, 2019, 6:30 P.M Board of Commissioners Hearing Date: November 21, 2019, 6:30 P.M.

STAFF ANALYSIS

Case No.:	Z-19-1243508	Age	enda #: N.5	
Location/Address:	6540 and 6556 Covington 2314 and 2338 Wellborn	• .	mmission District: 05	Super District: 07
Parcel ID:	16-072-01-001, 16-072-0	1-002, 16-071-0	05-006, 16-071-02-105	
Request:	To rezone properties from Lot) District to RSM (Residence 72 single family attached	dential Small Lot	t) District to allow for t	the development of
Property Owner/Agent:	Dean Cowart			
Applicant/Agent:	Ken Wood			
Acreage:	9.03 acres			
Existing Land Use:	Wooded Lot(s)			
Surrounding Properties/ Adjacent Zoning:	The properties to the nor District containing single C-1 (Local Commercial) D Covington Road, is the De (Medium Density Resider	family detached strict and is a w Kalb Southeast	d homes. The property vooded lot. The proper	to the west in zoned ty to the south, across
Comprehensive Plan:	Commercial Redevelopm Suburban (SUB)	ent Corridor (C	CRC) X Consistent	Inconsistent
Proposed Density: 7.97 uni	ts per acre	Existing De	ensity: N/A	

Existing Units/Square Feet: N/A

Existing Lot Coverage: N/A

PC 11-07-2019

Proposed Square Ft.: N/A

Proposed Lot Coverage: 33%

Subject Property

The subject property consists of four wooded parcels totaling 9.03 acres with frontage along Covington Highway, Wellborn Road and DeKalb Medical Parkway. The surrounding properties along Covington Highway are vacant wooded lots. The western properties along Wellborn Road are vacant wooded lots and single-family residences eastern along Dekalb Medical Parkway. Directly across from the subject property along Covington Highway is the Southeast Athletic Complex. Directly across from the subject property along Wellborn Road is vacant wooded lots and single-family residences.

Zoning History

The four parcels contain two zonings. Adjacent properties at 6540 Covington Highway and 6556 Covington Highway are zoned C-1 (Local Commercial) District. The property at 6540 Covington Highway is the only property that contains condition CZ-07-13332. This condition limited the commercial uses and building materials along with road improvements and sidewalks along Covington Highway. The properties off Wellborn Road and Dekalb Medical Parkway at 2338 Wellborn Road and 2314 Wellborn Road are zoned RSM (Small Lot Residential Mix) District.

Zoning Analysis

The properties at 6540 Covington Highway and 6556 Covington Highway are zoned C-1 (Local Commercial) District. The property at 6540 Covington Highway is adjacent to another C-1 zoned property and abuts RSM zoned properties in the rear. The property at 6556 is adjacent to C-1 zoned property to the west, 6540 Covington Highway, and east, R-100 (Residential Medium Lot-100) District to the east. The proposed rezoning to RSM and development would be compatible with surrounding zoning and land uses.

The 2035 Comprehensive Plan designates the future land use for these properties in the Commercial Redevelopment Corridor (CRC) Character Area. The intent of the Commercial Redevelopment Corridor is to promote the redevelopment of declining commercial corridors. While the proposed rezoning from C-1 (Local Commercial) District to RSM (Small Lot Residential) would eliminate the opportunity for commercial development on these properties, it would create density by adding housing units and provide for more mixed-use zoning along Covington Highway. The proposed land use of townhomes is one of the primary land uses and the RSM zoning is a permitted zoning for the Suburban Character Area.

The properties at 2338 Wellborn Road and 2314 Wellborn Road are zoned RSM (Small Lot Residential Mix) District. Both properties abut RSM zoning districts containing single family detached residences along the eastern property lines. The property at 2314 Wellborn Road is also adjacent to RSM zoning district containing educational academy land use. The property at 2338 Wellborn is adjacent to undeveloped wooded property zoned C-1 (Local Commercial). The current zoning of RSM would be compatible with surrounding zoning district and land uses.

The 2035 Comprehensive Plan designates the future land use for these properties in the Suburban (SUB) Character Area. The intent of the Suburban Character Area is to recognize those areas of the county that have developed in traditional suburban land use patterns while encouraging new development to have increased connectivity and accessibility. The proposed land use of townhomes is one of the primary land uses and the RSM zoning is a permitted zoning for the Suburban Character Area.

Project Analysis

Per the submitted application, the site plan dated October 2019 depicts 72 font loaded single family attached townhomes at proposed density of 7.94 units per acre. The site plan shows the properties at 6540 and 6556 Covington Highway and 2338 Wellborn Road as one combined parcel. A detention is proposed for 2314 Wellborn Road. The

applicant proposes 3.22 acres of open space, 162 parking spaces and two storm water detention facilities: one along Covington Highway and the other at 2314 Wellborn Road. A private road is proposed to connect the properties with the main entry/exit access off DeKalb Medical Parkway. A fire access only entry/exit is proposed off Covington Highway.

Impact Analysis

Section 27-7.3.4 of the DeKalb County Code states that the following standards and factors shall govern the review of all proposed amendments to the Official Zoning Map.

A. Whether the zoning proposal is in conformity with the policy and intent of the comprehensive plan:

The 2035 Comprehensive Plan designates the subject site(s) within the Commercial Redevelopment Corridor (CRC) Character Area and the Suburban (SUB) Character Area. The intent of the Commercial Redevelopment Corridor (CRC) Character Area is to promote the redevelopment of declining commercial corridors and to improve the function and aesthetic appeal of more stable commercial corridors. The intent of the Suburban (SUB) Character Area is to recognize those areas of the county that have developed in traditional suburban land use patterns while encouraging new development to have increased connectivity and accessibility. The proposed rezoning to RSM (Residential Small Lot) District and the development of townhomes is compatible with the policy and intent of the Commercial Redevelopment Corridor (CRC) Character Area and the Suburban (SUB) Character Area in the 2035 Comprehensive Plan.

B. Whether the zoning proposal will permit a use that is suitable in view of the use and development of adjacent and nearby properties:

The proposed rezoning to the RSM (Small Lot Residential Mix) District to permit for the development of 72 single family attached townhomes at a proposed density of 7.92 units per acres is suitable given the adjacent residential land uses.

C. Whether the property to be affected by the zoning proposal has a reasonable economic use as currently zoned:

The site as currently zoned C-1 (Local Commercial) District and has been a challenge in attracting retail/commercial uses to develop these lots. The current wooded lot does not provide a reasonable economic use as currently zoned.

D. Whether the zoning proposal will adversely affect the existing use or usability of adjacent or nearby property:

The rezoning request to the RSM (Small Lot Residential Mix) District should not adversely affect the use or usability of adjacent and/or nearby residential properties along Covington Highway, Wellborn Road or Dekalb Medical Parkway.

E. Whether there are other existing or changing conditions affecting the use and development of the property, which give supporting grounds for either approval or disapproval of the zoning proposal:

The existing undeveloped land on all four properties provides no economic use. The proposed rezoning to RSM Develop townhomes aligns with the surrounding land uses and future land use provides grounds for approval of this rezoning proposal.

F. Whether the zoning proposal will adversely affect historic buildings, sites, districts, or archaeological resources:

The proposed rezoning will not adversely affect historic buildings, sites, districts or archaeological resources.

G. Whether the zoning proposal will result in a use which will or could cause an excessive or burdensome use of existing streets, transportation facilities, utilities, or schools:

The zoning proposal to the RSM District to develop 61 residences would increase traffic along Wellborn Road and DeKalb Medical Parkway however the Department of Public Works – Traffic Engineering found nothing that would disrupt traffic flow. The Department of Public Works – Transportation requires pedestrian street lights at 80-foot spacing, five-foot landscape strip, six-foot sidewalks, bike lanes and a right of way dedication of 35 ft from centerline on Wellborn Road. Along Dekalb Medical Parkway, Transportation requires pedestrian scale street lights, three-foot landscape strip and six-foot sidewalk. A review by the Georgia Department of Transportation will be needed long Covington Highway along with five-foot landscape street, six-foot sidewalks, pedestrian scale street lights and a minimum of dedication of 50 ft from centerline. The Dekalb County Department of Public Works – Water and Sewer noted that the tapping of the six-inch waterlines will not be allowed.

The DeKalb County School District stated that this development will add 24 students to the following schools: five at Panola Way Elementary School, four at Miller Grove Middle School, five at Miller Grove High School, nine at other DeKalb County School District schools, and one student for a private school. All three neighborhood schools have capacity for additional students.

H. Whether the zoning proposal adversely impacts the environment or surrounding natural resources.

The rezoning proposal to the RSM district will not adversely impact the environment or surrounding natural resources.

COMPLIANCE WITH DISTRICT STANDARDS

Per the chart below, the proposed RSM single-family attached townhomes can comply with minimum development standards of the RSM (Residential Small Lot) District per Table 2.2 of the DeKalb County Zoning Ordinance.

RSM STANDARD	REQUIREMENT	PROPOSED	COMPLIANCE
MIN. LOT WIDTH	25 ft	Not labeled on submitted site plan	To be determined. (TBD)
MIN. LOT AREA	1,000 sq. ft.	1,200 sq. ft.	YES
FRONT SETBACK	Min 20 ft.	10 ft	NO
INTERIOR LOT - SIDE	N/A	N/A	N/A
REAR	15 ft	15 ft	YES
DWELLING UNITS PER ACRE	4-8	7.94	YES

MAX. LOT COVERAGE	70%	33%	YES
HEIGHT	3 stories or 45 ft	2 stories	YES
MIN. PARKING Article 6	Minimum 1.75 parking spaces	Not labeled on submitted site plan	TBD
OPEN SPACE	Minimum 20% if site is > 5 acres. Site is 9.03 acres	36 %	YES
Linear Feet of Sidewalk	5-feet wide	None depicted on site plan	No.

Staff Recommendation: Approval with Conditions

The proposed request to rezone properties at 6540 Covington Highway, 6556 Covington Highway, 2338 Wellborn Road and 2314 Wellborn Road from C-1 (Local Commercial) District and RSM (Residential Small Lot) District to RSM (Residential Small Lot) District to allow for the development of 72 single family attached townhomes at a proposed density of 7.94 units per acre is compatible with the surrounding and adjacent properties and complies with the RSM district standards. The request to allow for the development of 72 single family attached townhomes is compatible with the Commercial Redevelopment Corridor (CRC) Character Area and the Suburban (SUB) Character Area in the 2035 Comprehensive Land Use Plan and the following policies: density increases, infill development and residential protection.

Therefore, it is the recommendation of Planning and Sustainability Department that the rezoning from R C-1 (Local Commercial) District to RSM (Small Lot Residential Mix) District be APPROVED along with staff's recommendation conditions.

- 1. Subject property shall be developed with no more than 72 attached single-family townhomes per the site plan dated October 2019 submitted to the Planning and Sustainability Department on 10/17/2019.
- 2. Townhome facades shall be constructed with at least three sides brick, stacked stone, or masonry stucco excluding architectural decorative features.
- 3. The Department of Public Works -Transportation requires review by Georgia Department of Transportation prior to permitting along Covington Highway. Six-foot sidewalks, six-foot landscape strip and pedestrian street scale lights on Covington Highway.
- 4. The Department of Public Works -Transportation requires six-foot sidewalks, three-foot landscape strip and pedestrian street scale lights on Dekalb Medical Parkway.
- 5. The Department of Public Works -Transportation requires six-foot sidewalks, five-foot landscape strip, pedestrian street scale lights and bike lanes on Wellborn Road.
- 6. Rental units shall be limited to 35%
- 7. There shall be a mandatory home owners association for this development in compliance with state law and the Code of DeKalb County.

Attachments

- 1. Department Comments
- 2. Division Comments
- 3. Application

- 4. Site Plan
- 5. Zoning Map
- 6. Land Use Map
- 7. Site Photos

NEXT STEPS

Following an approval of this zoning action, one or several of the following may be required:

- ✓ **Land Disturbance Permit** (Required for of new building construction on non-residential properties, or land disturbance/improvement such as storm water detention, paving, digging, or landscaping.)
- ✓ **Building Permit** (New construction or renovation of a building (interior or exterior) may require full plan submittal or other documentation. zoning, site development, watershed and health department standards will be checked for compliance.)
- ✓ **Certificate of Occupancy** (Required prior to occupation of a commercial space and for use of property for any business type. The issuance follows the review of submitted plans if required based on the type occupancy.)
 - **Plat Approval** (Required if any parcel is being subdivided, re-parceled, or combined. Issued "administratively"; no public hearing required.)
- ✓ **Sketch Plat Approval** (Required for the subdivision of property into three lots or more. Requires a public hearing by the Planning Commission.)

Overlay Review (Required review of development and building plans for all new construction or exterior modification of building(s) located within a designated overlay district.)

Historic Preservation (Certificate of Appropriateness required for any proposed changes to building exteriors or improvements to land when located within the Druid Hills or the Soapstone Geological Historic Districts. Historic Preservation Committee public hearing may be required.)

Variance or Special Exception (Required seeking relief from any development standards of the Zoning Ordinance. A public hearing and action by the Board of Appeals are required for most variances.)

Minor Modification (Required if there are any proposed minor changes to zoning conditions that were approved by the Board of Commissioners. The review is administrative if the changes are determined to be minor as described by Zoning Code.)

Major Modification (Required submittal of a complete zoning application for a public hearing if there are any proposed changes to zoning conditions approved by the Board of Commissioner on a prior rezoning.)

Business License (Required for any business or non-residential enterprise operating in Unincorporated DeKalb County, including in-home occupations).

Alcohol License (Required permit to sell alcohol for consumption on-site or packaged for offsite consumption. Signed and sealed distance survey is required. Background checks will be performed.)

Each of the approvals and permits listed above require submittal of application, fees and supporting documents. Please consult with the appropriate department/division.





DEKALB COUNTY GOVERNMENT PLANNING DEPARTMENT DISTRIBUTION FORM

NOTE: PLEASE RETURN ALL COMMENTS VIA EMAIL OR FAX TO EXPEDITE THE PROCESS TO MICHELLE ALEXANDER mmalexander@dekalbcountvga.gov AND/OR LASONDRA HILL lahill@dekalbcountvga.gov

COMMENTS FORM: PUBLIC WORKS TRAFFIC ENGINEERING

Case No.: Z-19-1243508 Parcel I.D. #: 16-0 Address: 6540 3 6556 COULAGE TOLI WAR	572-01-001
Well burn Adjacent Road	<u>way (s):</u>
(classification)	(classification)
Capacity (TPD) Latest Count (TPD) Hourly Capacity (VPH) Peak Hour. Volume (VPH) Existing number of traffic lanes Existing right of way width Proposed number of traffic lanes Proposed right of way width Please provide additional information relating to the following statem	
According to studies conducted by the Institute of Traffic Engineers (generate an average of fifteen (15) vehicle trip end (VTE) per 1, 000 se factor. Based on the above formula, thesquare foot place of with approximatelypeak hour vehicle trip ends.	ware feet of floor area, with an eight (8%) percent peak hour
Single Family residence, on the other hand, would generate ten (10) V peak hour factor. Based on the above referenced formula, the	Single Family Residential) District designation which allows site is approximately acres in land area, daily
COMMENTS:	
Field And plans Reviewed.	Found NoThing flag
	Signature:



DEKALB COUNTY GOVERNMENT PLANNING DEPARTMENT DISTRIBUTION FORM

The following areas below may warrant comments from the Development Division. Please respond accordingly as the issues relate to the proposed request and the site plan enclosed as it relates to Chapter 14. You may address applicable disciplines.

DEVELOPMENT ANALYSIS:

• Transportation/Access/Row

Consult the Georgia DOT as well as the DeKalb County Transportation Department prior to land development permit. Verify widths from the centerline of the roadways to the property line for possible right-of-way dedication. Improvements within the right-of-way may be required as a condition for land development application review approval. Safe vehicular circulation is required. Paved off-street parking is required.

• Storm Water Management

Compliance with the Georgia Stormwater Management Manual, DeKalb County Code of Ordinances 14-40 for Stormwater Management and 14-42 for Storm Water Quality Control, to include Runoff Reduction Volume where applicable is required as a condition of land development permit approval. Use Volume Three of the G.S.M.M. for best maintenance practices. Use the NOAA Atlas 14 Point Precipitation Data set specific to the site. Recommend Low Impact Development features/ Green Infrastructure be included in the proposed site design to protect as much as practicable the statewaters and special flood hazard areas.

• Flood Hazard Area/Wetlands

The presence of FEMA Flood Hazard Area was not indicated in the County G.I.S. mapping records for the site; and should be noted in the plans at the time of any land development permit application. Encroachment of flood hazard areas require compliance with Article IV of Chapter 14 and FEMA floodplain regulations.

• Landscaping/Tree Preservation

Landscaping and tree preservation plans for any building, or parking lot must comply with DeKalb County Code of Ordinances 14-39 as well as Chapter 27 Article 5 and are subject to approval from the County Arborist.

• Tributary Buffer

State water buffer (a lake or detention pond) was reflected in the G.I.S. records for the site.

Typical state waters buffer have a 75' undisturbed stream buffer and land development within the undisturbed creek buffer is prohibited without a variance per DeKalb County Code of Ordinances 14-44.1.

• Fire Safety

<u>Plans for land development permit must comply with Chapter 12 DeKalb County Code for fire protection and prevention.</u>

DeKalb County School District Development Review Comments

Submitted to: DeKalb County Case #: Z-19-1243508

Parcel #: 16-071-02-105;16-071-05-006;16-

072-01-001;16-072-01-002

Analysis Date: 10/28/2019

Name of Development: Covington Hwy & Wellborn Rd

Location: 6540 & 6556 Covington Hwy; 2314 & 2338 Wellborn Rd

Description: Proposed 72 single-family attached townhomes

Impact of Development: When fully constructed, this development would be expected to house 24 students: 5 at Panola

Way ES, 4 at Miller Grove MS, 5 at Miller Grove HS, 9 at other DCSD schools, and 1 in private

school. All three neighborhood schools have capacity for additional students.

	Panola Way	Miller Grove	Miller Grove	Other DCSD	Private	
Current Condition of Schools	ES	MS	HS	Schools	Schools	Total
Capacity	850	1,127	1,830			
Portables	3	16	0			
Enrollment (Oct. 2019)	787	860	1,256			
Seats Available	63	267	574			
Utilization (%)	92.6%	76.3%	68.6%			
New students from development	5	4	5	9	1	24
New Enrollment	792	864	1,261			
New Seats Available	58	263	569			
New Utilization	93.2%	76.7%	68.9%			

Yield Rates		Attend Home School	Attend other DCSD School	Private School	Total
Elementary		0.075382	0.077793	0.006456	0.159631
Middle		0.060176	0.029622	0.002230	0.092028
High		0.065514	0.015739	0.001712	0.082965
Total		0.2011	0.1232	0.0104	0.3346
Student Calculations					
Proposed Units	7:	2	1		
Unit Type	TI	Н	1		
Cluster	Miller Gr	ove HS	1		
-		Attend Home	Attend other	Private	
Units x Yield		School	DCSD School	School	Total
Elementary		5.43	5.60	0.46	11.49
Middle		4.33	2.13	0.16	6.62
High		4.72	1.13	0.12	5.97
Total		14.48	8.86	0.74	24.08
	,	Attend Home	Attend other	Private	
Anticipated Stude	nts	School	DCSD School	School	Total
Panola Way ES		5	6	1	12
			_	•	•
Miller Grove MS		4	2	0	6
Miller Grove MS Miller Grove HS		4 5	2 1	0	6



DEKALB COUNTY GOVERNMENT PLANNING DEPARTMENT DISTRIBUTION FORM

NOTE: PLEASE RETURN ALL COMMENTS VIA EMAIL OR FAX TO EXPEDITE THE PROCESS TO MICHELLE M ALEXANDER minalexander@dekalhcountyga.gov or john reid ireid@dekalhcountyga.gov

COMMENTS FORM: PUBLIC WORKS WATER AND SEWER

Case No.: <u>Z-19-1243508</u>
Parcel I.D. #: 16-072-01-001, 16-072-01-002, 16-071-05-006, & 16-071-02-105
Address: 6540 & 6556 Covington Highway and 2314 & 2338 Wellborn Road
Lithonia, Georgia
WATER:
Size of existing water main: 6" CI, 6" DI, 8" DI, 12" CI, & 24" DI Water Main (adequate/inadequate)
Distance from property to nearest main: Adjacent to Property
Size of line required, if inadequate: N/A
SEWER:
Outfall Servicing Project: Pole bridge Creek Basin
Is sewer adjacent to property: Yes (X) No () If no, distance to nearest line: Sewer is located on property 2338 Wellborn Rd, However, sewer is approximately 1,100 feet East of property 6556 Covington Hwy
Water Treatment Facility: Pole bridge Creek WTF () adequate () inadequate
Sewage Capacity; * (MGPD) Current Flow: 6.48 (MGPD)
COMMENTS:
* Please note that the sewer capacity has not been reviewed or approved for this project. A Sewer Capacity Request (SCR) must be completed and submitted for review. This can be a lengthy process and should be addressed early in the process.
TAPPING OF 6" WATERLINES WILL NOT BE ALLOWED MYL)
Signature:

N1. White Mill Road- Collector. Dedicate 35 feet from centerline of road or to cover all public infrastructure, whichever greater. Need at least 2 feet of ROW on back of sidewalk for streetlights. Access must meet sight distance requirements (stopping and intersection) per AASHTO guidelines. Requires 5-foot landscape strip, 6-foot sidewalk, pedestrian scale street lighting, bike lanes. Kelly Lake Road- local. Requires dedication of 27.5 feet from centerline of road or to cover all public infrastructure, whichever greater. Need at least 2 feet of ROW on back of sidewalk for streetlights. Five-foot landscape strip, 6-foot sidewalk, pedestrian scale street lighting. Access must meet sight distance requirements (stopping and intersection) per AASHTO guidelines. New roads, of public, require a ROW dedication of 55 feet, five-foot landscape strip, 6- foot sidewalk, and street lighting. Miter right of way corner at Whites Mill Road at Kelly Lake Road.

- N2. No offsite parking allowed due to curve in the road.
- N3. No offsite parking allowed due to proximity to Briarcliff Road intersection.
- N4. No comments.

N5. Welborn Road- Collector. Requires pedestrian street lights at 80 foot spacing, 5-foot landscape strip, 6-foot sidewalks, bike lanes, right of way dedication of 35 from centerline or to ensure all public infrastructure is within right of way, whichever greater. Dekalb Medical Parkway- local. Requires pedestrian scale street lights, 3-foot landscape strip and a 6- foot sidewalk. Covington Hwy- Major Arterial and State Route. GDOT review required prior to permitting. Coordinate with GDOT PI No 0008228 and dedicate any necessary right of way. Minimum of 50 form centerline. Sidewalks and pedestrian scale street lighting can be installed under the GDOT project in exchange of the right of way dedication. Ensure all access point meet minimum stopping and intersection sight distance requirements per AASHTO with permitting. Need at least 2 feet of ROW on back of sidewalk for streetlights. Interior roads to be private or must meet the requirements for a local road. (55-foot right of way dedication, five- foot landscape strip, 6 -foot sidewalk, street lighting.)

N6. Covington Hwy- Major. GDOT permits/review required prior to permitting. Add sidewalks and pedestrian scale lighting along property frontage. Five-foot landscape strip, 6-foot sidewalk. ROW dedication of 50 foot from centerline or to cover public infrastructure, whichever greater. Need at least 2 feet of ROW on back of sidewalk for streetlights.

N7. Wesley Chapel Road- Major. Requires five-foot landscape strip, 6-foot sidewalk, pedestrian scale lights, bike lanes and ROW dedication of 50 feet from centerline or to cover all public infrastructure, whichever greater. Need at least 2 feet of ROW on back of sidewalk for streetlights. Ensure all access point meet minimum stopping and intersection sight distance requirements per AASHTO with permitting.

N8 & N9. Panola Road- Major. Requires five-foot landscape strip, 6-foot sidewalk, pedestrian scale lights, bike lanes and ROW dedication of 50 feet from centerline or to cover all public infrastructure, whichever greater. Need at least 2 feet of ROW on back of sidewalk for streetlights. Access must meet sight distance requirements (stopping and intersection) per AASHTO guidelines.

N10. Harvest Drive- Local. Verify ownership. Looks like part of the proposed roadway to access this property is on 3659 Harvest Road- owned by others. New roads- local. If public, requires 55 foot right of way, five-foot landscape strip, pedestrian scale lighting.

N11. Covington Hwy- Major. GDOT review required prior to permitting. Dedicate ROW of 50 feet from centerline or to cover all public infrastructure, whichever greater. Sign must be off right of way and a sight distance analysis performed to ensure that the sign does not restrict line of sight for Glen Haven Circle or any adjacent driveway access.



DeKalb County Department of Planning & Sustainability

Michael L. Thurmond **Chief Executive Officer** Andrew A. Baker, AICP Director



APPLICATION TO AMEND OFFICIAL ZONING MAP OF DEKALB COUNTY, GEORGIA

		Z/CZ No
Date Received:	Application No :	Filing Fee:
Applicant: Ken Wood		xwood@pecatl.com
Applicant Mailing Address: 350 Research Court, Suite 200, Peachtree Corners, GA 30092		
Applicant Phone: 770-451-2741	Fax:	
**************************************		**************************************
Owner's Mailing Address: 1370 Center Drive, Suite 102, Dunwoody, GA 30338		
Owner(s) Phone: 678-367-0443 (Ext 311)	Fax: _	
Address/Location of Subject Property: 6540, 6556 C		
District(s): 16 Land Lot(s): 71,72	Block:	16-072-01-001, 16-072-01-002 Parcel(s: 16-071-05-006, 16-071-02-109
		C: 5 ; SC: 7
Present Zoning Category: C-1 and RSM	Proposed Zonir	ng Category: RSM
Present Land Use Category: CRC	*****	*************
PLEASE READ THE		
This form must be completed in its entirety befor attachments and filing fees identified on the attachments, shall be determined as incomplete a	achments. An applic	ation, which lacks any of the required
In accordance with the Conflict of Interest in Zonimust be answered:	Campaign Contribuing Act, O.C.G.A., C	
Have you the applicant made \$250 or more in c two years immediately preceding the filling of this	ampaign contribution application?	ns to a local government official within Yes X No
If the answer is yes, you must file a disclosur showing:	re report with the g	governing authority of DeKalb County
3,	f the local govern	ment official to whom the campaign
	of each campaign c his application and th	ontribution made during the two years ne date of each such contribution.
The disclosure must be filed within 10 days after t C.E.O. and the Board of Commissioners, De Kalp	the application is first County, 1300 Comm	triled and must be submitted to the nerce Drive, Decatur, Ga. 30030.
NOTARY NOTAR TO	SIGNATURE O	F APPLICANT / DATE
EXPIRATION DATE / SEAL TO SEAL	Check One: Ow	/ner Agent

330 West Ponce de Leon Avenue Suites 100-500 – Decatur, Georgia – 30030 [voice] 404.371.2155/7 [Planning Fax] (104) 371-4556 [Development Fax] (404) 371-3007 Web Address inttp://www.dekalbcountyga.gov/planning Email Address: planninganddevelopment@dekalbcountyga.gov

"WE PROVIDE SOLUTIONS"

9/4/2019

DeKalb County Dept. of Planning & Sustainability 330 West Ponce de Leon Ave, Stes. 100-500 Decatur, GA 30030

Re: Covington Highway @ Wellborn Road Public Participation Report

Planners and Engineers Collaborative, Inc. Project No. 16260.00

Dear Planning and Sustainability Department,

Our team held two neighborhood meetings. The first was held on Monday, July 1, 2019 and the second was held August 27, 2019. There were six community members present at the first meeting, and two community members present at the second meeting; the sign-in sheets are attached to this memo. The following is a point-by-point summary of questions and feedback received during the meetings:

Comments and Concerns

- Comment that this group's concerns were not heard on the previous townhome rezoning that occurred nearby. There is concern that they will again be left in the dark on impacts caused by the new development such as traffic and infrastructure.
- Concern about rental units and resale value of nearby single-family homes.
- Concern about impacts to traffic; worsening existing conditions in a location where there are already a lot of accidents and townhome entrances are used as turn-arounds.
- Concern about new residents cutting through existing yards to get to the Kroger and shopping center.
- Comment that there seem to be a lot of DOT projects happening in this area and it would be beneficial to have clarification on what the improvements are and where they will be taking place.
- Comment that there are already a lot of electrical/power issues in this area; concern that additional development will make this worse.
- Concern about the drainage issue on Wellborn behind the gas station worsening with additional development.

Questions

- GDOT has mentioned a new roundabout near this location. Are you familiar with that? Do you know where that will be located? Are they planning to widen Wellborn?
- How many townhomes will there be?
- What is the starting price of the homes? Will it be a high price for this area?
- What will they look like?
- Why is the pattern of development such that all of these townhomes are proposed at one time?
- The four lots would be combined into one?
- Do the homes have garages for parking?
- Will this be a gated community?
- Is there an HOA?
- Why not individual homes—why towns?
- What on-site resources will be provided to ensure that loitering does not become a problem? What will the people moving here do? Will there be an amenity area?
- What will happen with the water flows?
- Will the new pond cause a lot of rats and snakes to migrate here or near the existing homes?
- Will the pond ever overflow?



How are the soils? Are they safe to build on?

The responses given by the applicant to the above questions and comments are summarized below:

- The proposed development would consist of 72 townhomes, previously revised from 76 townhomes. The costs will begin in the high-100s to mid-200s. The homes will be a high quality blend of materials including stone and brick—at the meeting, the sample building elevations were shared with community members. The development will feature ample open space, and we are considering adding more dedicated amenity features to this space, per comments received during the meeting. The homes will all have garages for parking and the development team will look into providing more guest parking. The current plans for this development do not include gating, but will be considered per comments received during the meeting.
- Regarding the concern that that this development will become mostly rentals, there will be an HOA instated that will impose limits on buying-to-rent out the homes. Regarding the question about townhome development patterns—many homes being proposed and built all at once—many developers are pushing the boundaries of where these types of developments are located, and increasingly, the market for them is shifting outside of the perimeter. The development team explained that this project is unique, in that the owners have held the property for many years, meaning that they do not have a high-pressure need to create a very dense and intense development. As a result, they are more flexible to work with the community. Townhomes are being proposed instead of traditional detached homes in this location because these for-sale townhomes can help address the 'middle housing' gap that currently exists in the home buying market. The proposed price reflects the high-quality of the development and also makes the homes accessible to first-time buyers. Regarding the concern about cut-throughs to the nearby Kroger, the development team is open to fencing the project behind the landscaped buffer to curb this. Regarding the question of loitering, it is the hope and expectation of the development team that this development will be the catalyst for new commercial development along Covington Highway, and that within a few years, residents will be able to easily access high-quality commercial and retail stores.
- Regarding concerns about transparency in the process, the development team is committed to keeping residents abreast of changes to the plan and hearing concerns. The team held two community meetings prior to the submittal to communicate ideas about the plan. The team will continue to update and inform neighbors about not only the proposed development, but answering questions about off-site improvements (such as the GDOT projects). We will take on this research and communicate our findings to the public. There were many concerns about stress on existing infrastructure and new stormwater problems as a result of the new development. The development team is confident that the new development will result in improvements to the overall area—not limited to the development site. Things that are not currently up-to-code will be brought up-to-code, and the addition of the new stormwater pond will collect typical and new waters generated by the development. The team believes this development will have many positive effects on the surrounding community because of the improvements proposed.

Please let our team know if you require additional information. Thank you for your continued coordination and cooperation on this project. We look forward to advancing this project with DeKalb County.

Sincerely,

Planners and Engineers Collaborative, Inc.

Kenneth J. Wood, P.E., LEED AP

President

kjw/ht/dp

Planning ■ Landscape Architecture ■ Civil
Engineering ■ Land Surveying ■ Water Resources
"WE PROVIDE SOLUTIONS"

6/14/2019

Re: **Pre-Community Meeting**

6540, 6556 Covington Hwy, 2314, 2338 Wellborn Rd

DeKalb County, Georgia

Planners and Engineers Collaborative, Inc. Project No. 19053.00

Dear Neighbors,

Planners and Engineers Collaborative, Inc. and Cowart Residential would like to inform you that a Land Use application will be submitted on July 5, 2019 to the DeKalb County Planning & Sustainability department. The request would rezone the property located at 6540 and 6556 Covington Highway, and 2314 and 2338 Wellborn Road from C-1 and RSM to MR-1, which would allow for a new single-family attached townhome development.

A neighborhood meeting will be held on Monday, July 1, 2019 from 6:30 to 7:30pm at the Stonecrest Library Auditorium (3123 Klondike Rd, Lithonia, GA). The purpose of the meeting is to provide neighbors and interested parties with the opportunity to meet with PEC and the Developer to ask any questions and/or voice any concerns.

We are committed to keeping the public informed during the process of this application. If you have any questions, comments, or concerns, please feel free to reach out to us at 770-451-2741.

Sincerely,

Planners and Engineers Collaborative, Inc.

Kenneth J. Wood, P.E, LEED AP

President

For the Firm

kjw/ht/dp

"WE PROVIDE SOLUTIONS"

8/12/2019

Re: **Pre-Community Meeting**

6540, 6556 Covington Hwy, 2314, 2338 Wellborn Rd

DeKalb County, Georgia

Planners and Engineers Collaborative, Inc. Project No. 16260.00

Dear Neighbors,

Planners and Engineers Collaborative, Inc. and Cowart Residential would like to inform you that a Land Use application will be submitted on September 4, 2019 to the DeKalb County Planning & Sustainability department. The request would rezone the property located at 6540 and 6556 Covington Highway, and 2314 and 2338 Wellborn Road from C-1 and RSM to RSM, which would allow for a new single-family attached townhome development.

A neighborhood meeting will be held on Tuesday, August 27, 2019 from 6:30 to 7:30pm at the Stonecrest Library Auditorium (3123 Klondike Rd, Lithonia, GA). The purpose of the meeting is to provide neighbors and interested parties with the opportunity to meet with PEC and the Developer to ask any questions and/or voice any concerns.

We are committed to keeping the public informed during the process of this application. If you have any questions, comments, or concerns, please feel free to reach out to us at 770-451-2741.

Sincerely,

Planners and Engineers Collaborative, Inc.

Kenneth J. Wood, P.E, LEED AP

President

For the Firm

kjw/ht/dp

MEETING SIGN-IN SHEET
Project: Covington the Wellborned Meeting Date: 1/1/2019 Facilitator: Ken Wood, Pte Location: Stoneerest Colorany
Location: Stoneerest whomany
Name
Joi Hines asherbourne toistich 140
Casandra Gredy Sherbourne Wolk mice mice of the
Casandra Gredy Sherbourne Wolk migemiss a yahoo. Con
Toi Hines as Perbourne toielizabethayahar Casandra Grady Sherbourne Wolk migemiss a yahoo. Con Evelya Brown Blrecours Dr evel cow 58 & smail.
SIMA!

Facilitator: Ken Wood, PEC Location: Stonecrest Library
Location: Stone Crest 1 days
N
1 herayl Thomps Lithopia 30000
P.I. Brown 13192Up
P.L. Brown Windgate benhouses bbillionairebo
hatmail Co

TOJECL. (DVINAT	M HUN QUELLIAN	11		
acilitator:	pject: Covington Huy @ welloon Rd Meeting Date: 7/1/2019 cilitator: Ken Wood, PEC Location: Stonecrest Library			
page /	· vous, PEC	Location: Ston	ecrest Library	7
lame	Address			1
0		Phone	E-Mail	
Niranda C	hennautt			
	4		mehennano	bells
		To be a series		
			Secretary and the second secon	
		22		

MEETING SIGN-IN SHEET	
Facilitator: Wellon Rd Meeting Date: 8/2-7/2019	
Location: Stonecrest Gbrary	
NI -	
Mudless	
Reinea Mans	
Marilla Mickens Wellboan Rd (1)808-3152 brinear	She wit
Brinca McMickens Wellbonn Rd (1)808-3152 brinca & bellson Rd (1)873-Older brinca & bell	south net
· · · · · · · · · · · · · · · · · · ·	
	 ,
	Manage .

"WE PROVIDE SOLUTIONS"

9/4/2019

DeKalb County Dept. of Planning & Sustainability 330 West Ponce de Leon Ave, Stes. 100-500 Decatur, GA 30030

Re: Letter of Intent

> Covington Highway @ Wellborn Road Planners and Engineers Collaborative, Inc. Project No. 16260.00

Dear Planning and Zoning,

This rezoning application is being submitted on behalf of the developer, Cowart Residential. This application proposes to rezone 4.11-acres of a 9.02-acre site from C-1 (Local Commercial) to RSM (Small Lot Residential Mix). The total site consists of four parcels—two comprise the subject site to be rezoned (approximately 4.2 acres), and two that are already zoned RSM (approximately 5 acres). Upon rezoning, the four sites would be combined to form one singular, cohesive site. Three of the parcels are contiguous, while one is separated by DeKalb Medical Parkway. The two parcels comprising the rezoning subject site have frontage along Covington Highway, while the other two are bordered by Wellborn Road on the west. The consolidated four parcels would share a singular RSM zoning district, which would facilitate the development of a new, 72-unit single-family attached townhome development.

The site is located on the eastern side of DeKalb County, directly across Covington Highway from the Stonecrest city line. The surrounding uses (for the total site—four parcels) are as follows:

- East: the site is bordered by the Sherbourne Walk subdivision and a large, undeveloped tract that is currently zoned R-100.
- West: the site is bordered by commercially-zoned, undeveloped properties to the west in the triangular-shaped area formed by the intersection of Wellborn Road and Covington Highway. Across Wellborn Road is another large, commercially zoned, undeveloped property.
- North: the three contiguous site parcels are bordered by DeKalb Medical Parkway. Across the street to the north is the fourth parcel that comprises the site. This parcel is bordered by Head of the Class Learning Academy (zoned RSM) to the north and the Sherbourne Walk subdivision to the northeast.
- South: the site is bordered by Covington Highway to the south. Across the highway are the city limits of Stonecrest. This site is zoned MR-1 (Stonecrest) and is developed with a large athletic

Moving away from the site there are a mix of housing types and other land uses. To the west are two different, large townhome developments, Strathmoor Manor and Windgate at Wellborn. Further to the west along Covington Highway is a commercial shopping center. To the east are several subdivisions with single-family detached housing on quarter-acre lots. Further to the east is another commercial shopping plaza and the Woodcrest Village apartments.

Zoning Rationale

The site is located in the Commercial Redevelopment Corridor (CRC) character area as specified in the County's comprehensive plan. The intent of the Commercial Redevelopment Corridor area is to promote the redevelopment of declining commercial corridors and to improve the function and aesthetic appeal of more stable commercial corridors. These areas mainly consist of strip-style shopping centers that are in need of aesthetic or functional



improvements, are in economic decline, or are vacant. Acceptable zoning designations within this character area include Medium Density Residential (MR-1, MR-2), Mixed-Use districts, ranging from low to very high density (MU-1—5), and Small Lot Residential Mix (RSM), among others. Primary land uses in this character area include townhomes, condos, apartments, office/retail/commercial uses, educational and institutional uses, and park and recreation facilities. Key policies of this character area include creating dense, compact, mixed-use districts where errands can be accomplished on foot, and emphasizing high-quality aesthetics in architectural and landscaping standards

The proposed change from C-1 to RSM is an appropriate zoning designation for this location. Although both C-1 and RSM are permitted zoning districts within the CRC character area, part of this lot assemblage is already zoned RSM and this proposal would facilitate a more rational zoning map when the parcels are ultimately consolidated. The RSM zoning would allow townhomes at this location, which are not currently permitted under the C-1 zoning but are a recommended land use under the CRC character area described within the DeKalb County 2035 Comprehensive Plan. In addition to providing more housing in this area, the townhomes would create a reasonable transition in land use intensity from the more commercialized corridor directly along Covington Highway to the residential neighborhoods further to the north.

The rezoning proposal for a new townhome development on the subject property is consistent with the comprehensive plan's vision for compact, high-quality development to occur in this area, and is the optimal use of the site at this time. The owners of the property have stated that they have tried to sell the parcels along Covington Highway to commercial developers several times over many years, but were unsuccessful. The market for high quality commercial space is currently limited in this area, as evinced by the numerous vacant storefronts in the shopping plazas in close proximity to the site. The townhome proposal is the best use of the site in the view of the intent of the character area, because it will contribute to the mixed character of the Covington Highway redevelopment corridor while bringing high-quality residential development that will continue to enhance the tax base. Eventually, such residential development will be able to attract and sustain the demand for the type of commercial development that will revitalize this corridor.

Constitutional Objections

The portions of the Code of Ordinances and Zoning Ordinance for DeKalb County (the "Zoning Ordinance") which classifies or conditions the Property into any more or less intensive zoning classification and/or zoning conditions other than as requested by the Applicant and property owner are unconstitutional, in that they would destroy the Applicant's and property owner's property rights without first paying fair, adequate and just compensation for such rights, in violation of Article I, Section I, Paragraph II of the Constitution of the State of Georgia of 1983, the Due Process Clause of the Fourteenth Amendment to the Constitution of the United States.

The application of the Zoning Ordinance which presently restricts the Property's use to the present zoning classification, uses, regulations, requirements, and conditions is unconstitutional, illegal, null and void, and constitutes a taking of the Applicant's and the property owner's property rights in violation of the Just Compensation Clause of the Fifth Amendment and the Due Process Clause of the Fourteenth Amendment to the Constitution of the United States, Article I, Section I, Paragraphs I and II of the Constitution of the State of Georgia of 1983, and in violation of the Equal Protection Clause of the Fourteenth Amendment to the Constitution of the United States by denying economic and viable use of the Property while not substantially advancing legitimate state interests.

The Property is presently suitable for RSM as proposed in the requested rezoning, as amended by the Applicant, and is not economically suitable for uses restricted under its present zoning and development classification, conditions, regulations, and restrictions due to its location, shape, size, surrounding development, and other factors. A denial of the requested rezoning and related variances would constitute an arbitrary and capricious act by DeKalb County, and the Board of Commissioners without any rational basis therefore, constituting an abuse of discretion in violation of Article I, Section I, Paragraphs I and II of the Constitution of the State of Georgia of 1983 and the Due Process Clause of the Fourteenth Amendment. A refusal by DeKalb County, and the Board of Commissioners to approve this

Project No. 19053.00 9/3/2019



requested rezoning, with only such additional conditions as agreed to by the Applicant and/or owner, so as to permit the only feasible economic use of the Property, would be unconstitutional between the Applicant, owner, and similarly situated property owners, in violation of Article I, Section I, Paragraph II of the Constitution of the State by discriminating of Georgia of 1983 and the Equal Protection Clause of the Fourteenth Amendment.

Conclusion

The Applicant and Owner respectfully request the approval and support of DeKalb County's Board of Commissioners, and Planning Staff of the Applicant's rezoning request to change the project site's zoning from C-1 (Local Commercial) to RSM (Small Lot Residential Mix). This rezoning would unify the four parcels that have been long-owned by the owner under a single zoning district. The applicant and owner believe that this rezoning would ensure the optimal use of the site—a new, 72-unit single-family attached townhome development.

The applicant respectfully submits this proposal as the most appropriate use of the site. In addition to maintaining the intent of the character area, it provides new single-family housing that is consistent with existing context and will improve the existing streetscape and neighborhood.

The applicant, owner, and their representatives welcome the opportunity to meet with all interested parties and representatives.

Sincerely,

Planners and Engineers Collaborative, Inc.

Kenneth J. Wood, P.E., LEED AP

President

For the Firm

kjw/dp/ht

"WE PROVIDE SOLUTIONS"

9/4/2019

DeKalb County Dept. of Planning & Sustainability 330 West Ponce de Leon Ave, Stes. 100-500 Decatur, GA 30030

Re: **Analysis Requirements**

> Covington Hwy @ Wellborn Road Planners and Engineers Collaborative, Inc. Project No. 16260.00

Dear Planning and Zoning,

Below are responses required per the DeKalb County Application to Rezone;

Section 27-832. Standards and factors governing review of proposed amendments to official zoning maps. The following standards and factors are found to be relevant to the exercise of the County's zoning powers and shall govern the review of all proposed amendments to the official zoning maps:

A. Whether the zoning proposal is in conformity with the policy and intent of the Comprehensive Plan.

The zoning proposal is in conformance with the policy and intent of the comprehensive plan. The Comprehensive Plan identifies the site and its surrounds as part of the CRC – Commercial Retail Corridor character area. The CRC character area explicitly permits the RSM zoning district, and identifies townhomes as a preferred land use for these areas.

B. Whether the zoning proposal will permit a use that is suitable in view of the use and development of adjacent and nearby properties.

The zoning proposal will permit a use that is suitable in view of the use and development of adjacent and nearby properties. The proposal would change the zoning designation of the two parcels located along Covington Highway from its current zoning, C-1, to RSM. The two parcels will then be consolidated with two additional parcels with frontage along Wellborn Road, which are currently zoned RSM. The larger parcel that is created as a result would be entirely zoned RSM, which would facilitate the development of a single-family detached townhome community. This zoning and land use would create a rational transition in land use intensity from the more commercial uses along Covington Highway, and would serve as a 'buffer' between these more intense commercial uses and the less intense single-family homes located to the north/northeast of the site.

C. Whether the property to be affected by the zoning proposal has a reasonable economic use as currently zoned.

The current zoning of the property is C-1, which is limited to local commercial uses. As stated in the Letter of Intent, the owners of the property have tried to sell the parcels along Covington Highway to commercial developers several times over many years, but were unsuccessful. The market for high quality commercial space is currently limited in this area, as evinced by the numerous vacant storefronts in the shopping plazas in close proximity to the site. As a result, the economic potential of the site under the existing zoning is severely limited. The townhome proposal is the best use of the site in the view of the intent of the character area, because it will contribute to the mixed character of the Covington Highway redevelopment corridor while bringing high-quality residential development that will continue to enhance the tax base. Eventually, such residential development will be able to attract and sustain the demand for the type of commercial development that will revitalize this corridor.



D. Whether the zoning proposal will adversely affect the existing use or usability of adjacent or nearby properties.

The zoning proposal will not adversely affect the existing uses or usability of adjacent or nearby properties. All of the properties bordering the site to the north (those within the Sherbourne Walk subdivision) are zoned RSM, which is the same zoning as that which is being proposed. The parcels to the east of the site are zoned R-100, but are not developed. Currently, the parcels with frontage along Covington Highway are zoned C-1, a commercial district that permits a more intense use of land than the RSM designation and the proposed townhomes. Additionally, the proposed development would provide a buffer 25-foot wide, planted landscape buffer that would screen the townhomes from the existing single family homes and any future development on the easterly parcels. As mentioned before, the proposed townhomes would be a reasonable transition in land use intensity between the commercially developed parcels along Covington Highway and the RSM-zoned, single-family homes to the north of the site.

E. Whether there are other existing or changing conditions affecting the use and development of the property which give supporting grounds for either approval or disapproval of the zoning proposal.

This site is included in the Covington Highway Commercial Redevelopment Corridor, which is intended to promote the development of a mix of compact, high-quality land uses. This proposal advances the intent of this character area by contributing to the mix of uses along this corridor with high-quality townhomes, as opposed to adding to the glut of vacant commercial spaces along Covington Highway. Additionally, as mentioned, the long-time owners of the property have tried to sell it for the purpose of commercial development for several years with no success, which is likely due to the slow market for commercial/retail space in this area at this time.

F. Whether the zoning proposal will adversely affect historic buildings, sites, districts, or archaeological resources. According to Georgia's Natural, Archaeological, and Historic Resources GIS website, there are no significant historical sites, buildings, districts, or archaeological resources located on this site that would be affected by this proposal.

G. Whether the zoning proposal will result in a use which will or could cause excessive or burdensome use of existing streets, transportation facilities, utilities or schools.

The zoning proposal will not result in a use that will cause excessive use of existing streets, facilities, utilities, or schools. As stormwater management is a significant concern for development in DeKalb County, the proposal includes two large detention areas to handle stormwater. In addition to an on-site pond, the proposal also includes a large detention pond that is located on the northern-most parcel of the development, across DeKalb Medical Parkway. This detention pond would serve not only the proposed townhome development but would support the surrounding community as well. The townhome development would also include ample parking (2 spaces per unit plus 14 guest spaces throughout the site) so that visitors and residents would not overburden adjacent subdivisions and collector roads with parking.

Sincerely,

Planners and Engineers Collaborative, Inc.

Kenneth J. Wood, P.E., LEED AP

President

For the Firm

kjw/dp



404.371.2155 (o) 404.371.4556 (f) DeKalbCountyGa.gov Clark Harrison Building 330 W. Ponce de Leon Ave Decatur, GA 30030

Chief Executive Officer

DEPARTMENT OF PLANNING & SUSTAINABILITY

Director

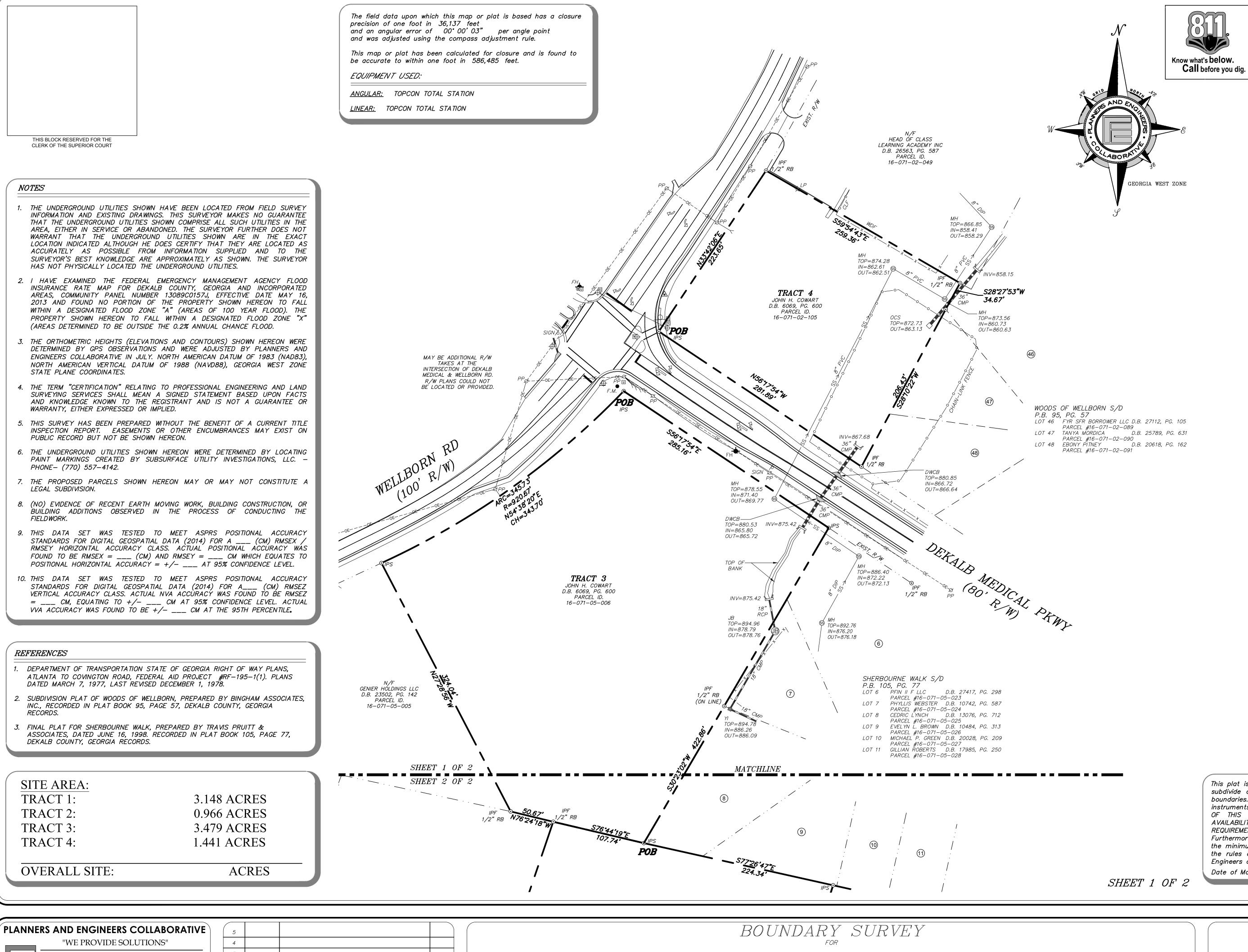
Michael Thurmond

Andrew A. Baker, AICP

REZONE APPLICATION AUTHORIZATION

Completion of this form is required if the individual making the request is <u>not</u> the owner of the property.

DATE: 9/4/2019	
CHECK TYPE OF APPLICATION:	
() LAND USE PLAN	
(x) REZONE	
() MINOR MODIFICATION	
TO WHOM IT MAY CONCERN:	
(I) (WE), Dean Cowart	
(Name of c	wner(s))
being (owner)/(owners) of the property described belo	w or attached hereby delegate authority to
Ken Wood	
(Name of Applicant or Age	ent Representing Owner)
to file an application on (my) / (our) behalf.	
T. Commission to the state of t	Man Court
Notary Publication O	wner
Notary Public O	wner



SIT SITE MAP (NTS)

LEGEND

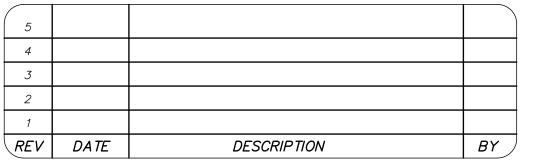
IRON PIN FOUND (#4 Re-Rod unless noted otherwise) IRON PIN SET (#4 Re-Rod unless noted otherwise) IRON PIN WITH CAP FOUND OPEN TOP PIPE FOUND CRIMP TOP PIPE FOUND ANGLE IRON PK NAIL FOUND PK NAIL SET CONCRETE MONUMENT FOUND RIGHT OF WAY MONUMENT FOUND UTILITY POLE (CARRIES MULTIPLE UTILITIES) POWER POLE (WOOD) SERVICE POLE W/ LIGHT POWER POLE W/ GUY WIRE OVERHEAD POWER / TELEPHONE LINE OVERHEAD ELECTRIC LINE ELECTRIC METER WATER VALVE FIRE HYDRANT WATER METER STORM SEWER LINE SINGLE WING CATCH BASIN DOUBLE WING CATCH BASIN CURB INLET DROP INLET JUNCTION BOX SANITARY SEWER LINE SANITARY SEWER CLEANOUT SANITARY SEWER MANHOLE TELEPHONE MANHOLE MONITORING WELL FIBER OPTIC MARKER UNDERGROUND WATER LINE UNDERGROUND GAS LINE UNDERGROUND POWER LINE UNDERGROUND TELEPHONE LINE UNDERGROUND CABLE LINE UNDERGROUND FIBER OPTIC LINE ABBREVIA TIONS

APPROXIMA TE BENCH MARK CURB & GUTTER CORRUGATED METAL PIPE CENTERLINE CHAIN-LINK FENCE DEED BOOK DUCTILE IRON PIPE DIRECTION INVERT POINT OF BEGINNING SINGLE WING CATCH BASIN DOUBLE WING CATCH BASIN PLAT BOOK NOW OR FORMALLY REINFORCED CONCRETE PIPE LIGHT POLE LAMP POST WOODEN FENCE

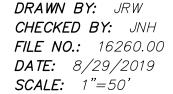
This plat is a retracement of an existing parcel or parcels of land and does not subdivide or create a new parcel or make any changes to any real property boundaries. The recording information of the documents, maps, plats, or other instruments which created the parcel or parcels are stated hereon. RECORDATION OF THIS PLAT DOES NOT IMPLY APPROVAL OF ANY LOCAL JURISDICTION, AVAILABILITY OF PERMITS, COMPLIANCE WITH LOCAL REGULATIONS OR REQUIREMENTS, OR SUITABILITY FOR ANY USE OR PURPOSE OF THE LAND. Furthermore, the undersigned land surveyor certifies that this plat complies with the minimum technical standards for property surveys in Georgia as set forth in the rules and regulations of the Georgia Board of Registration for Professional Engineers and Land Surveyors and as set forth in O.C.G.A Section 15-6-67. Date of Map or Plat:

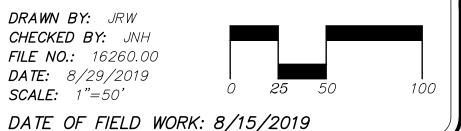
■SITE PLANNING ■ LANDSCAPE ARCHITECTURE ■CIVIL ENGINEERING ■ LAND SURVEYING 350 RESEARCH COURT PEACHTREE CORNERS, GEORGIA 30092 (770)451-2741 ■ WWW.PECATL.COM

C.O.A.-LSF000004



LAND LOT(S) 71 & 72 DISTRICT 16TH





CITY OF COVINGTON

DEKALB COUNTY GEORGIA

THIS BLOCK RESERVED FOR THE

CLERK OF THE SUPERIOR COURT

LEGAL DESCRIPTION - TRACT 1

ALL THAT TRACT OR PARCEL OF LAND lying and being in Land Lot(s) 71 and 72 of the 16th District, City of Covington, DeKalb County, Georgia and being more particularly described as follows: To find the TRUE POB... Commencing at a iron pin set at the intersection of the Eastern Right-of-Way of Wellborn Road (100' Right-of-Way) and the Southern Right-of-Way line of DeKalb Medical Parkway (80' Right-of-Way); thence following said Right-of-Way of DeKalb Medical Parkway, South 56 degrees 17 minutes 54 seconds East a distance of 285.16 feet to an iron pin set; thence leaving the Southern Right-of-Way line of DeKalb Medical Parkway (80' Right-of-Way), South 30 degrees 23 minutes 2 seconds West a distance of 422.86 feet to an iron pin set and the TRUE POINT OF BEGINNING, from the TRUE POINT OF BEGINNING as thus established; thence South 77 degrees 26 minutes 47 seconds East a distance of 224.34 feet to an iron pin set; thence South 17 degrees 30 minutes 15 seconds West a distance of 426.06 feet to an iron pin set on the Northern Right-of-Way line of Covington Highway (80' Right-of-Way); thence continuing along said Right-of-Way line, North 72 degrees 45 minutes 41 seconds West a distance of 113.47 feet to a point; thence continuing along said Right-of-Way line, North 18 degrees 56 minutes 32 seconds East a distance of 20.28 feet to a point; thence continuing along said Right—of—Way line, North 72 degrees 24 minutes 26 seconds West a distance of 39.60 feet to a point; thence continuing along said Right-of-Way line, South 18 degrees 40 minutes 52 seconds West a distance of 19.90 feet to a point; thence continuing along said Right—of—Way line, North 71 degrees 28 minutes 20 seconds West a distance of 187.08 feet to an iron pin found; thence leaving the Northern Right-of-Way line of Covington Highway (80' Right-of-Way), North 18 degrees 49 minutes 5 seconds East a distance of 395.58 feet to an iron pin found; thence South 76 degrees 44 minutes 19 seconds East a distance of 107.74 feet to an iron pin set and the TRUE POINT OF BEGINNING. Said tract containing 3.148 acres (137,106 square feet).

LEGAL DESCRIPTION - TRACT 2

ALL THAT TRACT OR PARCEL OF LAND lying and being in Land Lot(s) 71 and 72 of the 16th District, City of Covington, DeKalb County, Georgia and being more particularly described as follows: To find the TRUE POB... Commencing at a iron pin set at the intersection of the Eastern Right-of-Way of Wellborn Road (100' Right-of-Way) and the Southern Right-of-Way line of DeKalb Medical Parkway (80' Right-of-Way); thence following said Right-of-Way of DeKalb Medical Parkway, South 56 degrees 17 minutes 54 seconds East a distance of 285.16 feet to an iron pin set; thence leaving the Southern Right-of-Way line of DeKalb Medical Parkway (80' Right-of-Way), South 30 degrees 23 minutes 2 seconds West a distance of 422.86 feet to an iron pin set; thence South 77 degrees 26 minutes 47 seconds East a distance of 224.34 feet to an iron pin set and the TRUE POINT OF BEGINNING; from the TRUE POINT OF BEGINNING as thus established; thence South 77 degrees 26 minutes 47 seconds East a distance of 95.90 feet to an iron pin set to a point; thence South 16 degrees 53 minutes 45 seconds West a distance of 433.31 feet to an iron pin found on the Northern Right—of—Way line of Covington Highway (80' Right-of-Way); thence continuing along said Right-of-Way line, North 73 degrees 6 minutes 8 seconds West a distance of 100.15 feet to an iron pin set to a point; thence leaving the Northern Right-of-Way line of Covington Highway, North 17 degrees 30 minutes 15 seconds East a distance of 426.06 feet to an iron pin set and the TRUE POINT OF BEGINNING. Said tract containing 0.965 acres (42,051 square feet).

LEGAL DESCRIPTION - TRACT 3

ALL THAT TRACT OR PARCEL OF LAND lying and being in Land Lot 71 of the 16th District, City of Covington, DeKalb County, Georgia and being more particularly described as follows: Beginning at a iron pin set at the intersection of the Eastern Right-of-Way of Wellborn Road (100' Right-of-Way) and the Southern Right-of-Way line of DeKalb Medical Parkway (80' Right-of-Way), said point being the POINT OF BEGINNING; thence following said Right—of—Way of DeKalb Medical Parkway, South 56 degrees 17 minutes 54 seconds East a distance of 285.16 feet to an iron pin set; thence leaving the Southern Right-of-Way line of DeKalb Medical, South 30 degrees 23 minutes 2 seconds West a distance of 422.86 feet to an iron pin set; thence North 76 degrees 44 minutes 19 seconds West a distance of 107.74 feet to an iron pin found; thence North 76 degrees 24 minutes 18 seconds West a distance of 50.67 feet to an iron pin found; thence North 27 degrees 28 minutes 56 seconds West a distance of 324.04 feet to an iron pin set on the Eastern Right-of-Way of Wellborn Road (100' Right-of-Way); thence continuing along said Right-of-Way line, 345.73 feet along an arc of a curve to the left, said curve having a radius of 920.67 feet and a chord bearing of North 54 degrees 38 minutes 20 seconds East and a chord distance of 343.70 feet to an iron pin set and the TRUE POINT OF BEGINNING. Said tract containing 3.479 acres (151,528 square feet).

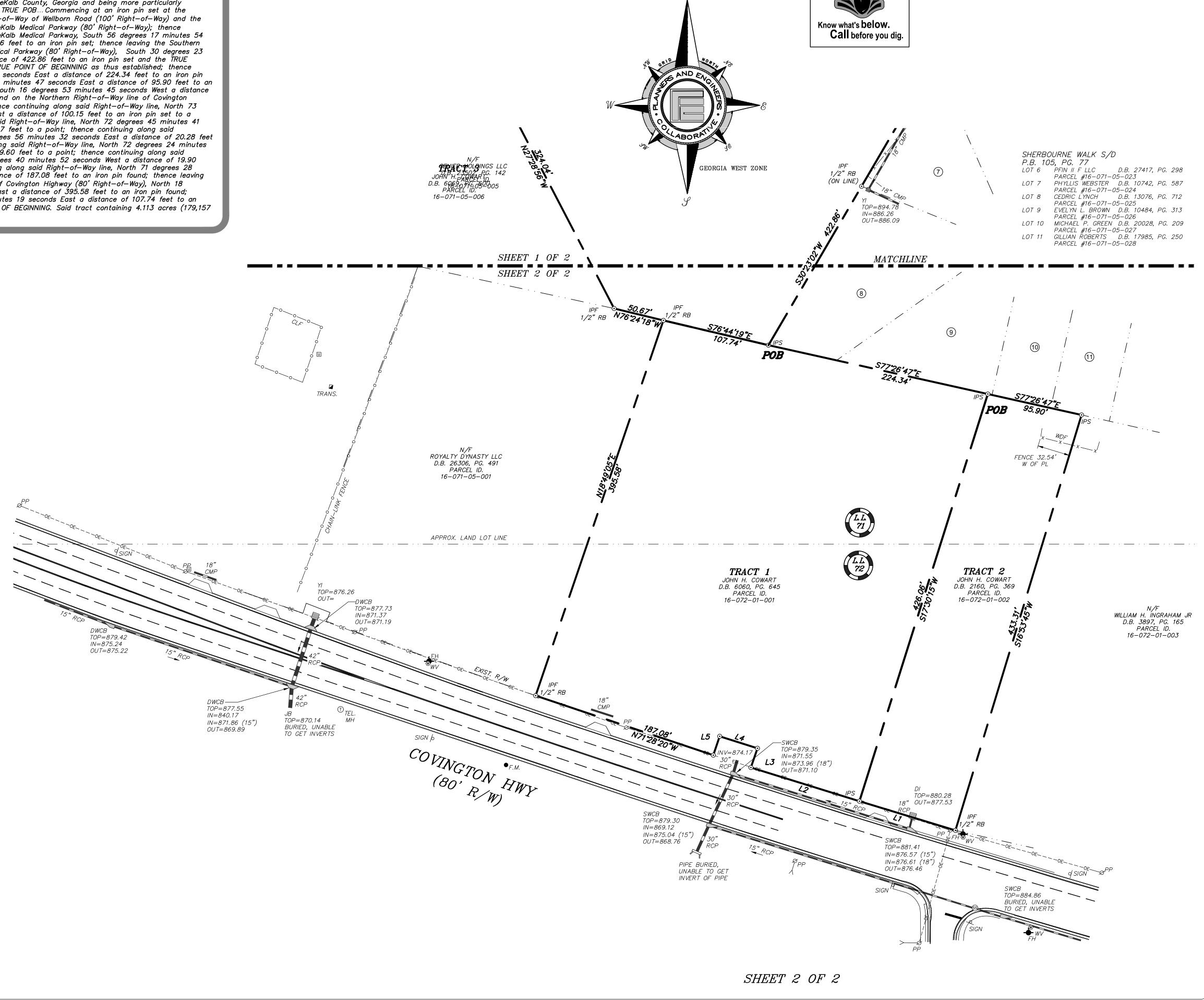
LEGAL DESCRIPTION - TRACT 4

ALL THAT TRACT OR PARCEL OF LAND lying and being in Land Lot 71 of the 16th District, City of Covington, DeKalb County, Georgia and being more particularly described as follows: Beginning at a iron pin set at the intersection of the Eastern Right-of-Way of Wellborn Road (100' Right-of-Way) and the Northern Right-of-Way line of DeKalb Medical Parkway (80' Right-of-Way), said point being the POINT OF BEGINNING; thence following said Right-of-Way of Wellborn Road, North 33 degrees 42 minutes 6 seconds East a distance of 223.65 feet to an iron pin found to a point; thence leaving Eastern Right-of-Way of Wellborn Road (100' Right-of-Way), South 59 degrees 54 minutes 43 seconds East a distance of 259.36 feet to an iron pin found; thence South 28 degrees 27 minutes 53 seconds West a distance of 34.67 feet to a point; thence South 28 degrees 10 minutes 22 seconds West a distance of 206.43 feet to an iron pin found on the Northern Right-of-Way line of DeKalb Medical Parkway (80' Right-of-Way); thence continuing along said Right-of-Way, North 56 degrees 17 minutes 54 seconds West a distance of 281.89 feet to an iron pin set and the TRUE POINT OF BEGINNING. Said tract containing 1.441 acres (62,755 square feet).

LEGAL DESCRIPTION - TRACTS 1 & 2 COMBINED

ALL THAT TRACT OR PARCEL OF LAND lying and being in Land Lot(s) 71 and 72 of the 16th District, City of Covington, DeKalb County, Georgia and being more particularly described as follows: To find the TRUE POB... Commencing at an iron pin set at the intersection of the Eastern Right-of-Way of Wellborn Road (100' Right-of-Way) and the Southern Right-of-Way line of DeKalb Medical Parkway (80' Right-of-Way); thence following said Right-of-Way of DeKalb Medical Parkway, South 56 degrees 17 minutes 54 seconds East a distance of 285.16 feet to an iron pin set; thence leaving the Southern Right-of-Way line of DeKalb Medical Parkway (80' Right-of-Way), South 30 degrees 23 minutes 2 seconds West a distance of 422.86 feet to an iron pin set and the TRUE POINT OF BEGINNING, from the TRUE POINT OF BEGINNING as thus established; thence South 77 degrees 26 minutes 47 seconds East a distance of 224.34 feet to an iron pin set; thence South 77 degrees 26 minutes 47 seconds East a distance of 95.90 feet to an iron pin set to a point; thence South 16 degrees 53 minutes 45 seconds West a distance of 433.31 feet to an iron pin found on the Northern Right-of-Way line of Covington Highway (80' Right-of-Way); thence continuing along said Right-of-Way line, North 73 degrees 6 minutes 8 seconds West a distance of 100.15 feet to an iron pin set to a point; thence continuing along said Right-of-Way line, North 72 degrees 45 minutes 41 seconds West a distance of 113.47 feet to a point; thence continuing along said Right-of-Way line, North 18 degrees 56 minutes 32 seconds East a distance of 20.28 feet to a point; thence continuing along said Right-of-Way line, North 72 degrees 24 minutes 26 seconds West a distance of 39.60 feet to a point; thence continuing along said Right-of-Way line, South 18 degrees 40 minutes 52 seconds West a distance of 19.90 feet to a point; thence continuing along said Right-of-Way line, North 71 degrees 28 minutes 20 seconds West a distance of 187.08 feet to an iron pin found; thence leaving the Northern Right-of-Way line of Covington Highway (80' Right-of-Way), North 18 degrees 49 minutes 5 seconds East a distance of 395.58 feet to an iron pin found; thence South 76 degrees 44 minutes 19 seconds East a distance of 107.74 feet to an iron pin set and the TRUE POINT OF BEGINNING. Said tract containing 4.113 acres (179,157 square feet).

LAND LOT(S) 71 & 72 DISTRICT 16TH

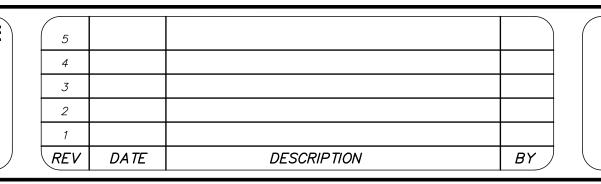


PLANNERS AND ENGINEERS COLLABORATIVE

"WE PROVIDE SOLUTIONS"

■SITE PLANNING ■ LANDSCAPE ARCHITECTURE ■CIVIL ENGINEERING ■ LAND SURVEYING 350 RESEARCH COURT PEACHTREE CORNERS, GEORGIA 30092 (770)451-2741 ■ WWW.PECATL.COM

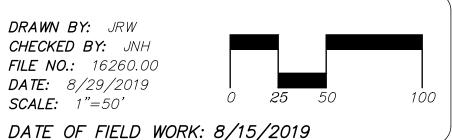
C.O.A.-LSF000004



BOUNDARY SURVEY

DEKALB COUNTY GEORGIA

DRAWN BY: JRW CHECKED BY: JNH FILE NO.: 16260.00 DATE: 8/29/2019 **SCALE:** 1"=50'





REVISIONS:

NO.	DATE	BY	DESCRIPTION
$\overline{}$			

This drawing is the property of Planners and Engineers Collaborative and is not to be copied in whole or in part. It is not to be used on any other project and is to be returned upon request. © Planners and Engineers Collaborative.

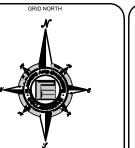
MASTER **REZONING PLAN**

1" = 60' AUGUST, 2019 16260.00

THIS SEAL IS ONLY VALID IF COUNTER SIGNED AND DATED WITH AN ORIGINAL SIGNATURE.

PRELIMINARY

NOT TO BE RELEASED FOR CONSTRUCTION



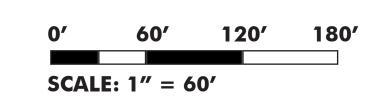
SHEET













REVISIONS: NO. DATE BY DESCRIPTION This drawing is the property of Planners and Engineers Collaborative and is not to be copied in whole or in part. It is not to be used on any other project and is to be returned upon request. © Planners and Engineers Collaborative. BUFFER LANDSCAPE RSM SCALE: 1" = 60' DATE: FEB. 18, 2019 PROJECT: THIS SEAL IS ONLY VALID IF COUNTER SIGNED **PRELIMINARY** NOT TO BE RELEASED FOR CONSTRUCTION







	TREE DATA LIST						
DBH		SPECIES	STATUS	DBH SAVED	Rcmp.DBH		
	26	WATER OAK	VATER OAK Tree removed		26		
	27	PINE	Tree Saved	27	0		
	23	PINE	Tree Saved	23	0		
	25	PINE	Tree Saved	25	0		
	32	PINE	Tree Saved	32	0		
	29	PINE	Tree Saved	29	0		
	28	PINE	Tree Saved	28	0		
	28	PINE	Tree Saved	28	0		
	18	PINE	Tree Saved	18	0		
	23	PINE	Tree Saved	23	0		
	23	PINE	Tree Saved	23	0		
Total	282			256	26		

"WE PROVIDE SOLUTIONS"

RS AND ENGINEERS COLLABORA

DSCAPE ARCHITECTURE CIVIL ENGINEERING LAND SUR

PEACHTRE CORNERS, GEORGIA 30092 (770) 451-2741 FAX (770)

REVISIONS:

NO.	DATE	BY	DESCRIPTION

This drawing is the property of Planners and Engineers Collaborative and is not to be copied in whole or in part. It is not to be used on any other project and is to be returned upon request. © Planners and Engineers Collaborative.

EXISTING TREE PLAN

SCALE: DATE: PROJECT:

T'' = 60' FEB. 18, 2019 CT: 16260.00

THIS SEAL IS ONLY VALID IF COUNTER SIGNED AND DATED WITH AN ORIGINAL SIGNATURE.

PRELIMINARY

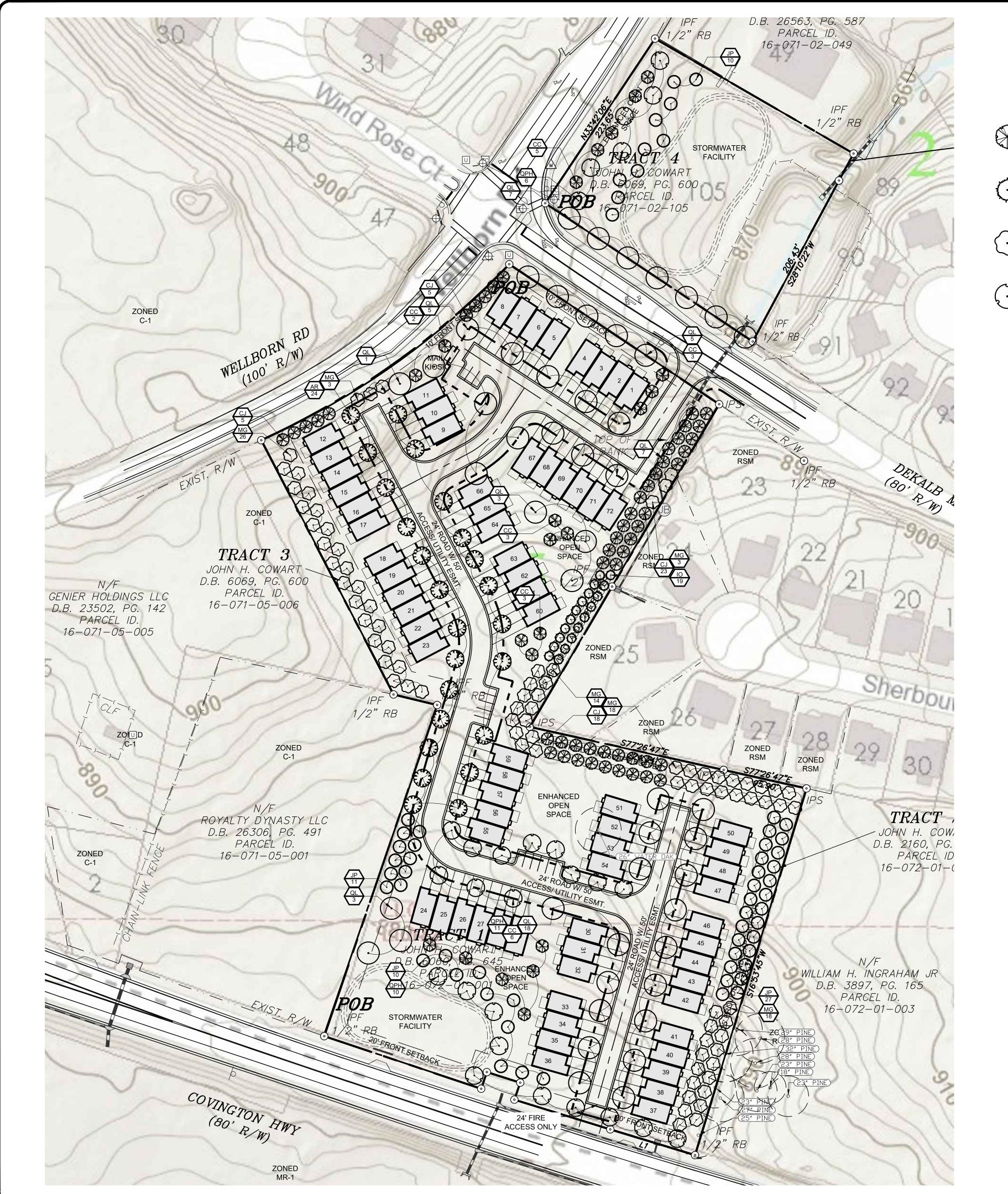
NOT TO BE RELEASED FOR CONSTRUCTION



L2
SHEET

24 HOUR CONTACT:
DEAN COWART
770-368-0465

Know what's below.
Call before you dig.



PLANT SCHEDULE

	TREES	CODE	<u>QTY</u>	BOTANICAL / COMMON NAME	CONT.	CAL.	MIN. HT.	SPACING	REMARKS
	E CONTRACTOR OF THE PARTY OF TH	AR	24	Acer rubrum / Red Maple	B & B	3"Cal	12`-14`	As Shown	
		CC	22	Cercis canadensis / Eastern Redbud	B & B	2"Cal	8`-10`	As Shown	Bold Spring Nursery
•	THE PART OF THE PA	CJ	51	Cryptomeria japonica / Japanese Cedar	B & B	2"Cal	8`-10`	As Shown	
C)	Ю	19	llex opaca / American Holly	B & B	2.5"Cal	6` MIN.	As Shown	Bold Spring Nursery
•	00000000000000000000000000000000000000	JP	58	Juniperus virginiana / Eastern Red Cedar	B & B	2.5"Cal	6` MIN.	As Shown	Select Trees
$\left(\cdot\right)$		MG	82	Magnolia grandiflora / Southern Magnolia	B & B	2.5"Cal	7`-8`	As Shown	
J	\odot	QL	49	Quercus lyrata / Overcup Oak	B & B	3"Cal	9`-10`	As Shown	Bold Spring Nursery, Select Trees
6.	ک	QPH	27	Quercus phellos `Hightower` / Willow Oak	B & B	3"Cal	10`-12`	As Shown	Select Trees

ANNERS AND ENGINEERS COLLABO

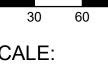
ING @ LANDSCAPE ARCHITECTURE @ CIVIL ENGINEERING @ LAND

REVISIONS:

NO.	DATE	BY	DESCRIPTION
		1	
<u> </u>			

This drawing is the property of Planners and Engineers Collaborative and is not to be copied in whole or in part. It is not to be used on any other project and is to be returned upon request. © Planners and Engineers Collaborative.

CONCEPTUAL LANDSCAPE RSM



SCALE: DATE: PROJECT:

E: 1" = 60' FEB. 18, 2019 ECT: 16260.00

THIS SEAL IS ONLY VALID IF COUNTER SIGNED AND DATED WITH AN ORIGINAL SIGNATURE.

PRELIMINARY

NOT TO BE RELEASED FOR CONSTRUCTION



L 1

24 HOUR CONTACT: DEAN COWART 770-368-0465

www.Georgia811.com

Know what's **below. Call** before you dig.

LEGAL DESCRIPTION TRACT 1

ALL THAT TRACT OR PARCEL OF LAND lying and being in Land Lot(s) 71 and 72 of the 16th District, City of Covington, DeKalb County, Georgia and being more particularly described as follows:

To find the TRUE POB... Commencing at an iron pin set at the intersection of the Eastern Right-of-Way of Wellborn Road (100' Right-of-Way) and the Southern Right-of-Way line of DeKalb Medical Parkway (80' Right-of-Way); thence following said Right-of-Way of DeKalb Medical Parkway, South 56 degrees 17 minutes 54 seconds East a distance of 285.16 feet to an iron pin set; thence leaving the Southern Right-of-Way line of DeKalb Medical Parkway (80' Right-of-Way). South 30 degrees 23 minutes 2 seconds West a distance of 422.86 feet to an iron pin set and the TRUE POINT OF BEGINNING, from the TRUE POINT OF BEGINNING as thus established; thence South 77 degrees 26 minutes 47 seconds East a distance of 224.34 feet to an iron pin set; thence South 17 degrees 30 minutes 15 seconds West a distance of 426.06 feet to an iron pin set on the Northern Right-of-Way line of Covington Highway (80' Right-of-Way); thence continuing along said Right-of-Way line, North 72 degrees 45 minutes 41 seconds West a distance of 113.47 feet to a point; thence continuing along said Right-of-Way line, North 18 degrees 56 minutes 32 seconds East a distance of 20.28 feet to a point; thence continuing along said Right-of-Way line, North 72 degrees 24 minutes 26 seconds West a distance of 39.60 feet to a point; thence continuing along said Right-of-Way line, South 18 degrees 40 minutes 52 seconds West a distance of 19.90 feet to a point; thence continuing along said Right-of-Way line, North 71 degrees 28 minutes 20 seconds West a distance of 187.08 feet to an iron pin found; thence leaving the Northern Right-of-Way line of Covington Highway (80' Right-of-Way). North 18 degrees 49 minutes 5 seconds East a distance of 395.58 feet to an iron pin found; thence South 76 degrees 44 minutes 19 seconds East a distance of 107.74 feet to an iron pin set and the TRUE POINT OF BEGINNING.

Said tract containing 3.148 acres (137,106 square feet).

LEGAL DESCRIPTION TRACT 2

ALL THAT TRACT OR PARCEL OF LAND lying and being in Land Lot(s) 71 and 72 of the 16th District, City of Covington, DeKalb County, Georgia and being more particularly described as follows:

To find the TRUE POB... Commencing at an iron pin set at the intersection of the Eastern Right-of-Way of Wellborn Road (100' Right-of-Way) and the Southern Right-of-Way line of DeKalb Medical Parkway (80' Right-of-Way); thence following said Right-of-Way of DeKalb Medical Parkway, South 56 degrees 17 minutes 54 seconds East a distance of 285.16 feet to an iron pin set; thence leaving the Southern Right-of-Way line of DeKalb Medical Parkway (80' Right-of-Way), South 30 degrees 23 minutes 2 seconds West a distance of 422.86 feet to an iron pin set; thence South 77 degrees 26 minutes 47 seconds East a distance of 224.34 feet to an iron pin set and the TRUE POINT OF BEGINNING; from the TRUE POINT OF BEGINNING

as thus established; thence South 77 degrees 26 minutes 47 seconds East a distance of 95.90 feet to an iron pin set to a point; thence South 16 degrees 53 minutes 45 seconds West a distance of 433.31 feet to an iron pin found on the Northern Right-of-Way line of Covington Highway (80' Right-of-Way); thence continuing along said Right-of-Way line, North 73 degrees 6 minutes 8 seconds West a distance of 100.15 feet to an iron pin set to a point; thence leaving the Northern Right-of-Way line of Covington Highway, North 17 degrees 30 minutes 15 seconds East a distance of 426.06 feet to an iron pin set and the TRUE POINT OF BEGINNING.

Said tract containing 0.965 acres (42,051 square feet).

LEGAL DESCRIPTION TRACT 3

ALL THAT TRACT OR PARCEL OF LAND lying and being in Land Lot 71 of the 16th District, City of Covington, DeKalb County, Georgia and being more particularly described as follows:

Beginning at a iron pin set at the intersection of the Eastern Right-of-Way of Wellborn Road (100' Right-of-Way) and the Southern Right-of-Way line of DeKalb Medical Parkway (80' Right-of-Way), said point being the POINT OF BEGINNING; thence following said Right-of-Way of DeKalb Medical Parkway, South 56 degrees 17 minutes 54 seconds East a distance of 285.16 feet to an iron pin set; thence leaving the Southern Right-of-Way line of DeKalb Medical, South 30 degrees 23 minutes 2 seconds West a distance of 422.86 feet to an iron pin set; thence North 76 degrees 44 minutes 19 seconds West a distance of 107.74 feet to an iron pin found; thence North 76 degrees 24 minutes 18 seconds West a distance of 50.67 feet to an iron pin found; thence North 27 degrees 28 minutes 56 seconds West a distance of 324.04 feet to an iron pin set on the Eastern Right-of-Way of Wellborn Road (100' Right-of-Way); thence continuing along said Right-of-Way line, 345.73 feet along an arc of a curve to the left, said curve having a radius of 920.67 feet and a chord bearing of North 54 degrees 38 minutes 20 seconds East and a chord distance of 343.70 feet to an iron pin set and the TRUE POINT OF BEGINNING.

Said tract containing 3.479 acres (151,528 square feet).

LEGAL DESCRIPTION TRACT 4

ALL THAT TRACT OR PARCEL OF LAND lying and being in Land Lot 71 of the 16th District, City of Covington, DeKalb County, Georgia and being more particularly described as follows:

Beginning at a iron pin set at the intersection of the Eastern Right-of-Way of Wellborn Road (100' Right-of-Way) and the Northern Right-of-Way line of DeKalb Medical Parkway (80' Right-of-Way), said point being the POINT OF BEGINNING; thence following said Right-of-Way of Wellborn Road, North 33 degrees 42 minutes 6 seconds East a distance of 223.65 feet to an iron pin found to a point; thence leaving Eastern Right-of-Way of Wellborn Road (100' Right-of-Way), South 59 degrees 54 minutes 43 seconds East a distance of 259.36 feet to an

iron pin found; thence South 28 degrees 27 minutes 53 seconds West a distance of 34.67 feet to a point; thence South 28 degrees 10 minutes 22 seconds West a distance of 206.43 feet to an iron pin found on the Northern Right-of-Way line of DeKalb Medical Parkway (80' Right-of-Way); thence continuing along said Right-of-Way, North 56 degrees 17 minutes 54 seconds West a distance of 281.89 feet to an iron pin set and the TRUE POINT OF BEGINNING.

Said tract containing 1.441 acres (62,755 square feet).

LEGAL DESCRIPTION TRACT 1 AND 2 COMBINED

ALL THAT TRACT OR PARCEL OF LAND lying and being in Land Lot(s) 71 and 72 of the 16th District, City of Covington, DeKalb County, Georgia and being more particularly described as follows:

To find the TRUE POB... Commencing at an iron pin set at the intersection of the Eastern Right-of-Way of Wellborn Road (100' Right-of-Way) and the Southern Right-of-Way line of DeKalb Medical Parkway (80' Right-of-Way); thence following said Right-of-Way of DeKalb Medical Parkway, South 56 degrees 17 minutes 54 seconds East a distance of 285.16 feet to an iron pin set; thence leaving the Southern Right-of-Way line of DeKalb Medical Parkway (80' Right-of-Way). South 30 degrees 23 minutes 2 seconds West a distance of 422.86 feet to an iron pin set and the TRUE POINT OF BEGINNING, from the TRUE POINT OF BEGINNING as thus established; thence South 77 degrees 26 minutes 47 seconds East a distance of 224.34 feet to an iron pin set; thence South 77 degrees 26 minutes 47 seconds East a distance of 95.90 feet to an iron pin set to a point; thence South 16 degrees 53 minutes 45 seconds West a distance of 433.31 feet to an iron pin found on the Northern Right-of-Way line of Covington Highway (80' Right-of-Way); thence continuing along said Right-of-Way line, North 73 degrees 6 minutes 8 seconds West a distance of 100.15 feet to an iron pin set to a point; thence continuing along said Right-of-Way line, North 72 degrees 45 minutes 41 seconds West a distance of 113.47 feet to a point; thence continuing along said Right-of-Way line, North 18 degrees 56 minutes 32 seconds East a distance of 20.28 feet to a point; thence continuing along said Right-of-Way line, North 72 degrees 24 minutes 26 seconds West a distance of 39.60 feet to a point; thence continuing along said Right-of-Way line, South 18 degrees 40 minutes 52 seconds West a distance of 19.90 feet to a point: thence continuing along said Right-of-Way line, North 71 degrees 28 minutes 20 seconds West a distance of 187.08 feet to an iron pin found; thence leaving the Northern Right-of-Way line of Covington Highway (80' Right-of-Way), North 18 degrees 49 minutes 5 seconds East a distance of 395.58 feet to an iron pin found; thence South 76 degrees 44 minutes 19 seconds East a distance of 107.74 feet to an iron pin set and the TRUE POINT OF BEGINNING.

Said tract containing 4.113 acres (179,157 square feet).



FRONT ELEVATION

TOWNHOUSE PROJECT COVINGTON HWY & WELLBORN RD.

1665 Approximate Square Footage 22'-0" x 48'-0"









404.371.2155 (c) 404.371.4556 (f) **DeKalbCountyGa.gov** Clark Harrison Building 330 W. Ponce de Leon Ave Decatur, GA 30030

Chief Executive Officer

DEPARTMENT OF PLANNING & SUSTAINABILITY

Director

Michael Thurmond Andrew A. Baker, AICP

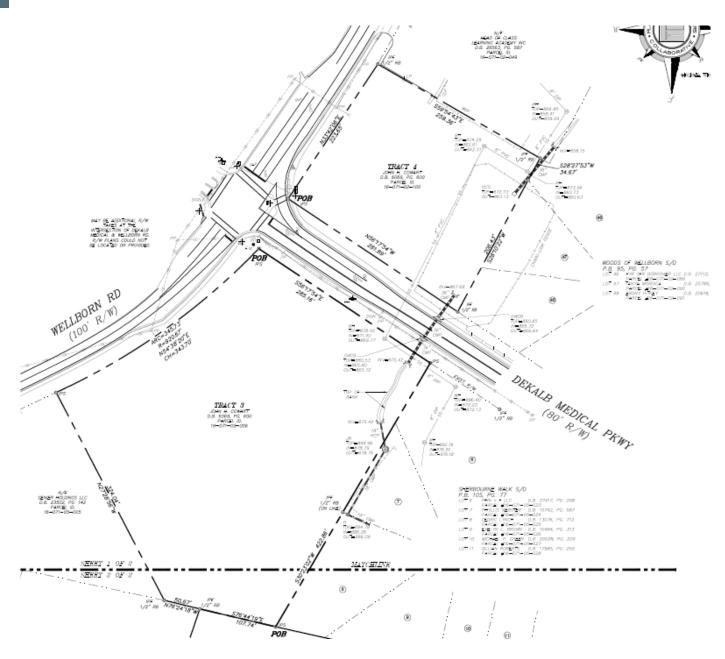
PRE-APPLICATION FORM REZONE, SPECIAL LAND USE PERMIT, MODIFICATION, AND LAND USE

(Required prior to filing application: signed copy of this form must be submitted at filing)

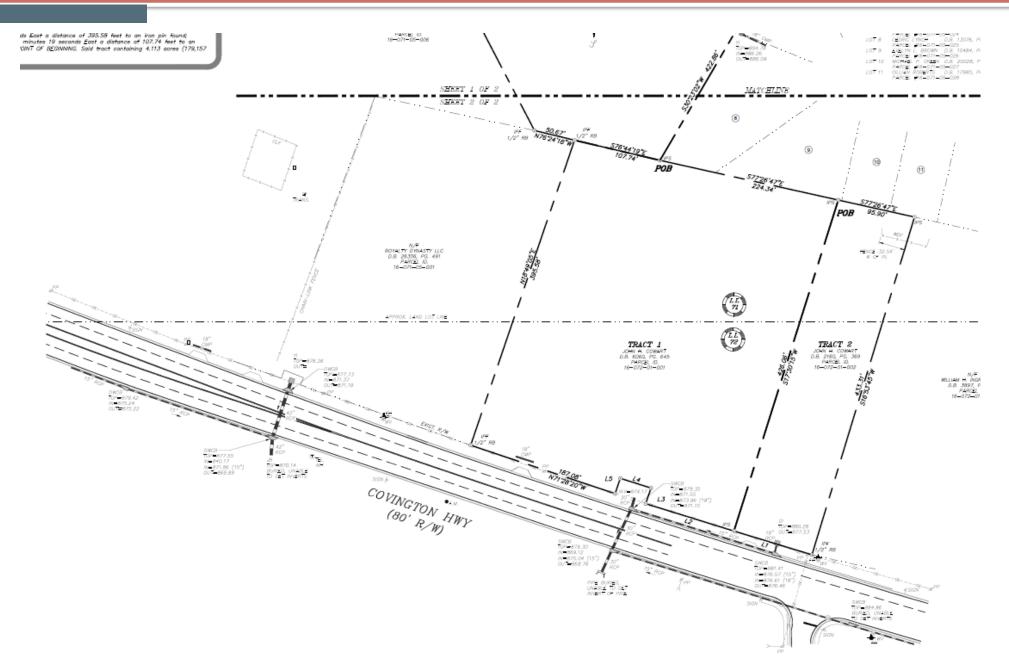
Applicant Name: Kenneth Wood Phone: 7 451-2741 Email: Ken@pecol.com
· ·
Property Address: 2338, 2314 Wellborn (540, 650 Coungingly) Tax Parcel ID: 16-021-02-105 Comm. District(s): 5, 7 Acreage: 9.2
Existing Use: 16-072-01-001 Valueloped Proposed Use 76 four houses 80/2
Supplemental Regs: Overlay District: NA DRI:
Rezoning: Yes X No
Existing Zoning: Square Footage Number of Units:
Rezoning Request:
Land Use Plan Amendment: Yes No X
Existing Land Use: SUB's Composed Land Use Consistent Laconsistent
Special Land Use Permit: Yes No Article Number st 27-
Special Land Use Requesas
Major Modification:
Existing Case Number(s):
Condition(s) to be modified:

DEPARTMENT OF PLANNING & SUSTAINABILITY

Pre-submittal Community Meeting Review Calendar Dates. PC: BOC: BOC: Campaign Disclosure.
Zoning Conditions: Community Council Meeting: Public Notice, Signs:
Tree Survey, Conservation:Land Disturbance Permit (LDP): Sketch Plat:
Bldg. Permits: Fire Inspection: Business License: State License:
Lighting Plan: Tent Permit: Submittal Format: NO STAPLES, NO BINDERS PLEASE
Review of Site Plan
Density Density Bonuses: Mix of Uses: Open Space Enhanced
Open Space: Setbacks: front sides side corner rear Lot Size:
Frontage. Street Widths: Landscape Snips: Buffers:
Parking Lot Landscaping: Parking - Auro: Parking - Bicycle: Screening:
Streetscapes Sidewall's Fencing Walls Bldg, Height: Bldg
Orientation Bldg. Separation: Bldg. Materials: Roofs: Fenestration:
Laçade Design: Garages, Pedestrian Plan: Perimeter Landscape Strip:
Possible Variances:
Comments:
Planner: MSE
Planner: (75) Date $5/30/19$
Filing Lees
REZONING: RE. RLG. R-100. R-85. R-75. R-60. MHP. RSM. MR-1 \$500.00
RNC, MR-2, HR-1, HR-2, HR-3, MU-1, MU-2, MU-3, MU-4, MU-5 \$750.00 OL OD, OTL, NS, CL C2, M, M2 \$750.00
LAND USE MAP AMENDMENT \$500.00
SPECIAL LAND USE PERMIT \$400.00

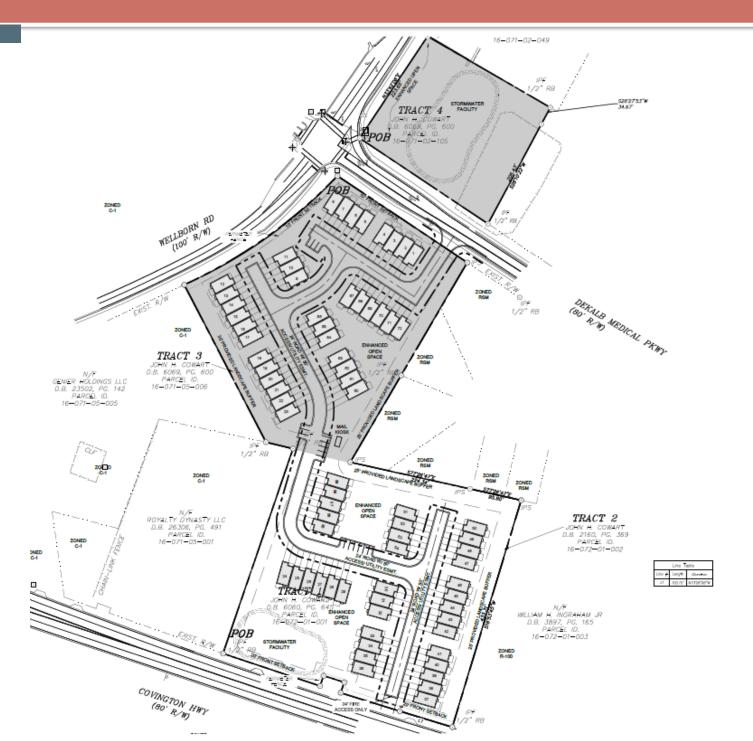


2314 and 2338 Wellborn Road



6540 and 6556 Covington Highway

Proposed Site Plan and Survey

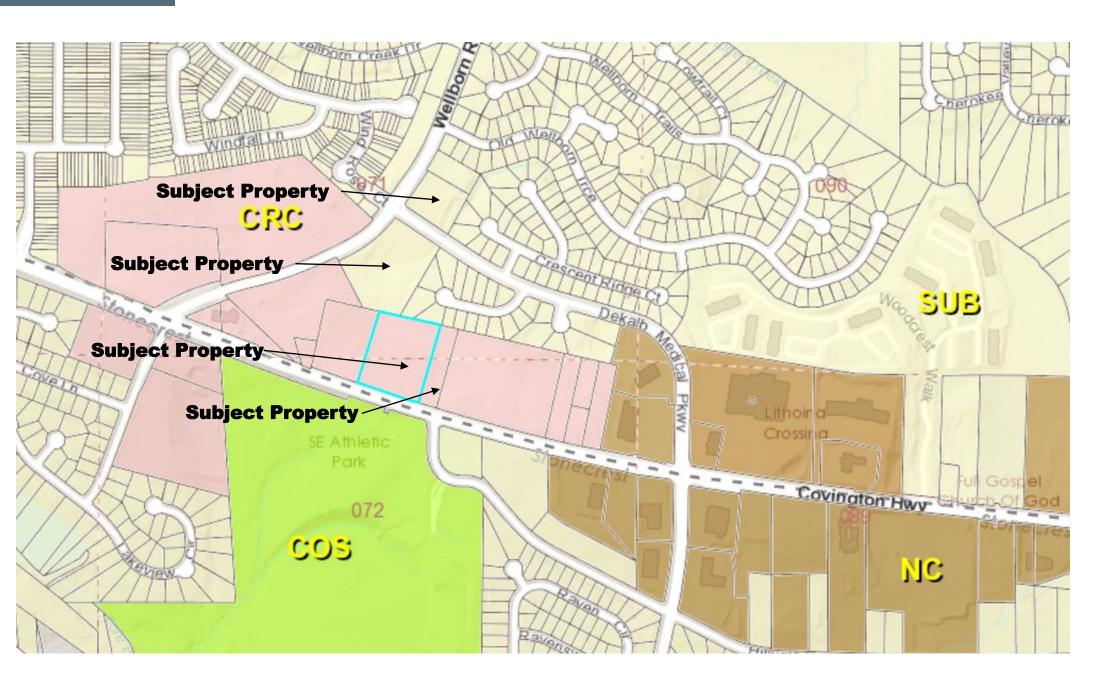




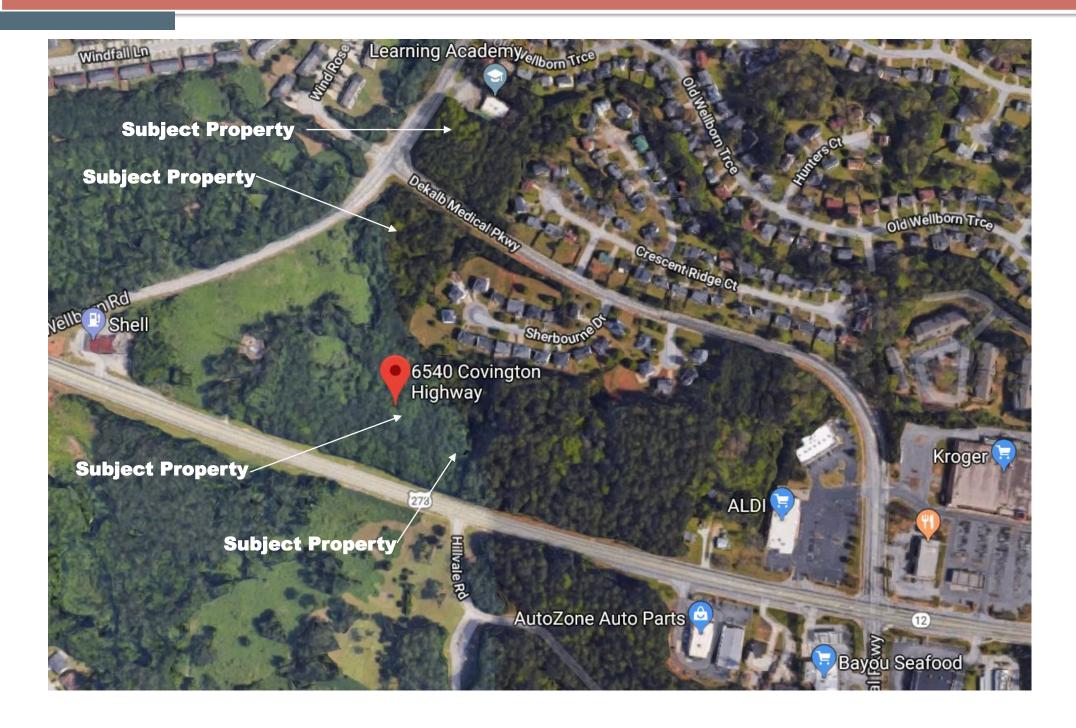
Proposed Tree Plan









N. 4 Z-19-1243508 Ariel Map



Proposed Building Rendering







N. 5 Z-19-1243508 Site Photos



View of subject properties from Covington Highway

N. 5 Z-19-1243508 Site Photos



View of subject property at Wellborn Road

N. 5 Z-19-1243508 Site Photos



View at Wellborn Road and DeKalb Medical Parkway