Agenda Item

File ID: 2020-0600 Substitute 8/6/2020

Public Hearing: YES ⊠ **NO** □ **Department:** Planning and Sustainability

SUBJECT:

Commission District(s): 1 and 7

Application of BE3 Holdings, LLC c/o Battle Law P.C. to request a modification of zoning conditions of CZ-15-20076 within the RSM (Residential Small Lot Mix) District to allow the construction of four single-family lots by amending conditions #1, #3-7, and by adding three conditions #9-11, at 4575 Chamblee Tucker Road.

Petition No.: Z-20-1243935

Proposed Use: Four single-family lots

Location: 4575 Chamblee Tucker Road

Parcel No.: 18-261-01-006; 18-261-01-062

Information Contact: Jahnee Prince **Phone Number:** 404-371-2155

PURPOSE:

Application of BE3 Holdings, LLC c/o Battle Law P.C. to request a modification of zoning conditions of CZ-15-20076 within the RSM (Residential Small Lot Mix) District to allow the construction of four single-family lots by amending conditions #1, #3-7, and by adding three conditions (#9 – 11). The property is located on the west side of Chamblee Tucker Road and the eastern terminus of Briarglade Way, at 4155 Briarglade Way and 4575 Chamblee Tucker Road, in Tucker and Doraville, Georgia. The property has approximately 97 feet of frontage along Briarglade Way, 169 feet of frontage along Chamblee Tucker Road and contains 1.23 acres.

RECOMMENDATION:

COMMUNITY COUNCIL: Approval

PLANNING COMMISSION: Approval

STAFF RECOMMENDATION: Approval with Substitute Conditions dated 8-06-2020.

PLANNING STAFF ANALYSIS: Approval is based upon site plan dated March 12, 2020. The site plan provides resolutions by eliminating the access from Chamblee Tucker Road to Briarglade Way, addressing the concerns of the residents of the community. The proposed lot configuration eliminates the need for the construction of an extension to Briarglade Way. Therefore, the Department of Planning and Sustainability recommends "Approval" with the substitute conditions dated 8/06/2020.

CZ-20-1243935

Proposed Conditions

Proposed revised conditions for zoning approved under CZ-15-20076 on November 17, 2015.

- 1. Maximum of four single-family lots as shown on the conceptual site plan dated March 12, 2020.
- 2. The homes will be craftsman style homes which contain a mixture of brick, masonry siding and other architectural accent materials which provide four different façade styles. No vinyl siding will be used.
- 3. The minimum heated floor area shall be 2,400 sq. ft., with a maximum heated floor area of 3,500 sq. ft.
- 4. A ten-foot side yard setback shall be provided along the northern and southern property lines as shown on the site plan, and a 6 ft foot tall opaque fence shall be installed along the northern and south external property line.
- 5. Lots 3 & 4 fronting on Briarglade Way shall have a shared driveway on Briarglade Way, but rear entry from the shared driveway to Lots 1 & 2 shall be strictly prohibited. Lots 1 & 2 fronting on Chamblee-Tucker Road shall have driveway access from Chamblee-Tucker Road
- 6. The lot coverage ratio for each individual lot shall not exceed 35%.
- 7. The front setback shall be a minimum of 35ft for the lots having frontage on Brianglade Way, and a minimum of 30 ft for the lots having frontage on Chamblee Tucker Road.
- 8. A row of six feet tall evergreen trees shall be planted ten feet on center along the shared back property line. Planting shall be completed before the first Certificate of Occupancy is issued.
- 9. Each of the four lots impacted by this zoning application shall, prior to development, individually provide a combination of storage and control release, as well as compliance with the water quality, channel protection, overbank flow protection and extreme flood protection requirements, regardless of the proposed impervious area on the individual lot, as necessary to comply with all applicable storm water control requirements. A hydrology report shall be submitted and approved for each of the individual lots before a building permit may be issued for the respective lot(s).'
- 10. The approval of this change of conditions application by the Board of Commissioners has no bearing on the requirements for other regulatory approvals under the authority of the Historic Preservation Commissioner, the Zoning Board of Appeals, or other entity whose decision should be based on the merits of the application under review by such entity.

DeKalb County Department of Planning & Sustainability



330 Ponce De Leon Avenue, Suite 300 Decatur, GA 30030

(404) 371-2155 / plandev@dekalbcountyga.gov

Planning Commission Hearing Date: July 07, 2020 Board of Commissioners Hearing Date: July 30, 2020

STAFF ANALYSIS				
Case No.:	CZ-20-1243935	Agenda #: N.3		
Location/	4575 Chamblee Tuckei	r Road Commission District: 1		
Address:	Tucker GA	Super District: 7		
	4155 Briarglade Way,			
D LID	Atlanta, GA	54.04.053		
Parcel ID:	18-261-01-006 & 18-26			
Request:	•	conditions of CZ-15-20076 within the RSM (Residential to allow the construction of four single-family lots by		
	•	\$1, #3-7, and by adding three conditions (#9 -11).		
	amending conditions #	ri, #3-7, and by adding three conditions (#9-11).		
Property Owner:	Timothy Starks/ The KI	ondike Group, LLC		
Applicant/Agent:	BE3 Holdings, LLC c/o I	Battle Law, P.C.		
Acreage:	1.23 Acres			
Existing Land Use and	Single Family Residential			
Surrounding Properties:	North: R-100: Sharon Park Subdivision			
		ker developed with single family residencies		
	South: R-60: Livsey Tra			
Adiacout Zonina and	West: R-100: Harper V	•		
Adjacent Zoning and surrounding properties		R-60 East: R-85 West: R-100		
surrounding properties	Northeast: R-100/City of Tucker Northwest: R-100 Southeast: R-60/City of Tucker Southwest: R-60			
	racker Southwest. It e	,,,		
Comprehensive Plan:	Suburban	X Consistent Inconsistent		
	T			
Proposed Residential Unit	s: 4	Existing Residential Units: N/A		
Proposed Lot Coverage: less than 35%		Existing Lot Coverage: N/A		

SUBJECT SITE & ZONING HISTORY

The subject site is 4575 Chamblee Tucker Road, Tucker GA and 4155 Briarglade Way. Currently there are two separate parcels, consisting of approximately 1.23 acres. The subject properties are located west of the City of Tucker and inside of Harper Valley and Livsey Subdivision, at the cul-de-sac of Briarglade Way. Both properties 4575 Chamblee Tucker Road and 4155 Briarglade Way are currently developed with two single-family dwelling, zoned RSM (Small Lot Residential Mix) with the following Board approved conditions

- 1. Maximum of four single-family lots as shown on conceptual site plan.
- 2. Building facades shall be 70% brick.
- 3. Minimum unit size of 1,200 square feet.
- 4. A ten-foot wide landscape strip shall be provided along the northern, southern, and eastern property lines. The existing mature vegetation within the landscape strip shall be undisturbed and supplemented with additional vegetation to provide an effective visual screen as approved by the County Arborist. Provide an 8-foot tall opaque fence along the north, east, and south external property lines.
- 5. No access shall be provided from Chamblee Tucker Road. Access shall be from an extension of Briarglade Way.
- 6. Provide internal public road subject to approval of the Transportation Division of Public Works.
- 7. Comply with Sketch Plat requirements prior to the issuance of a Land Disturbance Permit.
- 8. The approval of this rezoning application by the Board of Commissioners has no bearing on the requirements for other regulatory approvals under the authority of the Historic Preservation Commission, the Zoning Board of Appeals, or other entity whose decision should be based on the merits of the application under review by such entity.

MODIFICATION REQUESTS:

The existing zoning conditions CZ-15-20076, were approved November 17, 2015. The applicant would like to modify the following conditions:

1. Maximum of four single-family lots as shown on conceptual site plan.

Changes: Dated March 12, 2020

2. Building facades shall be 70% brick.

Changes: <u>The homes will be craftsman style homes with a mixture of brick and hardi-plank</u> sides, with other cementitious siding as architectural accents and four design styles consistent with Section 5.7.5.J

3. Minimum unit size of 1,200 square feet.

Changes: 2,400 square feet and a maximum of 3,500 square feet.

4. A ten-foot wide landscape strip shall be provided along the northern, southern, and eastern property lines. The existing mature vegetation within the landscape strip shall be undisturbed and supplemented with additional vegetation to provide an effective visual screen as approved by the County Arborist. Provide an 8-foot-tall opaque fence along the north, east, and south external property lines.

Changes: Remove eastern property, east fence location, six feet fence instead of eight feet fence.

5. No access shall be provided from Chamblee Tucker Road. Access shall be from an extension of Briarglade Way.

[PC: July 7, 2020] Prepared By: NL Page 2 CZ-20-1243935

Changes: No access shall be provided from Chamblee Tucker Road through an extension from Briarglade Way.

6. Provide internal public road subject to approval of the Transportation Division of Public Works.

Changes: Remove condition 6.

7. Comply with Sketch Plat requirements prior to the issuance of a Land Disturbance Permit.

Changes: Remove condition 7

8. The approval of this rezoning application by the Board of Commissioners has no bearing on the requirements for other regulatory approvals under the authority of the Historic Preservation Commission, the Zoning Board of Appeals, or other entity whose decision should be based on the merits of the application under review by such entity.

The applicant is requesting to add the following conditions:

- The two lots fronting on Briarglade Way shall have a shared driveway. The two lots fronting on Chamblee Tucker Road shall have the option of having rear access from the shared driveway off of Briarglade Way, provided that under no circumstances shall any driveway developed on the site allow for connectivity from Briarglade Way directly or indirectly to Chamblee Tucker Road.
- 2. The lot coverage ratio shall not exceed 35%.
- 3. The front setback shall be a minimum of 35 feet for the lots having frontage on Brianglade Way and a minimum of 30 feet for the lots having frontage on Chamblee Tucker Road.

Planning Staff offers the following review for deleting and adding the modifications to the existing conditions from the pre-approved CZ-15-20076.

Section 27-7.3.5 of the Zoning Ordinance, "Standards and factors governing review of proposed amendments to the official zoning map" states that the following standards and factors shall govern the review of all proposed amendments to the Official Zoning Map.

A. Whether the zoning proposal is in conformity with the policy and intent of the comprehensive plan. Located within a Suburban (SUB) Character Area.

The area vision consists of creating four single-family detached homes. The intent of the Suburban Character Area is to recognize those areas of the county that have developed in traditional suburban land use patterns while encouraging new development to have increased connectivity and accessibility. These areas include those developed (built out) and those under development pressures. These areas are characterized by low pedestrian orientation, limited transit access, scattered civic buildings and curvilinear street patterns. The proposed density for areas of this type is up to eight dwelling units per acre.

The primary land uses include: Single family detached residential, townhomes, assisted living facilities, neighborhood retail, schools, libraries, health care facilities, parks and recreational facilities, public and civic facilities, and institutional uses.

Based on Comprehensive Plan policies, the applicant should revise their site plan to comply with density/building height criteria above and with the following policies of the 2035 Comprehensive plan:

Transitional Buffers – Intent. Transitional buffers are intended to create a visual screen in order to diminish the potential negative impacts of non-residential and mixed land uses on adjacent residential land uses. Similarly, transitional buffers diminish the potential negative impacts of higher intensity residential development on adjacent single-family residential land uses.

[PC: July 7, 2020] Prepared By: NL Page 3 CZ-20-1243935

Where the Mixed Residential District has single-family units along an adjacent residential (R) boundary, then a transitional buffer is not required.

Healthy Neighborhoods - Promote healthy living in neighborhoods by incorporating a pedestrian environment that encourages socialization, walking, biking, and connectivity. Implement the recommendations of the Master Active Living Plans (MALPs).

B. Whether the zoning proposal will permit a use that is suitable in view of the use and development of adjacent and nearby properties.

The modification request to amend conditions 3, 4, 5, remove conditions 6 and 7, and add two conditions is suitable in view of the existing surrounding neighborhoods.

C. Whether the property to be affected by the zoning proposal has a reasonable economic use as currently zoned.

The modification request does not affect the current surrounding zoning districts R-100 (Residential Medium Lots) or R-60 (Residential Small Lot) at the site.

D. Whether the zoning proposal will adversely affect the existing use or usability of adjacent or nearby property:

The modification request does not adversely affect the use or usability of adjacent or nearby residential properties. The applicant proposes similar front setback reductions as required for R-60, minimum square footage of dwelling and the removal of the connectivity between Chamblee Tucker Road and Briarglade Way.

E. Whether there are other existing or changing conditions affecting the use and development of the property, which give supporting grounds for either approval or disapproval of the zoning proposal.

North, south, and west adjacent to the site is property is zoned R-100 and R-60, which is developed with existing single family detached residential dwellings, which is compatible to the proposed use.

F. Whether the zoning proposal will adversely affect historic buildings, sites, districts, or archaeological resources.

It is not known if there are historic buildings, sites, districts, or archaeological resources located on the property or in the surrounding area that would be affected by the modification requests.

G. Whether the zoning proposal will result in a use which will or could cause an excessive or burdensome use of existing streets, transportation facilities, utilities, or schools.

The modification request to amend and remove CZ-15-20076 conditions will have to meet the approvals set forth from each division.

H. Whether the zoning proposal adversely impacts the environment or surrounding natural resources.

The modification request does not appear to adversely impact the environment or surrounding natural resources.

[PC: July 7, 2020] Prepared By: NL Page 4 CZ-20-1243935

Staff Recommendation:

APPROVAL WITH CONDITIONS.

The Department of Planning and Sustainability recommends, "APPROVAL of modification request per the following revised conditions."

Approval is based on the proposed site plan dated March 12, 2020. The final site plan provides resolutions by eliminating the access from Chamblee Tucker Road to Briarglade Way, addressing the concerns of the residents of the community. The proposed lot configuration eliminates the need for the construction of an extension to Briarglade Way

- 1. Maximum of four single-family lots as shown on the conceptual site plan dated March 12, 2020.
- The homes will be craftsman style homes which contain a mixture of brick, masonry siding and other architectural accent materials which provide four different façade styles. No vinyl siding will be used.
- 3. The minimum heated floor area shall be 2,400 sq. ft., with a maximum heated floor area of 3,500 sq. ft.
- 4. A ten-foot side yard setback shall be provided along the northern and southern property lines as shown on the site plan, and a 6 ft foot tall opaque fence shall be installed along the northern and south external property line.
- 5. Lots 3 & 4 fronting on Briarglade Way shall have a shared driveway on Briarglade Way, but rear entry from the shared driveway to Lots 1 & 2 shall be strictly prohibited. Lots 1 & 2 fronting on Chamblee-Tucker Road shall have driveway access from Chamblee-Tucker Road
- 6. The lot coverage ratio for each individual lot shall not exceed 35%.
- 7. The front setback shall be a minimum of 35ft for the lots having frontage on Brianglade Way, and a minimum of 30 ft for the lots having frontage on Chamblee Tucker Road.
- 8. A row of six feet tall evergreen trees shall be planted ten feet on center along the shared back property line. Planting shall be completed before the first Certificate of Occupancy is issued.
- 9. Each of the four lots impacted by this zoning application shall, prior to development, individually provide a combination of storage and control release, as well as compliance with the water quality, channel protection, overbank flow protection and extreme flood protection

[PC: July 7, 2020] Prepared By: NL Page 5 CZ-20-1243935

requirements, regardless of the proposed impervious area on the individual lot, as necessary to comply with all applicable storm water control requirements. A hydrology report shall be submitted and approved for each of the individual lots before a building permit may be issued for the respective lot(s).'

10. The approval of this change of conditions application by the Board of Commissioners has no bearing on the requirements for other regulatory approvals under the authority of the Historic Preservation Commissioner, the Zoning Board of Appeals, or other entity whose decision should be based on the merits of the application under review by such entity.

Attachments:

- 1. Public Works Department Comments
 - a. Land Development Division
 - b. Traffic Engineering Division
- 2. Watershed Management Department Comments
- 3. Board of Health Comments
- 4. Board of Education Comments
- 5. Application
- 6. Site Plan
- 7. Zoning Map
- 8. Aerial Photograph
- 9. Photographs
- 10. Other Documents (list separately)

[PC: July 7, 2020] Prepared By: NL Page 6 CZ-20-1243935



DEKALB COUNTY GOVERNMENT PLANNING DEPARTMENT DISTRIBUTION FORM

The following areas below may warrant comments from the Development Division. Please respond accordingly as the issues relate to the proposed request and the site plan enclosed as it relates to Chapter 14. You may address applicable disciplines.

DEVELOPMENT ANALYSIS:

Transportation/Access/Row

Consult the Georgia DOT as well as the DeKalb County Transportation Department prior to land development permit. Verify widths from the centerline of the roadways to the property line for possible right-of-way dedication. Improvements within the right-of-way may be required as a condition for land development application review approval. Safe vehicular circulation is required. Paved off-street parking is required.

• Storm Water Management

Compliance with the Georgia Stormwater Management Manual, DeKalb County Code of Ordinances 14-40 for Stormwater Management and 14-42 for Storm Water Quality Control, to include Runoff Reduction Volume where applicable is required as a condition of land development permit approval. Use Volume Three of the G.S.M.M. for best maintenance practices. Use the NOAA Atlas 14 Point Precipitation Data set specific to the site.. Recommend Low Impact Development features/ Green Infrastructure be included in the proposed site design to protect as much as practicable the statewaters and special flood hazard areas.

Flood Hazard Area/Wetlands

The presence of FEMA Flood Hazard Area was not indicated in the County G.I.S. mapping records for the site; and should be noted in the plans at the time of any land development permit application. Encroachment of flood hazard areas require compliance with Article IV of Chapter 14 and FEMA floodplain regulations.

• Landscaping/Tree Preservation

Landscaping and tree preservation plans for any building, or parking lot must comply with DeKalb County Code of Ordinances 14-39 as well as Chapter 27 Article 5 and are subject to approval from the County Arborist.

• Tributary Buffer

State water buffer was not reflected in the G.I.S. records for the site. Typical state waters buffer have a 75' undisturbed stream buffer and land development within the undisturbed creek buffer is prohibited without a variance per DeKalb County Code of Ordinances 14-44.1.

Fire Safety

<u>Plans for land development permit must comply with Chapter 12 DeKalb County Code for fire protection and prevention.</u>

N1., N2 No comment

N3. No Comment

- N4. Stephenson Rd is classified as a collector road. ROW dedication of 35 feet from centerline or to accommodate all public infrastructure, whichever greater. Bike lanes, 6-foot sidewalk, streetlights required. Add sidewalks across frontage of outparcel at 1451 Stephenson Road (16 162 05 001). Interior Streets residential: 55 right of way, 5 foot sidewalks, streetlights required. Contact Herman Fowler at hefowler@dekalbcountyga.gov for street lighting.
- N5. Stephenson Rd is classified as a collector road. ROW dedication of 35 feet from centerline or to accommodate all public infrastructure, whichever greater. Bike lanes, 6-foot sidewalk, streetlights required. Alford is classified at a local road. ROW dedication of 27.5 feet from centerline or to accommodate all public infrastructure, whichever greater. 5-foot sidewalk, streetlights required. Provide an enhanced pedestrian crossing with a pedestrian refuge median and rectangular rapid flashing beacon for access to school. Add sidewalks across frontage of outparcel at 949 Stephenson Road (16 129 02 008). Contact Herman Fowler at herowler@dekalbcountyga.gov for street lighting.
- N6 & N7. Wesley Chapel Road is classified as a major arterial. ROW dedication of 50 feet from centerline or to accommodate all public infrastructure, whichever greater. Bike lanes, 6-foot sidewalk, streetlights required. Contact Herman Fowler at hefowler@dekalbcountyga.gov for street lighting.
- N8. Parcel has no frontage to right of way. Verify access easements.
- N9. Panola Industrial and Acuity Way are both classified as collectors. ROW dedication of 35 feet from centerline or to accommodate all public infrastructure, whichever greater. Bike lanes, 6-foot sidewalk, streetlights required on all public right of way frontages. Contact Herman Fowler at hefowler@dekalbcountyga.gov for street lighting. Access to interior road needs to meet at a 90-degree angle to the existing street to meet county code.
- N10. Memorial Drive. GDOT review and permits required prior to LDP. The right of way falls within the jurisdiction of the City of Atlanta. Professional courtesy would allow COA a chance to comment. No comments.
- N11. Bermuda Road is classified as a collector. ROW dedication of 35 feet from centerline or to accommodate all public infrastructure, whichever greater. Bike lanes, 6 -foot sidewalk, streetlights required. Interior roads are shown as private. If public- ROW must be 55 feet, 5-foot sidewalks and streetlights required. Contact Herman Fowler at hefowler@dekalbcountyga.gov for street lighting.
- N12. Columbia Drive is classified as a minor arterial. ROW dedication of 40 feet from centerline or to accommodate all public infrastructure, whichever greater. Bike lanes, 6-foot sidewalk, streetlights required. Watch required ROW dedication as it may impact offsets and # of lots. Contact Herman Fowler at herowler@dekalbcountyga.gov for street lighting.



DEKALB COUNTY GOVERNMENT PLANNING DEPARTMENT DISTRIBUTION FORM

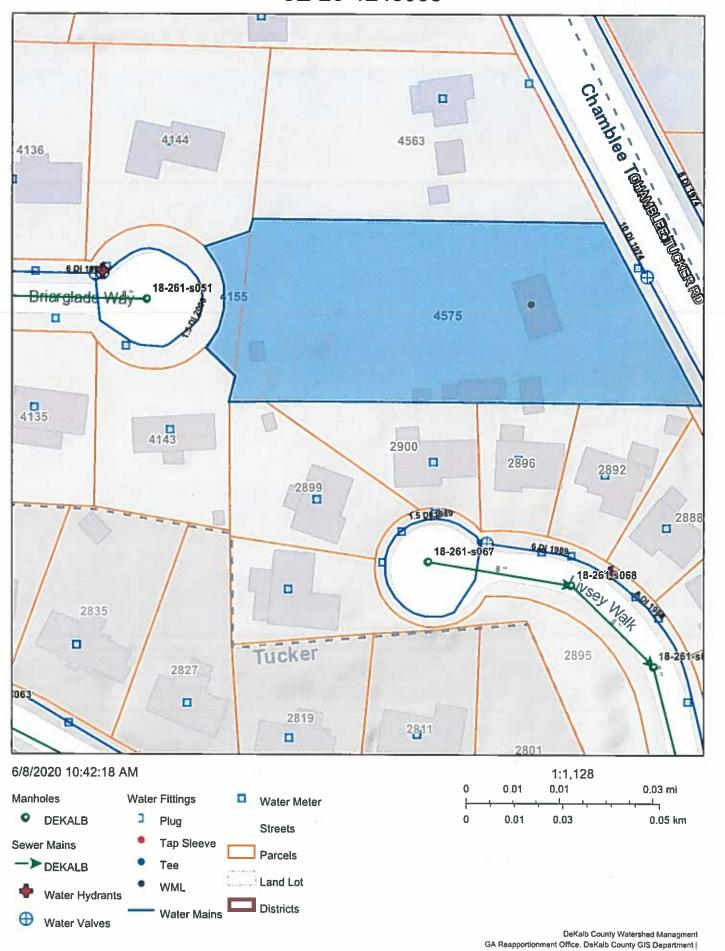
NOTE: PLEASE RETURN ALL COMMENTS VIA EMAIL OR FAX TO EXPEDITE THE PROCESS TO MICHELLE M ALEXANDER mmalexander@dekalbcountyga.gov OR JOHN REID JREID@DEKALBCOUNTYGA.GOV

COMMENTS FORM: PUBLIC WORKS WATER AND SEWER

Case No.:CZ-20-1243935
Parcel I.D. #: 18-261-01-006; 18-261-01-062
Address: 4575 Chamblee Tucker Road, Tucker, Georgia & 4155 Briarglade Way
Atlanta, Georgia
WATER:
Size of existing water main: 1.5" COP, 6" DI, and 10" DI, Water Main (adequate/inadequate)
Distance from property to nearest main: Adjacent to Property
Size of line required, if inadequate:N/A
SEWER:
Outfall Servicing Project: North Fork Peachtree Creek Basin
Is sewer adjacent to property: Yes (X) No () If no, distance to nearest line: The Sewer Infrastructure is located on Brianglade Way
Water Treatment Facility: RM Clayton WTF () adequate () inadequate
Sewage Capacity; * (MGPD) Current Flow: 127 (MGPD)
COMMENTS:
* Please note that the sewer capacity has not been reviewed or approved for this project. A Sewer Capacity Request (SCR) must be completed and submitted for review. This can be a lengthy process and should be addressed early in the process.
(Sec attach ment)

Signature:

CZ-20-1243935



Board of Health

06/15/2020

To: Mr. John Reid, Senior Planner

From: Ryan Cira, Environmental Health Manager Cc: Alan Gaines, Technical Services Manager

Re: Rezone Application Review

General Comments:

DeKalb County Health Regulations prohibit use of on-site sewage disposal systems for

- multiple dwellings
- · food service establishments
- hotels and motels
- · commercial laundries
- funeral homes
- schools
- nursing care facilities
- personal care homes with more than six (6) clients
- child or adult day care facilities with more than six (6) clients
- residential facilities containing food service establishments

If proposal will use on-site sewage disposal, please contact the Land Use Section (404) 508-7900.

Any proposal, which will alter wastewater flow to an on-site sewage disposal system, must be reviewed by this office prior to construction.

This office must approve any proposed food service operation or swimming pool prior to starting construction.

Public health recommends the inclusion of sidewalks to continue a preexisting sidewalk network or begin a new sidewalk network. Sidewalks can provide safe and convenient pedestrian access to a community-oriented facility and access to adjacent facilities and neighborhoods.

For a public transportation route, there shall be a 5ft. sidewalk with a buffer between the sidewalk and the road. There shall be enough space next to sidewalk for bus shelter's concrete pad installation. Recommendation: Provide trash can with liner at each bus stop with bench and monitor for proper removal of waste.

Since DeKalb County is classified as a Zone 1 radon county, this office recommends the use of radon resistant construction.

Board of Health

- N.1 Z-20-1243838 2020-0598 / 15-013-01, 15-013-01-018 4341 East Conley Road, Conley, GA 30288
 - Please review general comments.
- N.2 Z-20-1243839 2020-0599 / 15-013-02-017 4388 East Conley Road, Conley, GA 30288
 - Please review general comments.
- N.3 CZ-20-1243935 2020-0600 / 18-261-01-006, 18-261-01-062 4575 Chamblee Tucker Road, Tucker, GA 30084
 - Please review general comments.
- N.4 Z-20-1243841 2020-0601/ 16-159-01-003, 16-162-05-002, 16-162-05-003 1503 Stephenson Road, Lithonia, GA 30058
 - Please review general comments.
- N.5 Z-20-1243958 2020-0602 / 16-128-02-001, 16-128-02-003, 16-128-02-011, 16-129-02-009

800 Alford Road, Stone Mountain, GA 30087

- Please review general comments.
- N.6 Z-20-1243955 2020-0603 15-131-03-009, 15-131-03-001, 15-131-03-012, 15-131-03-013 2450 Wesley Chapel Road, Decatur, GA 30035
 - Please review general comments.
- N.7 SLUP-20-1243956 2020-0604 15-131-03-009, 15-131-03-001, 15-131-03-012, 15-131-03-013

2450 Wesley Chapel Road, Decatur, GA 30035

- Please review general comments.
- N.8 SLUP-20-1243957 2020-0605 / 15-015-04-013 3468 Moreland Ave., Conley, GA 30288
 - Please review general comments.
- N.9 CZ-2—1243960 2020-0606 16-009-01-001,18-024-06-001 2620 Shell Bark Road, Decatur, GA 30035

DeKalb County Board of Health
445 Winn Way – Box 987
Decatur, GA 30031
404.294.3700 • www.dekalbhealth.net

Board of Health

- N.10 Z-20-1243968 2020-0607 / 15-179-11-025 2017 Memorial Drive, Atlanta, GA 30317
 - Please review general comments.
- N.11 Z-20-1243972 2020-0608 /18-083-01-010 1347 Bermuda Road, Stone Mountain, GA 30087
 - Please review general comments.
- N.12 Z-20-1243977 2020-0609 15-154-12-003 2043 Columbia Drive, Decatur, GA 30032
 - Septic system installed on this property on June 24, 1975
 - Please review general comments.
- N.13 TA-20-1244029 2020-0610 DeKalb County, GA
 - Please review general comments.
- N.14 RE: Public Art 2020-0611 / 16-071-09-001 2387 Wellborn Road, Lithonia, GA 30058
 - Please review general comments.

DeKalb County School District Development Review Comments

Submitted to: DeKalb County **Case #:** CZ-20-1243935

Parcel #: 18-261-01-006/-062

Analysis Date:

6/15/2020

Name of Development: 4575 Chamblee Tucker Road

Location: 4155 Briarglade Way and 4575 Chamblee Tucker Road

Description: Four single-family detached homes.


Impact of Development: When fully constructed, this development would be expected to generate 1 students: 1 at Livsey

ES, 0 at Tucker MS, 0 at Tucker HS, 0 at other DCSD schools, and 0 at private schools. Enrollment at the three schools is over capacity. However, the impact of this development is expected to be

minor.

		Tucker MS	Tucker HS	Other DCSD Schools	Private Schools	Total
Current Condition of Schools	Livsey ES					
Capacity	277	1,222	1,747			
Portables	8	1	4			
Enrollment (Fcast. Oct. 2020)	348	1,266	1,799			
Seats Available	-71	-44	-52			
Utilization (%)	125.6%	103.6%	103.0%			
New students from development	1	0	0	0	0	1
New Enrollment	349	1,266	1,799	1		
New Seats Available	-72	-44	-52			
New Utilization	126.0%	103.6%	103.0%			

	Attend Home	Attend other	Private	
Yield Rates	School	DCSD School	School	Total
Elementary	0.156777	0.029412	0.052807	0.238996
Middle	0.067513	0.000000	0.007353	0.074866
High	0.044786	0.022727	0.022059	0.089572
Total	0.2691	0.0521	0.0822	0.4034
Student Calculations				
Proposed Units	4	1		
Unit Type	SF	1		
Cluster	Tucker HS	1		
	Attend Home	Attend other	Private	
Units x Yield	School	DCSD School	School	Total
Elementary	0.63	0.12	0.21	0.96
Middle	0.27	0.00	0.03	0.30
High	0.18	0.09	0.09	0.36
Total	1.08	0.21	0.33	1.62
	Attend Home	Attend other	Private	
Anticipated Studen		DCSD School	School	Total
Livsey ES	1	0	0	1
Tucker MS	0	0	0	0
Tuelor UC	0	0	0	0
Tucker HS	U	U	U	U





Chief Executive Officer
Michael Thurmond

DEPARTMENT OF PLANNING & SUSTAINABILITY

Director

Andrew A. Baker, AICP

PRE-APPLICATION FORM REZONE, SPECIAL LAND USE PERMIT, MODIFICATION, AND LAND USE

(Required prior to filing application: signed copy of this form must be submitted at filing)

pplicant Name: <u>BE3 Holdings, LLC c/o Battle Law.P.C.</u> Phone: <u>404.601.7616</u> Email: <u>mlb@battlelawpc.com</u>
roperty Address: 4155 Briarglade Way, Atlanta, GA 30340 & 4575 Chamblee Tucker, GA 30084
ax Parcel ID: <u>18 261 01 006 & 062</u> Comm. District(s): <u>1 & 7</u> Acreage: <u>1.23</u>
xisting Use: R-100 Proposed Use 4 Single Family Res. Lots
upplemental Regs: Overlay District: DRI:
ezoning: Yes NoX
xisting Zoning: Proposed Zoning: Square Footage/Number of Units:4
ezoning Request:
and Use Plan Amendment: Yes NoX_
xisting Land Use: Proposed Land Use: Consistent Inconsistent
pecial Land Use Permit: Yes NoX Article Number(s) 27
pecial Land Use Request(s)
Iajor Modification:
xisting Case Number(s): CZ-15-20076
ondition(s) to be modified:
See attached SOI Conditions 1, and 3-7



DEPARTMENT OF PLANNING & SUSTAINABILITY

WHAT TO KNOW BEFORE YOU FILE YOUR APPLICATION Pre-submittal Community Meeting: _____ Review Calendar Dates: _____ PC: ____ BOC: ____ Letter of Intent: _____Impact Analysis: _____ Owner Authorization(s): _____ Campaign Disclosure: _____ Zoning Conditions: _____ Community Council Meeting: ____ Public Notice, Signs: _____ Tree Survey, Conservation: _____ Land Disturbance Permit (LDP): _____ Sketch Plat: _____ Bldg. Permits: _____ Fire Inspection: _____ Business License: _____ State License: _____ Lighting Plan: _____ Tent Permit: _____ Submittal Format: NO STAPLES, NO BINDERS PLEASE **Review of Site Plan** Density: 3.25 per acre Density Bonuses: _____ Mix of Uses: ____ Open Space: ____ Enhanced Open Space: _____ Setbacks: front ____ sides ____ side corner ___ rear ____ Lot Size: +12.346 Frontage: _____ Street Widths: ____ Landscape Strips: ves Buffers: ____ Parking Lot Landscaping: _____ Parking - Auto: _____ Parking - Bicycle: _____ Screening: Streetscapes: Sidewalks: Fencing/Walls: Bldg. Height: Bldg. Orientation: _____ Bldg. Separation: _____ Bldg. Materials: _____ Roofs: _____ Fenestration: _____ Façade Design: _____ Garages: _____ Pedestrian Plan: _____ Perimeter Landscape Strip: _____ Possible Variances: None Comments: Planner: Date Filing Fees **REZONING:** RE, RLG, R-100, R-85, R-75, R-60, MHP, RSM, MR-1 \$500.00 RNC, MR-2, HR-1, HR-2, HR-3, MU-1, MU-2, MU-3, MU-4, MU-5 \$750.00 OI, OD, OIT, NS, C1, C2, M, M2 \$750.00 LAND USE MAP AMENDMENT \$500.00

SPECIAL LAND USE PERMIT

\$400.00



DEPARTMENT OF PLANNING & SUSTAINABILITY

MAJOR MODIFICATION APPLICATION

Existing Conditional Zoning No.:	
APPLICANT NAME: BE3 Holdings, LLC c/o Battle Law, P.C.	
Daytime Phone#: 404.601.7616 Fax #: E-mail: _mlb@battlelawpc.com	
Mailing Address: One West Court Square, Suite 750 Decatur, GA 30030	
OWNER NAME:Timothy Starks/The Klondike Group, LLC one owner, attach contact information for each owner) (If 1	more than
Daytime Phone#: 404.281.2024 Fax #: E-mail: tos2@bellsouth.net	
Mailing Address:3015 Klondike Road, Lithonia , GA 30038	
SUBJECT PROPERTY ADDRESS OR LOCATION: 4155 Brianglade Way, Atlanta, GA 30340 &	
4575 Chamblee Tucker Road, Tucker, DeKalb County, GA, 30084	
District(s):18 Land Lot(s):261 Block(s):01 Parcel(s):006 & 062	
Acreage or Square Feet:1.23 Commission District(s):1 &7 Existing Zoning:RSM	
I hereby authorize the staff of the Planning and Development Department to inspect the property that is the subject application.	of this
Have you, the applicant, made a campaign contribution of \$250.00 or more to a DeKalb County government official the two year period that precedes the date on which you are filing this application? Yes X No If "yes", see page 4. (Conflict of Interest in Zoning Act, O.C.G.A., Chapter 36-67A)	al within
Owner: Agent: _X_ (Check One) BATTLE LAW, P.C>	
Signature of Applicant: By:	
Printed Name of Applicant: Michele L. Battle Major Modification Application	tion



404.371.2155 (o) 404.371.4556 (f) DeKalbCountyGa.gov

Clark Harrison Building 330 W. Ponce de Leon Ave Decatur, GA 30030

DEPARTMENT OF PLANNING & SUSTAINABILITY

AUTHORIZATION

The property owner should complete this form or a similar, signed and notarized form if the individual who will file the application with the County is not the property owner.

the application with the County is not the prope	erty owner.
Date: 04 13 2020	
TO WHOM IT MAY CONCERN:	
(I), (WE), Timothy Starks as the Managing Name of Owner(s)	Member of The Klondike Group, LLC
being (owner) (owners) of the subject property de	escribed below or attached hereby delegate authority to
BE3 Ho	ldings, LLC c/o Battle Law, P.C.
	of Applicant or Representative
Notary Public RY	THE KLONDIKE GROUP, LLC By: Owner Timothy O. Starks, its Managing Member
Notary Public	Owner
Notary Public	Owner
Notary Public	Owner

LEGAL DESCRIPTION

All that tract or parcel of land lying and being in Land Lot 261 of the 18th District of DeKalb County Georgia and being more particularly described as follows:

BEGINNING on the westerly side of the Chamblee-Tucker Road at an iron pin set 543.40 feet southwesterly from where the south side of Menlo Drive intersects with the west side of Chamblee Tucker Road; thence continuing along the west side of Chamblee Tucker Road South 30 degrees 04 minutes 09 seconds East a distance of 168.80 feet to a solid rod; thence leaving said right of way and running North 89 degrees 31 minutes 36 seconds West a distance of 395.19 feet to a 1 inch open top pipe found; then North 08 degrees 05 minutes 32 seconds East a distance of 20.77 feet to a iron pin found; then North 46 degrees 37 minutes 22 seconds West a distance of 35.21 feet to an iron pin found on Briarglade Way (60 foot right-of-way as said right of way forms a cul-de-sac); thence continuing along BriargladeWay right of way the arc of a curve to the left 90.88 feet said curve having a radius of 60.00 feet and being subtended by a chord bearing North 00 degrees 37 minutes 37 seconds East, a distance of 82.44 feet to an iron pin found; thence leaving said right of way and running North 68 degrees 35 minutes 49 seconds East a distance of 44.13 feet to an iron pin found; thence North 07 degrees 38 minutes 07 seconds a distance of 10.23 feet to an iron pin found; thence South 87 degrees 54 minutes 26 seconds East a distance of 290.11 feet to an iron pin set, the POINT OF BEGINNING.

Said tract contains 1.230 acres/53,588 sq. ft., as shown on that Survey for The Klondike Group, LLC prepared by Ricky C. Busbee, G.R.L.S.# 2497, Busbee & Poss Land Surveying Company dated 6/17/2015.

STATEMENT OF INTENT AND JUSTIFICATION

and

Other Material Required by
DeKalb County Zoning Ordinance
for the
Application to Amend Official Zoning Map in connection with
a Major Change of Condition for CZ-15-20076
of

BE3 HOLDINGS, LLC c/o BATTLE LAW, P.C.

For

4155 Briarglade Way and 4575 Chamblee Tucker Road, DeKalb County, GA

Commission Districts 1 & 7

Submitted for Applicant by:

Michèle L. Battle, Esq. Battle Law, P.C. One West Court Sq., Suite 750 Decatur, Georgia 30030 404-601-7616

I. STATEMENT OF INTENT

Pursuant to CZ 15-20076 the properties at 4155 Briarglade Way and 4575 Chamblee Tucker Road (the "Subject Property") were rezoned from R-100 to RSM to allow for the development of four (4) single family residential lots with a minimum lot size of 5,000 sq. ft., including the construction of a public right of way. For the past 4 years the owner of the Subject Property, The Klondike Group, LLC, has had the property listed for sale. Unfortunately, no developer/builder has been interested in acquiring the Subject Property based upon the approved site plan, a copy of which is attached hereto as Exhibit "A" and by this reference incorporated herein. The primary issue with the site plan is the installation of the road which constricts the size of the lots, and significantly increase the development costs for the development of the Subject Property. Constructing a new public right of way is cost prohibitive and would result in a significant increase in the impervious surface, thereby requiring a significant detention facility to be built onsite. Additionally, the right of way would have to be reduced in width in order to allow for the four lots to have sufficient depth to have a buildable envelope that would allow for a house that would be consistent with the surrounding homes, and market demands.

The Applicant, BE3 Holdings, LLC, currently has the Subject Property under contract for purchase, subject, in part, to the approval of this Major Change of Condition Application. The Applicant has developed the site plan attached hereto as <a href="Exhibit "B" and by this reference incorporated herein, that will allow for the development of four single family lots, with a minimum of lot size of 12,346 sq. ft., which is more consistent with the surrounding lots sizes. The proposed lot configuration eliminates the need for the construction of an extension to Briarglade Way. Additionally, the Applicant is proposing that the lots will drain into the Briarglade Way and Chamblee Tucker right of ways naturally, or with the addition of a berm and swale for Lot 3, which

eliminates the need for a detention pond. See <u>Exhibit "C"</u> attached hereto and by this reference incorporated herein. There is no question that this site plan is a better fit for the surrounding community.

In order to achieve the proposed new lot layout, the Applicant is asking for the following modifications to the zoning conditions:

April 12, 20202 November 12, 2015

Proposed Revised Conditions RECOMMENDED CONDITIONS Z-15-20076

- MI
- 1. Maximum of four single-family lots as shown on conceptual site plandated March 12, 2020.
- 2. Building facades shall be 70% brick.
- 3. Minimum unit size of 1,200 square feet. 2,400 sq. ft. and a maximum of 3,500 sq. ft.
- 4. A ten-foot wide landscape strip shall be provided along the northern, southern, and eastern property lines. The existing mature vegetation within the landscape strip shall be undisturbed and supplemented with additional vegetation to provide an effective visual screen as approved by the County Arborist. Provide an 6 foot tall opaque fence along the north, east, and south external property lines.
- 5. No access shall be provided from Chamblee Tucker Road, Access shall be from an extension of Brianglade Way.

 to Brianglade Way
- 6. Provide internal public road subject to approval of the Transportation Division of Rublic Works.
- 7. Comply with Sketch Plat requirements prior to the issuance of a Land Disturbance Pennit.
- 8. The approval of this rezoning application by the Board of Commissioners has no bearing on the requirements for other regulatory approvals under the authority of the Historic Preservation Commission, the Zoning Board of Appeals, or other entity whose decision should be based on the merits of the application under review by such entity.
- 9. No more than 1 driveway per house fronting on Briarglade Way. The two homes on Briarglade Way may share a joint driveway, but the joint driveway shall not extend to the two homes having frontage on Chamblee Tucker Road.
- 10. The lot coverage ratio shall not exceed 35%
- 11. The front setback shall be 3a minimum of 35ft for the lots having frontage on Briarglade Way, and a minimum of 30 ft for the lots having frontage on Chamblee Tucker Road.

It is the Applicant's position that there are currently two existing lots, which can each be subdivided into two lots. This eliminates the need to go through the Sketch Plat process, which

was only required previously due to zoning condition requiring the provision of an internal public road, with lots coming off of the new road.

On February 27, 2020, the Applicant held a community meeting with all residents within 500 ft of the Subject Property to notify them of the proposed revision to the site plan. There was universal agreement that the site plan was a better site plan, and significantly reduced the amount of stormwater drainage that would be generated by the proposed lots. Yet, despite these agreements, concerns were still raised regarding stormwater run off due to the issues that community is having with the property located at 4557 Chamblee Tucker Road. It is the Applicant's belief that the proposed site plan will lessen the amount of stormwater runoff currently being generated by the Subject Property onto the property at 4144 Brianglade Way, which then flows to the low point behind that property, and continues behind the homes located at 4136, 4128 and 4120 Briarglade Way which are currently experiencing significant flooding due in large part to the conditions that have been allowed to exist at 4557 Chamblee Tucker Road. Currently, .71 acres of the Subject Property drain onto 4144 Briarglade Way. The new plan shows only .24 acre draining in the direction of 4144 Briarglade Way, and it is the Applicant's intent to construction a berm and swale to direct the water towards the Brianglade Way right of way into the public sewer system that runs along Briarglade Way.

Based upon the foregoing, it is the Applicant's belief that the current field conditions, and drainage issues in the surrounding area, support the approval of this Application. Therefore, the Applicant is requesting the approval of this Application, subject to the modified conditions set forth above, which include additional conditions requested by the surrounding community.

IV. CONCLUSION

For the foregoing reasons, the Applicant respectfully requests that this Major Change of Condition Application be approved. Please note that the Applicant's Notice of Constitutional Allegations and Preservation of Constitutional Rights have been submitted with this Application and are attached hereto and by this reference incorporated herein.

This 12th day of April, 2020.

Respectfully submitted,

BATTLE LAW, P.C.

Michele L. Battle, Esq.
Attorney For Applicant

NOTICE OF CONSTITUTIONAL ALLEGATIONS

AND PRESERVATION OF CONSTITUTIONAL RIGHTS

The Applicant respectfully submits that the Zoning Ordinance and Development Regulations of DeKalb County, Georgia, as amended from time to time, to the extent that they are construed so as to preclude the use and development of the Subject Property, as per this Application, will be unconstitutional as a taking of property, a denial of equal protection, an arbitrary and capricious act, and an unlawful delegation of authority under the specific constitutional provisions later set forth herein; deprive the current owner(s) of any alternative reasonable use and development of the Subject Property; and deprive the current owner(s) of any reasonable use and development of the Subject Property.

Accordingly, Applicant submits that denial of this Application would constitute an arbitrary and unreasonable use of police powers because it would bear no substantial relationship to the public health, safety, morality, or general welfare of the public and substantially harm the Subject Property's owner(s). Further, it would constitute a taking of the owner's(s') private property without just compensation and without due process in violation of the Fifth Amendment and Fourteenth Amendment of the Constitution of the United States, and Article I, Section I, Paragraph I and Article I, Section III, Paragraph I of the Constitution of the State of Georgia, 1983, and the Due Process Clause of the Fourteenth Amendment of the United States Constitution and the Equal Protection Clause of the Fourteenth Amendment to the Constitution of the United States.

Further, the Applicant respectfully submits that DeKalb County Board of Commissioner's failure to approve this Application would be unconstitutional and would discriminate in an arbitrary, capricious, and unreasonable manner between the Subject Property's owner(s) and owners of similarly situated property in violation of Article I, Section III, Paragraph I of the

Constitution of the State of Georgia, 1983, and the Equal Protection Clause of the Fourteenth Amendment of the Constitution of the United States.

Campaign Contribution Disclosure Statements

<u>CAMPAIGN CONTRIBUTIONS DISCLOSURE STATEMENT</u>

Pursuant to the provisions of 36 O.C.G.A. 67(A), please find below a list of those contributions made by Michèle L Battle or Battle Law, P.C. in the past two years, aggregating \$250.00 or more, to local government officials who will consider this application.

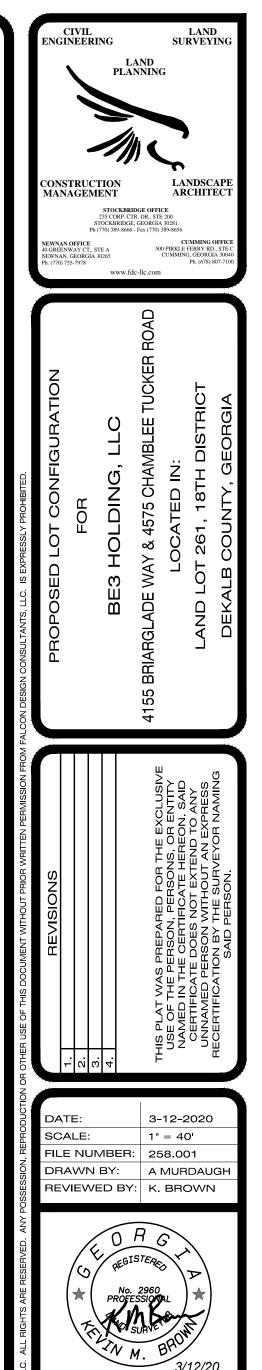
NAME OF	OFFICIAL	AMOUNT OF
GOV'T OFFICIAL	POSITION	CONTRIBUTION
Kathie Gannon	Commissioner	\$350
Mereda Davis Johnson	Commissioner	\$500
Larry Johnson	Commissioner	\$700
Lorraine Cochran-Johnson	Commissioner	\$500

Printed Name: Michele I. Battle

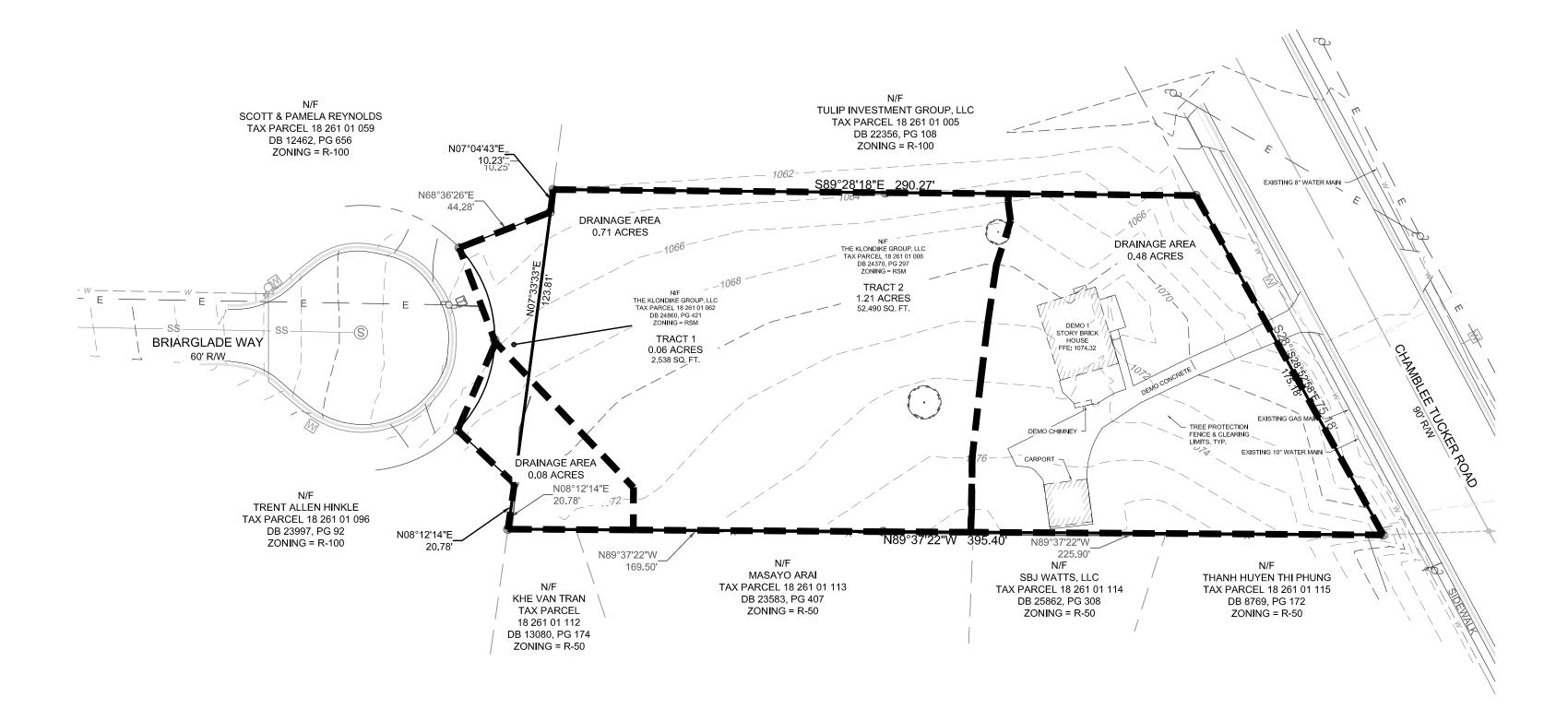
ROAD 30058 3015 KLONDIKE F LITHONIA, GA

NO. 31277

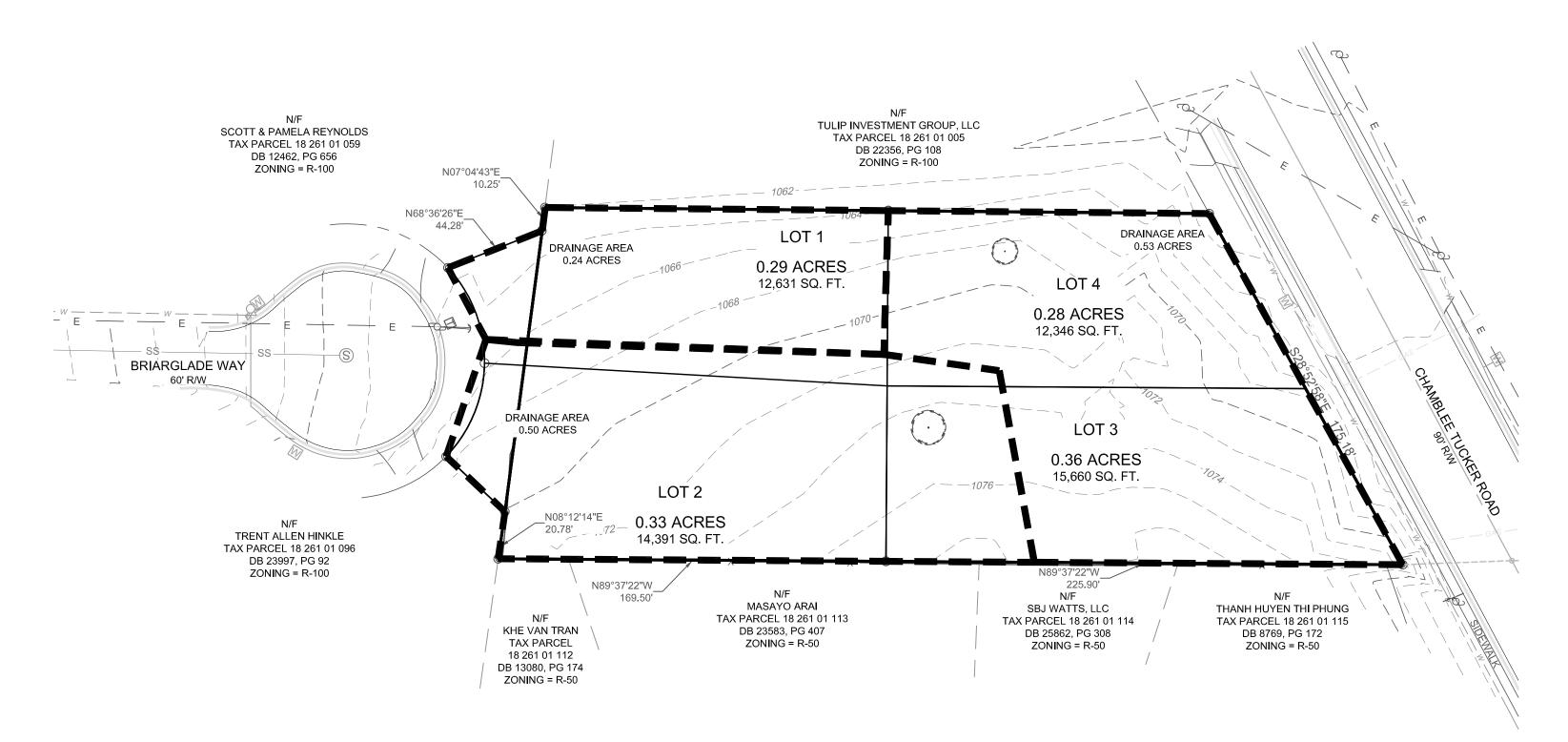
Project No.: Designed By: NRA

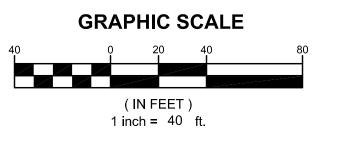


PRE DEVELOPED DRAINAGE BASINS



POST DEVELOPED DRAINAGE BASINS








-OR -EE TUCKER RD ATED IN:

4575 CHAMBLEE TUC



DATE:	2/4/20
SCALE:	1" = 40'
PROJ NUMBER:	258.001
DRAWN BY:	CMK
REVIEWED BY:	TP
REVISED BY:	
THIS DOCUMENT IS NOT VAL ORIGINAL SIGNATURE O ACROSS THE REGI	OF THE REGISTRANT
	PROJ NUMBER: DRAWN BY: REVIEWED BY: REVISED BY:

SHEET NUMBER

1.0