# DeKalb County

### **DeKalb County Department of Planning & Sustainability**

## 330 Ponce De Leon Avenue, Suite 300 Decatur, GA 30030

(404) 371-2155 / plandev@dekalbcountyga.gov

Planning Commission Hearing Date: September 1, 2020, 5:30 P.M. Board of Commissioners Hearing Date: September 24, 2020, 5:30 P.M.

#### **STAFF ANALYSIS**

Case No.:	LP-20-1244114		Agenda #: N.5	
Location/Address:	8400 Pleasant Hill Way Lithonia, GA 3	0058	Commission Disf	trict:5 Super District:7
Parcel IDs:	16 252 02 002			
Request:	Future Land Use Plan Map Amendme	nt		
Property Owner(s):	DeKalb County			
Applicant/Agent:	Battle Law Group c/o D.R. Horton			
Acreage:	8.548			
Existing Land Use:	Conservation Open Space (COS)			
Proposed Land Use:	Suburban (SUB)			
<b>Surrounding Properties:</b>	Suburban (SUB)			
Adjacent Zoning:	North:MZ (SUB) South: R-85 (SUB) Ea	st: RNC (SUB)	West: RNC (SUE	3) Northeast: MZ
(Adjacent Land Use):	(SUB) Northwest: MZ (SUB) Southeas	st: R-85 (SUB) :	Southwest: R-85	S (SUB)
Comprehensive Plan:				
		X Consis	stent	Inconsistent
Proposed Density: 4.3	21 units/acre F	xisting Density	v: N/A	

#### **Companion Application:**

The applicant has filed a companion application (Z-20-1244113) to amend the Zoning of the parcel from R-85 (Single-Family Residential) to R-NC (Residential Neighborhood Conservation).

Existing Units/Square Feet: N/A

**Existing Lot Coverage: N/A** 

#### **STAFF RECOMMENDATION: APPROVAL**

Proposed Units/Square Ft.: 36 units

**Proposed Lot Coverage:** N/A

The proposed development is consistent with the following Suburban Character Area Policies:

1. Residential Protection - Protect stable neighborhoods from incompatible development that could alter established single-family residential development patterns and density. Protect single family stable neighborhoods adjacent Activity Centers from incompatible development that could alter established residential development patterns and density.

- 6. Infill Development Enforce residential infill development regulations in efforts to preserve and stabilize existing neighborhoods.
- 15. Density Promote moderate density, traditional neighborhood development style residential subdivisions, which may utilize alley ways and rear vehicular access as well as automobile dependency.
- 18. Architecture Encourage compatible architecture styles that maintain regional and neighborhood character.

Citing these policies, staff's opinion is that application to amend the Future Land Use Plan Map from Conservation Open Space (COS) to Suburban (SUB) is consistent with the 2035 Comprehensive Plan policies and recommends **APPROVAL** of the application.

#### **Attachments:**

- 1. Department and Division Comments
- 2. Supplemental Analysis
- 3. Application
- 4. Site Plan
- 5. Zoning Map
- 6. Land Use Plan Map
- 7. Aerial Photograph
- 8. Previous Case Maps (2018)



Case No. LP-20-1244114 Project Name: D.R. Horton Existing FLU: Conservation Open Space (COS)

Proposed FLU: Suburban

(SUB)

Staff Recommendation Approval

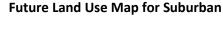
**Suburban** - The intent of the Suburban Character Area is to recognize those areas of the county that have developed in traditional suburban land use patterns while encouraging new development to have increased connectivity and accessibility. These areas include those developed (built out) and those under development pressures. These areas are characterized by low pedestrian orientation, limited transit access, scattered civic buildings and curvilinear street patterns. The proposed density for areas of this type is up to 8 dwelling units per acre.

#### **Land Use**

Suburban
Up to 8 Dwelling Units
Per Acre.

#### **Primary Uses**

- Single Family Detached Residential
- Townhomes
- Assisted Living Facilities
- Neighborhood Retail
- Schools
- Libraries
- Health Care Facilities
- Parks and Recreational Facilities
- Public and Civic Facilities
- Institutional Uses





# Project Description

Address: 8400 Pleasant Hill Way

Owner / Project Name: D.R. Horton

ourier / reject italiier billi riorton		
Use	Square Feet (% of total dev)	Units (if applicable)
Residential	100%	36 Units
Commercial	N/A	N/A
Office	N/A	N/A
Retail	N/A	N/A
Entertainment	N/A	N/A
Other	N/A	N/A
Total	100%	



Justification **Support to Staff Suburban Character Area Policies** Recommendation YES NO N/A 1. Residential Protection -Protect neighborhoods from incompatible development that could alter established single-family residential development patterns and density. Protect single Xfamily stable neighborhoods adjacent Activity Centers from incompatible development that could alter established residential development patterns and density. 2. Traditional Neighborhood Principles appropriate locations encourage residential development conform with traditional to Xneighborhood development principles including a higher mix if uses, improved pedestrian vehicular activity and increased pedestrian access to retail and other activities. 3. Non-Residential Development - The nonresidential development in suburban areas shall be limited to small-scale convenience goods/services to meet the needs of the surrounding residents. Small X scale nonresidential development shall be limited to qualifying intersections (collector roadway and above). 4. Density Increases - This shall be evaluated for their impact on county facilities and shall not degrade the overall quality of service delivery and Xquality of life for the surrounding established neighborhood. 5. Walkability - Locate development and activities within easy walking distance of transportation  $\boxtimes$ 6. Infill Development - Enforce residential infill development regulations in efforts to preserve and Xstabilize existing neighborhoods. 7. Infill Development - Permit accessory housing units, or new well - designed, small - scale infill  $\boxtimes$ П multifamily residences to increase neighborhood density and income diversity. 8. Transitional Buffer - In areas adjacent to Activity Centers, require the transition of higher densities/intensities to occur within Activity Center  $\boxtimes$ П and abiding by the delineated Activity Center 9. Greenspace - Wherever possible, connect to a regional network of greenspace and trails, available  $\boxtimes$ П to pedestrians. 10. Connectivity - Promote strong connectivity and  $\boxtimes$ continuity between existing and new developments. 11. Street Design - Promote street design that fosters traffic calming including narrower residential  $\boxtimes$ П streets, on-street parking, and the addition of bicycle and pedestrian facilities. 12. Bicycle and Pedestrian - Encourage good vehicular and pedestrian/bike connections to retail/commercial services as well as internal street  $\boxtimes$ П connectivity, connectivity to adjacent properties/ subdivisions, and multiple site access points. 13. Transportation Alternatives - Provide a variety of transportation alternatives such as bicycle and  $\boxtimes$ pedestrian paths and greenway areas. 14. Sense of Place - Promote sense of place initiatives such as public art, fountains, plazas,  $\boxtimes$ signage and other design guidelines to improve the public realm.



	Su	ppicing	iitai Lai	ia oscikeport
<b>15. Density</b> - Promote moderate density, traditional neighborhood development style residential subdivisions, which may utilize alley ways and rear vehicular access as well as automobile dependency.	$\boxtimes$			
<b>16. Nodes</b> - A) Create neighborhood focal points through the use of existing pockets parks and squares for community activities. B) Create neighborhood focal points by locating schools, community centers, or well-designed small commercial centers at suitable locations within walking distance of residences.	$\boxtimes$			
<b>17. Street Character</b> - Improve street character with consistent signage, lighting, landscaping and other design features.			$\boxtimes$	
<b>18. Architecture</b> - Encourage compatible architecture styles that maintain regional and neighborhood character	$\boxtimes$			

#### **Impact Analysis** (In support of Section 27-7.3.4 of the DeKalb County Code states that the following standards and factors shall govern the review of all proposed amendments to the Official Zoning Map.) Questions Compliant Comments to support zoning proposal YES NO N/A A. Zoning proposal is in conformity with the policy and intent Xof the comprehensive plan: The zoning proposal will permit a use that is suitable in view of the use and development of adjacent and nearby Xproperties: The property to be affected by the zoning proposal has a П $\boxtimes$ reasonable economic use as currently zoned: D. The zoning proposal will adversely affect the existing use or Xusability of adjacent or nearby property: There are other existing or changing conditions affecting the use and development of the property, which give $\boxtimes$ supporting grounds for either approval or disapproval of the zoning proposal: F. The zoning proposal will adversely affect historic buildings, Xsites, districts, or archaeological resources: G. The zoning proposal will result in a use which will or could $\boxtimes$ cause an excessive or burdensome use of existing streets, transportation facilities, utilities, or schools: H. The zoning proposal adversely impacts the environment or П $\boxtimes$ surrounding natural resources.

Demographic Profile					
Quality of Life Elements	Project Area (census tract)	DeKalb County (2016)	Difference (+/-)		
Median Household Income	\$75,307	\$51,349	\$23,958		
Owner Occupied Housing	81%	57%	24%		
Renter Occupied Housing	19%	43%	-24%		
Median Home Value	\$161,942	\$163,600	-\$1,658		
Median Rental Costs (2 BR)	N/A				
Age Distribution (majority)	24-44	25-44			
Source: ESRI Community Analyst					



Economic Development Analysis (Based on the 2014 DeKalb County Economic Strategic Plan)					
Policies	Compliance with			Additional comments that justify staff	
		trategic		recommendation	
Target Industry and Niches	Yes	No	N/A		
⊠Click here if no Target Industry applies					
Professional and Business Services (PBS) Niche Markets: Entrepreneur-Enabled Businesses, E-commerce, Engineering, Creative Design, Consulting, Accounting, & Marketing			$\boxtimes$		
Life Sciences  Services, products, and activities that are broadly related to research, manufacturing and other activities focused upon or utilizing living organisms, with particular attention to activities relating to the maintenance or restoration of health.  Niche Markets: Biotechnology, Bioinformatics, Proteomics, Health IT, Senior Care Services			$\boxtimes$		
Tourism  Tourism as an industry focuses on destinations, travelers, and the businesses that accommodate those travelers.  Niche Markets: Cultural Tourism, Bed & Breakfast Inns, Youth Sporting Events, Dynamic Tour Packaging			$\boxtimes$		
The process of planning, implementing, and controlling the efficient flow of goods and services through the supply chain from producer to consumer. Distribution includes all freight carriers (air, trucking, and intermodal) and warehousing.  Niche Markets: Specialized Freight Trucking, Back Office Support Services, Truck Terminals, Warehouse Distribution.			$\boxtimes$		
CONSTRUCTION AND SUPPORT TRADES (CST)  Construction is the creation of improvement of man-made structures. It can include residential, commercial, and industrial building construction, or civil construction, which encompasses infrastructure and utilities.  Niche Markets: Construction Materials Manufacturing, Contracting, Homebuilding			$\boxtimes$		
Advanced Manufacturing - Advanced manufacturing is a category of manufacturing that utilizes innovative technologies to make better products and improve the methods to produce those products.  Niche Markets: Fabricated Metals Manufacturing, Medical Equipment and Supplies, Laboratory Equipment and Supplies, Light Manufacturing and Assembly.			$\boxtimes$		
Improve Business Climate					
Business Climate Action Plan  1. Optimize Incentives  2. Support Entrepreneurs & Small Businesses  3. Support Existing Businesses & Foster Expansion  4. Finalize Implementation of Development Services Overhaul  5. Strengthen the Economic Development Organization  6. Improve Marketing, Branding, and Communication for the County & DADC			$\boxtimes$		



Revitalize Commercial Corridors and Embrace New			•
<b>Employment Centers</b>			
<b>Employment Centers Action Plan.</b> Subject property / project provides the following (check all that apply):			
☐ Incentivize redevelopment and build public/private partnerships ☐ Secure appropriate zoning. Rezone required? ☐ Appropriate marketing and branding for employment centers and target industries ☐ Creation of a new employment center in DeKalb County ☐ Encourage clustering through target industry support programs		$\boxtimes$	
Click "N/A" if the property is not within an employment center.		$\boxtimes$	
Northern DeKalb Employment Center Location (check one):  ☐ The I-85 / I-285 interchange ☐ Northlake Mall		$\boxtimes$	
West Central DeKalb Employment Center Location (check one):  ☐ Intersection of Briarcliff Road North Druid Hills Road  ☐ Intersection of I-85 and Clairmont Road  ☐ Intersection of N Druid Hills Road and Lavista Road		$\boxtimes$	
Southwest DeKalb Employment Center Location (check one):  I-20/ Candler Road  I-20 / I-285 Interchange  Memorial Drive  Moreland Area		$\boxtimes$	
East Central DeKalb Employment Center Location (check one):  ☐ Stone Mountain Industrial Park  ☐ Memorial Drive, I-285 Interchange		$\boxtimes$	
Southeast DeKalb Employment Center Location (check one)  I-285/Indian Creek MARTA Station  I-285 / Covington Hwy		$\boxtimes$	
Quality of Place Enhancements			
New Employment Centers and the Comprehensive Plan  ☐ This project will initiate a land use amendment  ☐ The project will provide connectivity for employment centers  ☐ This project will create Gateways		$\boxtimes$	
Game Changing / Catalytic Projects  ☐ Consider a multi-purpose Convention Center facility ☐ Consider a multi-purpose sportsplex facility		$\boxtimes$	
Infrastructure and Aesthetics  ☐ Utilization of CIDs and TADs to fund infrastructure and beautification projects, especially along South Memorial Drive.  ☐ Highway interchange improvements are packaged to accommodate logistics industry in Moreland area.		$\boxtimes$	



Transportation Planning Analysis (Based on the DeKalb County 2014 Comprehensive Transportation Plan)						
Policies	Compliant with					
		the CT		Additional comments that justify staff recommendation		
	Yes	No	N/A			
Functional Classification for the project site:						
□Freeway □Major Arterial □Minor Arterial			$\boxtimes$			
□ Collector □ Local						
Freight						
□Located on a truck or sanitation route						
□ Proximity of Landfill or Transfer Station			$\boxtimes$			
Located on a state route						
Located in proximity of rail lines and / or crossings						
Access Management		Ш	Ш			
Complete Streets Policy		П				
County / Developer will consider installing bicycle and / or pedestrian facilities, and Transit facilities.			$\boxtimes$			
<b>Design:</b> The following street design guidelines and best						
practices are listed on page 16 in the Appendix document of the			$\boxtimes$			
CTP.						
<b>Application:</b> See page 16 in the Appendix document of the CTP			$\boxtimes$			
Exemptions:						
□Roadway corridor legally prohibits specific users (e.g.						
bicyclists and pedestrians on interstate)			_			
☐ Cost of providing bicycle or pedestrian facilities is excessively			$\boxtimes$			
disproportionate to the need or probable use						
□ Absence of current and future need is documented						
□Roadways not owned or operated by DeKalb County.  Performance Measures. Success of complete streets include:						
☐ Miles of new on-street bicycle routes						
☐ Miles of new or reconstructed sidewalks						
□ Percentage completion of bicycle and pedestrian networks as		$\boxtimes$	$\boxtimes$			
envisioned by the latest DeKalb County Comprehensive						
Transportation Plan						
☐ Increase in pedestrian and bicycle volumes along key corridors						
Human Services Transportation			$\boxtimes$			
Bicycle and Pedestrian Level of Service Goals and						
Connectivity						
□LOS B (within an activity center)		$\boxtimes$				
□LOS C (not within an activity center)						
☐ Existing PATH Trail						
Priority Bicycle Network						
□ First Tier Priority Network □ Second Tier Priority Network						
□Existing PATH □Future PATH		$\boxtimes$				
MARTA and TOD						
		$\boxtimes$				
Bus Routes						
□ Project is on a bus route						
□ Project is near a bus route		$\boxtimes$	$\boxtimes$			
□Project is not close to a bus route						
Transit Stations						
□ Project is on a transit station site						
□ Project is near a transit station		$\boxtimes$	$\boxtimes$			
□ Project is not close to a transit station			_			
-			1			



Chief Executive Officer

#### DEPARTMENT OF PLANNING & SUSTAINABILITY

Director

Michael Thurmond

Andrew A. Baker, AICP

#### APPLICATION TO AMEND COMPREHENSIVE LAND USE PLAN OF DEKALB COUNTY, GEORGIA

	No.:			Date Receive	su				
Applicant's	Name: _	D.R. Horton -	Crown LLC	)	E-Mail	:mlb@battl	elawpc.com		
Applicant's	Mailing A	ddress:c/o Ba	attle Law F	C, One West Co	ourt Square	e, Suite 750, I	Decatur, GA 30	030	
Applicant's	Daytime	Phone #:404	4.601.7616	******		Fax: _404.74	5.0045		
				r each owner as			********	******	*
Owner's Na	ame: D.R	. Horton - Crov	wn, LLC		_ E-Mail _	JRCoombe	@drhorton.com		
				ve, SW, Conyers					
Owner's Da	ytime Ph	one # 678.50	)9.0555			Fax:866.6	558.1753		
Address/Lo	ocation o	f Subject Pro	perty: 84	400 Pleasant Hill	Way, Litho	nia, GA 3005	58		-
District(s): _	16th	_ Land Lot(s):	252	Block(s)	):02	Parce	l(s:	002	
Acreage:	8.548			Commission Dis	strict(s):	District 5 & 7			
		The state of the s							
Current Lar	nd Use De	esignation:	05 R-95	Proposed La					
Current Lar Current Zor	nd Use De	sification(s):	R-85		******	*******	<u> </u>		**
Current Zor	ning Class	elification(s):  PLEASE RE	R-85 AD THE F	OLLOWING BEF	**************************************	VING	******************	**************************************	nv of the required
Current Zor	This ap attachr	PLEASE RE pplication form ments or payn ure of Campaig wing question	R-85 m must be ment of the gn Contribution must be signed as must be seen as m	completed in its filing fee shall utions: In accordanswered: Have	FORE SIGN s entirety. be determ ance with the	In addition, a ined to be included to be included to fluction of lepticant, made	any application complete and some standard some standard some standard some interest in Zonin \$250 or more interest some some some some some some some some	that lacks a shall not be g Act, O.C.G n campaign o	ny of the required accepted.  A., Chapter 36-67A contributions to a
Current Zor *******  I.  II.  III.  IIV.	This ap attachr  Disclos the folio local go	PLEASE RE pplication formments or paymure of Campaignering questions overnment official street and the control of the control	R-85 m must be ment of the gn Contributes must be color within to	completed in its filling fee shall utions: In accordanswered: Have wo years immedia	FORE SIGN s entirety. be determ ance with the you, the ap ately precen	In addition, a ined to be income Conflict of I plicant, made ding the filling	any application complete and s nterest in Zonin \$250 or more i of this applicati	that lacks a shall not be og Act, O.C.G n campaign c ion?	ny of the required accepted.  A., Chapter 36-67A contributions to a
I. II. III. IV. If the answe	This apattachr  Disclos the foliolocal gover is yes, yes	PLEASE RE pplication form ments or paym ure of Campaig owing question vernment office you must file a	R-85 m must be ment of the gn Contributes must be a cial within to disclosure	COLLOWING BEFORE COMPLETE OF THE PROPERTY OF T	FORE SIGN s entirety. be determ ance with the you, the ap ately precent	In addition, a ined to be income Conflict of I plicant, made ding the filling uthority of Del	any application complete and some stands or more in this application calls.	that lacks a shall not be g Act, O.C.G n campaign cion?	ny of the required accepted.  A., Chapter 36-67A contributions to a
Current Zor ***********  I.  II.  III.  IV.  If the answe	This ap attachr  Disclos the follolocal go er is yes, ye and office and offic	PLEASE RE  PLEASE RE  Plication formments or paym  ure of Campaignering question povernment office  you must file a  cial position of	R-85 m must be ment of the gn Contributes must be coal within to disclosure	completed in its filing fee shall utions: In accordanswered: Have wo years immediate report with the government official	FORE SIGN s entirety. be determ ance with the you, the ap ately precedent overning an	In addition, a ined to be income Conflict of I plicant, made ding the filling athority of Delthe campaign	any application complete and some substitution of this application contribution was seen to the contrib	that lacks a shall not be ag Act, O.C.G n campaign clion?	ny of the required accepted.  .A., Chapter 36-67A contributions to a Yes XX No
I.  II.  IV.  If the answer.  I. The name 2. The dollar	This apattachr  Disclos the follolocal gover is yes, year amount	PLEASE RE  PLEASE RE  Poplication formments or paym  ure of Campaignering question overnment office a companion of the compan	AD THE Form must be ment of the second within the disclosure of the local good of each of each of each of each of each of the local good of each of each of the local good of each of each of each of the local good of the local good of each of the local good of	COLLOWING BEFORE COMPLETE OF THE PROPERTY OF T	FORE SIGN s entirety. be determ ance with the you, the ap ately precede overning an	In addition, a ined to be income Conflict of I plicant, made ding the filling athority of Delthe campaign	any application complete and some substitution of this application contribution was seen to the contrib	that lacks a shall not be ag Act, O.C.G n campaign clion?	ny of the required accepted.  .A., Chapter 36-67A contributions to a Yes XX No
I.  IV. If the answer  1. The name 2. The dolla the filing of	This ap attachr  Disclose the folic local go are is yes, ye and officer amount it this applications are must	PLEASE RE  Plication form ments or paym ure of Campaig owing question overnment office you must file a cial position of and descriptio cation and the	AD THE Form must be ment of the general within to disclosure the local good of each control of the local good of each control of the local good of each control of each contro	completed in its filing fee shall utions: In accordanswered: Have wo years immediate report with the government official campaign contributer the application erce Drive, Decar	be determ  ance with the apparent overning and to whom ution made tion.  In its first files ture 6a, 300	In addition, a ined to be income Conflict of I plicant, made ding the filling uthority of Del the campaign during the tw	any application complete and some stands of this application calls County shows o years immediate.	that lacks a shall not be ag Act, O.C.G n campaign of ion? owing: as made.	ny of the required accepted.  .A., Chapter 36-67A contributions to a Yes XX No
I.  IV. If the answer  1. The name 2. The dolla the filing of	This ap attachr  Disclose the folic local go are is yes, ye and officer amount it this applications are must	PLEASE RE  Plication form ments or paym ure of Campaig owing question overnment office you must file a cial position of and descriptio cation and the	And THE Form must be ment of the segment of the segment of the segment of the segment of the local ground of each of e	completed in its effling fee shall utions: In accordanswered: Have wo years immediate report with the government official campaign contributions uch contribution the application erce Drive, Decare Horton - Crown	be determ ance with the apparent overning and to whom aution made tion.	In addition, a ined to be income Conflict of I plicant, made ding the filling uthority of Del the campaign during the two d and must be 230.	any application complete and some stands of this application calls County shows o years immediate.	that lacks a shall not be ag Act, O.C.G n campaign of ion? owing: as made.	ny of the required accepted.  .A., Chapter 36-67A contributions to a Yes XX No
I.  IV. If the answer  1. The name 2. The dolla the filing of	This ap attachr  Disclose the folic local go are is yes, ye and officer amount it this applications are must	PLEASE RE  Plication form ments or paym ure of Campaig owing question overnment office you must file a cial position of and descriptio cation and the	A By:	completed in its filing fee shall utions: In accordanswered: Have wo years immediate report with the government official campaign contributer the application erce Drive, Decar	be determed ance with the you, the appared overning and to whome the ution made tion.	In addition, a ined to be income Conflict of I plicant, made ding the filling athority of Del the campaign during the two d and must be 1330.	any application complete and some stands of this application calls County shows o years immediate.	that lacks a shall not be ag Act, O.C.G n campaign of ion? owing: as made.	ny of the required accepted.  .A., Chapter 36-67A contributions to a Yes XX No

SHAWNA E. AVILA

NOTARY PUBLIC
Gwinnett County
State of Georgia
My Commission Expires March 16, 2024

D.R. Horton-Crown, LLC

404.371.2155 (o) 404.371.4556 (f) DeKalbCountyGa.gov Clark Harrison Building 330 W. Ponce de Leon Ave Decatur, GA 30030

Chief Executive Officer Michael Thurmond

#### **DEPARTMENT OF PLANNING & SUSTAINABILITY**

Director

Andrew A. Baker, AICP

# PRE-APPLICATION FORM REZONE, SPECIAL LAND USE PERMIT, MODIFICATION, AND LAND USE

(Required prior to filing application: signed copy of this form must be submitted at filing)

Applicant Name: c/o Battle Law, P.C Phone: 404.601.7616 Email:mlb@battlelawpc.com
Property Address: 8400 Pleasant HIll Way, Lithonia, GA 30058
Tax Parcel ID: Comm. District(s): 5 & 7 Acreage: 8.548
Existing Use: Undeveloped Proposed Use single-family homes
Supplemental Regs: Overlay District: N/A DRI: N/A
Rezoning: Yes X No No
Existing Zoning: R-85 Proposed Zoning: RNC Square Footage/Number of Units: 36 units
Rezoning Request: Applicant seeks rezoning of the property from its present R-85 classification to RNC
single-family classification for purposes of development of a subdivision.
Land Use Plan Amendment: Yes X No  Existing Land Use: COS Proposed Land Use: SUB Consistent XX  Special Land Use Permit: Yes No X Article Number(s) 27  Special Land Use Request(s)
Major Modification:
Existing Case Number(s):
Condition(s) to be modified:



#### DEPARTMENT OF PLANNING & SUSTAINABILITY

WHAT TO KNOW BEFORE YOU FILE YOU	RAPPLICATION
Pre-submittal Community Meeting: XX Review Calendar Dates: X	X PC: XX BOC: XX
Letter of Intent: XX Impact Analysis: XX Owner Authorization(s):	
Zoning Conditions: Community Council Meeting: XXP	
Tree Survey, Conservation: Land Disturbance Permit (LDP):	
Bldg. Permits: XX Fire Inspection: Business License:	
Lighting Plan: Tent Permit: Submittal Format: NO STAF	
Review of Site Plan	
Density: XX Density Bonuses: Mix of Uses:	Open Space: Enhanced
Open Space: Setbacks: front XX sides XX side corner	rear _XX _ Lot Size:
XX Frontage: XX Street Widths: Landscape Stri	ps: Buffers:
Parking Lot Landscaping: Parking - Auto: Parking	- Bicycle: Screening:
Streetscapes: Sidewalks: XX Fencing/Walls:	
Orientation: Bldg. Separation: Bldg. Materials: Roofs	
Façade Design: Garages: Pedestrian Plan: Perime	
Possible Variances:	
Comments:	
Planner: Karen Hill	6/30/2020
Planner: Karen Hill	Date
Filing Fees	
<b>REZONING:</b> RE, RLG, R-100, R-85, R-75, R-60, MHP, RSM, MR-1	\$500.00
RNC, MR-2, HR-1, HR-2, HR-3, MU-1, MU-2, MU-3, MU-4, MU-5 OI, OD, OIT, NS, C1, C2, M, M2	\$750.00 \$750.00
LAND USE MAP AMENDMENT	\$500.00

SPECIAL LAND USE PERMIT

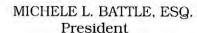
\$400.00



#### DEPARTMENT OF PLANNING & SUSTAINABILITY

# LAND USE (FUTURE DEVELOPMENT) MAPAMENDMENT APPLICATION AUTHORIZATION

Completion of this form is required if	ne inalvidual making the request is <b>not</b> the owner	of the property.
DATE:		
CHECK TYPE OF APPLICATION:		
(X) LAND USE MAP AMENDMENT		
(XREZONE		
() MINOR MODIFICATION		
() SPECIAL LAND USE PERMIT		
TO WHOM IT MAY CONCERN:		
(1)/(WE), D.R. Horton-Crown, LLC		
(Name	of owner(s))	
being (owner )/(owners) of the property des Michele L. Battle, Esq. of Battle Law, P		e authority to
(Name of A)	oplicant or Agent Representing Owner	er)
to file and application on (my) /(our) behalf.	1/1	
Spaura E. aik	D.R. Horton-Crown Life  By: All	SHAWNA E. AVILA NOTARY PUBLIC Gwinnett County
Notary Public	Owner Jay R. Coombe, Jr.	State of Georgia My Commission Expires March 16, 2024
Notary Public	Owner	
Notary Public	Owner	





June 12, 2020

RE: Proposed Rezoning Project at 8400 Pleasant Hill Way, Lithonia, Georgia 30058

#### Dear Property Owner:

We would like for you to join our Zoom Video Meeting Monday, June 29, 2020 from 6:00 pm - 7:00 pm to discuss the proposed rezoning of the property at 8400 Pleasant Hill Way, Lithonia, Georgia 30058. My client, D. R. Horton, is seeking to rezone the property from R-85 to RNC for the development of a Residential Community with single family homes.

Below are the meeting instructions. There are multiple ways for you to join the meeting, including via your computer, tablet, or cell phone, with or without video. If you are unable to make it, but would like to learn more, please contact our office at (404) 601-7616 ext. 2 or email us at <a href="mailto:bdc@battlelawpc.com">bdc@battlelawpc.com</a> and we'll send you a summary of the meeting.

#### **Zoom Meeting Details**

Meeting ID: 883 9355 6604

**Password:** 630934

Internet: <a href="https://otago.zoom.us/join">https://otago.zoom.us/join</a>

Telephone: (646) 558-8656

Please contact our offices if you have any questions regarding the meeting.

Sincerely,

Michèle Battle

Michèle L. Battle



#### **Zoom Step by Step Instructions**

Go to <a href="https://otago.zoom.us/join">https://otago.zoom.us/join</a> and Enter the Meeting ID that you have been provided with in the appropriate field and click "Join" (the meeting ID will be a 9 digit or 10 digit number)

#### If joining from a mobile Device

If you are joining from a mobile device (Android smartphone/tablet, Apple iPhone/iPad) then it will simply prompt you to download the Zoom Cloud Meeting app from the App/Play Store.

#### If joining from a computer

When entering a Zoom meeting for the first time from a computer you may need to download a small application file. This process is easy to complete on all commonly used browsers. Google Chrome should automatically download the file.

Just before Entering the meeting you will be prompted to enter a display name. This name is simply to identify you in the meeting.

#### Join Audio via Computer

You will then be prompted how you wish to join your audio. If you wish to join audio via the telephone, follow the instructions further down, otherwise simply select Join Computer by Audio

#### Join Audio via Telephone

Dial in as using the number provided, however after entering the Meeting ID, you will be prompted to enter your Participant ID/Password. Simply enter this number followed by # and the video audio will then be synchronized.

#### **Raising Your Hand**

As the non-speaker if you wish to ask a question or make a point during the meeting it's good protocol to use the "Raise Hand" facility.

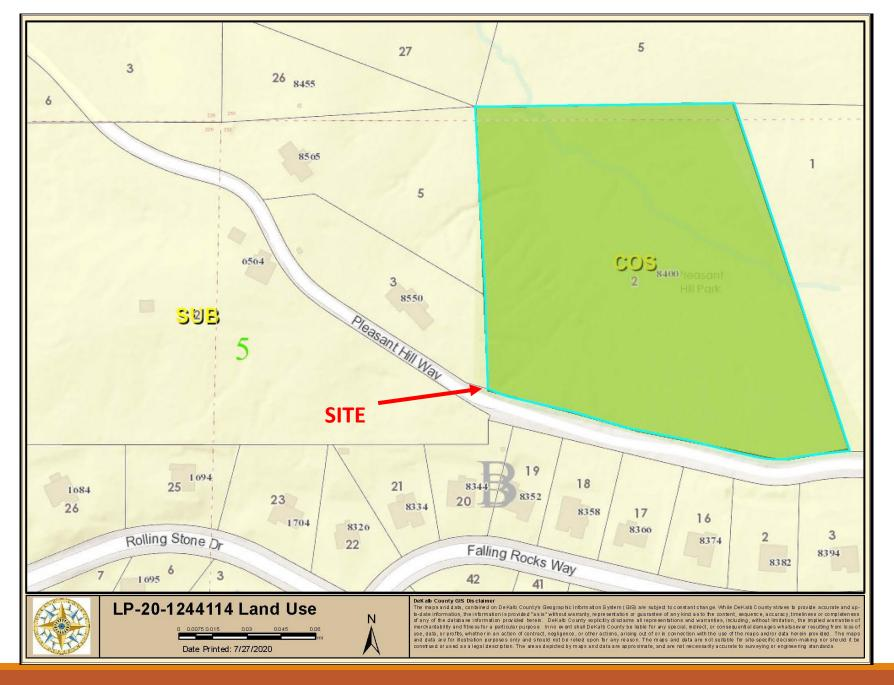
If the tool bar is not showing at the bottom of the Zoom window, place your cursor over the Zoom window so it appears and select the "Participants" icon.

A window listing other participants will appear, there is also a "Raise Hand" icon, click the icon to make it known to the Host that you would like to raise your hand.

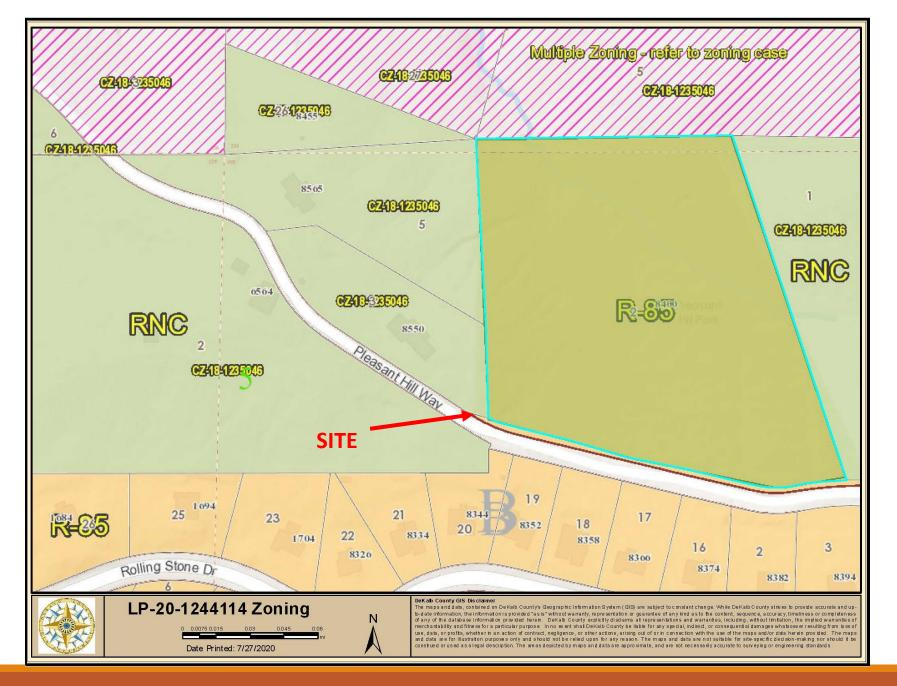
If you wish to lower your hand, click the "Lower Hand" icon that will have replaced the "Raise Hand" icon.

#### **Leave Meeting**

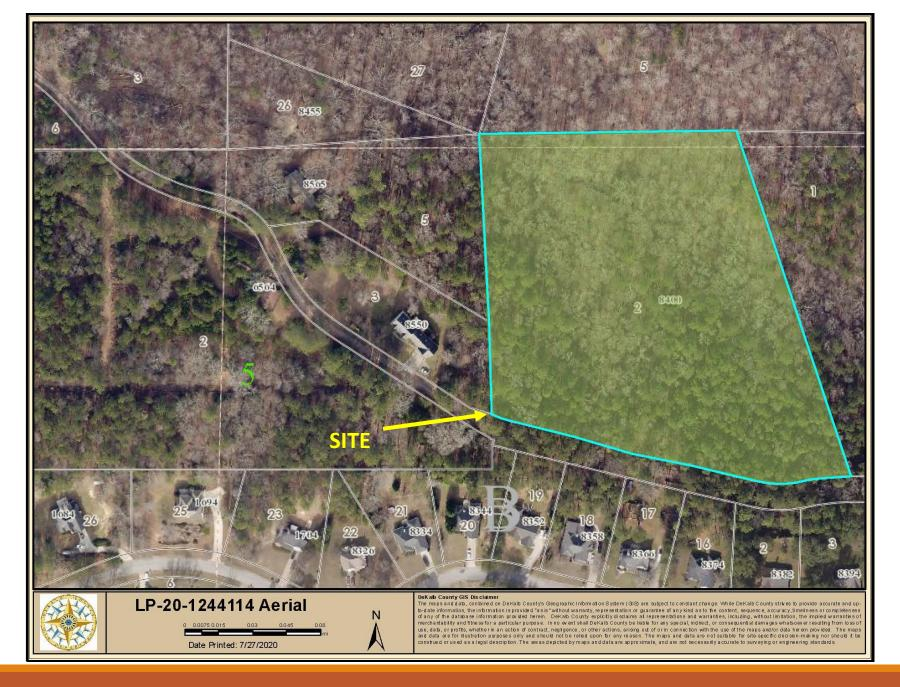
To leave a meeting from Zoom on your desktop, select "End Meeting" then "Leave Meeting."



N.5 LP-20-1244114 LAND USE MAP



N.5 LP-20-1244114 ZONING MAP



N.5 LP-20-1244114 AERIAL MAP

#### LEGAL DESCRIPTION TITLE EXCEPTIONS **NOTES** Old Republic National Title Insurance Company ALL, THAT TRACT OR PARCEL OF LAND LYING AND BEING IN LAND LOTS 228, 229, 252, 253, 257 AND 258 OF THE 1. THE UNDERGROUND UTILITIES SHOWN HAVE BEEN LOCATED FROM FIELD SURVEY INFORMATION AND EXISTING DRAWINGS. THIS SURVEYOR MAKES NO GUARANTEE THAT THE Commitment no. 2-37520(B) with an effective <sup>1</sup> DISTRICT DEKALB COUNTY, GEORGIA AND BEING MORE PARTICULARLY DESCRIBED AS FOLLOWS: UNDERGROUND UTILITIES SHOWN COMPRISE ALL SUCH UTILITIES IN THE AREA, EITHER IN SERVICE OR ABANDONED. THE SURVEYOR FURTHER DOES NOT WARRANT THAT THE date of April 9, 2019 at 5:00 p.m. was used UNDERGROUND UTILITIES SHOWN ARE IN THE EXACT LOCATION INDICATED ALTHOUGH HE DOES CERTIFY THAT THEY ARE LOCATED AS ACCURATELY AS POSSIBLE FROM in the preparation of this survey and the listed TO FIND THE TRUE POINT OF BEGINNING. COMMENCE FROM AN IRON PIN FOUND AT THE INTERSECTION OF THE INFORMATION SUPPLIED AND TO THE SURVEYOR'S BEST KNOWLEDGE ARE APPROXIMATELY AS SHOWN. THE SURVEYOR HAS NOT PHYSICALLY LOCATED THE UNDERGROUND exceptions are as follows: SOUTHWESTERLY RIGHT-OF-WAY LINE OF NORRIS LAKE DRIVE (60' R/W) WITH THE NORTHWESTERLY RIGHT-OF-WAY UTILITIES. LINE OF PLEASANT HILL ROAD (60' R/W); THENCE LEAVING SAID INTERSECTION AND FOLLOWING ALONG SAID Special Exceptions: RIGHT-OF-WAY LINE OF PLEASANT HILL ROAD THE FOLLOWING COURSES AND DISTANCES: SOUTH 43 DEGREES 28 2. I HAVE EXAMINED THE FEDERAL EMERGENCY MANAGEMENT AGENCY FLOOD INSURANCE RATE MAP FOR DEKALB COUNTY, GEORGIA AND INCORPORATED AREAS, COMMUNITY MINUTES 35 SECONDS WEST A DISTANCE OF 327.61 FEET TO AN IRON PIN FOUND: THENCE SOUTH 43 DEGREES 03 PANEL NUMBERS 13089C0181K, PANEL 181 OF 201, AND 13089C0118K, PANEL 118 OF 201 EFFECTIVE DATE DECEMBER 8, 2016 AND FOUND NO PORTION OF THE PROPERTY MINUTES 03 SECONDS WEST A DISTANCE OF 156.12 FEET TO A POINT AT THE INTERSECTION OF THE NORTHERN (d) Boundary Line Agreement by and between SHOWN HEREON TO FALL WITHIN A DESIGNATED FLOOD ZONE "AE" (AREAS OF 100 YEAR FLOOD). RIGHT-OF-WAY LINE OF PLEASANT HILL ROAD AND THE NORTHERN RIGHT-OF-WAY LINE OF PLEASANT HILL WAY Nationwide Holding Corporation and Jessie H. (50' R/W); THENCE LEAVING SAID RIGHT-OF-WAY LINE OF PLEASANT HILL ROAD AND FOLLOWING ALONG SAID Smith, individually, and as executor under the 3. THIS SITE IS TIED TO A GRID NORTH BASED ON GPS OBSERVATIONS AND WERE ADJUSTED BY PLANNERS AND ENGINEERS COLLABORATIVE IN MAY 2018. NORTH last will and testament of Mrs. Romie Tuck NORTHERLY RIGHT-OF-WAY LINE OF PLEASANT HILL WAY THE FOLLOWING COURSES AND DISTANCES: THENCE SOUTH AMERICAN DATUM OF 1983 (NAD83), NORTH AMERICAN VERTICAL DATUM OF 1988 (NAVD88), GEORGIA WEST ZONE STATE PLANE COORDINATES. 75 DEGREES 25 MINUTES 50 SECONDS WEST A DISTANCE OF 606.01 FEET TO A POINT; THENCE SOUTH 76 DEGREES Smith, dated November 28, 1973, filed for 4 MINUTES 34 SECONDS WEST A DISTANCE OF 447.46 FEET TO A POINT: THENCE SOUTH 83 DEGREES 33 MINUTES record January 7, 1974 at 4:03 p.m., recorded 41 SECONDS WEST A DISTANCE OF 121.33 FEET TO A POINT: THENCE SOUTH 87 DEGREES 59 MINUTES 32 SECONDS in Deed Book 3118, Page 310, Records of 4. THE TERM "CERTIFICATION" RELATING TO PROFESSIONAL ENGINEERING AND LAND SURVEYING SERVICES SHALL MEAN A SIGNED STATEMENT BASED UPON FACTS AND WEST A DISTANCE OF 215.09 FEET TO A POINT; THENCE SOUTH 79 DEGREES 49 MINUTES O SECONDS WEST A Dekalb County, Georgia. KNOWLEDGE KNOWN TO THE REGISTRANT AND IS NOT A GUARANTEE OR WARRANTY, EITHER EXPRESSED OR IMPLIED. DISTANCE OF 95.31 FEET TO A POINT; THENCE SOUTH 84 DEGREES 5 MINUTES 22 SECONDS WEST A DISTANCE OF 119.53 FEET TO A POINT; THENCE SOUTH 89 DEGREES 39 MINUTES 39 SECONDS WEST A DISTANCE OF 60.23 FEET Affects East Property Line as shown on survey. 5. NO ZONING INFORMATION PROVIDED FOR BUILDING SETBACKS. TO A POINT. THENCE NORTH 89 DEGREES 18 MINUTES 57 SECONDS WEST, A DISTANCE OF 67.15 FEET TO A POINT; ALONG A CURVE TURNING TO THE LEFT WITH AN ARC LENGTH OF 31.08 FEET, SAID CURVE HAVING A RADIUS OF 6. THERE IS NO EVIDENCE OF RECENT EARTH MOVING WORK, BUILDING CONSTRUCTION, OR BUILDING ADDITIONS OBSERVED IN THE PROCESS OF CONDUCTING THE FIELDWORK. (e) All those matters as disclosed by that 399.99 FEET, BEING SUBTENDED BY A CHORD BEARING OF SOUTH 88 DEGREES 27 MINUTES 29 SECONDS WEST, certain plat recorded in Plat Book 171, Page AND A CHORD LENGTH OF 31.07 FEET, TO A POINT, SAID POINT BEING THE TRUE POINT OF BEGINNING. 7. A COMPREHENSIVE FIELD REVIEW OF THE WETLANDS, INTERMITTENT STREAMS, PERENNIAL STREAMS AND OPEN WATERS WAS COMPLETE ON MAY 17, 2018 BY TUPELO 26, aforesaid records. ECOLOGICAL ASPECTS, INC. THENCE CONTINUING ALONG SAID NORTHERLY RIGHT-OF-WAY LINE OF PLEASANT HILL WAY THE FOLLOWING Affects a portion of the West Property Line as COURSES: A CURVE TURNING TO THE LEFT WITH AN ARC LENGTH OF 37.56 FEET, SAID CURVE HAVING A RADIUS OF 8. THIS SURVEY IS A RETRACEMENT OF EXISTING PROPERTY. shown on survey. 399.99 FEET, BEING SUBTENDED BY A CHORD BEARING OF SOUTH 83 DEGREES 32 MINUTES 31 SECONDS WEST, AND SITE MAP (NTS) A CHORD LENGTH OF 37.54 FEET, TO A POINT; THENCE WITH A REVERSE CURVE TURNING TO THE RIGHT WITH AN 9. PLEASANT HILL WAY HAS AN APPARENT 50 FOOT WIDE RIGHT OF WAY. THE RIGHT OF WAY FOR PLEASANT HILL WAY WAS ESTABLISHED BY A BEST FIT, CALCULATED ARC LENGTH OF 106.80 FEET, SAID CURVE HAVING A RADIUS OF 988.10 FEET, BEING SUBTENDED BY A CHORD CENTERLINE USING THE EXISTING ROAD LOCATION. BEARING OF SOUTH 83 DEGREES 56 MINUTES 54 SECONDS WEST, AND A CHORD LENGTH OF106.74 FEET, TO A POINT; THENCE WITH A COMPOUND CURVE TURNING TO THE RIGHT WITH AN ARC LENGTH OF 26.27 FEET, SAID CURVE HAVING A RADIUS OF 97.04 FEET, BEING SUBTENDED BY A CHORD BEARING OF NORTH 85 DEGREES 11 MINUTES 57 SECONDS WEST, AND A CHORD LENGTH OF 26.19 FEET, TO A POINT; THENCE NORTH 77 DEGREES 26 MINUTES 34 SECONDS WEST, A DISTANCE OF 37.19 FEET TO A POINT; THENCE NORTH 75 DEGREES 29 MINUTES 08 SECONDS WEST. A DISTANCE OF 66.16 FEET TO A POINT; ALONG A CURVE TURNING TO THE LEFT WITH AN ARC LENGTH OF 42.70 FEET, SAID CURVE HAVING A RADIUS OF 639.92 FEET, BEING SUBTENDED BY A CHORD BEARING OF NORTH 77 DEGREES 23 MINUTES 51 SECONDS WEST, AND A CHORD LENGTH OF 42.69 FEET, TO A POINT; THENCE NORTH 79 DEGREES 18 MINUTES 33 SECONDS WEST, A DISTANCE OF 94.85 FEET TO A POINT; THENCE NORTH 77 DEGREES 43 MINUTES 59 SECONDS WEST, A DISTANCE OF 54.01 FEET; THENCE ALONG A CURVE TURNING TO THE RIGHT WITH AN ARC LENGTH OF 51.67 FEET. SAID CURVE HAVING A RADIUS OF 339.03 FEET. BEING SUBTENDED BY A CHORD BEARING OF NORTH 73 DÉGREES 22 MINUTES 00 SECONDS WEST, AND A CHORD LENGTH OF 51.62 FEET, TO A POINT; THENCE WITH A REVERSE CURVE TURNING TO THE LEFT WITH AN ARC LENGTH OF D.R. HORTON CROWN LLC 131.45 FEET, SAID CURVE HAVING A RADIUS OF 675.56 FEET, BEING SUBTENDED BY A CHORD BEARING OF NORTH STREAM #6 TAX ID/ADDRESS 74 DEGREES 34 MINUTES 30 SECONDS WEST, AND A CHORD LENGTH OF 131.25 FEET, TO A POINT; THENCE WITH A (SEE NOTE #7) 16-253-02-005 1735 NORRIS LAKE DRIVE REVERSE CURVE TURNING TO THE RIGHT WITH AN ARC LENGTH OF 67.78 FEET, SAID CURVE HAVING A RADIUS OF DB.24398 PG.703 261.53 FEET, BEING SUBTENDED BY A CHORD BEARING OF NORTH 72 DEGREES 43 MINUTES 29 SECONDS WEST, AND DB.18918 PG.313 D.R. HORTON CROWN LLC A CHORD LENGTH OF 67.59 FEET, TO AN IRON PIN FOUND; THENCE LEAVING SAID NORTHERLY RIGHT-OF-WAY LINE TAX ID/ADDRESS OF PLEASANT HILL WAY NORTH 01 DEGREES 56 MINUTES 30 SECONDS WEST, A DISTANCE OF 251.82 FEET TO AN 16-253-02-027 IRON PIN SET; THENCE NORTH 03 DEGREES 17 MINUTES 54 SECONDS WEST, A DISTANCE OF 291.25 FEET TO AN 8581 PLEASANT HILL WAY IRON PIN FOUND; THENCE NORTH 89 DEGREES 11 MINUTES 19 SECONDS EAST, A DISTANCE OF 500.16 FEET TO AN DB.24398 PG.703 IRON PIN FOUND; THENCE SOUTH 18 DEGREES 27 MINUTES 10 SECONDS EAST, A DISTANCE OF 705.31 FEET TO A DB.18918 PG.330 POINT FOUND ON THE NORTHERLY RIGHT-OF-WAY LINE OF PLEASANT HILL WAY, WHICH IS THE TRUE POINT OF TRACT TWO D.R. HORTON CROWN LLC PROPERTY LINE FOR BEGINNING. TAX ID/ADDRESS CORRECTIVE QUITCLAIM 16-253-02-026 DB 27814 PG 203 CAROLYN CĹARK DUTTON 8455 NORRIS LAKE DRIVE SAID TRACT CONTAINING 8.548 ACRES, MORE OR LESS. TAX ID 16-253-2-6 DB.24398 PG.703 DB.18918 PG.330 APPROXIMATE LAND LOT LINE N89° 11' 19"E IPF /8 OTP APPROXIMATE LAND LOT LINE APPROXIMATE LAND LOT LINE PF /NOTCH ON TOP OF ROCK 500.16 DEED TOTAL-560'± PROPERTY LINE FOR CORRECTIVE QUITCLAIM IPF /4 RBC DB 27814 PG 203 D.R. HORTON CROWN LLC TAX ID/ADDRESS 16-252-02-001 8682 PLEASANT HILL ROAD D.R. HORTON CROWN LLC BOUNDARY LINE AGREEMENT DB.24398 PG.703 TAX ID/ADDRESS CORRECTIVE QUITCLAIM DB 3118 PG 310 DB.18918 PG.311 16-252-02-005 DB 27814 PG 203 8565 PLEASANT HILL WAY DB.24398 PG.703 DB.18918 PG.330 TRACT THREE TRACT8.548 ACRES DEKALB COUNTY PLEASANT HILL PARK TAX ID 16-252-2-2 TURN-AROUND LEGEND DB.4091 PG.269 DB.4309 PG.141 D.R. HORTON CROWN LLC DB.4342 PG.248 TAX ID/ADDRESS 'NO BUILDINGS EXIST' IRON PIN FOUND (#4 Re-Rod unless noted otherwise) 16-252-02-003 IRON PIN SET (#4 Re-Rod unless noted otherwise) 8550 PLEASANT HILL WAY DB.24398 PG.703 IRON PIN WITH CAP FOUND DB.18918 PG.293 OPEN TOP PIPE FOUND IPF /4 RB PROPERTY LINE $\bigcirc$ CTP CRIMP TOP PIPE FOUND PB 171 PG 26 PLEASANT HILL WAY IPF /8 AXLE DIST DEED TOTAL SOLL DEED S84° 05' 22"W ANGLE IRON 119.53 PK NAIL FOUND D.R. HORTON CROWN LLC **APPARENT** TAX ID 16-252-5-15 PK NAIL SET S79° 49' 00"W OF R/W DB.24398 PG.703 CONCRETE MONUMENT FOUND RIGHT OF WAY MONUMENT FOUND UTILITY POLE (CARRIES MULTIPLE UTILITIES) POWER POLE (WOOD) · IPF 4 RB ARC=67.78 SERVICE POLE W/ LIGHT TERRY Á. JOSEPH RAD=261.53 POWER POLE W/ GUY WIRE TAX ID 16-252-5-34 ABBRE VIA TIONS CHORD=67.59 PB.96 PG.19 OVERHEAD POWER / TELEPHONE LINE \_S89° 39' 39"W N72° 43' 29"W SUPERANNUATION PEREZ RONDEROS PAVEMEN ELECTRIC METER ARC=131.45 ARC=51.67 60.23 TAX ID 16-252-5-33 APPROX. APPROXIMA TE ARC=42.70 RAD = 339.03RAD=675.56 N89° 18' 57"W WATER VALVE RAD=639.92 BENCH MARK CHORD=51.62 CHORD=131.25 67.15 FIRE HYDRANT CHORD = 42.69CURB & GUTTER N73° 22' 00"W N74° 34' 30"W ARC=31.08 N77° 23' 51"W WATER METER CORRUGATED METAL PIPE RAD=399.99 N75° 29' 08"W \_CHORD=31.07 CENTERLINE GAS METER ALBERT R. KING 66.16 The field data upon which this map or plat is based has a closure S88° 27' 29"W DEED BOOK N79° 18′ 33″W\_ STORM SEWER LINE TAX ID 16-252-5-32 precision of one foot in 44,619 feet N77° 26′ 34"W\_ ARC=37.56 DUCTILE IRON PIPE SINGLE WING CATCH BASIN and an angular error of 00°00'01" per angle point 37.19 RAD=399.99 ARC=26.27 DIRECTION To D.R. HORTON, INC. AND OLD REPUBLIC NATIONAL TITLE INSURANCE COMPANY: DOUBLE WING CATCH BASIN and was adjusted using the compass adjustment rule. -CHORD=37.54 RAD=97.04 INVERT CURB INLET S83° 32′ 31″W CHORD=26.19 This is to certify that this map or plat and the survey on which it is based POINT OF BEGINNING This map or plat has been calculated for closure and is found to DROP INLET N85° 11' 57"W were made in accordance with the 2016 Minimum Standard Detail Requirements be accurate to within one foot in 251,466 feet. JUNCTION BOX RAD=988.10 SINGLE WING CATCH BASIN for ALTA/NSPS Land Title Surveys, jointly established and adopted by ALTA and NSPS, and includes Items 1-4, 8, 9, 13, and 16 of Table A thereof. The field SANITARY SEWER LINE CHORD=106.74 DOUBLE WING CATCH BASIN EQUIPMENT USED: S83° 56' 54"W $\mathbb{C}$ SANITARY SEWER CLEANOUT PLAT BOOK work was completed on: MAY 18, 2018 SANITARY SEWER MANHOLE NOW OR FORMALLY ANGULAR: TOPCON TOTAL STATION



LINEAR: TOPCON TOTAL STATION

"WE PROVIDE SOLUTIONS" ■ SITE PLANNING ■ LANDSCAPE ARCHITECTURE ■CIVIL ENGINEERING ■ LAND SURVEYING RESEARCH COURT PEACHTREE CORNERS, GEORGIA 30092 (770)451-2741 ■ WWW.PECATL.COM C.O.A.-LSF000004

5			
4			
3			
2	04/17/20	REMOVE GAP AREA	MN
1	08/26/19	REVISE LAND LOT LINE AND ADJOINERS	MN
REV	DATE	DESCRIPTION	BY

LAND LOT(S) 252 & 253 DISTRICT 16th

Know what's below.

Call before you dig.

Date of Map or Plat: APRIL 26, 2019, LAST REVISED APRIL 17, 2020

D.R. HORTON, INC. AND OLD REPUBLIC NATIONAL TITLE INSURANCE COMPANY

DEKALB COUNTY

DRAWN BY: MN CHECKED BY: JHN FILE NO.: 16309.00 DATE: 04/26/2019 **SCALE:** 1"=100'

REINFORCED CONCRETE PIPE

LIGHT POLE

LAMP POST

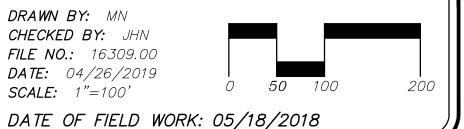
MAILBOX

TELEPHONE BOX

MONITORING WELL

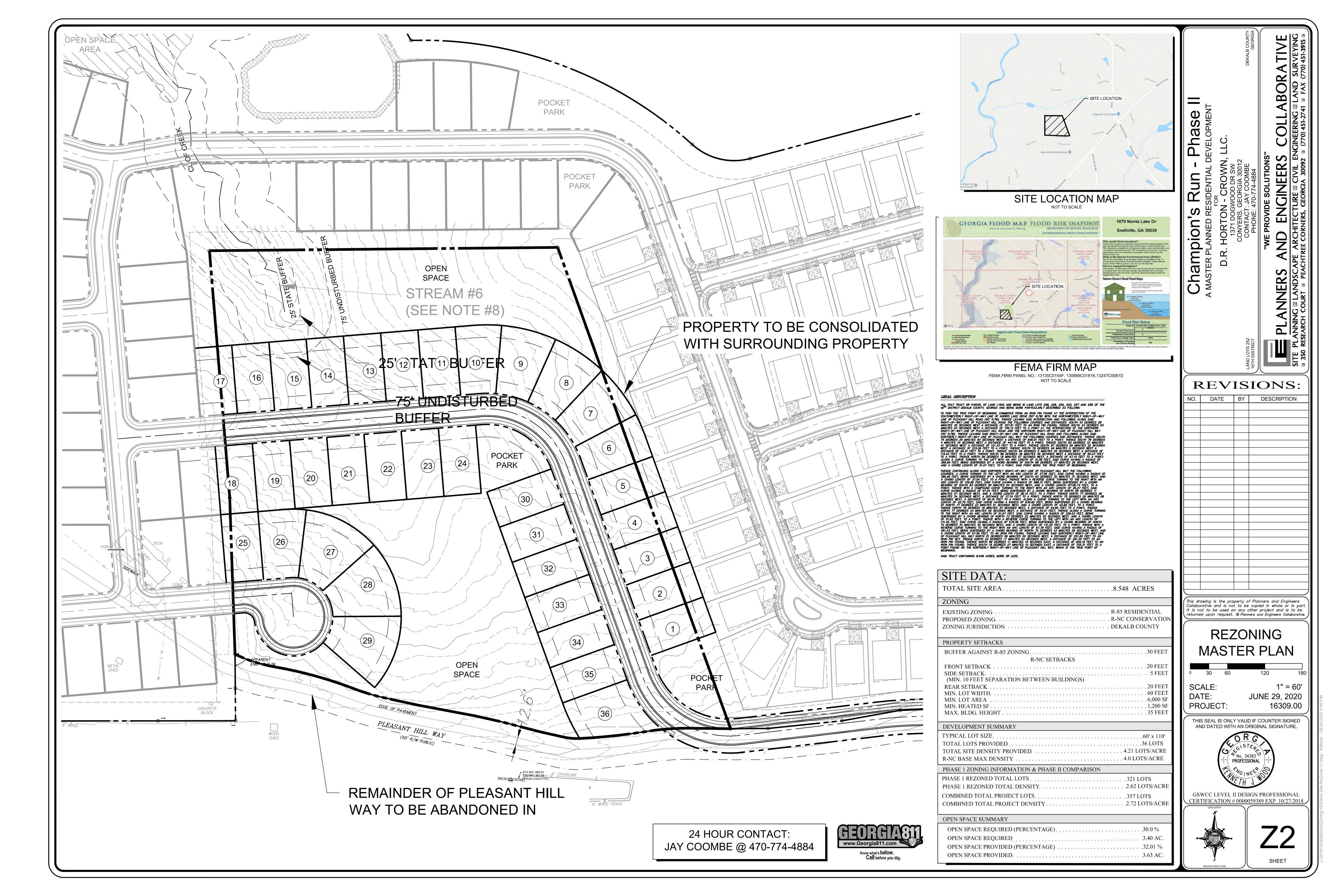
TELEPHONE MANHOLE

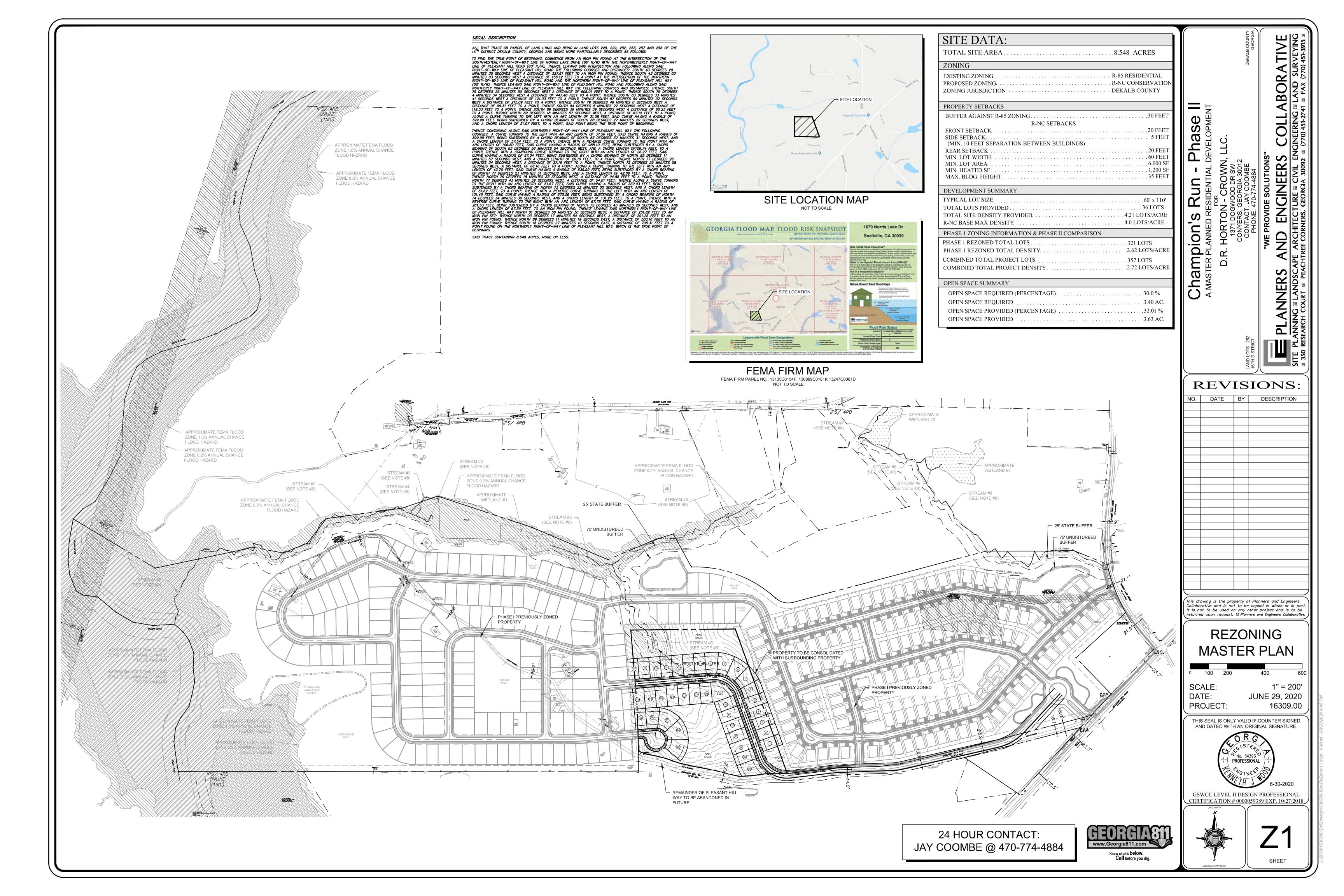
FIBER OPTIC MARKER



ALTA/NSPS LAND TITLE SURVEY

FOR REVIEW 4-16-20

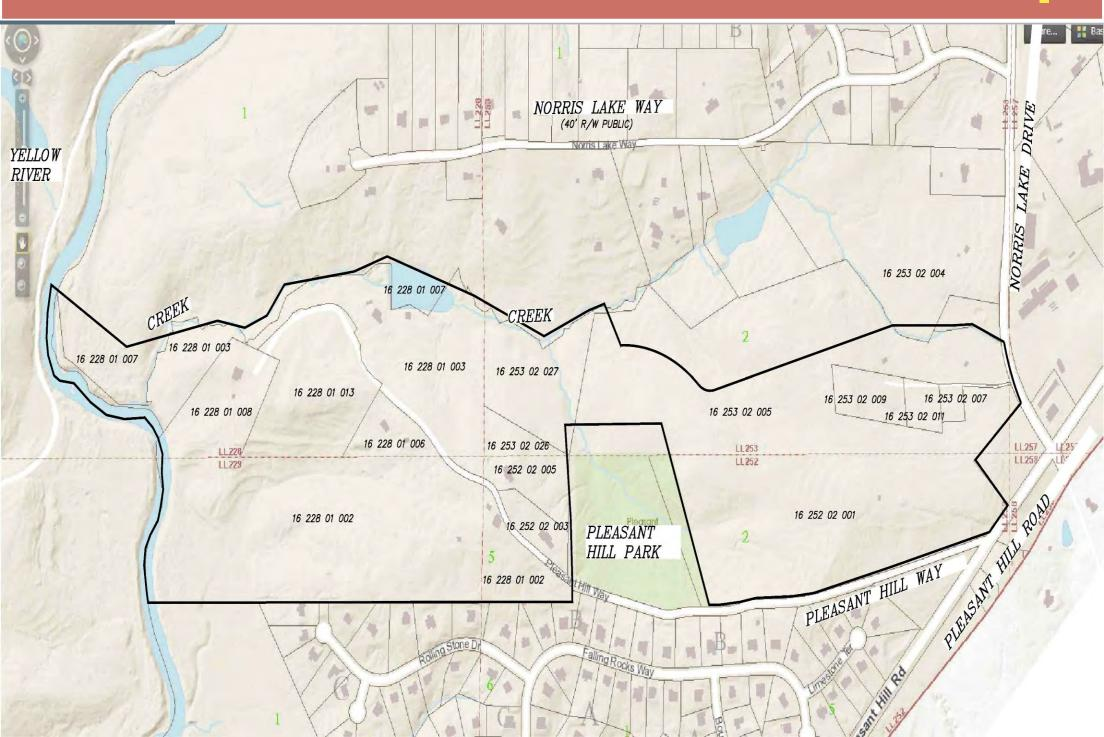














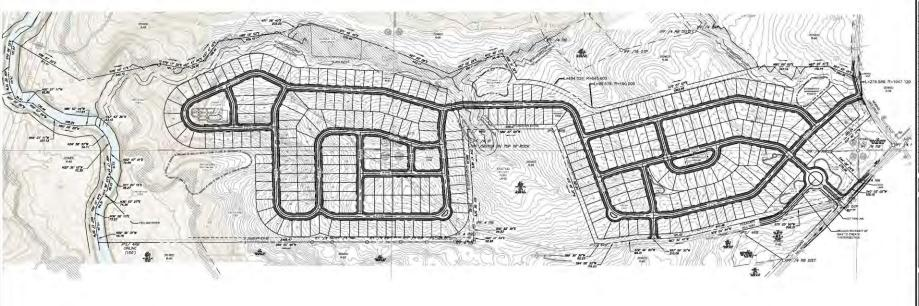
SITE LOCATION MAP



FEMA FIRM MAP

SITE DATA:	
TOTAL SITE AREA	122,77 ACRES
ZONING	
EXISTING ZONING PROPOSED ZONING ZONING JURISDICTION	
PROPERTY SETBACKS	
BUFFER AGAINST R-43 ZONING. PRONE SICHACK R-NC SUIDBAC SIDES SICHACK JMIN. 10 FEET SEPARATION BETWEEN BUILD REAR SEFBACK MIN. LOT WIDTH. MIN. LETT AREA. MIN. HEAT AREA. MIN. HEAT EBO SP. MANY BUDD WEGHT	KS 20 PEFT 5 PEF
DEVELOPMENT SUMMARY	
TYPICAL LOT SIZE TOTAL LOTS PROVIDED	

TOTAL LOTS PROVIDED	
DUTAL SEEL DENSITY PROVIDED	
R-NC BASE MAX DENSITY	
OPEN SPACE SUMMARY	
TOTAL SITE AREA	122.77
UNRUIDABLE AREA	
NICE STEE AREA	
OPEN SPACE REQUIRED (PERC	'ENTAGE)
OPEN SPACE REQUIRED	23,79
OPEN SPACE PROVIDED (PERC	
OPEN SPACE PROVIDED.	
94 or	ROYDED DOES NOT INCLUDE STREAM BLEFFR



24 HOUR CONTACT: JAY COOMBE @ 470-774-4884





