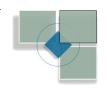


#### Michael Thurmond Chief Executive Officer

#### **DeKalb County Department of Planning & Sustainability**

## 330 Ponce De Leon Avenue, Suite 500 Decatur, GA 30030

(404) 371-2155 / plandev@dekalbcountyga.gov



Planning Commission Hearing Date: March 2, 2021
Board of Commissioners Hearing Date: March 25, 2021

#### **STAFF ANALYSIS**

Case No.: TA-21-1244539 Agenda #: N-1

Location/ Unincorporated Area of DeKalb County County Wide

Address:

Parcel ID: County Wide

**Request:** Application of Director of Planning & Sustainability to adopt a 5-year Update to the

DeKalb County 2035 Comprehensive Plan, as required by the Rules of the Georgia Department of Community Affairs, Chapter 110-12-1, Minimum Standards and

Procedures for Local Comprehensive Planning and established by the Georgia Planning Act of 1989. The properties are located within the areas of unincorporated DeKalb County.

This text amendment is County-wide

**Property Owner:** County Wide

**Applicant/Agent:** Director of Planning & Sustainability

Acreage: County Wide



## THE PLANNING TEAM



Brian Brewer Senior Planner



Cedric Hudson
Planning Manager



Jae Bell Planner Technician



Laurel Corrao Planner



Larry Washington
Senior Planner

## LONG RANGE DIVISION



## GROUND RULES WHAT THE PLAN <u>IS</u> ,AND WHAT IT'S <u>NOT</u>



Blueprint. The comprehensive plan provides a "blueprint" for the growth and development of the County. It sets fourth the manner in which the County will accommodate development or redevelopment, while preserving stable single-family neighborhoods, environmental and historic resources, and open space.

**Foundation.** The plan forms the foundation for building regulations, including the zoning code and land development code.

**Decisions.** The plan provides a logical and rational basis for making land use decisions.

**Strategies.** It provides policies and strategies to create a more desirable and sustainable future.

Public Process. Preparation and implementation of the plan requires the support of elected officials (Board of Commissioners), appointed officials (Planning Commission, Community Councils), citizens, and county departments.

**State Mandate.** Required updates from the GA Department of Community Affairs every 5 and 10 years.



IT'S IMPORTANT TO KNOW WHAT THE COMPREHENSIVE PLAN IS NOT:

- •Regulatory. The plan is a policy document, not a zoning code. Its provisions are general and do not impact on specific properties.
- •Land Development. The plan does not determine specific land development standards public or private. It provides a framework for future growth based on population projections, current patterns, and development trends.
- •Catch-all. The comprehensive plan is not a prescriptive or implementation document for all County issues.
- Quick Solution. It is not a short-term solution, but a long-range plan with a 20-year horizon.



## TODAY'S AGENDA

01



DISCUSS WHAT'S BEING UPDATED

02



TIMELINE

03



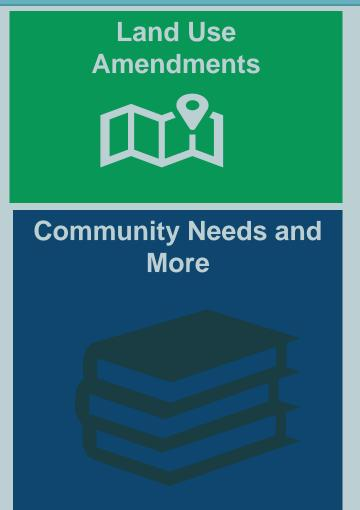
**NEXT STEPS** 

5-YEAR COMPREHENSIVE PLAN

## What's Being Updated in the Comprehensive Plan











## Demographics





The County is coordination with ARC on job housing balance and all forecasting. Due to Covid-19 2021 data will not be release until July 2021. The data is being supplemented by 2020 ERSI data:

#### Demographic Updates:

- 1. Population
- 2. Median Household Income
- 3. Education
- 4. Housing
- 5. Employment
- 6. Age Distribution





## Natural & Historic Resources



#### Includes areas such as:

- Stone Mountain Park, Arabia Mountain Heritage Area and Soapstone Ridge.
- Historic markers and locations are listed.
- No substantive changes to this section.
- Only new formatting.



### Intergovernmental Coordination





#### Projected Updates

- Document Format
- New City of Stonecrest
- Population of Cities



## County and Local Plans Updates





### Staff Updates

- Add Memorial Drive Revitalization Plan
- Add I-20 East MARTA Transit Oriented Development Plan
- Add updated Consolidate Plan
- Parks and Recreation Master Plan
- Strategic Economic Development Plan (pending)



## Issues and Opportunities





The purpose of this section is to gain input from citizens on what they would like to see improved in the county. Input required by the public to update the following areas:

- 1. Intergovernmental Coordination
- 2. Historic and Natural Resources
- 3. Land Use / Sense of Place
- 4. Population and Housing
- 5. Economic Development
- 6. Broadband



## **Community Goals**





This section of the plan provides the policy for the Issues and Opportunities. There are no updates planned for this section. If there is an existing plan, we can summarize and provide a link to the main document.

- 1. Natural and Historic Resources
- 2. Economic Development
- 3. Housing
- 4. Transportation
- 5. Land Use
- 6. Broadband







### Report of Accomplishments





This requires every department in the county to report back on their community work program from the past 5years.

- Planning Department- Update the SDS to include the City of Tucker and Stonecrest
- Police Department- purchase enhance 911 software
- Park & Recreation- Implement a capital improvements plan for new facilities and existing parks



### Community Work Program





DeKalb County Departments are required to develop a list of projects they intend on completing within the next 5 year.

#### Example

- Planning Department -2050 Unified Plan 2021
- Community Development- Construction of new Tobie Grant Recreation Center; 2022
- Police -The building of the new East Precinct 2026





### New DCA Requirement Broadband



#### Update

- Issues and Opportunities
- Community Goals (policies)
- Community Work Program (CWP)



### Maintenance





Planning staff has created a schedule that logs suggested amendments to the plan. It began after adoption of the 2035 Comp Plan and extends to the present day. These updates are summarized in the following categories:

- Scriveners
- Land Use (OP and HC)
- Intergovernmental (revise population & add Stonecrest)
- Broadband (New Plan Element)





## Land Use

5-Year Update **\(\(\)** 2035 Comprehensive Plan

Character Area Land Use

**Apartments** 

**Primary Uses** 

Townhomes / Condominiums /

Retail and Commercial / Office

Civic / Entertainment & Cultural /

Permitted Zoning

OI, OIT, HR-1, HR-Plan.

3, MU-4, MU-5, Kensington LCI

MU-1, MU-2, MU-

3, MU-4, MU-5,

OI, HR-1, HR-2,

Small Area Plans (SAP)

MR-2, MR-1, C-1, Memorial Drive Revitalization

MU-1, MU-2, MU- Memorial Drive Revitalization

MR-1, MR-2, C-1, Emory Village LCI / N. Druid

MU-1, MU-2, MU- Memorial Drive Revitalization

3, MR-1, MR-2, C-Plan / Portion of N. Druid Hills

MU-1, MU-2, MU- Memorial Drive Revitalization

1, OI, NS, NSRSM. LCI (Mason Mill Node).

3, MR-1, MR-2, C-Plan / Covington and

1, OI, OD, RSM Belvedere MALP

Plan / Candler Road LCI /

Hills LCI / Wesley Chapel LCI

/ Medline LCI / Panola MALP

The process of regulating the use of land in an effort to promote more desirable social and environmental outcomes as well as a more efficient use of resources.

#### **Updates**

- TOD Overview added Office Professional (revisited)
- Removal of HC from Summary Table for consistency
- **Updated FLUM and FDM**
- Amends from 2017 to 2020
- New look / formatting changes
- Additional SAPs: Memorial Drive Revitalization Plan, Briarcliff & Clairmont Road, and N Druid Hills LCI Update



#### Over 60 Regional Center No Max Parks & Recreation

Town Center

Neighborhood.

Center

Commercial

Redevelopment

Health Care / Institutional/Technology 2, HR-3 Centers: Townhomes / Condominiums /

Density

MADX

(dv/ac)

Apartments: Retail and Commercial / Office Up to 60 Civic / Entertainment & Cultural / Parks & Recreation Health Care / Institutional/Technology RSM Centers:

Townhomes / Condominiums / Apartments: Up to 24 Retail and Commercial / Office Civic / Parks & Regregation / Institutional

Apartments:

Institutional.

Apartments:

Institutional

Reinted

Corridor Apartments: Traditional Neighborhood

Highway Corridor Suburbani

Mixed Use / Institutional Traditional Single-Family Homes / Assisted Living. Neighborhood Retail / Schools /

Townhomes / Condominiums /

Neighborhood Retail / Schools /

Assisted Living Facilities / Parks an:

Libraries / Institutional

Townhomes / Condominiums /

Retail and Commercial / Office

Commercial and Retail / Mixed U: Single-Family Detached / Townho

#### PSAA. Summary Table Updates:

NS, RE, RLG.

MU-1, MU-2, MR-

1, C-1, Ol. NS. None

- Add Office Professional
- Add Memorial Drive to SAPs
- QA/QC Permitted Zoning and Uses

#### Health Care / Civic Low Density Single-Family Detatched

Agricultural Related / Cultural and

None



## Proposed Urban Activity Center



Character Area/Land Use	Density Max (du/ac)	Primary Uses	Permitted Zoning	Small Area Plans(SAP)
Urban Center	65 to 100	Townhomes, Condominiums, Apartments, Retail and Commercial, Office, Parks and Recreational, Institutional, Civic, Entertainment & Cultural, Health Care and Technology Centers	MU-5, MU-4, MU- 3,MU-2, MR-1, MR- 2, C-1, OI, HR-1, HR- 2, HR-3	BriarcliffClair mont SmallArea Plan

- ■The proposed Urban Center Activity Center
- The intent of the Urban Activity Center is to promote the concentration of regional serving activities to a centralized location that allow for a variety of uses while reducing automobile travel, promoting walkability and increased transit usage.
- ■The proposed density for areas of this type allows 70 to 95 dwelling units per acre, with a preferable minimum of 8 stories.



Urban Center
Proposed Land Use Amendment to the
2035 DeKalb County Plan



# Proposed Briarcliff Road-Clairmont Road Small Area Plan



Character Area/Land Use	DensityM ax (du/ac)	Primary Uses	Permitted Zoning	Small Area Plans(SAP)	
Urban Activity Center	65 to 100	Townhomes, Condominiums, Apartments,Retail and Commercial, Office, Parks andRecreational, Institutional, Civic,Entertainment & Cultural, Health Care and Technology Centers	MU-5, MU-4, MU- 3,MU-2, MR-1, MR- 2, C-1, OI, HR-1, HR- 2, HR-3	Briarcliff Road and Clairmont Road Small Area Plan	

- ■The proposed Urban Center Activity Center
- The intent of the Urban Activity Center is to promote the concentration of regional serving activities to a centralized location that allow for a variety of uses while reducing automobile travel, promoting walkability and increased transit usage.
- ■The proposed density for areas of this type allows 70 to 95 dwelling units per acre, with a preferable minimum of 8 stories.



(Briarcliff Road –Clairmont Road Proposed Land Use Map & Text Amendment Update to the 2035 DeKalb County Plan



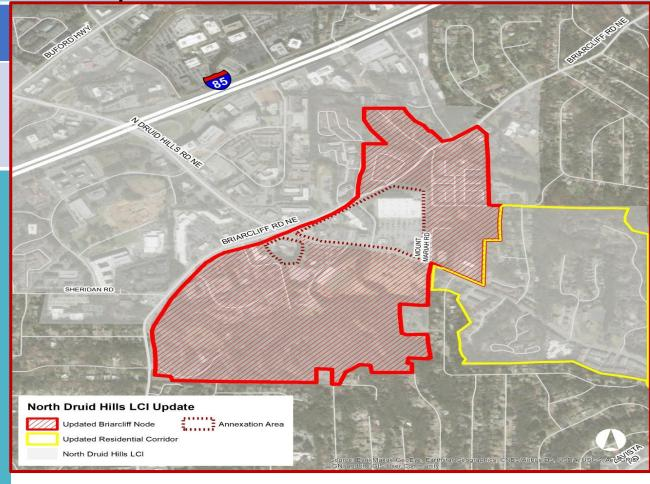
## Proposed NORTH DRUID HILL SMALL AREA PLAN



Briarcliff Node Update

Character Area/Land Use	Density Max (du/ac)	Primary Uses	Permitted Zoning	Small Area Plans(SAP)	
Town Center	60 du/ac	Townhomes, Condominiums, Apartments,Retail and Commercial, Office, Parks andRecreational, Institutional, Civic,Entertainment & Cultural, Health Care and Technology Centers	MU-5, MU-4, MU- 3,MU-2, MR-1, MR- 2, C-1, OI, HR-1, HR- 2, HR-3	NDH -Briarcliff Node Small Area Plan	
TI					

- The proposed NDH SAP Briarcliff Node (TC) Activity Center
- The intent of the Urban Activity Center is to promote the concentration of regional serving activities to a centralized location that allow for a variety of uses while reducing automobile travel, promoting walkability and increased transit usage.
- ■The proposed density for areas of this type allows 60 dwelling units per acre, with a preferable 5 stories max.



North Druid Hill (Briarcliff Node )
Proposed Land Use Map & Text Amendment
Update to the 2035 DeKalb County Plan

## Public Engagement

**BASIC REQUIREMENTS** 

DEPARTMENT OF COMMUNITY AFFAIRS
PUBLIC OUTREACH

(1) STEERING COMMITTEE MEETING

(1) PUBLIC MEETING

**EXCEEDING REQUIREMENTS** 

DEKALB COUNTY DEPARTMENT OF PLANNING & SUSTAINABILITY EFFORTS

STEERING COMMITTEE MEETINGS (2)

PUBLIC MEETINGS (2)

**SURVEYS** 

**PROJECT WEBSITE** 

PUBLIC HEARING - FULL CYCLE



KEEPING YOU ENGAGED!





### **Project Timeline** 2021 Comprehensive Plan 5-Year Update



Project Planning
DCA Meeting
Plan Edits
CWP/ROA
Maintenance Schedule
Data & Analytics



Steering Committee
Formation and
Meeting
Public Meeting

Project Website

Complete Doc Draft



Steering Committee Meeting #2 Public Meeting #2 Finalize Plan for DCA Review



Submit Plan to DCA
DCA Review
Plan Edits
Public Hearing Process



October 29, 2021 is due date for verification by DCA

Jan-Aug 2020 Aug-Sep 2020 Oct – Dec 2020 Jan – Aug 2021 Sep – Oct 2021

#### Plan Development

Beginning stage of preparing the document for updates. Process is guided by DCA Requirements and the Maintenance Schedule.

#### Public Engagement and Final Plan

Includes involvement of a steering committee and DeKalb citizens. The input will be vital to updating the Issues and Opportunities of the plan development. A project website has been developed as a resource. Due to COVID-19, all meetings will be virtual.

#### DCA Verification and Adoption

Involves the process of DCA review, BOC adoption of the plan, and DCA verification of the plan. Mandatory 60-day review period from DCA. QLG status may be suspended if the County fails to meet requirements by 10/29/21.

5 YEAR COMPREHENSIVE PLAN UPDATE

# Thank you for participation