

Michael Thurmond Chief Executive Officer

DeKalb County Department of Planning & Sustainability

330 Ponce De Leon Avenue, Suite 500 Decatur, GA 30030

(404) 371-2155 / plandev@dekalbcountyga.gov



Planning Commission Hearing Date: May 4, 2021 Board of Commissioners Hearing Date: May 27, 2021

STAFF ANALYSIS

Case No.: Z-21-1244644 Agenda #: N1

Location/ West side of Lawrenceville Highway, opposite Commission District: 4 **Address:** Robinwood Road at 2382 Lawrenceville Super District: 6

Highway in Decatur, Georgia.

Parcel ID: 18 116 01 031

Request: To rezone property from O-I (Office-Institutional) to MR-2 (Medium Density

Residential-2) to construct single-family attached townhomes

Property Owner: Haiden Ali Sultan

Applicant/Agent: Michael Gamble

Acreage: .81

Existing Land Use: Vacant Land and Tennis Courts.

Surrounding Properties: Townhomes and condominiums (Norgate Manor) to the north and west; a child

day care center (God Chosen Development Center) and personal care home establishment (Safe Haven for All) to the south; and professional and medical

offices to the east across Lawrenceville Highway.

Adjacent Zoning: North: MR-2 South: O-I East: NS & O-I West: MR-2

Comprehensive Plan: Commercial Redevelopment Corridor (CRC) Consistent

X Inconsistent

Proposed Density: 11.1 units per acre Existing Density: NA

Proposed Units/Square Ft.: 9 single-family attached Existing Units/Square Feet: Vacant land and

townhomes tennis courts

Proposed Lot Coverage: N/A Existing Lot Coverage: N/A

Staff Recommendation: APPROVAL WITH CONDITIONS

ZONING HISTORY

The subject property has been zoned O-I (Office-Institutional) since the initial adoption of the *DeKalb County Zoning Ordinance* in 1956. A Special Land Use Permit (SLUP) was approved by the Board of Commissioners in 2007 to allow a four-story high-rise apartment development per case SLUP-07-13565.

PROJECT ANALYSIS

The subject property comprises .81 acres on the west side of Lawrenceville Highway, opposite Robinwood Road in Decatur, Georgia. The site contains a vacant land and tennis courts. The site slopes downward moderately from Lawrenceville Highway, and then the topography is flat. The site currently has an abundance of mature trees along the north and west perimeter.

The applicant's concept plan provides for nine three-story, single-family, attached townhomes on .81 acres of land at a density of 11.1 units per acre, which complies with the maximum density requirements of MR-2 (12- 24 units per acre). The development will operate in a condominium form of ownership; the proposed townhomes will not be subdivided into feesimple lots. The plan provides more open space than is required by the *Zoning Ordinance* (i.e. 50% provided and 15% required) and proposes an abundance of internal sidewalks to connect all of the proposed units to a landscaped public sidewalk along Lawrenceville Highway. The rezoning request appears to be consistent with the policies and strategies of the Commercial Redevelopment Corridor (CRC) Character Area including the following: "focus development on parcels that abut or have access to the designated Commercial Redevelopment Corridor" and "create pedestrian scale communities that focus on the relationship between the street, buildings, streetscape improvements and people" (CRC Policy #18 & #4). The three-story townhomes are consistent with the MR-2 zoning, townhome land uses, and three-story building heights to the north and west.

The property has frontage along Lawrenceville Highway, a four-lane major arterial road with curb and gutter and sidewalks. The proposed townhomes will access Lawrenceville Highway with one shared driveway access on the south portion of the property via a new private drive. The Transportation Department indicates that the existing curb cut must be modified to come in at a 90-degree angle to Lawrenceville Highway. Sidewalks are proposed along the perimeter of the development to separate the pedestrian from the automobile traffic. However, the plan does not comply with the requirement to have a 5 foot landscape strip and five foot sidewalk along one side of the private drive. Based on the applicant's submitted conceptual elevations, the townhomes will be located within a three-story building with stucco and fiber-cementitious siding, with a deck on top of the roof.

Surrounding uses include townhomes and condominiums (Norgate Manor) to the north and west; a child day care center (God Chosen Development Center) and personal care home establishment (Safe Haven for All) to the south; and professional and medical offices to the east across Lawrenceville Highway.

<u>Supplemental Requirements:</u> There are no supplemental regulations in the zoning ordinance for single-family attached townhomes.

4/23/2021 Prepared By: JLR Page 2 Z-20-1243972/D4

Compliance with District Standards:

STANDARD	MR-2 REQUIREMENT	EXISTING/PROPOSED	COMPLIANCE
MAX DENSITY	12-18 units per acre	11.1 units per acre	Yes
LOT WIDTH	NA—these are not fee simple lots	NA	NA
LOT AREA	NA—these are not fee simple lots	NA	NA
MAX. LOT COVERAGE	85%	59%	Yes
FRONT SETBACK	Min 10 ft from Lawrenceville Hwy Max. 20 ft from Lawrenceville Hwy	20 feet from Lawrenceville Highway	Yes
	0 feet for all other streets.		
REAR SETBACK	20 ft. for individual lots	20 ft	Yes
SIDE SETBACK	0 ft	30 ft.	Yes

4/23/2021 Prepared By: JLR Page 3 Z-20-1243972/D4

BUILDING MATERIALS	All building facades facing a public	Conceptual Elevations show	/Yes
	street shall consist of at least 80% brick, stone, glass, decorative	combination of stucco and fiber cementious siding.	
	concrete, fiber cement siding, or hard	inder contentions stamp.	
	coat stucco, or combination thereof.		
	Façades facing a street shall provide	Conceptual elevations	Undetermined. Non-
	doors, porches, balconies, or windows		compliance will
	in the following ratios: a. A minimum of sixty (60) percent of front façade;	compliance; but Plan does not verify if minimum ratios	necessitate variances.
	and b. A minimum of thirty (30)	are being complied with.	
	percent of side and rear building		
	façades.		
	All front façades shall provide a	Information not provided.	Undetermined. Non-
	minimum of three (3) of the design features per Section 5.7.6.1.2 for each		compliance will necessitate variances.
	residential unit to provide for		necessitate variances.
	variation and offsets in the building		
	Front façades should be varied to	Conceptual Elevations	Undetermined. Non-
	avoid long, flat building fronts so that	appear to show the entire	compliance will
	no more than twenty (20) percent of the front façades of the units in the	building having the same front facades.	necessitate variances.
	same building are substantially the		
	same, unless designed as brick row		
	houses.		
GARAGES	Garages for dwelling units shall not	Proposed garages do not Y	es
	face public streets, and shall be accessed by alleys or private drives.	face a public street; they all face a private drive.	
	Garages that face private drives must	-	es
	comply with subsection 5.7.6(C)(5) for pedestrian and vehicle separation	access to the front of the	
	plan.	units provide separation	
		from the private drive	
		garage access shown on Plan.	
	Garage entrances shall be set back		es
	between three (3) and ten (10) feet from adjacent streets and sidewalks.	access a public or private street but instead access	
		a private drive.	
		<u> </u>	

BUILDING DESIGN	Buildings shall be no more than two hundred (200) feet in length	Longest Building is 126 feet long on Plan	Yes
	Spacing of buildings shall be consistent with International Codes Council (ICC)	Information no provided on plan.	Undetermined. Non- compliance will necessitate variances.
MAX. BLDG. HEIGHT	3 stories or 45 feet	3 stories or 43 feet	Yes
MIN UNIT SIZE	1,000 s.f.	2,400 s.f.	Yes
MIN OPEN SPACE	15%	50%	Yes
TRANSITIONAL BUFFER	None required since proposed MR-2 zoning abuts existing MR-2 or O-I zoning.	None	Yes
PARKING	One and a half (1.5) spaces per dwelling unit, plus one-quarter (0.25) space per dwelling unit to accommodate guest parking Max of 29 spaces Three (3) spaces per dwelling unit, plus one-quarter (0.25) space per dwelling unit to accommodate guest parking.	20 spaces	Yes

4/23/2021 Prepared By: JLR Page 5 Z-20-1243972/D4

SIDEWALKS AND STREETSCAPING	10ft. landscape strip and 6-ft sidewalk along Lawrenceville Hwy; street trees 50 feet on center	10-ft landscape strip proposed along Lawrenceville Hwy and existing 7-foot wide sidewalk; 5 street trees provided; six are required.	Yes for Landscape strip and sidewalk, No for street trees. Non-compliance will necessitate administrative variances.
STREET LIGHTS AND PEDESTRIAN LIGHTS	Street lights shall be installed along public right of way within the landscape strip spaced at a maximum distance of 80 ft on center and 100 ft on center along proposed streets. Pedestrian lights shall be installed along public right of way at a maximum distance of 40 ft on center.	Information not provided	Non-compliance will necessitate a variance.
INTERNAL SIDEWALKS	The development shall incorporate a pedestrian circulation plan that separates pedestrians from automobiles by providing rear access to the units or designing an alternative location for pedestrian paths or sidewalks.	Proposed internal sidewalks provide separation between pedestrian and automobile.	Yes
	Sidewalks and pedestrian ways shall provide a continuous network that connects each dwelling unit with adjacent public streets and all onsite amenities designed for use by residents of the development	Proposed internal sidewalks provide access from each unit to existing public sidewalk on Lawrenceville Hwy.	Yes

4/23/2021 Prepared By: JLR Page 6 Z-20-1243972/D4

WALLS AND FENCES	A decorative wall or berm shall be provided along the frontage of Lawrenceville Highway in compliance with Section 5.4.7.B (Wall and Fence Ordinance).	None provided on Plan.	No. Non-compliance will necessitate variances.
PRIVATE DRIVES	Must have 10 foot unobstructed easement on both sides of drive and provide for a 5 foot landscape strip for street trees and 5 foot sidewalk.	Not shown on plan	No. Non-compliance will necessitate variances.
	Private drives shall have a minimum twenty-two (22) foot road width measured from back of curb to back of curb.	24 foot road width provided on Plan.	Yes
	Private drives shall have the same base and paving specifications as required for public streets	Information not provided on Plan.	Undetermined. Non-compliance will necessitate variances.

LAND USE AND ZONING ANALYSIS

Section 27-7.3.5 of the Zoning Ordinance, "Standards and factors governing review of proposed amendments to the official zoning map" states that the following standards and factors shall govern the review of all proposed amendments to the zoning maps.

A. Whether the zoning proposal is in conformity with the policy and intent of the comprehensive plan:

Based on the submitted information and concept plan, the rezoning request appears to be consistent with the policies and strategies of the Commercial Redevelopment Corridor (CRC) Character Area to "focus development on parcels that abut the designated Commercial Redevelopment Corridor" and "create pedestrian scale communities that focus on the relationship between the street, buildings, streetscape improvements and people". (CRC Policy #18 & #4).

B. Whether the zoning proposal will permit a use that is suitable in view of the use and development of adjacent and nearby properties:

The proposed MR-2 zoning and three-story townhomes are consistent with the MR-2 zoning and three-story townhomes to the north and west.

C. Whether the property to be affected by the zoning proposal has a reasonable economic use as currently zoned:

It appears that the property may have reasonable economic use with the current zoning, O-I, which allows for office and institutional development.

D. Whether the zoning proposal will adversely affect the existing use or usability of adjacent or nearby property:

It does not appear that the zoning proposal will adversely affect the existing usability of adjacent or nearby properties. The proposed MR-2 zoning and three-story townhomes would be consistent with the MR-2 zoning and three-story townhomes to the north and west.

E. Whether there are other existing or changing conditions affecting the use and development of the property, which give supporting grounds for either approval or disapproval of the zoning proposal:

In 2007, a Special Land Use Permit (SLUP) was approved by the Board of Commissioners on this property to allow a four-story, high-rise apartment development. The proposed three-story building heights are more consistent and compatible with the three-story building heights of the adjacent MR-2 zoned townhomes to the north and west. Additionally, the proposed townhomes are an appropriate land use since the property has frontage and access along a four-lane major arterial road (Lawrenceville Highway).

F. Whether the zoning proposal will adversely affect historic buildings, sites, districts, or archaeological resources:

Based on the submitted information, no historic buildings, sites, districts, or archaeological resources are located on the subject property or in the surrounding area.

G. Whether the zoning proposal will result in a use which will or could cause an excessive or burdensome use of existing streets, transportation facilities, utilities, or schools:

There has been no indication from reviewing departments and agencies that the proposal could cause excessive use of existing streets, transportation facilities, utilities, or schools. The Transportation Department indicates that the existing curb cut must be modified to come in at a 90-degree angle to Lawrenceville Highway. The applicant will need to obtain a sewer capacity letter from the Department of Watershed Management to verify if sewer capacity is available.

H. Whether the zoning proposal adversely impacts the environment or surrounding natural resources:

The proposed development is not expected to have unusual impacts on the natural environment.

Planning and Sustainability Department Recommendation: APPROVAL WITH CONDITIONS

The rezoning request appears to be consistent with the policies and strategies of the Commercial Redevelopment Corridor (CRC) Character Area to Development to "focus development on parcels that abut the designated Commercial Redevelopment Corridor" and "create pedestrian scale communities that focus on the relationship

between the street, buildings, streetscape improvements and people" (CRC Policy #18 & #4). The proposed MR-2 zoning and three-story townhomes are consistent with the MR-2 zoning and three-story townhomes to the north and west and are appropriate along a four-lane major arterial road (Lawrenceville Highway). Additionally, the plan provides more open space than is required by the zoning ordinance (50% provided and 15% required) and is providing abundant internal sidewalks to connect all the proposed units to a landscaped public sidewalk along Lawrenceville Highway. Although the proposed plan does not comply with all the MR-2 zoning requirements (see compliance table in staff report), the Planning and Sustainability Department recommends approval of the rezoning application with the following recommended conditions:

- 1. The development shall contain up to a maximum of 9 single-family attached townhome units.
- 2. The site must maintain a minimum of 50% open space. Location of the proposed open space shall be consistent with the conceptual site plan titled "The Lawrence Townhomes" and dated 02/25/21. Mature vegetation within proposed open space areas shall be preserved to the extent possible, as approved by the County Arborist.
- 3. Maximum building height shall not exceed three stories or 43 feet.
- 4. The single-family attached townhome units shall have a minimum floor area of 2,400 square feet and shall be at least 20 feet wide.
- 5. Building materials shall be consistent with the requirements of Article 5 of the *Zoning Ordinance*. No metal or vinyl allowed. Front façades should be varied to avoid long, flat building fronts so that no more than twenty (20) percent of the front façades of the units in the same building are substantially the same, unless designed as brick row houses.
- 6. Provide compliance with Section 14- 40 and Section 14-42 of the DeKalb County Code regarding storm water management and water quality control.
- 7. The approval of this rezoning application by the Board of Commissioners has no bearing on the requirements for other regulatory approvals under the authority of the Historic Preservation Commission, the Zoning Board of Appeals, or other entity whose decision should be based on the merits of the application under review by such entity.
- 8. GDOT review and permits required prior to DeKalb permitting. Existing curb cut must be modified to come in at a 90 degree angle. Please see Chapter 5 of the Zoning Code and Section 14-190 of the Land Development Code for required infrastructure improvements. Dedicate 50 feet of right of way from centerline OR the amount to include all public infrastructure, whichever greater. Requires bike lanes (or multiuse path), 6-foot sidewalks, streetlights, 10-foot landscape strip. Written confirmation of approval from Transportation Department required prior to the issuance of any building permits.
- 9. Provide proof of shared driveway easement with adjacent property to south prior to the issuance of any building permits.

4/23/2021 Prepared By: JLR Page 9 Z-20-1243972/D4

Attachments:

- 1. Public Works Department Comments
 - a. Land Development Division
 - b. Traffic Engineering Division
- 2. Watershed Management Department Comments
- 3. Board of Health Comments
- 4. Board of Education Comments
- 5. Application
- 6. Site Plan
- 7. Zoning Map
- 8. Aerial Photograph
- 9. Photographs



DEKALB COUNTY GOVERNMENT PLANNING DEPARTMENT DISTRIBUTION FORM

NOTE: PLEASE RETURN ALL COMMENTS VIA EMAIL OR FAX TO EXPEDITE THE PROCESS TO MICHELLE M ALEXANDER mmalexander@dekalbcountyga.gov OR JOHN REID IREID@DEKALBCOUNTYGA.gov

COMMENTS FORM: PUBLIC WORKS WATER AND SEWER

Case No.: <u>Z-21-1244664</u>
Parcel I.D. #:18-116-01-031
Address: 2382 Lawrenceville Highway
Decatur, Georgia
WATER:
Size of existing water main: 6" CI & 24" DI Water Main (adequate inadequate)
Distance from property to nearest main: Adjacent to Property
Size of line required, if inadequate: <u>N/A</u>
SEWER:
Outfall Servicing Project: South Fork Peachtree Creek Basin
Is sewer adjacent to property: Yes () No (X) If no, distance to nearest line: <u>Approximately 176 feet East of property</u>
Water Treatment Facility: R. M. Clayton WTF () adequate () inadequate
Sewage Capacity; * (MGPD) Current Flow: 127 (MGPD)
COMMENTS:
* Please note that the sewer capacity has not been reviewed or approved for this project. A Sewer Capacity Request (SCR) must be completed and submitted for review. This can be a lengthy process and should be addressed early in the process.
Downstream, unresolved wet-weather sewer
Spill. (Dec. 2020 map) DT
Signature: Carlo



DEKALB COUNTY GOVERNMENT PLANNING DEPARTMENT DISTRIBUTION FORM

The following areas below may warrant comments from the Development Division. Please respond accordingly as the issues relate to the proposed request and the site plan enclosed as it relates to Chapter 14. You may address applicable disciplines.

DEVELOPMENT ANALYSIS:

Transportation/Access/Row

Consult the Georgia DOT as well as the DeKalb County Transportation Department prior to land development permit. Verify widths from the centerline of the roadways to the property line for possible right-of-way dedication. Improvements within the right-of-way may be required as a condition for land development application review approval. Safe vehicular circulation is required. Paved off-street parking is required.

• Storm Water Management

Compliance with the Georgia Stormwater Management Manual, DeKalb County Code of Ordinances 14-40 for Stormwater Management and 14-42 for Storm Water Quality Control, to include Runoff Reduction Volume where applicable is required as a condition of land development permit approval. Use Volume Three of the G.S.M.M. for best maintenance practices. Use the NOAA Atlas 14 Point Precipitation Data set specific to the site.. Recommend Low Impact Development features/ Green Infrastructure be included in the proposed site design to protect as much as practicable the statewaters and special flood hazard areas.

• Flood Hazard Area/Wetlands

The presence of FEMA Flood Hazard Area was not indicated in the County G.I.S. mapping records for the site; and should be noted in the plans at the time of any land development permit application. Encroachment of flood hazard areas require compliance with Article IV of Chapter 14 and FEMA floodplain regulations.

• Landscaping/Tree Preservation

Landscaping and tree preservation plans for any building, or parking lot must comply with DeKalb County Code of Ordinances 14-39 as well as Chapter 27 Article 5 and are subject to approval from the County Arborist.

• Tributary Buffer

State water buffer was not reflected in the G.I.S. records for the site. Typical state waters buffer have a 75' undisturbed stream buffer and land development within the undisturbed creek buffer is prohibited without a variance per DeKalb County Code of Ordinances 14-44.1.

• Fire Safety

Plans for land development permit must comply with Chapter 12 DeKalb County Code for fire protection and prevention.

Zoning Comments 4.19.21

N1. SR 8- GDOT review and permits required prior to DeKalb permitting. GDOT District 7: juhatch@dot.ga/gov Existing curb cut must be modified to come in at a 90 degree angle. Lawrenceville Hwy is a major arterial. Please see Chapter 5 of the Zoning Code and Section 14-190 of the Land Development Code for required infrastructure improvements. Dedicate 50 feet of right of way from centerline OR the amount to include all public infrastructure, whichever greater. Requires bike lanes (or multiuse path), 6-foot sidewalks, streetlights, 10-foot landscape strip.

N2. Private road must be brought up to current standards either as a road or a driveway. We have lots of problem with truck parking in the immediate area (the public part).

N3. Jamieson Place and Market Street both local residential. Please see Chapter 5 of the Zoning Code and Section 14-190 of the Land Development Code for required infrastructure improvements. Dedicate 27.5 feet of right of way from centerline OR the amount to include all public infrastructure, whichever greater. Requires 6-foot sidewalks, streetlights, 6-foot landscape strip. Reviewer will be looking at driveway placement in relationship with the intersection during the development review process- please maximize during design.

N4. No comments

N5.. SR 155- GDOT review and permits required prior to DeKalb permitting. GDOT District 7: juhatch@dot.ga/gov Flat Shoals Parkway is a major arterial. Please see Chapter 5 of the Zoning Code and Section 14-190 of the Land Development Code for required infrastructure improvements. Please be aware of the minimum number of access points for the number of units this road would serve. Complete a traffic signal warrant study at the intersection of Flat Shoals Pkwy at Woodberry Pkwy to include analysis on the number of required exit lanes. Dedicate 50 feet of right of way from centerline OR the amount to include all public infrastructure, whichever greater. Requires bike lanes (or multiuse path), 6-foot sidewalks, streetlights, 10-foot landscape strip.

N6. South Indian Creek Road is classified as a collector street. Please see Chapter 5 of the Zoning Code and Section 14-190 of the Land Development Code for required infrastructure improvements. Dedicate 35 feet of right of way from centerline OR the amount to include all public infrastructure, whichever greater. Requires bike lanes (or multiuse path), 6-foot sidewalks, streetlights, 10-foot landscape strip.

DEKALB COUNTY

Board of Health

04/19/2021

To: Mr. John Reid, Senior Planner

From: Ryan Cira, Environmental Health Manager Cc: Alan Gaines, Technical Services Manager

Re: Rezone Application Review

General Comments:

DeKalb County Health Regulations prohibit use of on-site sewage disposal systems for:

- multiple dwellings
- food service establishments
- hotels and motels
- · commercial laundries
- funeral homes
- schools
- · nursing care facilities
- personal care homes with more than six (6) clients
- child or adult day care facilities with more than six (6) clients
- residential facilities containing food service establishments

If proposal will use on-site sewage disposal, please contact the Land Use Section (404) 508-7900.

Any proposal, which will alter wastewater flow to an on-site sewage disposal system, must be reviewed by this office prior to construction.

This office must approve any proposed Food Service Operations, Tourist Accommodations, Body Art Studios, Swimming Pools and Water Parks prior to starting construction.

Public health recommends the inclusion of sidewalks to continue a preexisting sidewalk network or begin a new sidewalk network. Sidewalks can provide safe and convenient pedestrian access to a community-oriented facility and access to adjacent facilities and neighborhoods.

For a public transportation route, there shall be a 5ft. sidewalk with a buffer between the sidewalk and the road. There shall be enough space next to sidewalk for bus shelter's concrete pad installation. Recommendation: Provide trash can with liner at each bus stop with bench and monitor for proper removal of waste.

Since DeKalb County is classified as a Zone 1 radon county, this office recommends the use of radon resistant construction.

Board of Health

N.1 Z-21-1244664 18-116-01-031

2382 Lawrenceville Highway, Decatur, GA 30033

Commission District: 4 Super District: 6

Acreage: .81 acres

- Please review general comments.

N.2 CZ-21-12446688 15-096-02-002,009, -010, & 071, and 15-065-02-04

3138 Snapfinger Road, Decatur GA Commission District: 5 Super District: 3

Acreage: 6.89 acres

- Please review general comments.

N.3 Z-21-1244669 18-067-03-011

3720 Jamieson Place, Clarkston, GA Commission District: 4 Super District: 6

Acreage: .44 acres

- Septic installed October 22,1999

- 1000 gallons

Please review general comments.

N.4 SLUP-19-1243861 15-041-01-152

2902 Cedar Trace Drive, Ellenwood, GA 30294

Commission District: 3 Super District: 6

Acreage: .4 acres

Please see general comments.

N.5 Z-21-1244671 15-061-03-001

4743 Flat Shoals Pkwy, Decatur, GA 30034

Commission District: 03 Super District: 07

Acreage: 17.52 acres

Please review general comments.

N.6 CZ-21-1244672 15-195-08-035

Stone Mountain, GA 30038

Acreage: 1.11 acres

Septic installed in surrounding area.

Please review general comments.

DeKalb County Board of Health

445 Winn Way – Box 987 Decatur, GA 30031 404.294.3700 • www.dekalbhealth.net

DeKalb County School District Development Review Comments

 Submitted to:
 DeKalb County
 Case #:
 Z-21-1244664

 Parcel #:
 18-116-01-031

Name of Development: 2382 Lawrenceville Highway

Location: The west side of Lawrenceville Highway opposite Robinwood Road

Description: Nine townhomes proposed on currently vacant land and tennis courts.

Impact of Development: When fully constructed, this development would be expected to generate 1 students: 1 at Laurel

Ridge Elementary, 0 at Druid Hills Middle School, 0 at Druid Hills High School, 0 at other DCSD schools, and 0 at private school. Enrollment at Druid Hills HS is already above capacity. However,

Analysis Date:

4/12/2021

no impact is expected from this development

Current Condition of Schools	Laurel Ridge Elementary	Druid Hills Middle School	Druid Hills High School	Other DCSD Schools	Private Schools	Total
Capacity	487	1,175	1,392			
Portables	0	0	0			
Enrollment (Fcast. Oct. 2021)	402	974	1,405			
Seats Available	85	201	-13			
Utilization (%)	82.5%	82.9%	100.9%			
New students from development	1	0	0	0	0	1
New Enrollment	403	974	1,405			
New Seats Available	84	201	-13			
New Utilization	82.8%	82.9%	100.9%			

		Attend	Attend other		
		Home	DCSD	Private	
Yield Rates		School	School	School	Total
Elementary		0.0218	0.0058	0.0171	0.0149
Middle		0.0090	0.0038	0.0013	0.0047
High		0.0140	0.0071	0.0043	0.0085
Total		0.0149	0.0056	0.0076	0.0094
Student Calculations					
Proposed Units		9			
Unit Type		TH			
Cluster	Druid Hills	High School			
		Attend	Attend other		
		Home	DCSD	Private	
Units x Yield	t t	School	School	School	Total
Elementary		0.20	0.05	0.15	0.40
Middle		0.08	0.03	0.01	0.12
High		0.13	0.06	0.04	0.23
Total		0.41	0.14	0.20	0.75
		Attend	Attend other		
		Home	DCSD	Private	
Anticipated Stud		School	School	School	Total
	entary	1	0	0	1
Laurel Ridge Elem					
Laurel Ridge Elem Druid Hills Middle		0	0	0	0
	School	0 0	0 0	0 0	0 0



DEKALB COUNTY GOVERNMENT PLANNING DEPARTMENT DISTRIBUTION FORM

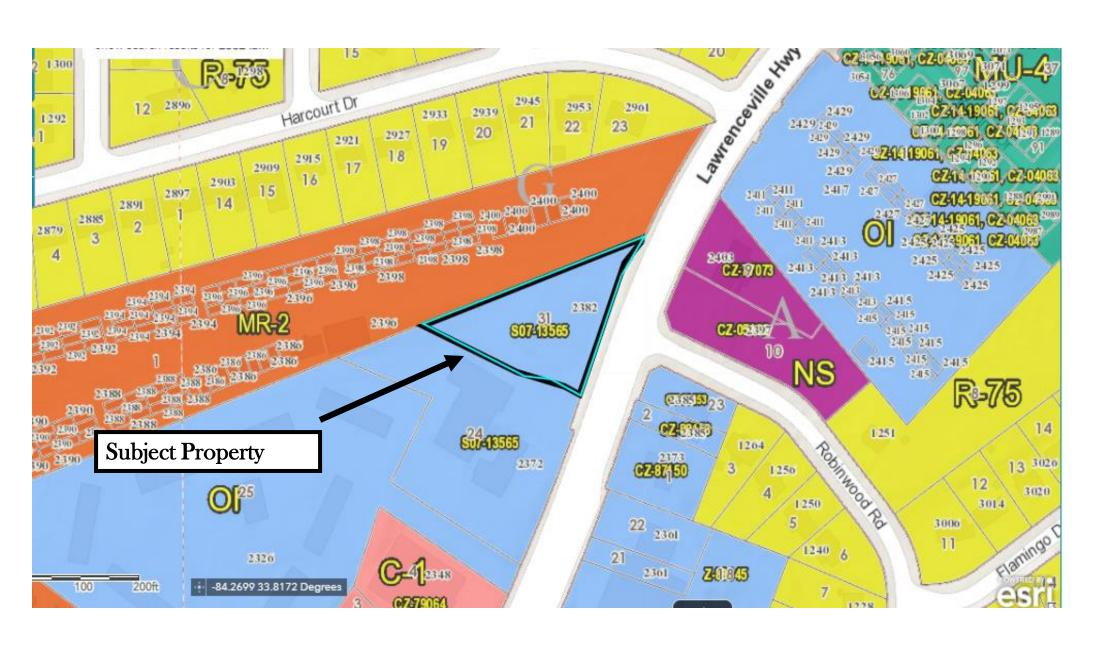


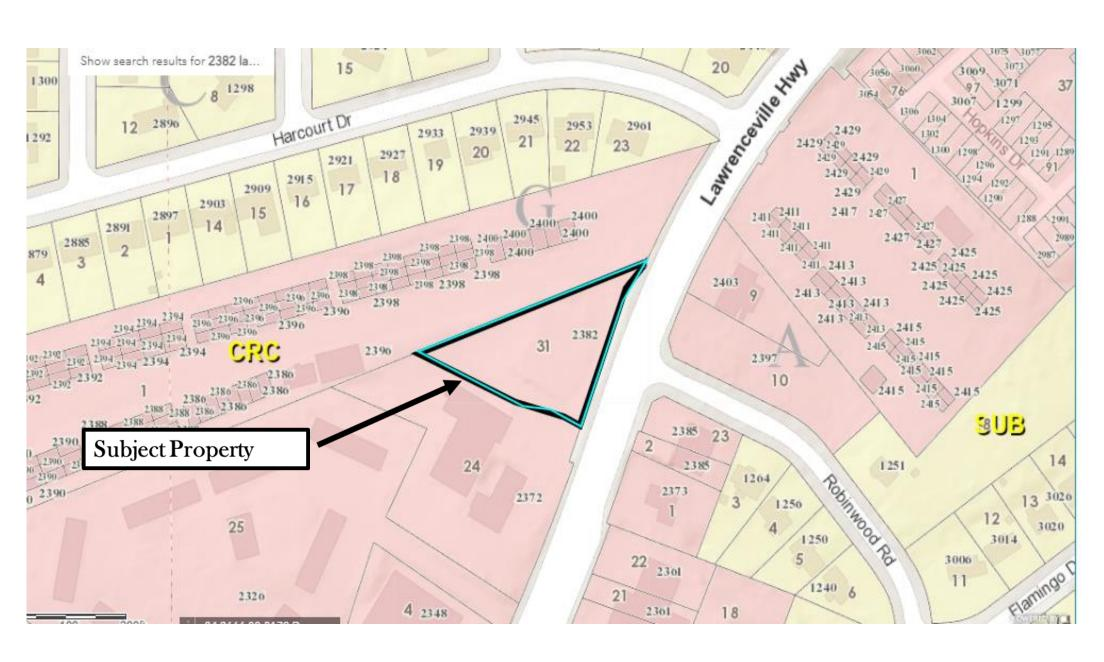
NOTE: PLEASE RETURN ALL COMMENTS VIA EMAIL OR FAX TO EXPEDITE THE PROCESS TO MICHELLE ALEXANDER MMALEXANDER@DEKALBCOUNTYGA.GOV OR JOHN REID JREID@DEKALBCOUNTYGA.GOV

COMMENTS FORM: PUBLIC WORKS TRAFFIC ENGINEERING

Case No.: Z-21-1244664 Parcel I.D.#:	8-116-01-031
Decaper, GA	
Adjacent Ro	padway (s):
(classification)	(classification)
Capacity (TPD) Latest Count (TPD) Hourly Capacity (VPH) Peak Hour. Volume (VPH) Existing number of traffic lanes Existing right of way width Proposed number of traffic lanes Proposed right of way width Proposed right of way width According to studies conducted by the Institute of Traffic Engineer	Existing right of way width Proposed number of traffic lanes Proposed right of way width tement. Proposed Fight of way width Traffic lanes Proposed right of way width
generate an average of fifteen (15) vehicle trip end (VTE) per 1, 00 factor. Based on the above formula, thesquare foot place with approximatelypeak hour vehicle trip ends. Single Family residence, on the other hand, would generate ten (16 peak hour factor. Based on the above referenced formula, the a maximum ofunits per acres, and the given fact that the projvehicle trip end, andpeak hour vehicle trip end would be gene	of worship building would generatevehicle trip ends, D) VTE's per day per dwelling unit, with a ten (10%) percent(Single Family Residential) District designation which allows ject site is approximatelyacres in land area,daily
Plans and field phylique That Indicated TRAFFI	C 000 //2/100

N1 Z 21 1244664 ZONING MAP





N1 Z 21 1244664 Aerial

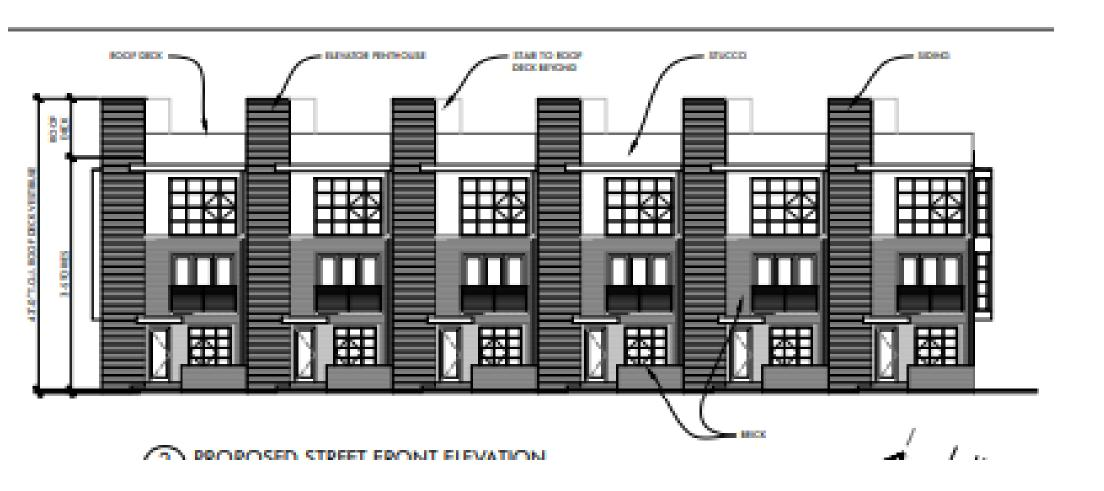


N1 Z 21 1244664 SITE PLAN



N1 Z 21 1244664 SITE PHOTO





Rezoning Application to Amend the Official Zoning Map of DeKalb County, Georgia

Date Received:	Application No:
	Gamble mgamble@gg-architects.com Gamble + Gamble Architects, 935 Myrtle St NE, Atlanta, GA 30309
Applicant Daytime Phone:	404-808-3708 Fax:
	Sultan If more than one owner, attach list of owners. 2411 Cravey Dr NE, Atlanta, GA 30345 270-826-4082 atl. 404-408-9899
Address of Subject Propert	y: _ 2382 Lawrenceville Hwy, Decatur, GA 30033
Parcel ID#:18 116 01 031	
Acreage:0.81	Commission District: 04
Present Zoning District(s):	OI
Proposed Zoning District: _	MR-2
Present Land Use Designa	tion: CRC
Proposed Land Use Design	nation (if applicable):



DEPARTMENT OF PLANNING & SUSTAINABILITY

Rezoning Application to Amend the Official Zoning Map of DeKalb County, Georgia

Date Received:	Application No:
	mgamble@gg-architects.com Gamble + Gamble Architects, 935 Myrtle St NE, Atlanta, GA 30309
Applicant Daytime Phone	- 404-808-3708 Fax:
Owner Name: Haiden A	If more than one owner, attach list of owners.
	2411 Cravey Dr NE, Atlanta, GA 30345 770-826-4082 atl. 404-408-9899
Address of Subject Prope	rty: 2382 Lawrenceville Hwy, Decatur, GA 30033
Parcel ID#: 18 116 01 03	1
Acreage: 0.81	
Present Zoning District(s)	
Proposed Zoning District:	MR-2
Present Land Use Design	ation: CRC
Proposed Land Use Design	gnation (if applicable):

2382 Lawrenceville Highway | Community Meeting Contacts

	Name	Туре	Mailing Address	Email Address	Telephone	How obtained	How to contact
Neighbors within 500 feet	Signature Automotive Specialists	Business	2346 Lawrenceville Hwy, Decatur, GA 30033		404-634-3937	Google Maps	certified mail
	Focus Insurance Group	Business	2373 Lawrenceville Hwy, Decatur, GA 30033		404-633-3333	Google Maps	certified mail
	Amazing Pediatrics	Business	2403 Lawrenceville Hwy, Decatur, GA 30033		770-696-2968	Google Maps	certified mail
	Norgate Manor Condominium	Association	2496 Lawrenceville Hwy, Decatur, GA 30033			Google Maps	certified mai
	Summit Grove Apartments	Business	2340 Lawrenceville Hwy, Decatur, GA 30033		404-634-8929	Google Maps	certified mai
	Radiotherapy Clinics of Georgia	Business	2349 Lawrenceville Hwy, Decatur, GA 30033		404-320-1550	Google Maps	certified mai
	Unknown Business	Business	2348 Lawrenceville Hwy, Decatur, GA 30033			Google Maps	certified mai
	Unknown Business	Business	2339 Lawrenceville Hwy, Decatur, GA 30033			Google Maps	certified mai
	Unknown Business	Business	2385 Lawrenceville Hwy, Decatur, GA 30033			Google Maps	certified mai
	Private Person	Single Family Home	1264 Robinwood Rd, Decatur, GA 30033			Google Maps	certified mai
	Private Person	Single Family Home	1256 Robinwood Rd, Decatur, GA 30033			Google Maps	certified mai
Associations within 0.5 mile	Berkeley Square Condominiums	Association	2400 Harcourt Dr, Decatur, GA 30033		800-403-3407	Google Maps	certified mail
	Laurel Ridge Civic Association	Association	,	linda_j_grivas@fc.dekalb.k12.g a.us		Dekalb GIS	e-mail
	Linda Gricas						
	Laurel Ridge Shamrock Civic Association	Association		laurelridgeshamrock@mail.com		Dekalb GIS	e-mail
	Marylee Putnam						
	Oakhill Place - McLendon Neighborhood	Association		tinaacox@yahoo.com		Dekalb GIS	e-mail
	Tina Cox						
District 4 Council		Council Member		allisongroup40@gmail.com		From planning staff	e-mail
		Council Member		jarring55@gmail.com		From planning staff	e-mail
		Council Member		wesleyabrooks@gmail.com		From planning staff	e-mail
		Council Member		NJQB@outlook.com		From planning staff	e-mail
		Council Member		04corvette@bellsouth.net		From planning staff	e-mail
		Council Member				-	
		Council Member		legal51996@yahoo.com conward.jones07@gmail.com		From planning staff From planning staff	e-mail
						From planning staff	
		Council Member Council Member		grammymix@gmail.com ojionwudegu@yahoo.com			e-mail
				evorari@bellsouth.net		From planning staff	
		Council Member Council Member		richardr_im@yahoo.com		From planning staff From planning staff	e-mail
						From planning staff	
		Council Member Council Member		a22stewart@att.net vic@furiousdreams.com		From planning staff	e-mail
		Council Member Council Member		ahart.vann@gmail.com ledmond25@gmail.com		From planning staff From planning staff	e-mail
		Council Member		ючноние э м днан.сот		Trom planning staff	o-mali
County Departments	Economic Development	Dekalb Gov		Info@decidedekalb.com	404-687-2730	From planning staff	e-mail
	Community	Dekalb Gov		311CCC@dekalbcountyga.gov	404-371-2727	From planning staff	e-mail

G + GARCHITECTS

ARCHITECTURE INTERIORS PLANNING

February 2, 2021

REZONING NOTIFICATION

Dear Neighbor,

We will be filing a rezoning application on behalf of the owners for a property located at 2382 Lawrenceville Highway, Decatur, GA 30033. The proposed rezoning designation is MR-2 and the proposed project will encompass a townhome development consisting of 9 units.

We have scheduled a community meeting to present the proposed site plan and to answer any questions. The meeting will be held remotely via video conference on:

Tuesday, February 23rd, 2021 at 7 pm

Please use the following **Zoom** link to access the meeting:

https://us02web.zoom.us/j/89859933856

Meeting ID: 898 5993 3856

One tap mobile: +19294362866,,89859933856# US (New York), +13017158592,,89859933856# US (Washington DC)

<u>Dial by your location:</u> +1 929 436 2866 US (New York), +1 301 715 8592 US (Washington DC), +1 312 626 6799 US (Chicago), +1 669 900 6833 US (San Jose), +1 253 215 8782 US (Tacoma), +1 346 248 7799 US (Houston)

We're looking forward to meeting with you.

Best regards,

Michael Gamble

Principal Architect mgamble@gg-architects.com

935 MYRTLE STREET N.E. ATLANTA . GEORGIA . 30309 WWW.GG-ARCHITECTS.COM T 404 . 875 . 7751 Subject: Rezoning Notification | 2382 Lawrenceville Highway

Date: Thursday, February 4, 2021 at 10:47:38 AM Eastern Standard Time

From: Kasia Zycinska

To: linda_j_grivas@fc.dekalb.k12.ga.us, laurelridgeshamrock@mail.com, tinaacox@yahoo.com,

allisongroup40@gmail.com, jarring55@gmail.com, wesleyabrooks@gmail.com, NJQB@outlook.com, 04corvette@bellsouth.net, legal51996@yahoo.com,

conward.jones07@gmail.com, grammymix@gmail.com, ojionwudegu@yahoo.com,

evorari@bellsouth.net, richardr_im@yahoo.com, a22stewart@att.net, vic@furiousdreams.com,

ahart.vann@gmail.com, ledmond25@gmail.com, Info@decidedekalb.com,

311CCC@dekalbcountyga.gov

CC: Michael Gamble, Lee Ann Gamble, Reid, John

BCC: Kasia Zycinska

Dear All,

We will be filing a rezoning application on behalf of the owners for a property located at 2382 Lawrenceville Highway, Decatur, GA 30033.

The proposed rezoning designation is MR-2 and the proposed project will encompass a townhome development.

We have scheduled a community meeting to present the proposed site plan and to answer any questions. The meeting will be held remotely via video conference on:

Tuesday, February 23rd, 2021 at 07:00 pm Eastern Time

Please use the Zoom link below to access the meeting:

https://us02web.zoom.us/j/89859933856

Meeting ID: 898 5993 3856

One tap mobile

- +19294362866,,89859933856# US (New York)
- +13017158592,,89859933856# US (Washington DC)

Dial by your location

- +1 929 436 2866 US (New York)
- +1 301 715 8592 US (Washington DC)
- +1 312 626 6799 US (Chicago)
- +1 669 900 6833 US (San Jose)
- +1 253 215 8782 US (Tacoma)
- +1 346 248 7799 US (Houston)

Meeting ID: 898 5993 3856

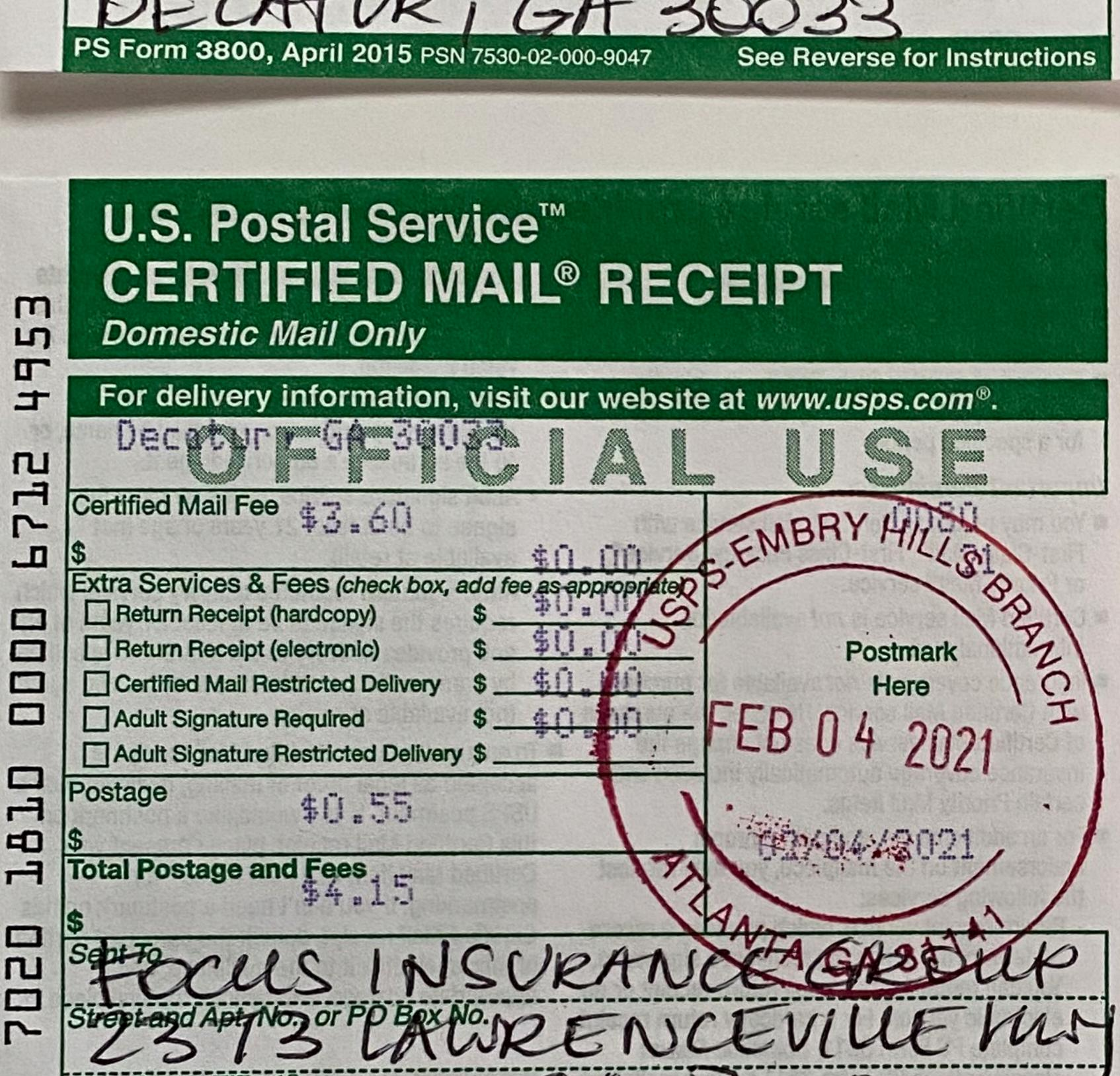
Find your local number: https://us02web.zoom.us/u/knhbz2xhs

We're looking forward to meeting with you.

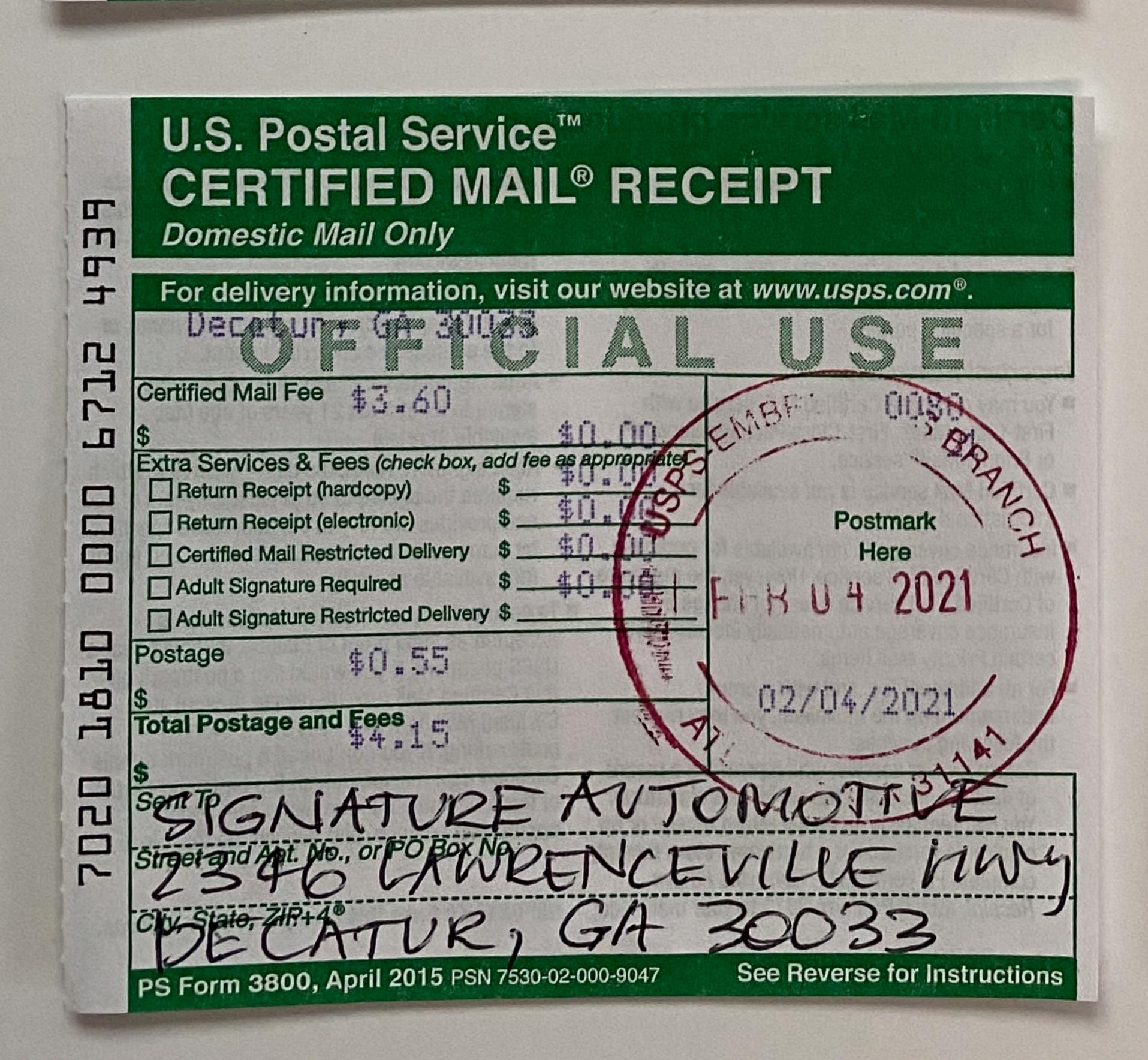
Best regards,

Kasia

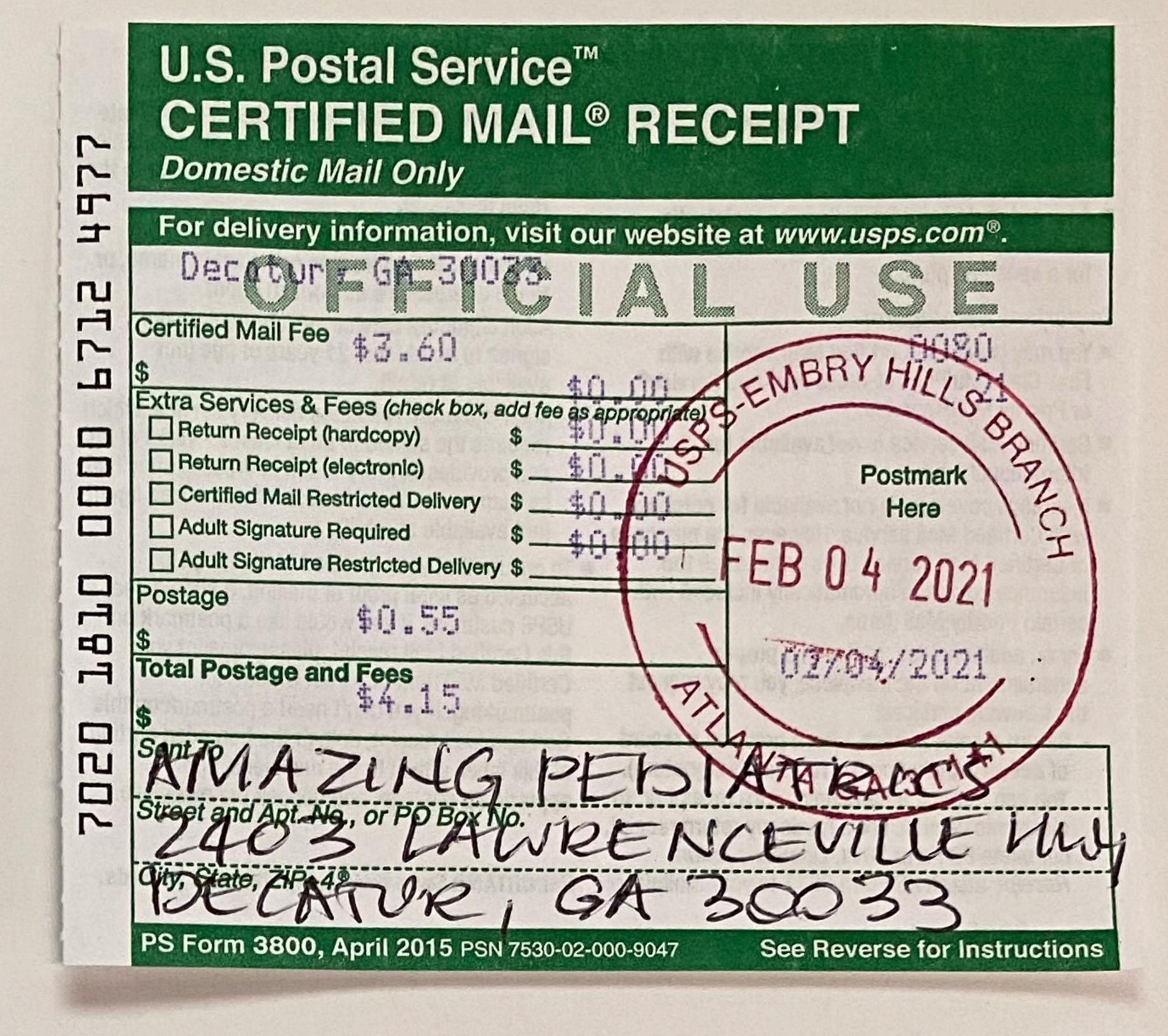


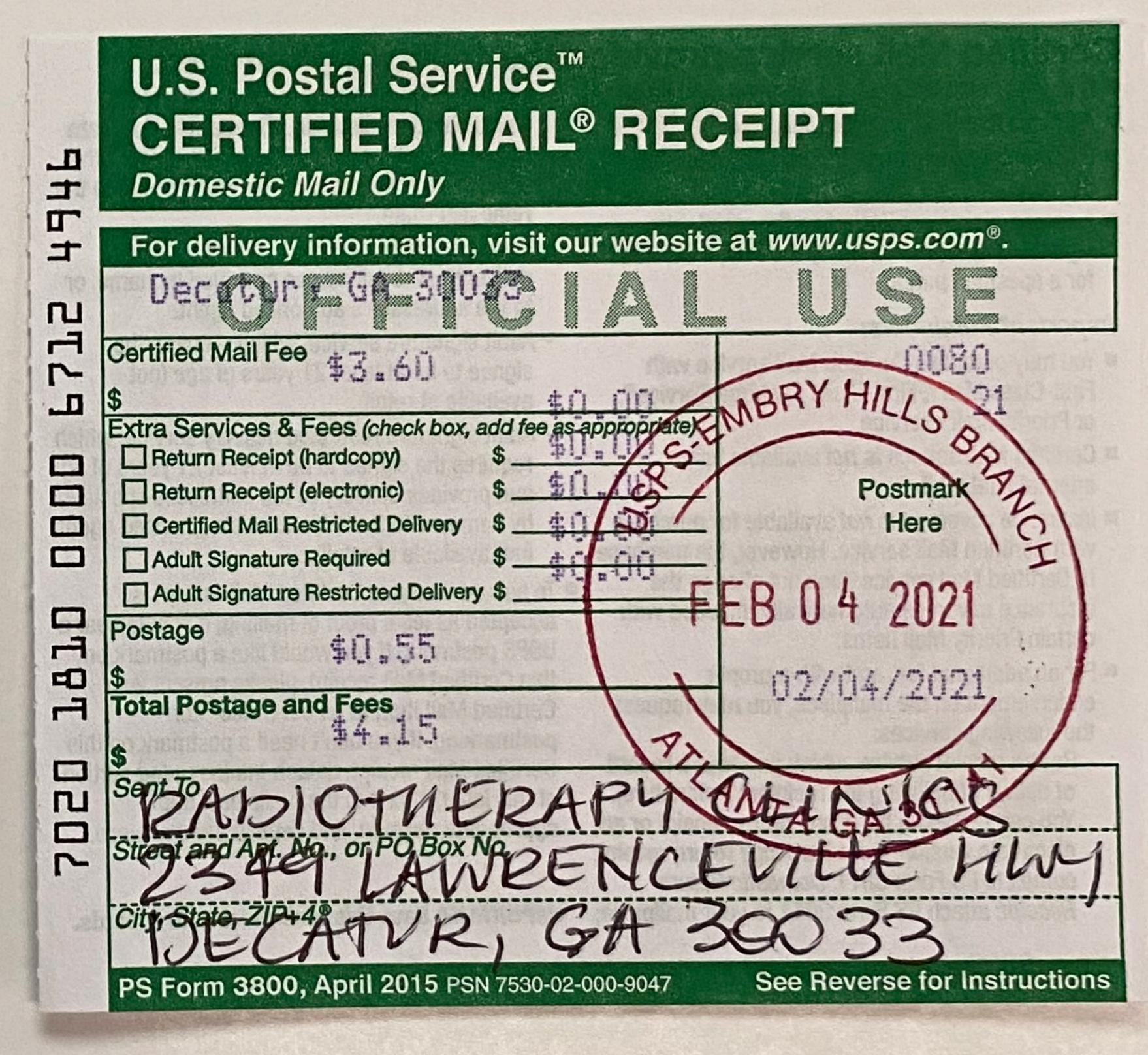


See Reverse for Instructions



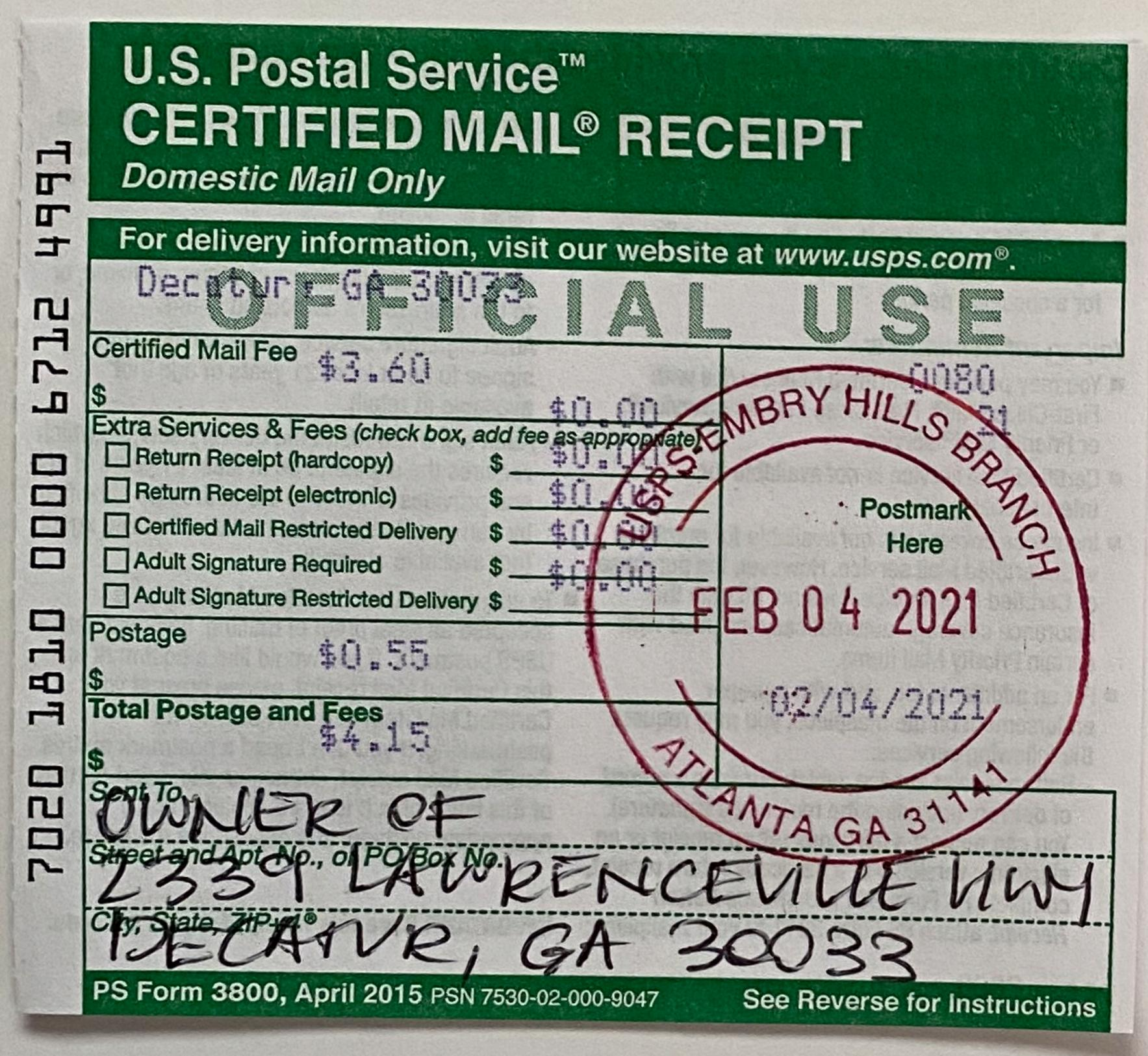
PS Form 3800, April 2015 PSN 7530-02-000-9047



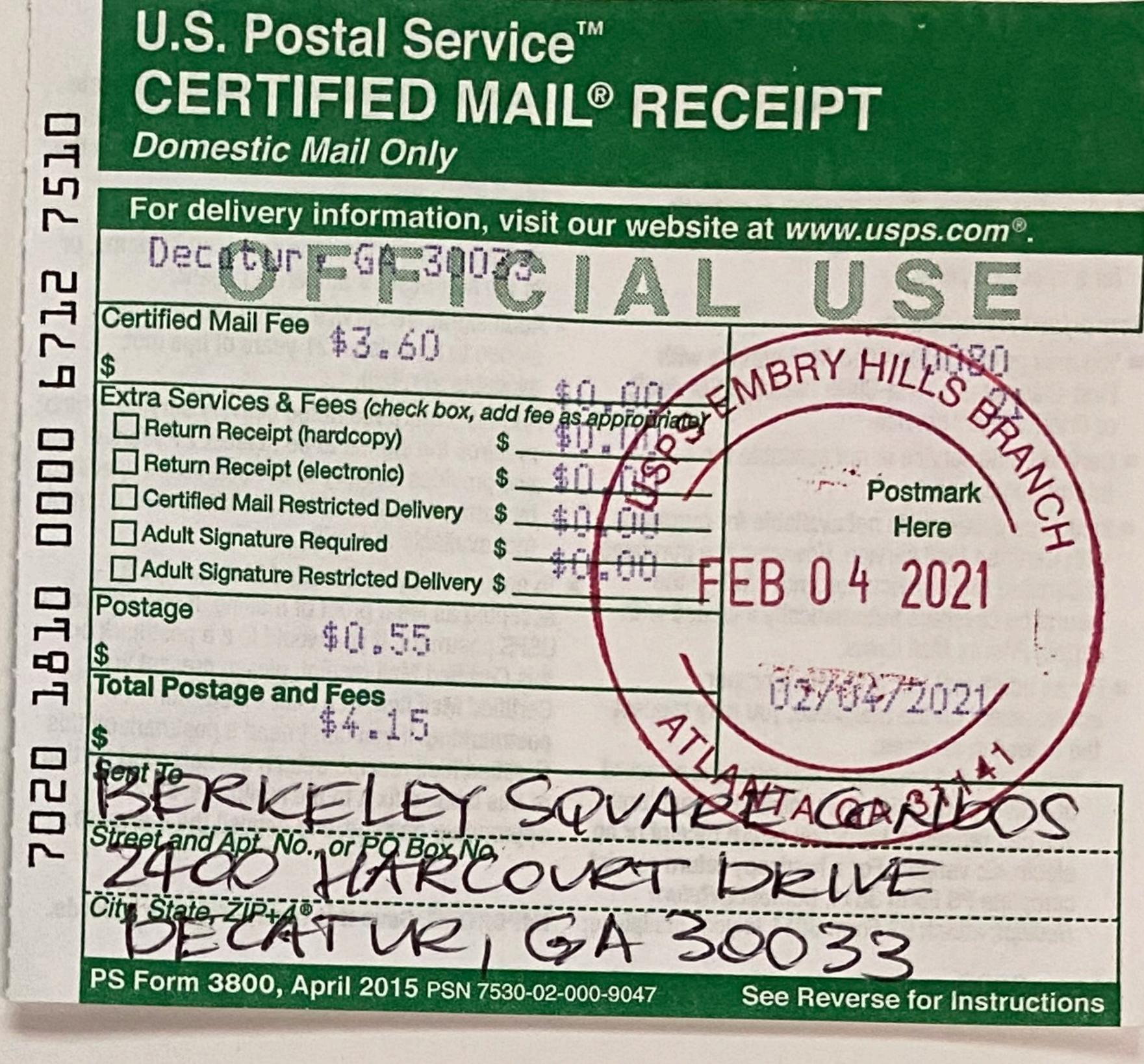


















Meeting Minutes

2382 Lawrenceville Highway Rezoning Intent Community Meeting

Date: Tuesday, February 23, 2021 | 7:00 pm

Location: Remote, Zoom video conference

Hosts: Michael Gamble – Gamble + Gamble Architects

Kasia Zycinska – Gamble + Gamble Architects

Attendees: Victoria Webb

Janet C.

Matt Leatherman Ja Jarrington

Minutes By: Kasia Zycinska, transcribed from meeting's video recording

Items Discussed:

- 1. Meeting begun at 7:00 pm. Due to low number of participants, the hosts gave the potential attendees 10 minutes to gather before presenting.
- 2. At 7:10 pm, Michael Gamble, the firm's principal introduced the architecture team hired by Jalal Sultan to prepare the rezoning application of 2382 Lawrenceville Highway for future development of medium density housing on the site.
- 3. Kasia Zycinska, senior associate of the firm and the project lead gave the property overview and its existing condition. Kasia presented the existing survey depicting 2382 Lawrenceville Highway and the adjacent property 2322 Lawrenceville Highway that are both own by their client.
- 4. The properties are currently zoned OI (Office Institutional) and 2382 Lawrenceville Highway is proposed to be rezoned to MR-2. (Please note that Kasia misspoke in the video recording and said MR-3; the drawings presented list the correct rezoning designation of MR-2)

5. Kasia presented the proposed site plan drawing along with the street view elevation and tabulated site and site plan information as anticipated to be submitted to the county as a part of the official application.

6. Kasia discusses the aspects of the proposed site plan:

- Existing curb cut will be maintain as well as the existing sidewalk zones that currently meet the zoning requirements
- The proposed structures will be positioned at the same elevation as the existing tennis courts
- Nine (9) three-story townhomes are proposed, 6 in the front and 3 in the rear connected by a private drive allowing access to double car garages
- The typical awkwardness of a triangle site was used advantageously to create green spaces at the triangle peaks
- The proposed site is traversed by a continuous sidewalk connecting the dwelling and green spaces
- Beyond the 2 parking spaces within each of the dwelling's garage, 2 surface guest parking spaces are proposed in keeping with the max. 0.25 per dwelling guest parking allowed per zoning
- Proposed building material are in line with zoning regulations mix of brick, stucco and cementitious lap siding shown in elevation drawing
- The building frontage is anticipated to be articulated with front porches, planter and balconies.
- Michael Gamble states that the design team has met with the county departments to discuss the proposed site plan: trash, fire, water management, site development, etc. and have taken their comments into consideration in preparation of the final site plan being presented
- Kasia and Michael opened the floor to questions: Ja Jarrington asked what the neighboring properties are zoned as. Kasia stated that the property to the north of the site is zoned MR-2 and the adjacent site to the south-west owned by their client is zoned OI. Kasia showed the survey noting the zoning, as well as google earlier view to showing what's located on the neighboring properties. Michael discussed the existing conditions illustrated by the Google aerial view.
- While waiting for more questions, Kasia went over the tabulated site plan information:
- Max amount of dwellings in MR-2 is 12 dwellings per acre and proposed site of 0.81 acres will
 max out the allowable dwelling count at the proposed 9 dwellings
- The max front setback is 20 ft and the proposed front structures will be positioned 20 ft from the property line. The rear setback in MR-2 is min. of 15 feet, and the proposed rear structures will be positioned 20 ft from the property line to give them some relief from the adjacent property and provide ample room for sidewalk and landscaping.

7. Victoria had questions:

• are you building on the tennis courts? Is there an existing drop-off at this site? Kasia presented an image of the existing condition showing the steep topography along the front of the site and stated that the proposed structures will be constructed beyond the site drop-off at the elevation of the existing tennis courts.

- Victoria noted that the site does appear to have existing drainage issues and asked how that will be addressed. Michael Gamble addressed the proposed water mitigation strategy for the site.
- Victoria asked if a detention pond will need to be added. Michael stated one will not be needed that there will be a water detention underground pipe put in place.
- Victoria asked about tree removal. Michael stated that there will be very little tree removal needed, only few small trees, and more trees will be planted. He added that he has discussed the matter with the county arborist who was satisfied with the proposed plan.
- 8. Victoria received community members questions via text messages and relayed them to the design team:
 - Asked to speak about the additional parking spaces and plan for garage/dumpster/recycling. Kasia stated that the each townhouse will have a double car garage and zoning also allows for guest parking which is derived as a percentage of the total dwelling count. Per 9 dwellings the project is allowed little over 2 spaces (0.25 x9=2.25). They will be located in the rear of the site, as an extension of the driveway pavement. Kasia shoed on the site plan that the residents will have their own individual trash and recycling cans and there will be a designated area to place these on the day of the pick up conveniently located for a truck to come in and out of the site without need to an extensive turn around.
 - Will there be a deceleration lane? Kasia stated that 9 dwellings do not warrant the need for deceleration lane. The existing shared curb cut will serve both of the properties as it does currently. Michael added that GDOT requires a decelerations lane for 31 or more dwellings much more density than the proposed site plan.
 - Will there be HOA? Kasia stated that there will be HOA; these units will not be fee-simple; the parcel and its amenities will be co-owned by the 9 residents.
 - Michael brought up the firm's track record with similar projects. Kasia suggested reviewing the
 firms website, www.gg-architects.com, to get the sense of the design work and expertise their
 provide. Victoria asked where Gamble+Gamble other projects are located. Kasia stated that the
 firm does local work in central Atlanta, in Midtown and along the Beltline, and welcomed to visit
 their website.
 - Price point for the proposed units? Kasia said that the anticipated price will be \$160 per sq foot with 2,000 sf of heated space their price will be around \$300-325k per unit.
 - Michael pointed out that Gamble+Gamble has been working in town for the last 30 years and have experience with projects alike and welcomed the neighbors to contact them with any questions that may have
 - Will the project be gated? Kasia said that is it not anticipated to be a gated community and asked if this is a preference and if so, they may consider it when designing. Michael added that typically for townhomes at this scale the firm has typically not been created gated communities. Victoria stated that the neighboring communities are typically not gated either but the question is asking for the design team to having safety in mind to which Kasia replied that they will. Michael added there will be a fence in the rear but they would prefer not to have one along the street frontage and urged the neighbors to consider it. Victoria stated that she typically prefers no fence.

- Victoria stated she wished more community members have showed up and that she posted on Facebook and Next Door regarding this meeting.
- Michael stated that the team will share the recording and they are open to email questions if any arise. He also added that the firms website showcases similar projects if anyone had the interest to review.
- Victoria asked to clarify the proposed zoning resignation. Kasia apologized that she initially misspoke and said MR-3, but meant to say MR-2.
- Victoria stated that she thought this was a fine location for a townhouse development
- Another community question came in via message to Victoria: How many total parking spaces. Kasia answered: 20 total, 18 in parking garages and 2 surface guest parking spaces. Kasia noted that this is the max amount parking spaces allowed by zoning.
- Victoria asked about street tree planting. Kasia stated that more trees are required compared to what's existing and during the site development the additional trees will be planted along the street frontage to meet the zoning regulations.
- Victoria asked if the existing topography along the street frontage be graded? Kasia stated that no, the frontage topography will remain intact, just more trees will be planted.
- Victoria received another question from a neighbor regarding the proposed site lighting. Kasia stated that the proposed site plan is not developed to the extent to show site lighting yet, but it will provide what's required by Municode regarding site lighting and additionally the units will have decorative porch lights and lights at the rear garages. Victoria asked to consider if the team could consider night sky friendly lighting and Kasia said that the team would and the team will add a note to the site plan before submission regarding site lighting.
- Victoria received last question to relay: if the team has received any response to the notices that they sent out. Kasia said that she has not and asked Michael if he has but he also stated that no one got in touch with him.

--- End of Meeting Minutes ---

G + G ARCHITECTS

ARCHITECTURE INTERIORS PLANNING

February 18, 2020

DeKalb County
Department of Planning and Sustainability
1300 Commerce Drive
Decatur, GA 30030
404-371-2000

Rezoning Application - 2382 Lawrenceville Hwy
Current Zoning: OI | Proposed Zoning: MR-2

SUMMARY OF PROPOSED PROJECT

This Application seeks the rezoning, from OI to MR-2 of the parcel totaling 0.81 acres of previously developed land located in 18th District of DeKalb County, parcel number 18 116 01 031 with frontage on Lawrenceville Highway, to permit the development of single family attached homes.

The proposed parcel development plan provides for 9 single family attached homes with a private rear driveway accessed from Lawrenceville Highway via an existing, but relocated curb cut shared with adjacent neighbor and governed by access easement agreement. Each home will be approx. 2,000 sf of heated space with a double-car garage accessed from the rear drive.

935 MYRTLE STREET N.E. ATLANTA . GEORGIA . 30309 WWW.GG-ARCHITECTS.COM T 404 . 875 . 7751 F 404 . 875 . 9266 **G + G**ARCHITECTS

ARCHITECTURE INTERIORS PLANNING

DOCUMENTED IMPACT ANALYSIS

A. Whether the zoning proposal is in conformity with the policy and intent of the Comprehensive Plan:

The proposed rezoning is consistent with the written policies in the Comprehensive Plan with regard to promote redevelopment of declining commercial corridors and to improve the function and aesthetic appeal of more stable commercial corridors.

The land use imposed on this parcel is Commercial Redevelopment Corridor (CRC). Based on DeKalb County Comprehensive Plan 2035, page 70, townhomes are one of the primary uses designated for. This Application is therefore in compliance with the adopted Land Use Plan and consistent with the purpose and intent of the MR-2 designation, while the Subject Property is appropriate for the proposed development.

B. Whether the zoning proposal will permit a use that is suitable in view of the use and development of adjacent and nearby properties:

The proposed single-family development is compatible in view of the adjacent and nearby uses. The single-family units will provide needed variety to the residential opportunities in the area. The locational advantage of the neighborhood as a hub for business, retail and entertainment attracted medium density development in recent decades driving the potential for developments such as is proposed.

C. Whether the property to be affected by the zoning proposal has a reasonable economic use as currently zoned:

The current site is a vacant parking lot offering little economic use while the triangle shaped buildable area renders this site undevelopable for many commercial uses, maintaining it unutilized.

D. Whether the zoning proposal will adversely affect the existing use of usability of adjacent or nearby properties.:

There will not be any adverse effect upon the use or usability of adjacent or nearby properties. The future residents of the subject may help support the amenity uses in the adjacent development through association

G + G ARCHITECTS

ARCHITECTURE INTERIORS PLANNING

membership. The existing residential uses to the north-west of the site will benefit from proposed tree cover on Subject Property, mitigating traffic noise from Lawrenceville Highway.

E. Whether there are other existing or changing conditions affecting the use and development of the property which give supporting grounds for either approval or disapproval of the zoning proposal:

The neighborhood character is predominately small commercial along Lawrenceville Highway surrounded by suburban single-family homes. The proposed development is appropriate for the area and will fit well into the character of the neighborhood. The architecture of the proposed development is intended to be in keep with the existing transitional style of the adjacent properties.

There is little land available in the corridor that is not developed at near its economic limit. This development will have negligible effects on balance of land use.

The proposed use is suitable as there is only a limited triangle shaped buildable area available with steep frontage topography all best served by a single-family development. Single-family development has the most flexibility to adapt to existing site conditions while providing much needed density along Lawrenceville corridor.

As the proposed development will be located in the central, currently asphalt-paved area of the property, the existing boundary and setback trees will be preserved.

F. Whether the zoning proposal will adversely affect historic building, sites, districts, or archaeological resources.:

There proposed development will not adversely affect the historic building or sites in the area or have an impact on nay archeological resources.

G. Whether the zoning proposal will result in a use which will or could cause excessive or burdensome use of existing streets, transportation facilities, utilities, or schools.:

This development will have negligible effects on existing street, public transportation, utilities or local schools as it will consist of only 9 single family residences.

G + G ARCHITECTS

ARCHITECTURE INTERIORS PLANNING

H. Whether the zoning proposal adversely impacts the environment or surrounding natural resources:

As the current use of the site is a vacant parking lot lacking tree coverage and contributing to a heat island effect, the proposed use will enhance the built and natural environment of the area with water runoff mitigation, landscaping, and planting of several new trees.

CONCLUSION

The proposed Rezoning Application is consistent with the intent of the Comprehensive Plan and compatible with the surrounding properties and uses. It will result in an improvement to the existing conditions and property values in the area. Thus, the Applicant respectfully requests the approval of the rezoning request.

Best regards,

Michael Gamble

935 Myrtle St NE Atlanta, GA 30309 404.875.7751 - 2# mgamble@gg-architects.com



404.371.2155 (o) 404.371.4556 (f) DeKalbCountyGa.gov Clark Harrison Building 330 W. Ponce de Leon Ave Decatur, GA 30030

Chief Executive Officer

DEPARTMENT OF PLANNING & SUSTAINABILITY

Director

Michael Thurmond

Notary Public

REZONE APPLICATION AUTHORIZATION

Andrew A. Baker, AICP

Completion of this form is required if the individual making the request is <u>not</u> the owner of the property.
DATE: 1/22/21
CHECK TYPE OF APPLICATION:
() LAND USE PLAN
(X) REZONE
() MINOR MODIFICATION
TO WHOM IT MAY CONCERN:
(1) (WE), HAIDER SULTAH
(Name of owner(s))
being (owner)/(owners) of the property described below or attached hereby delegate authority to
Michael Gamble, Gamble + Gamble Architects
(Name of Applicant or Agent Representing Owner)
to file an application on (my) / (our) behalf.
$\cdot \cap$
Therewas I have
Notary Public Owner
QUAKEISHA THOMASON
NOTARY PUBLIC
Notary Public State of Georgia My Comm. Expires Dec. 4, 2023

Owner

DISCLOSURE OF CAMPAIGN CONTRIBUTION

In accordance with the Conflict of Interest in Zoning Act, OCGA Chapter 36-67A, the following questions must be answered.

Have you, the applicant, made \$250.00 or more in campaign contribution to a local government official within two years immediately preceding the filling of this application?

No V.

if the answer is yes, you must file a disclosure report with the governing authority of DeKalb County showing:

- The name and official position of the local government official to whom the campaign 1. contribution was made.
- The dollar amount and description of each campaign contribution made during the two years immediately preceding the filing of this application and the date of each such contribution.

The disclosure must be filed within 10 days after the application is first filed and must be submitted to the C.E.O. and to the Board of Commissioners of DeKalb County, 1300 Commerce Drive, Decatur, GA 30030.

QUAKEISHA THOMASON NOTARY PUBLIC Dekalb County State of Georgia My Comm. Expires Dec. 4, 2023 Signature of Applicant /Date

Check one: Owner Agent

Expiration Date/ Seal

*Notary seal not needed if answer is "no".



DISCLOSURE OF CAMPAIGN CONTRIBUTION

In accordance with the Conflict of Interest in Zoning Act, OCGA Chapter 36-67A, the following questions must be answered.
Have you, the applicant, made \$250.00 or more in campaign contribution to a local government official within two years immediately preceding the filling of this application?
YesNo*
If the answer is yes, you must file a disclosure report with the governing authority of DeKalb County showing:
 The name and official position of the local government official to whom the campaign contribution was made.
 The dollar amount and description of each campaign contribution made during the two years immediately preceding the filing of this application and the date of each such contribution.
The disclosure must be filed within 10 days after the application is first filed and must be submitted to the C.E.O. and to the Board of Commissioners of DeKalb County, 1300 Commerce Drive, Decatur, GA 30030.
Notary Signature of Applicant /Date
Check one: Owner Agent
Expiration Date/ Seal
*Notary seal not needed if answer is "no".

P:Current Planning/Forms/Appl Forms 2018/Rezone

COPYRIGHT 2019 DIVERSIFIED TECHNICAL GROUP, LLC THIS DRAWING AND ITS REPRODUCTIONS ARE THE PROPERTY OF THE SURVEYOR AND MAY NOT BE REPRODUCED, PUBLISHED OR USED IN ANY WAY WITHOUT THE WRITTEN CONSENT OF THE SURVEYOR.

NO DEVELOPMENT PROPOSED AT THIS TIME AND NO RIGHT OF WAY DEDICATION PROPOSED

TECHNICAL SURVEYORS - LAND PLAI

0

DATE DRAWN CHECKED 12/20/17 J.S.S. J.S.S. SCALE 1"= 30' SHEET TITLE

Proposed Conditions

PROJECT NUMBER 17264-D DRAWING NUMBER SHEET 3 OF 3

GRAPHIC SCALE

30 15 0

AP 22107



PROJECT DESCRIPTION

REZONING FROM OI TO MR-2 TO DEVELOP PARCEL RESIDENTIAL COMPLEX OF (9) NINE 3-STORY TOWNHOMES W/ ENTRANCES FRONTING LAWRENCEVILLE HIGHWAY AND 2-CAR GARAGES ACCESSIBLE FROM REAR PRIVATE DRIVEWAY.

SITE & PROJECT INFORMATION

PARCEL	18 116 01 031
CURRENT ZONING	OI
LAND USE	CRC
PROPOSED ZONING	MR-2
SITE NET AREA:	35,400 SF
	0.81 ACRES
MAX. DWELLINGS PER ACRE	12
PROPOSED DWELLING COUNT	9
I .	

SETBACKS:

- FRONT - PER ARTICLE 5 - EXIST. STREET ARTERIAL / COLLECTOR - TOTAL WIDTH 16 FT LANDSCAPE STRIP - 10 FT SIDEWALK - 6 FT SUPPLEMENTAL ZONE - NONE - REAR (WITHOUT AN ALLEY) 1*5* FT N/A - SIDE (INTERIOR LOT)

LOT COVERAGE & OPEN SPACE:

EACH INDIVIDUAL DWELLING FOOTPRINT (SF)	934.55 SF
LOT COVERAGE, TOTAL (SF) BUILDINGS DRIVEWAY SIDEWALKS	20,862 8,411 9,166 3,285
PERMEABLE / SOFTSCAPE (SF)	14,538
LOT COVERAGE MAX. ALLOWED	59% 85%
OPEN SPACE MIN. REQUIRED	50% 1 <i>5</i> %

DWELLING SIZE:

MIN. DWELLING SIZE PERMITTED	1,000 S
DWELLING HEATED SF	2,400 \$
TOTAL PROPOSED HEATED SF	21,600 S
PROPOSED FAR	0.61

BUILDING HEIGHT:

MAX ALLOWED HEIGHT	3-STORY/45 FEET
PROPOSED HEIGHT	3-STORY/43 FEET

+ STAIR TO ROOF DECK ONLY @ 4TH LEVEL

PARKING:

PROPOSED PARKING PER DWELLING 2 (2-CAR GARAGE PER UNIT)

GUEST SURFACE PARKING	2
TOTAL PARKING PROVIDED	20

AS NOTED

LAND LOT

116

18TH

DISTRICT

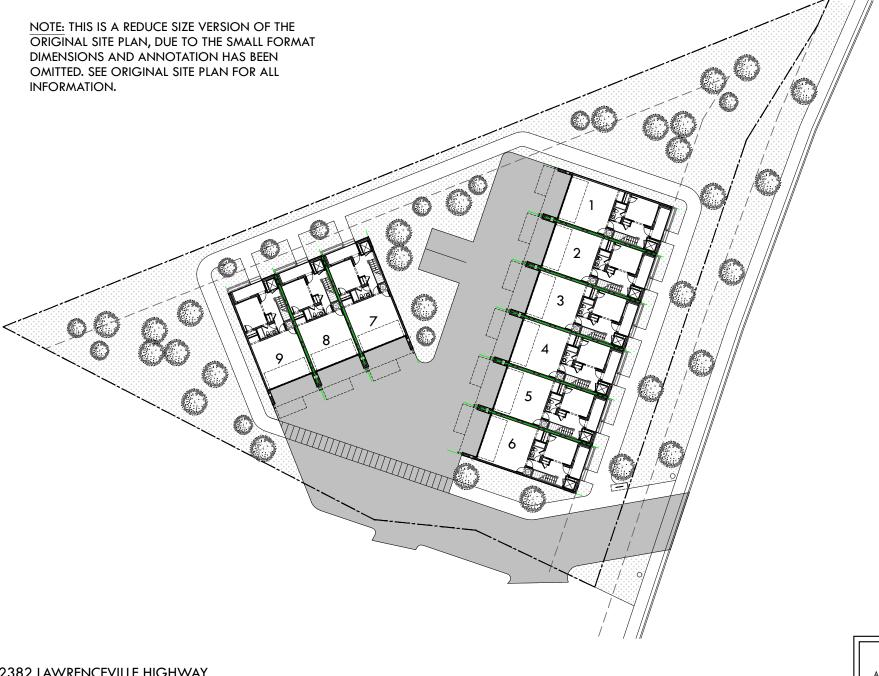
FEBRUARY 25, 2021

COVER SHEET & SITE PLAN





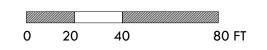
OWNHOME Y | DECATUR, APPLICATION VRENCE CEVILLE HV EZONING RENC R 2382



2382 LAWRENCEVILLE HIGHWAY

REDUCED SITE PLAN - REZONING - PROPOSED

SCALE: 1:40 DATE:2021.02.18



G+G ARCHITECTURE INTERIORS CREATIVE

935 MYRTLE STREET N.E. ATLANTA . GEORGIA . 30309 WWW.GG-ARCHITECTS.COM 404 . 875 . 7751 TEL 404 . 875 . 9266 FAX

EXHIBIT "A"

Legal Description

2372 and 2382 Lawrenceville Hwy Tracts 1 and 2

All that tract or parcel of land lying and being in Land Lot 116, District 18, Dekalb county, Georgia and being more particularly described as follows:

Beginning at a point at the Westerly Right of Way of Lawrenceville Highway with the intersection of the Centerline of Harcort Drive;

Thence continuing in a Southerly direction along the Westerly Right of Way of Lawrenceville Highway (R/W Varies) 261.42 feet to the TRUE POINT OF BEGINNING;

Thence continuing along said Right of Way along the arc of a curve in a counter clockwise direction 12.92 feet (said curve having a radius of 1432.48' and a chord of S 24°14'50" W – 12.92) to a point;

Thence continuing along said Right of Way S 31°51'12"W a distance of 55.91 feet to a point; Thence continuing along said Right of Way S 18°45'07"W a distance of 250.86 feet to a point; Thence continuing along said Right of Way S 71°41'47"E a distance of 8.30 feet to a point;

Thence along an arc of a curve clockwise 227.79 feet (said curve having a radius of 3276.16 and a chord of S $20^{\circ}34'29''$ W - 227.74) to a point;

Thence leaving said Right of Way N 59°11'27" W a distance of 248.14 feet to a point;

Thence N 24°30'00" E a distance of 143.00 feet to a point;

Thence N 69°30'00" W a distance of 165.12 feet to a point;

Thence N 68°17'00" E a distance of 534.00 feet to a point

on the Westerly Right of Way of Lawrenceville Highway and the point of beginning.

Said Tract Containing 108,612 sq. ft / 2.49 Acres

Legal Description

2372 Lawrenceville Hwy Tract 1

All that tract or parcel of land lying and being in Land Lot 116, District 18, Dekalb county, Georgia and being more particularly described as follows:

Beginning at a point at the Westerly Right of Way of Lawrenceville Highway with the intersection of the Centerline of Harcort Drive;

Thence continuing in a Southerly direction along the Westerly Right of Way of Lawrenceville Highway (R/W Varies) 527.09 feet to the TRUE POINT OF BEGINNING;

Thence continuing along said Right of Way S 18°45'07"W a distance of 54.01 feet to a point;

Thence continuing along said Right of Way S 71°41'47"E a distance of 8.30 feet to a point;

Thence along an arc of a curve clockwise 227.79 feet (said curve having a radius of 3276.16 and a chord of S $20^{\circ}34'29''$ W - 227.74) to a point;

Thence leaving said Right of Way N 59°11'27" W a distance of 248.14 feet to a point;

Thence N 24°30'00" E a distance of 143.00 feet to a point;

Thence N 69°30'00" W a distance of 165.12 feet to a point;

Thence N 68°17'00" E a distance of 163.07 feet to a point;

Thence S 62°32'31" E a distance of 174.04 feet to a point;

Thence S 83°58'36" E a distance of 42.78 feet to a point;

Thence S 64°26'53" E a distance of 54.89 feet to a point on the Westerly Right of Way of Lawrenceville Highway and the point of beginning.

Said Tract Containing 73,210 sq. ft / 1.68 Acres

Legal Description

2382 Lawrenceville Hwy Tract 2

All that tract or parcel of land lying and being in Land Lot 116, District 18, Dekalb county, Georgia and being more particularly described as follows:

Beginning at a point at the Westerly Right of Way of Lawrenceville Highway with the intersection of the Centerline of Harcort Drive;

Thence continuing in a Southerly direction along the Westerly Right of Way of Lawrenceville Highway (R/W Varies) 261.42 feet to the TRUE POINT OF BEGINNING;

Thence continuing along said Right of Way along the arc of a curve in a counter clockwise direction 12.92 feet (said curve having a radius of 1432.48' and a chord of S 24°14'50" W – 12.92) to a point;

Thence continuing along said Right of Way S 31°51'12"W a distance of 55.91 feet to a point; Thence continuing along said Right of Way S 18°45'07"W a distance of 196.84 feet to a point being the TRUE POIJT OF BEGINNING.

Thence N 64°26'53" W a distance of 54.89 feet to a point;

Thence N 83°58'36" W a distance of 42.78 feet to a point;

Thence N 62°32'31" W a distance of 174.04 feet to a point;

Thence N 68°17'00" E a distance of 370.92 feet to a point

on the Westerly Right of Way of Lawrenceville Highway and the point of beginning.

Said Tract Containing 35,402 sq. ft / 0.81 Acres

404.371.2155 (o) 404.371.4556 (f) DeKalbCountyGa.gov Clark Harrison Building 330 W. Ponce de Leon Ave Decatur, GA 30030

Chief Executive Officer
Michael Thurmond

DEPARTMENT OF PLANNING & SUSTAINABILITY

Director

Andrew A. Baker, AICP

PRE-APPLICATION FORM REZONE, SPECIAL LAND USE PERMIT, MODIFICATION, AND LAND USE

(Required prior to filing application: signed copy of this form must be submitted at filing)



WHAT TO KNOW BEFORE YOU FILE YOUR APPLICATION

Pre-submittal Community Meeting:X Review Calendar Dates:X PC: 5/04/21 BOC:
_5/27/21 Letter of Intent: _XImpact Analysis:X Owner Authorization(s):X Campaign
Disclosure:X Zoning Conditions:X Community Council Meeting: _4/20/21 Public
Notice, Signs:X Tree Survey, Conservation:X Land Disturbance Permit (LDP): _NA-
not fee-simple Sketch Plat:X Bldg. Permits: Fire Inspection:
Business License: State License: Lighting Plan: Tent Permit:
Submittal Format: NO STAPLES, NO BINDERS PLEASE
Deadline for hosting community meeting is 2/24/21 (must have 15 days notice) Filing Deadline is 2/25/21 Review of Site Plan
Density: _X 12 units per acre Density Bonuses:X Mix of Uses: _na Open Space:
15% Enhanced Open Space: Setbacks: frontX sidesX side cornerX
rearX Lot Size:X Frontage:X Street Widths:X Landscape
Strips:X Buffers:X Parking Lot Landscaping:X Parking - Auto:X
Parking - Bicycle:X Screening:X Streetscapes:X Sidewalks:
Fencing/Walls:X Bldg. Height: Bldg. Orientation: Bldg. Separation: Bldg.
Materials:X Roofs: Fenestration:X Façade Design:X Garages:
Pedestrian Plan: Perimeter Landscape Strip:X
Possible Variances:applicant indicates may need variance to maximum front yard setback based on
topography
Comments: _Review private drive requirements in article 5. Review max. length of building and
fenestration/jogs. Verify min. and max parking requirements. Applicant may provide density bonuses to
increase density (max density allowed in CRC policy is 18 units per acre) Applicant indicates streetscape
requirements are already met with existing driveway and street trees. Verify parking lot landscaping and
perimeter parking lot landscaping.



Planner:Jo	Planner:John ReidDate1/2		_
	Filing Fees		
REZONING:	RE, RLG, R-100, R-85, R-75, R-60, MHP, RSM, MR-1 RNC, MR-2, HR-1, HR-2, HR-3, MU-1, MU-2, MU-3, MU-4, MU-5 OI, OD, OIT, NS, C1, C2, M, M2	\$500.00 \$750.00 \$750.00	
	AP AMENDMENT ND USE PERMIT	\$500.00 \$400.00	