

DeKalb County Department of Planning & Sustainability

330 Ponce De Leon Avenue, Suite 500 Decatur, GA 30030 (404) 371-2155 / plandev@dekalbcountyga.gov



Michael Thurmond Chief Executive Officer

Planning Commission Hearing Date:May 4, 2021Board of Commissioners Hearing Date:May 27, 2021

STAFF ANALYSIS

Case No.:	Z-21-1244669	Agenda #: N3
Location/ Address:	The north side of Jamieson Place and the west side of Market Street, at 3720 Jamieson Place in Clarkston, Georgia.	Commission District: 4 Super District: 6
Parcel ID:	18 067 03 011	
Request:	To rezone properties from R-85 (Residential-Mea Residential Mix) District to construct single-famil	
Property Owner:	Jose Ramos	
Applicant/Agent:	Amanda Woodruff	
Acreage:	.44	
Existing Land Use:	Vacant Single-Family home and accessory building	ng.
Surrounding Properties:	Apartments (Fox Trail Apartments) to the west, a across Jamieson Place (Masjid Al-Momineen of S family detached homes to the north and east.	
Adjacent Zoning:	North: NA City of Clarkston South: OIT and R-8 West: NA City of Clarkston	5 East: NA City of Clarkston
Comprehensive Plan:	SUB (Suburban) Consistent X	Inconsistent
Proposed Density: 6.8 uni Proposed Units/Square Ft.: townhomes. Proposed Lot Coverage: NA	3 single-family attached Existing Units/ home and acce	Square Feet: Vacant single-family ssory building

Staff Recommendation: FULL CYCLE DEFERRAL

ZONING HISTORY

Based on DeKalb County records, it appears that the R-85 zoning of the property has not changed since adoption of the first *Zoning Ordinance* and map in 1956.

PROJECT ANALYSIS

The subject property comprises .44 acres on the north side of Jamieson Place and the west side of Market Street at 3720 Jamieson Place in Clarkston, Georgia. The site contains a vacant single-family structure and accessory building. The site is flat and contains some mature trees along a portion of the Jamieson Place frontage and along the north property line abutting a single-family subdivision to the north. The subject property has access to Jamieson Place and Market Street which are two-lane local residential streets with no sidewalks or curb and gutter along Jamieson Place or Market Street.

The submitted site plan shows three single-family attached townhomes at a density of 6.8 units per acre (three residential units divided by .44 acres) with three-story building heights. Based on the submitted conceptual elevations, stucco buildings with a significant number of windows are proposed which appear to comply with the building material requirements of the *Zoning Ordinance*.

As submitted, the proposal appears to be deficient in zoning compliance details, which limits the ability to fully assess this proposal. The RSM district allows a base density of four units per acre, with densities up to 8 units per acre if density bonus qualifications are met. To achieve a density of 6.8 units per acre, as desired by the applicant, the application and site plan would need to provide public improvements such as, but not limited to pocket parks, public art, or enhanced open space as per the requirements in Article 2 of the *Zoning Ordinance*. In order to qualify for density bonuses, the project would have to be a fee-simple lot subdivision (i.e. land underneath and outside the building is owned by an individual property owner and creates individual lots for each of the townhome unit), which has not been clarified in the application. Moreover, the submitted concept plan does not indicate how the density bonuses would be achieved. Sidewalks and street trees along Jamieson Place and Market Street as well as 20% open space is also required by the *Zoning Ordinance*, but the site plan does not appear to show compliance. The concept plan does not show the front, side, and rear building setbacks so it cannot be determined if there is compliance with the *Zoning Ordinance*. Additionally, the plan should be revised to provide a 20-foot wide undisturbed transitional buffer along the north property which abut single-family residential homes to provide additional compatibility.

Surrounding uses include an apartment complex (Fox Trail apartments) to the west; a place of worship (Masjid Al-Momineen of Stone Mountain) to the south across Jamieson Place; and single-family detached subdivisions to the north and east. Building heights in the surrounding area are predominantly two-stories. The applicant is proposing a three-story building to allow vehicles to be located in a first floor two-car garage. Given the small number of units proposed and that cars in a first floor two-car garage would enhance the streetscape by limiting views of parked automobiles, it appears that the proposed three-story buildings could be compatible with the surrounding two-story buildings provided there is compliance with the minimum building setbacks of the zoning ordinance and a 20-foot transitional buffer is installed along the north property line abutting an existing single-family subdivision. The properties to the north, west, and east (across Market Street) are within the jurisdiction of the City of Clarkston and therefore have no designated zoning district in DeKalb County's unincorporated jurisdiction.

<u>Supplemental Requirements</u> There are no supplemental regulations in the zoning ordinance for single-family attached homes.

Compliance with District Standards:

STANDARD	RSM REQUIREMENT	EXISTING/PROPOSED	COMPLIANCE
MAX DENSITY	4-8 units per acre	6.68 units per acre with enhanced open space and public art density bonus.	Undetermined. The site plan needs to clarify what type of density bonuses are being provided to qualify for proposed densities above four units per acre as required in Article 2 of the zoning ordinance.
LOT WIDTH	25 feet	Not indicated. Applicant has not indicated if these are fee-simple lots or condos.	Undetermined based on concept plan. Non- compliance will necessitate variances.
LOT AREA	1000 s.f.	Not indicated. Applicant has not indicated if these are fee simple lots or condos.	
MAX. LOT COVERAGE	70%	Not indicated	Undetermined based on concept plan. Non- compliance will necessitate variances.
FRONT SETBACK	20 feet from Jamieson Place and Market Street	Not indicated	Undetermined based on concept plan. Non- compliance will necessitate variances.
REAR SETBACK	20 ft.	Not indicated	Undetermined based on concept plan. Non- compliance will necessitate variances.
SIDE SETBACK	0 ft	0 feet	Yes

BUILDING MATERIALS	All building facades shall consist of at least 80% brick, stone, glass, decorative concrete, fiber cement siding, or hard coat stucco, or combination thereof.	Conceptual elevations appear to comply.	Yes
MAX. BLDG. HEIGHT	45 feet or three stories, whichever is less	Three stories.	Yes
MIN UNIT SIZE	1,200 s.f.	Not indicated	Undetermined based on concept plan. Non-compliance will necessitate variances.
MIN OPEN SPACE	None required since site is less than 5 acres and less than 36 residential units.	Not indicated	Yes, but providing 20% open space would provide more compatibility with surrounding properties.
TRANSITIONAL BUFFER	None required since abuts properties in City of Clarkston.	None required. Since property abuts a single- family subdivision to the north, a 20 foot wide buffer is recommended along the north property line to provide compatibility.	Yes , but 20 ft buffer is recommended along north property line to provide compatibility with abutting single-family subdivision.
PARKING	Min of 5 spaces (1.5 spaces per dwelling unit plus .25 spaces per unit for guest parking) Max of 9 spaces Three (3) spaces per dwelling unit, plus one-quarter (0.25) space per dwelling unit to accommodate guest parking	6 spaces (includes one space in garage and one on driveway).	Yes. Yes

SIDEWALKS AND STREETSCAPING	5-ft. sidewalk and 6-ft. landscape strip, with street trees 30 ft. on center along Jamieson Place and Market Street frontage.	Not shown on plan	No. Non-compliance will necessitate variances.
STREET LIGHTS AND PEDESTRIAN LIGHTS	Street lights shall be installed along public right of way within the landscape strip spaced at a maximum distance of 100 ft on center. Pedestrian lights shall be installed along public right of way at a maximum distance of 40 ft on center.	Information not provided	No. Non-compliance will necessitate a variances.
INTERNAL SIDEWALKS	Pedestrian access shall be provided from all parking areas directly to a public sidewalk.	Internal sidewalks not shown on plan	No. Non- compliance will necessitate variances.

LAND USE AND ZONING ANALYSIS

Section 27-7.3.5 of the Zoning Ordinance, "Standards and factors governing review of proposed amendments to the official zoning map" states that the following standards and factors shall govern the review of all proposed amendments to the zoning maps.

A. Whether the zoning proposal is in conformity with the policy and intent of the comprehensive plan:

Based on the information and site plan, it cannot be determined if the proposed rezoning request is consistent with the policies and strategies of the Suburban Character Area to protect stable neighborhoods from incompatible development (Suburban Policy #1). It appears that single-family attached townhomes would provide an appropriate transitional land use between the place of worship and apartments to the west and south and the single-family detached subdivisions to the north and east. Given the small number of units proposed and that a first floor two-car parking garage would enhance the streetscape by limiting views of parked automobiles, it appears that the proposed three-story buildings could be compatible with the surrounding area's two-story building heights if there is compliance with minimum building setbacks and a 20-foot wide buffer is provided along the north property line abutting a single-family subdivision. However, the plan needs to provide required density bonuses to achieve the desired 6.8 units per acre as required by the RSM zoning requirements. These and other details need to be provided to ensure that the plan is conforming to the RSM zoning standards and is compatible with surrounding properties.

B. Whether the zoning proposal will permit a use that is suitable in view of the use and development of adjacent and nearby properties:

Based on the submitted information, it appears that single-family attached townhomes would provide an appropriate transitional land use between the place of worship and apartments to the west and south and the single-family detached subdivisions to the north and east. Based on the submitted conceptual elevations, stucco buildings with a significant number of windows are proposed which appears to be compatible with surrounding properties. Given the small number of units proposed and that a first floor two-car parking garage would enhance the streetscape by limiting views of parked automobiles, it appears that the proposed three-story buildings could be compatible with the surrounding area's two-story building heights if there is compliance with minimum building setbacks and a 20-foot wide buffer is provided along the north property line abutting a single-family subdivision. However, the plan needs to provide required density bonuses to achieve the desired 6.8 units per acre as required by the RSM zoning requirements. These and other details need to be provided to ensure that the plan is conforming to the RSM zoning standards and is compatible with surrounding properties.

C. Whether the property to be affected by the zoning proposal has a reasonable economic use as currently zoned:

It appears that the property may have a reasonable economic use as currently zoned R-85 since there is an existing single-family home and accessory building on the property.

D. Whether the zoning proposal will adversely affect the existing use or usability of adjacent or nearby property:

See responses to A and B above.

E. Whether there are other existing or changing conditions affecting the use and development of the property, which give supporting grounds for either approval or disapproval of the zoning proposal:

There are several details that need to be provided to ensure that the plan is conforming to the RSM zoning standards and is compatible with surrounding properties.

F. Whether the zoning proposal will adversely affect historic buildings, sites, districts, or archaeological resources:

Based on the submitted information, no historic buildings, sites, districts, or archaeological resources are located on the subject property or in the surrounding area.

G. Whether the zoning proposal will result in a use which will or could cause an excessive or burdensome use of existing streets, transportation facilities, utilities, or schools:

There has been no indication from reviewing departments and agencies that the proposal could cause excessive use of utilities, transportation facilities, or schools. The applicant will need to obtain a sewer capacity letter from the Department of Watershed Management to verify if sewer capacity is available.

H. Whether the zoning proposal adversely impacts the environment or surrounding natural resources:

The proposed development is not expected to have unusual impacts on the natural environment.

Planning and Sustainability Department Recommendation: FULL CYCLE DEFERRAL

Based on the information and site plan, it cannot be determined if the proposed rezoning request is consistent with the policies and strategies of the Suburban Character Area to protect stable neighborhoods from incompatible development (Suburban Policy #1). It appears that single-family attached townhomes would provide an appropriate transitional land use between the place of worship and apartments to the west and south and the single-family detached subdivisions to the north and east. The applicant is proposing a three-story building height to allow for a two-car garage on the first floor. Given the small number of units proposed and that a first floor two-car parking garage would enhance the streetscape by limiting views of parked automobiles, it appears that the proposed three-story buildings could be compatible with the surrounding area's two-story building heights if there is compliance with minimum building setbacks and a 20-foot wide buffer is provided along the north property line abutting a single-family subdivision. However, the plan needs to provide required density bonuses to achieve the desired 6.8 units per acre as required by the RSM zoning requirements. Additionally, there are several details that need to be provided to ensure that the plan is conforming to the RSM zoning standards and is compatible with surrounding properties as follows:

- 1. The plan needs to clarify what density bonuses are being provided to justify the proposed 6.8 dwelling units per acre as required by Article 2 of the zoning ordinance. Additionally, the plan needs to indicate if the proposed units are fee-simple or a condominium form of ownership; one fee-simple lots would qualify for the provision of density bonuses.
- 2. The plan needs to provide sidewalks and street trees along Jamieson Place and Market Street as well as 20% open space as required by the zoning ordinance. The plan needs to show compliance with minimum building size, minimum building setbacks, and other requirements of the RSM zoning district as outlined in the compliance table of the staff report.
- 3. The plan should be revised to provide a 20-foot wide undisturbed transitional buffer along the north property which abut single-family residential to provide additional compatibility.

Therefore, the Planning and Sustainability Department recommends full cycle deferral to allow the opportunity for the applicant to address Staff's concerns.

Attachments:

- 1. Public Works Department Comments
 - a. Land Development Division
 - b. Traffic Engineering Division
- 2. Watershed Management Department Comments
- 3. Board of Health Comments
- 4. Board of Education Comments
- 5. Application
- 6. Site Plan
- 7. Zoning Map
- 8. Aerial Photograph

9. Photographs



DEKALB COUNTY GOVERNMENT PLANNING DEPARTMENT DISTRIBUTION FORM

1

NOTE: PLEASE RETURN ALL COMMENTS VIA EMAIL OR FAX TO EXPEDITE THE PROCESS TO MICHELLE M ALEXANDER <u>mmalexander@dekaibcountyga.gov</u> OR JOHN REID <u>IREID@DEKALBCOUNTYGA.GOV</u>

COMMENTS FORM: PUBLIC WORKS WATER AND SEWER

Case No.: <u>Z-21-1244669</u>	
Parcel I.D. #: <u>18-067-03-011</u>	
Address: <u>_3720 Jamieson Place</u>	
Clarkston, Georgia	
WATER:	
Size of existing water main: <u>6" DI & 8" DI Water Main</u>	_(adequate/inadequate)
Distance from property to nearest main: <u>Adjacent to Property</u>	
Size of line required, if inadequate: <u>N/A</u>	
SEWER:	
Outfall Servicing Project: <u>Indian Creek Basin</u>	
Is sewer adjacent to property: Yes () No (X) If no, distance t <u>property</u>	o nearest line: <u>Approximately 107 feet Southeast of</u>
Water Treatment Facility: <u>Snapfinger Creek WTF</u>	_ () adequate () inadequate
Sewage Capacity; <u>*</u> (MGPD)	Current Flow: <u>21.77</u> (MGPD)
COMMENTS:	
* Please note that the sewer capacity has not been reviewed or approve must be completed and submitted for review. This can be a lengthy pr	ed for this project. A Sewer Capacity Request (SCR) occess and should be addressed early in the process.
Sewer capacity respicted Creek, December 2020 ma	Upper Snapfinger D. DT
Signs	ature: arko



DEKALB COUNTY GOVERNMENT PLANNING DEPARTMENT DISTRIBUTION FORM

The following areas below may warrant comments from the Development Division. Please respond accordingly as the issues relate to the proposed request and the site plan enclosed as it relates to Chapter 14. You may address applicable disciplines.

DEVELOPMENT ANALYSIS:

Transportation/Access/Row

Consult the Georgia DOT as well as the DeKalb County Transportation Department prior to land development permit. Verify widths from the centerline of the roadways to the property line for possible right-of-way dedication. Improvements within the right-of-way may be required as a condition for land development application review approval. Safe vehicular circulation is required. Paved off-street parking is required.

Storm Water Management

<u>Compliance with the Georgia Stormwater Management Manual, DeKalb County Code of</u> <u>Ordinances 14-40 for Stormwater Management and 14-42 for Storm Water Quality Control, to</u> <u>include Runoff Reduction Volume where applicable is required as a condition of land</u> <u>development permit approval. Use Volume Three of the G.S.M.M. for best maintenance</u> <u>practices. Use the NOAA Atlas 14 Point Precipitation Data set specific to the site.. Recommend</u> <u>Low Impact Development features/ Green Infrastructure be included in the proposed site design</u> <u>to protect as much as practicable the statewaters and special flood hazard areas.</u>

Flood Hazard Area/Wetlands

The presence of FEMA Flood Hazard Area was not indicated in the County G.I.S. mapping records for the site; and should be noted in the plans at the time of any land development permit application. Encroachment of flood hazard areas require compliance with Article IV of Chapter 14 and FEMA floodplain regulations.

• Landscaping/Tree Preservation

Landscaping and tree preservation plans for any building, or parking lot must comply with DeKalb County Code of Ordinances 14-39 as well as Chapter 27 Article 5 and are subject to approval from the County Arborist.

• Tributary Buffer

State water buffer was not reflected in the G.I.S. records for the site. Typical state waters buffer have a 75' undisturbed stream buffer and land development within the undisturbed creek buffer is prohibited without a variance per DeKalb County Code of Ordinances 14-44.1.

• Fire Safety

<u>Plans for land development permit must comply with Chapter 12 DeKalb County Code for fire</u> <u>protection and prevention.</u>

Zoning Comments 4.19.21

N1. SR 8- GDOT review and permits required prior to DeKalb permitting. GDOT District 7: <u>juhatch@dot.ga/gov</u> Existing curb cut must be modified to come in at a 90 degree angle. Lawrenceville Hwy is a major arterial. Please see Chapter 5 of the Zoning Code and Section 14-190 of the Land Development Code for required infrastructure improvements. Dedicate 50 feet of right of way from centerline OR the amount to include all public infrastructure, whichever greater. Requires bike lanes (or multiuse path), 6-foot sidewalks, streetlights, 10-foot landscape strip.

N2. Private road must be brought up to current standards either as a road or a driveway. We have lots of problem with truck parking in the immediate area (the public part).

N3. Jamieson Place and Market Street both local residential. Please see Chapter 5 of the Zoning Code and Section 14-190 of the Land Development Code for required infrastructure improvements. Dedicate 27.5 feet of right of way from centerline OR the amount to include all public infrastructure, whichever greater. Requires 6-foot sidewalks, streetlights, 6-foot landscape strip. Reviewer will be looking at driveway placement in relationship with the intersection during the development review process- please maximize during design.

N4. No comments

N5. . SR 155- GDOT review and permits required prior to DeKalb permitting. GDOT District 7: <u>juhatch@dot.ga/gov</u> Flat Shoals Parkway is a major arterial. Please see Chapter 5 of the Zoning Code and Section 14-190 of the Land Development Code for required infrastructure improvements. Please be aware of the minimum number of access points for the number of units this road would serve. Complete a traffic signal warrant study at the intersection of Flat Shoals Pkwy at Woodberry Pkwy to include analysis on the number of required exit lanes. Dedicate 50 feet of right of way from centerline OR the amount to include all public infrastructure, whichever greater. Requires bike lanes (or multiuse path), 6foot sidewalks, streetlights, 10-foot landscape strip.

N6. South Indian Creek Road is classified as a collector street. Please see Chapter 5 of the Zoning Code and Section 14-190 of the Land Development Code for required infrastructure improvements. Dedicate 35 feet of right of way from centerline OR the amount to include all public infrastructure, whichever greater. Requires bike lanes (or multiuse path), 6-foot sidewalks, streetlights, 10-foot landscape strip.

DEKALB COUNTY

Board of Health

04/19/2021

- To: Mr. John Reid, Senior Planner
- From: Ryan Cira, Environmental Health Manager
- Cc: Alan Gaines, Technical Services Manager
- Re: Rezone Application Review

General Comments:

DeKalb County Health Regulations prohibit use of on-site sewage disposal systems for:

- multiple dwellings
- food service establishments
- hotels and motels
- commercial laundries
- funeral homes
- schools
- nursing care facilities
- personal care homes with more than six (6) clients
- child or adult day care facilities with more than six (6) clients
- residential facilities containing food service establishments

If proposal will use on-site sewage disposal, please contact the Land Use Section (404) 508-7900.

Any proposal, which will alter wastewater flow to an on-site sewage disposal system, must be reviewed by this office prior to construction.

This office must approve any proposed Food Service Operations, Tourist Accommodations, Body Art Studios, Swimming Pools and Water Parks prior to starting construction.

Public health recommends the inclusion of sidewalks to continue a preexisting sidewalk network or begin a new sidewalk network. Sidewalks can provide safe and convenient pedestrian access to a community-oriented facility and access to adjacent facilities and neighborhoods.

For a public transportation route, there shall be a 5ft. sidewalk with a buffer between the sidewalk and the road. There shall be enough space next to sidewalk for bus shelter's concrete pad installation. Recommendation: Provide trash can with liner at each bus stop with bench and monitor for proper removal of waste.

Since DeKalb County is classified as a Zone 1 radon county, this office recommends the use of radon resistant construction.

DeKalb County Board of Health 445 Winn Way – Box 987 Decatur, GA 30031 404.294.3700 • www.dekalbhealth.net

DeKalb County School District Development Review Comments

Submitted to:	DeKalb County	Case #: Parcel #:	Z-21-1244669 18-067-03-011
Name of Development: Location:	3720 Jamieson Place The north side of Jamieson Place and th	e west side of	Market Street.

Description: Three townhomes proposed on land currently occupied by two mobile homes.

Impact of Development: When fully constructed, this development would be expected to generate 1 students: 0 at Indian Creek Elementary School, 0 at Freedom Middle School, 0 at Clarkston High School, 1 at other DCSD schools, and 0 at private school. Enrollment at Clarkston HS is already above capacity. However, no impact is expected from this development

Current Condition of Schools	Indian Creek Elementary School	Freedom Middle School	Clarkston High School	Other DCSD Schools	Private Schools	Total
Capacity	1,200	1,251	1,190			
Portables	0	0	16			
Enrollment (Fcast. Oct. 2021)	849	1,116	1,513			
Seats Available	351	135	-323			
Utilization (%)	70.8%	89.2%	127.1%			
New students from development	0	0	0	1	0	1
New Enrollment	849	1,116	1,513			
New Seats Available	351	135	-323			
New Utilization	70.8%	89.2%	127.1%			

[Attend	Attend other		
	Home	DCSD	Private	
Yield Rates	School	School	School	Total
Elementary	0.0504	0.0961	0.0154	0.0540
Middle	0.0644	0.0454	0.0046	0.0381
High	0.0396	0.0175	0.0000	0.0190
Total	0.0514	0.0530	0.0067	0.0370
Student Calculations				
	3]		
Unit Type T	Η			
Cluster Clarkston H	ligh School			
<u> </u>	Attend	Attend other		
	Home	DCSD	Private	
Units x Yield	School	School	School	Total
Elementary	0.15	0.29	0.05	0.49
Middle	0.19	0.14	0.01	0.34
High	0.12	0.05	0.00	0.17
Total	0.46	0.48	0.06	1.00
	Attend	Attend other		
	Home	DCSD	Private	
Anticipated Students	School	School	School	Total
Indian Creek Elementary School	0	1	0	1
Freedom Middle School	0	0	0	0
Clarkston High School	0	0	0	0
Total	0	1	0	1

DEKALB COUNTY

Board of Health

- N.1 Z-21-1244664 18-116-01-031 2382 Lawrenceville Highway, Decatur, GA 30033 Commission District: 4 Super District: 6 Acreage: .81 acres
 - Please review general comments.
- N.2 CZ-21-12446688 15-096-02-002,009, -010, & 071, and 15-065-02-04 3138 Snapfinger Road, Decatur GA Commission District: 5 Super District: 3 Acreage: 6.89 acres
 Please review general comments.
- N.3 Z-21-1244669 18-067-03-011 3720 Jamieson Place, Clarkston, GA Commission District: 4 Super District: 6 Acreage: .44 acres
 - Septic installed October 22,1999
 - 1000 gallons

- Please review general comments.
- N.4 SLUP-19-1243861 15-041-01-152 2902 Cedar Trace Drive, Ellenwood, GA 30294 Commission District: 3 Super District: 6 Acreage: .4 acres
 - Please see general comments.
- N.5 Z-21-1244671 15-061-03-001 4743 Flat Shoals Pkwy, Decatur, GA 30034 Commission District: 03 Super District: 07 Acreage: 17.52 acres
 - Please review general comments.
- N.6 CZ-21-1244672 15-195-08-035 Stone Mountain, GA 30038 Acreage: 1.11 acres
 - Septic installed in surrounding area.
 - Please review general comments.

DeKalb County Board of Health

445 Winn Way – Box 987 Decatur, GA 30031 404.294.3700 • www.dekalbhealth.net



DEKALB COUNTY GOVERNMENT PLANNING DEPARTMENT DISTRIBUTION FORM

NOTE: PLEASE RETURN ALL COMMENTS VIA EMAIL OR FAX TO EXPEDITE THE PROCESS TO MICHELLE ALEXANDER <u>MMALEXANDER@DEKALBCOUNTYGA.GOV</u> OR JOHN REID JREID@DEKALBCOUNTYGA.GOV

COMMENTS FORM: PUBLIC WORKS TRAFFIC ENGINEERING

Case No.: Z-21-1244669 Parcel I.D. #: 1	8-067-03-011
Address: 3720	
CLARKSTON GA	
Adjacent R	oadway (s):
(classification)	(classification)
Capacity (TPD)	Capacity (TPD)
Latest Count (TPD)	Latest Count (TPD)
Hourly Capacity (VPH)	_ Hourly Capacity (VPH)
Peak Hour. Volume (VPH)	Peak Hour. Volume (VPH)
Existing number of traffic lanes	Existing number of traffic lanes
Existing right of way width	Existing right of way width
Proposed number of traffic lanes	Proposed number of traffic lanes

Please provide additional information relating to the following statement.

Proposed right of way width _____

According to studies conducted by the Institute of Traffic Engineers (ITE) <u>6/7TH</u> Edition (whichever is applicable), churches generate an average of fifteen (15) vehicle trip end (VTE) per 1, 000 square feet of floor area, with an eight (8%) percent peak hour factor. Based on the above formula, the ______square foot place of worship building would generate ______vehicle trip ends, with approximately ______peak hour vehicle trip ends.

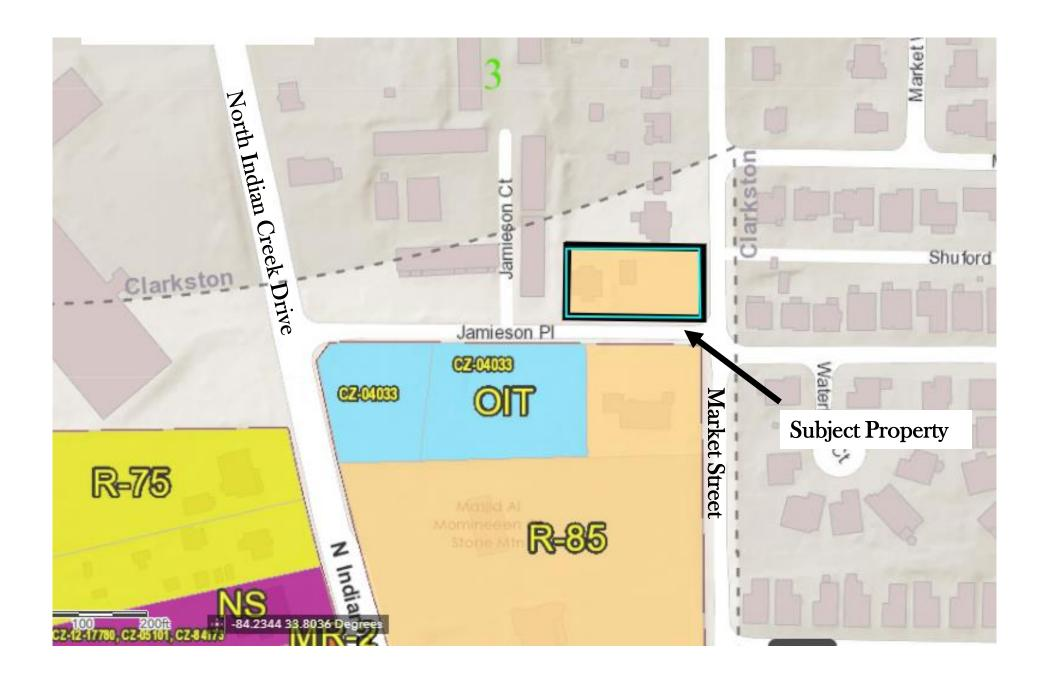
Proposed right of way width ____

Single Family residence, on the other hand, would generate ten (10) VTE's per day per dwelling unit, with a ten (10%) percent peak hour factor. Based on the above referenced formula, the _____(Single Family Residential) District designation which allows a maximum of _____units per acres, and the given fact that the project site is approximately _____acres in land area, _____daily vehicle trip end, and _____peak hour vehicle trip end would be generated with residential development of the parcel.

COMMENTS:

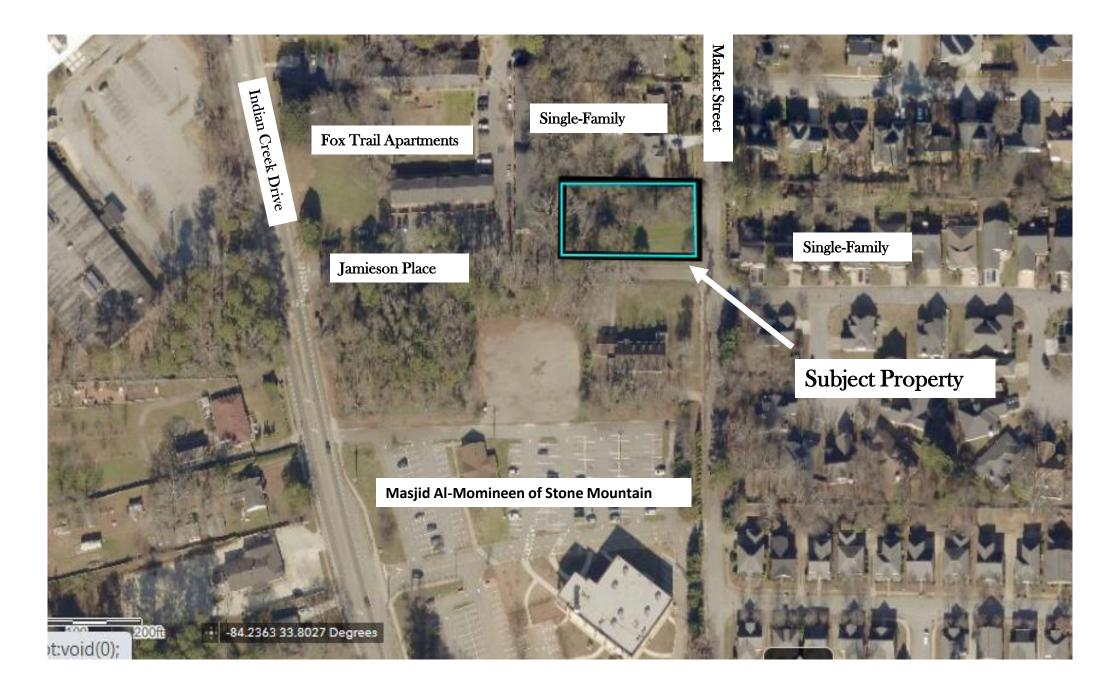
Field and plants REVIEWED. Would dispupt Throthe	Found x10 Thing flog
	Signature MAM JM/os



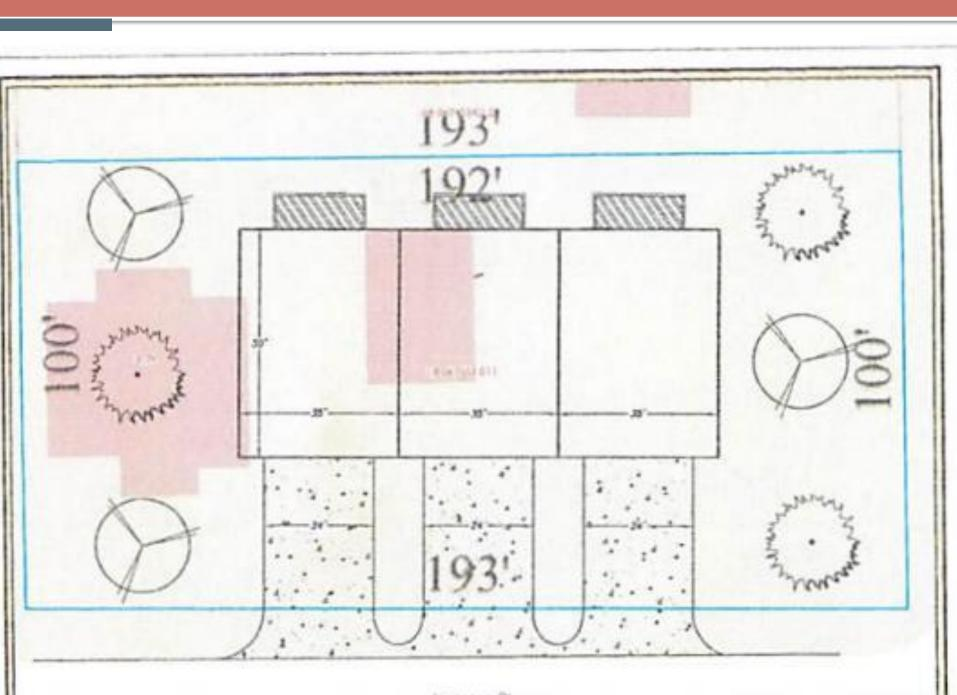




Aerial



N3 Z 21 1244669



SITE PLAN

CONCEPTUAL ELEVATIONS



N13 Z 21 1244669

SITE PHOTO

indianal.



N3 Z 21 1244669

Rezoning Application to Amend the Official Zoning Map of DeKalb County, Georgia

Date Received:	Application No:
Applicant Name: Aman	a Woodruff
Applicant E-Mail Address:	manda @ woodry If da. com
	01 Stewart Lak Roma
	LONNOE GA 30655
	4-285-1124 Fax:
Owner Name:	Damos (LBM Custom Homes)
Owner Mailing Address:	31 Lontern Hill Drive Dacula GA
Owner Daytime Phone:4	04-285-1124 30019
Address of Subject Property:	3720 Jamison Place
	Clarkston GA
Parcel ID#: 18- 04	7-03-11
	Commission District:
	R-85
	29 M
	RESIDENTIAL
	(if applicable): RESDENDAL



DEPARTMENT OF PLANNING & SUSTAINABILITY

Rezoning Application to Amend the Official Zoning Map of DeKalb County, Georgia

Date Received: Application No:	
Applicant Name: <u>Aman da Woodruff</u> Applicant E-Mail Address: <u>aman da Q woodruff da.com</u> Applicant Mailing Address: <u>3301 Stavart Lak Ross</u> <u>Monvoc GA 30655</u> Applicant Daytime Phone: <u>409-285-1124</u> Fax:	
Owner Name: <u>Jose Ramos (LBM Custom Homes</u>) If more than one owner, attach list of owners. Owner Mailing Address: <u>4181 Lantern Hill Drive Dacula GA</u> Owner Daytime Phone: <u>404-285-1124</u>	9
Address of Subject Property: 3720 Jamison Place Clarkeston GA	-
Parcel ID#: 18 - 067 - 03 - 11 Acreage: 0.44Ac Commission District: 4 Present Zoning District(s): R-85 4 4	
Proposed Zoning District:RSMPresent Land Use Designation:RESIDENTIALProposed Land Use Designation (if applicable):RESIDENTIAL	



404.371.2155 (o) 404.371.4556 (f) DeKalbCountyGa.gov Clark Harrison Building 330 W. Ponce de Leon Ave Decatur, GA 30030

Chief Executive Officer Michael Thurmond

DEPARTMENT OF PLANNING & SUSTAINABILITY

Director Andrew A. Baker, AICP

PRE-APPLICATION FORM REZONE, SPECIAL LAND USE PERMIT, MODIFICATION, AND LAND USE (Required prior to filing application: signed copy of this form must be submitted at filing)
Applicant Name: Amanda Woodruff Phone: 4285-1124 Email a manda @ woodruff da.
Property Address: 3720 Jamison Place Com
Tax Parcel ID: 18 0107 03 011 Comm. District(s): Acreage: .44(19,146.4 51F.)
Existing Use: 2 mobile (?) homen Proposed Use townhomes
Supplemental Regs: Overlay District: DRI:
Rezoning: Yes No
Existing Zoning: <u>R-85</u> Proposed Zoning: <u>RSM</u> Square Footage/Number of Units: <u>& 3 Units</u>
Rezoning Request:
Land Use Plan Amendment: Yes No
Existing Land Use: Consistent Inconsistent
Special Land Use Permit: Yes No Article Number(s) 27
Special Land Use Request(s)
Major Modification:
Existing Case Number(s):
Condition(s) to be modified:

p:\current_planning\forms\application forms 2018\pre application conference form.docx



404.371.2155 (o) Clark Harrison Building 404.371.4556 (f) 330 W. Ponce de Le DeKalbCountyGa.gov Decatur, GA 30030 330 W. Ponce de Leon Ave

DEPARTMENT OF PLANNING & SUSTAINABILITY

WHAT TO KNOW BEFORE YOU FILE YOUR APPLICATION Pre-submittal Community Meeting: _____ Review Calendar Dates: _____ PC: ____ BOC: Letter of Intent: ____ Impact Analysis: ____ Owner Authorization(s): ____ Campaign Disclosure: ____ Zoning Conditions: _____ Community Council Meeting: ____ Public Notice, Signs: Tree Survey, Conservation: _____ Land Disturbance Permit (LDP): _____ Sketch Plat: _____ Bldg. Permits: _____ Fire Inspection: _____ Business License: _____ State License: _____ Lighting Plan: _____ Tent Permit: _____ Submittal Format: NO STAPLES, NO BINDERS PLEASE Review of Site Plan no site plan presented Density: _____ Density Bonuses: _____ Mix of Uses: _____ Open Space: _____ Enhanced Open Space: _____ Setbacks: front _____ sides _____ side corner _____ rear ____ Lot Size: _____ Frontage: ______ Street Widths: _____ Landscape Strips: _____ Buffers: _____ Parking Lot Landscaping: _____ Parking - Auto: _____ Parking - Bicycle: _____ Screening: _____ Streetscapes: _____ Sidewalks: _____ Fencing/Walls: _____ Bldg. Height: _____ Bldg. Orientation: _____Bldg. Separation: _____Bldg. Materials: _____Roofs: _____Fenestration: _____ Façade Design: _____ Garages: _____ Pedestrian Plan: _____ Perimeter Landscape Strip: Possible Variances: Comments:

Planner: Melora Furmeau _____Date___1/28/21 **Filing Fees** REZONING: RE, RLG, R-100, R-85, R-75, R-60, MHP, RSM, MR-1 \$500.00 RNC, MR-2, HR-1, HR-2, HR-3, MU-1, MU-2, MU-3, MU-4, MU-5 \$750.00 OI, OD, OIT, NS, C1, C2, M, M2 \$750.00 LAND USE MAP AMENDMENT \$500.00 SPECIAL LAND USE PERMIT \$400.00 p:\current_planning\forms\application forms 2018\pre application conference form.docx 11/01/2018 MMA



200M 2/29/2021

Fpm

3720 Jamison Place

SIGN-IN SHEET

NAME	ADDRESS OR AFFILIATION	PHONE#	EMAIL
Janet Curtis	OA corvette@bullsouth.nut		
Matt Leatherman	grammynix @ gmail. com	<u> </u>	
Victoria Webb	vice furious dreams. com	-	_
Terry Reid	teresitamieid@qmail.com		-
Shawanne Qawiy	sqawing city of chuketon.		_
Joe Arvington	jawing 55 Comail.com	~	- ·
R. Gomez	rgomeze cityof clarkston.00	m	-
	5		
	۵.		
· · · · ·			



Date: February 10, 2021

To: Community Members Jamieson Place Rezoning Request Clarkston, GA Dekalb County

Subject: 3720 Jamison Place Rezoning Clarkston, GA Dekalb County

Local Community Members,

I hope this letter finds you well and safe in these times.

This notice is being sent to inform you of our request to rezone the property located at 3720 Jamison Place from R-85 to RSM. The property is currently developed with two existing mobile homes. We are proposing to demolish these structures, and rebuild in their place, 3 townhomes for the lot to serve single family clients.

Given the importance of staying safe and following recommendations for the pandemic, we are planning a Zoom call on Wednesday, February 24th at 7:00pm. If you would like to be included on this call, please contact me so that I may add you to the invitation list.

You may also reach me at any time on my cell phone at 404-285-1124 or by email at amanda@woodruffda.com.

Additionally, we mailed informational letters to surrounding property owners (as provided by Dekalb County).

Please contact me anytime with questions or thoughts you may have and thank you.

Sincerely,



Amanda Kathleen Woodruff, P.E.

3301 Stewart Lake Road, Monroe, GA 30655 Phone (404) 530-9218 / Fax (404) 530-9219



Date: February 10, 2021

To:

Dekalb County Zoning Department

Subject: 3720 Jamison Place Rezoning Clarkston, GA Dekalb County

To Whom it May Concern,

We are providing this letter of explanation to support our request of the rezoning of the property located at 3720 Jamison Place in Clarkston, Georgia, from its current Zoning Class of R-85 to RSM. We are proposing to redevelop the lot with three townhome units as shown on the included site plan.

This proposed plan is in conformity with the policy and intent of the Comprehensive Plan for this area of Dekalb County and if granted, will allow for a permit that is suitable in view of the use and development od adjacent and nearby properties.

The proposed Zoning of RSM allows for a reasonable economic use for this parcel and will not adversely affect the existing use of usability of adjacent and nearby properties.

The existing use and character of the surrounding area supports the redevelopment of the property as proposed under this request and, if granted, will have no adverse effects to existing historic buildings, sites, districts, or archeological resources.

If granted, the proposed zoning will not create or cause excessive or burdensome use of existing infrastructure, transportation facilities, or schools, and will have no adverse effects on the environment or surrounding natural resources.

We appreciate your consideration of our request.

Please contact me anytime with questions or thoughts you may have and thank you.

Sincerely,



Amanda Kathleen Woodruff, P.E.

3301 Stewart Lake Road, Monroe, GA 30655 Phone (404) 530-9218 / Fax (404) 530-9219



404.371.2155 (o) 404.371.4556 (f) DeKalbCountyGa.gov Clark Harrison Building 330 W. Ponce de Leon Ave Decatur, GA 30030

DEPARTMENT OF PLANNING & SUSTAINABILITY

AUTHORIZATION

The property owner should complete this form or a similar signed and notarized form if the individual who will file the application with the County is not the property owner.

Date: 2/22 202

TO WHOM IT MAY CONCERN:

Tose Ramos Name of owner(s) (I) (WE) _____

being (owner) (owners) of the subject property described below or attached hereby delegate authority to

Amanda Kathleen Woodruff Name of Agent or Representative

to file an application on (my) (our) behalf.

Owner

Notary Public

Notary Public

Owner

Notary Public

Owner

Notary Public

Owner



Clark Harrison Building 330 W. Ponce de Leon Ave Decatur, GA 30030

DEPARTMENT OF PLANNING & SUSTAINABILITY

DISCLOSURE OF CAMPAIGN CONTRIBUTION

In accordance with the Conflict of Interest in Zoning Act, OCGA Chapter 36-67A, the following questions <u>must</u> be answered.

Have you, the applicant, made \$250.00 or more in campaign contribution to a local government official within two years immediately preceding the filling of this application?

Yes No X *

If the answer is yes, you must file a disclosure report with the governing authority of DeKalb County showing:

- 1. The name and official position of the local government official to whom the campaign contribution was made.
- 2. The dollar amount and description of each campaign contribution made during the two years immediately preceding the filing of this application and the date of each such contribution.

The disclosure must be filed within 10 days after the application is first filed and must be submitted to the C.E.O. <u>and</u> to the Board of Commissioners of DeKalb County, 1300 Commerce Drive, Decatur, GA 30030.

Notary

Mandath World Signature of Applicant /Date

Check one: Owner___

Expiration Date/ Seal

*Notary seal not needed if answer is "no".

Agent

COHEN/DAVID & ASSOCIATES, P.C. Attorneys at Law Suite 104 - Building 12 2193 Northlake Parkway Tucker, Georgia 30084 (404) 493-8445

DeKalb County, Georgia Real Estate Transfer Tax Paid \$ <u>60. C.)</u> Date <u>8-Did 90</u> CLERK, SUPERIOR COURT By: <u>Janua</u> <u>Deputy</u> Clerk

WARRANTY DEED

THIS INDENTURE, Made this August 15, 1990

, by and between

J. W. DANIEL a/k/a JOHN WESLEY DANIEL

as party or parties of the first part, hereinafter called Grantor, and

MILDRED M. DERRICK

as party or parties of the second part, hereinafter called Grantee (the words "Grantor" and "Grantee" to include their respective heirs, successors and assigns where the context requires or permits).

WITNESSETH that: Grantor, for and in consideration of the sum of TEN DOLLARS AND OTHER COOD AND VALUABLE CONSIDERATIONS------(\$10.00-----) DOLLARS in hand paid at and before the sealing and delivery of these presents, the receipt whereof is hereby acknowledged, has granted, bargained, sold, aliened, conveyed and confirmed, and by these presents does grant, bargain, sell, alien, convey and confirm unto the said Grantee,

All that tract or parcel of land lying and being in Land Lot 67 of the 18th District of DeKalb County, Georgia, and being more particularly described as follows:

BEGINNING at the northwest corner of Jamieson Place (formerly known as Forrest Street) and Market Street (formerly known as McLendon Avenue) and running thence west along the north side of Jamieson Place, one hundred ninety-two (192) feet to an alley; thence north along the east side of said alley one hundred (100) feet; thence east one hundred ninety-three (193) feet to the west side of Market Street; thence south along the west side of Market Street one hundred (100) feet to the point of beginning; being improved property known as 3720 Jamieson Place (formerly known as Forrest Street) according to the present system of numbering in DeKalb County, Georgia.

The approve being the same property conveyed to J. W. Daniel in warranty deed in recorded in: Deed Book 1552, page 283, DeKalb County Records.

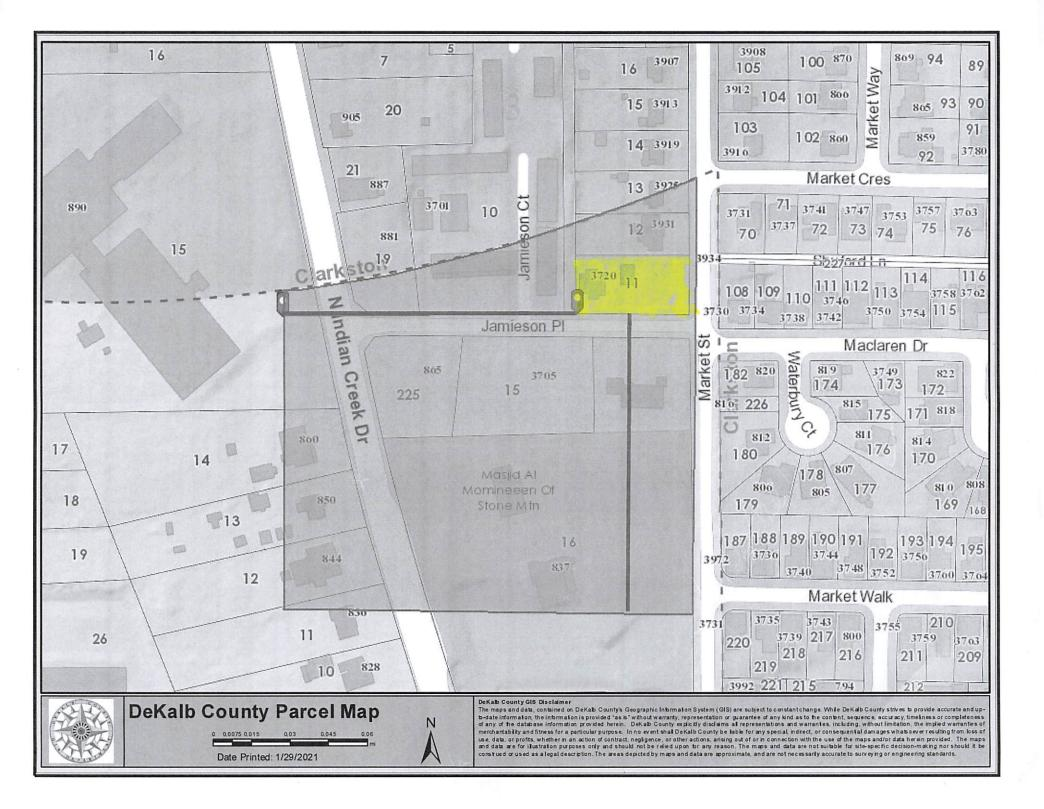
•	2 F	÷.
e 1.	30	
1	Ð	
FILED &	Auc 22	CLERK UN

TO HAVE AND TO HOLD the said tract or parcel of land, with all and singular the rights, members and appurtenances thereof, to the same being, belonging, or in anywise appertaining, to the only proper use, benefit and behoof of the said Grantee forever in FEE SIMPLE.

AND THE SAID Grantor will warrant and forever defend the right and title to the above described property unto the said Grantee against the claims of all persons whomsoever.

IN WITNESS WHEREOF, the Grantor has signed and sealed this deed, the day and year above written.

Signed, sealed an eacht fieth	
in the presence of:	11 1 0 1 0
(1) A THE ALL MARK	1 11 Daniel (Seal)
UNOFFICIAL WITH SE AURI CIST	J. W. DANIEL a/k/a
	JOHN WESLEY DANIEL (Seal)
(2) TOAK CARE	Hohn Wlales (Donicheal)
NOTARY PUBLAC	
Notary Public, Fulton County, Guorgia My Commission Express July 23, 1934	55 · 6776 PLSE 456









al and the start

ZONING EXHIBIT FOR JAMIESON PLACE

EOR

