DeKalb County

DeKalb County Department of Planning & Sustainability

330 Ponce De Leon Avenue, Suite 300 Decatur, GA 30030

(404) 371-2155 / www.dekalbcountyga.gov/planning

Planning Commission Hearing Date: March 2, 2021, 5:30 P.M. Board of Commissioners Hearing Date: March 25, 2020, 5:30 P.M.

STAFF ANALYSIS

Case No.:	Z-21-1244542		Agenda #: N.	11	
Location/Address:	2328 Pine Mountain Street, Lith	onia, GA	Commission I	District: 5	Super District: 7
Parcel ID(s):	16-167-08-010				
Request:		lezone property from M (Light Industrial) to MR-1 (Medium Density Residential-1) to llow construction of three single-family attached townhomes (i.e., a three-family welling).			
Property Owner(s):	Datona Properties, LLC				
Applicant/Agent:	Aisha Thomas of AJT Law				
Acreage:	0. 79 acres				
Existing Land Use:	Car repair				
Surrounding Properties:	trailer parking (zoned M); South:	North and Northeast: Single-Family Residential (zoned M); East and Southeast: Semi trailer parking (zoned M); South: Single-Family Residential and cleared property (zoned M and RE); Southwest, West, and Northwest: Single-family residential (zoned M and RE).			
Comprehensive Plan:	LIND (Light Industrial)	Co	onsistent		onsistent (see 21-1244541)
Proposed Density: 3.79	units/acre	Existing Dens	ity: 1.26 units	s/acre	
Proposed Units: Three		Existing Units: One			
Proposed Lot Coverage:	26.8%	Existing Lot C	overage: app	roximately	· 25%

<u>Companion Application</u>: The applicant has filed a companion application (LP-21-1244541) to amend the Future Land Use Map designation of the property from LIND (Light Industrial) to SUB (Suburban).

Zoning History: Based on DeKalb County records, the property appears to have been zoned M (Light Industrial) since at least 1963.

SITE AND PROJECT ANALYSIS

The subject property is a 0.79-acre lot located approximately one mile northeast of the center of the City of Lithonia. The property fronts on the east side of Pine Mountain Street, a two-way, unstriped local street. A commercial trailer and a car repair shop are located on the property. Cars are parked on unpaved areas in front of and behind the car repair shop. The front of the property is approximately two feet above the grade of the

street, and the topography slopes gradually upwards from the street. Mature trees are located at the rear of the site.

The character of the surrounding area is industrial, although it bears signs of former agricultural use. Five houses are located on Pine Mountain Street; one of them is zoned residential and the other four are zoned M. Two of the properties appear to have been the homesteads of former farms, because of their size (1.51 acres and 2.41 acres) and because of the large buildings on the properties, which appear to be formerly used as barns or agricultural storage/equipment buildings.

The adjoining property to the east and southeast is zoned M and is used for parking semi-trucks. The adjoining properties to the south, 2338 and 2346 Pine Mountain Street, appear to be remnants of a farm homestead. 2346 Pine Mountain Street was zoned RE (Residential Estate) in 1983 pursuant to CZ-83005. The RE classification allows agricultural uses, and it is possible that the 1983 zoning contemplated use of the property for farming purposes. An application to rezone 2346 Pine Mountain Street to M has been filed (Z-21-1244581) and is on the same agenda as the matter under consideration in this staff report.

The proposal under consideration is for a two-story townhome-style building with three rental units (i.e. "three-family dwelling" or "triplex" as per the *Zoning Ordinance*). Parking would be provided by an asphalt parking lot located in front of the building. Each unit would be 2,000 square feet in size. The site plan indicates common area around the building, including a fenced, grass yard behind the building.

Compliance with District Standards:

MR-1 STANDARD		REQUIRED/ALLOWED	PROVIDED/PROPOSED	COMPLIANCE
MAX. [W/BO	D.U.s/ACRE (BASE, NUSES)	Base: 8 units/acre w/Bonuses: 12 units/ac.	3.79 units/acre	Yes
MIN. T BUFFE	RANSITIONAL R	None required.	N.A.	N.A.
MIN. L	OT AREA	4,000sf	33,863sf	Yes
MIN. L	OT WIDTH	55 ft.	108.55 ft.	Yes
MAX. L	OT COVERAGE	55%	26.50%	Yes
BUILDING SETBACKS	FRONT (For entire bldg. site)	, , , , , , , , , , , , , , , , , , , ,		Yes
IG SE	INTERIOR SIDE	3 ft.	North side: 20 ft., 9 inches	Yes
LDIN			South side: 21 ft., 1 inch	Yes
BUI	REAR	15-20 ft.	141 ft., 2 inches	Yes
MINIM	UM UNIT SIZE	1,000 square feet	2,000 square feet	Yes
PARKIN	NG	Min. 1.5 per unit = 4 spaces	5 spaces	Yes
		Max. 3 per unit = 9 spaces		

MR-1 STANDARD	REQUIRED/ALLOWED	PROVIDED/PROPOSED	COMPLIANCE
MAX. BLDG. HEIGHT	35 feet	30 feet	Yes
MIN. STREETSCAPE DIMENSIONS - PROPERTY FRONTAGE	6-ft. landscape strip and 5- ft. sidewalk on each side, 100 ft. streetlight spacing, and street trees 30 ft. on center or for every unit.	No information provided.	Non- compliance necessitates variances.

LAND USE AND ZONING ANALYSIS

Section 27-832 of the Zoning Ordinance, "Standards and factors governing review of proposed amendments to the official zoning map" states that the following standards and factors shall govern the review of all proposed amendments to the zoning maps.

A. Whether the zoning proposal is in conformity with the policy and intent of the comprehensive plan:

The proposal is not consistent with the policies of the 2035 Comprehensive Plan, which do not support conversion of industrial land to residential land. Policy No. 6 of the LIND (Light Industrial) Character Area states: "Minimize the rezoning of light industrial properties to residential uses." Policy No. 5 states: "Protect existing and zoned undeveloped industrial land from unnecessary intrusion by conflicting land uses." Residential land uses have the potential to conflict with industrial land uses if residents object to noise, vibration, dust, or other side effects of normal industrial operations.

B. Whether the zoning proposal will permit a use that is suitable in view of the use and development of adjacent and nearby properties:

The proposal for a three-family dwelling would not be a suitable use of the property. The north-south segment of Pine Mountain Street, on which the subject property is located, traverses part of one of the largest Light Industrial zoning districts in the County. Zoning on both sides of this segment of Pine Mountain Street is predominantly Light Industrial, even though most of the properties are developed with residences. The zoning pattern echoes the land use designations of the Future Land Use Map. The property and the adjacent and nearby properties are clearly envisioned to be part of the light industrial base of the County.

C. Whether the property to be affected by the zoning proposal has a reasonable economic use as currently zoned:

The property has reasonable economic use as currently zoned. The M District allows for auto-and transportation-related land uses, as well as a variety of other land uses.

D. Whether the zoning proposal will adversely affect the existing use or usability of adjacent or nearby property:

A three-family dwelling with surface parking at the front of the building would be inconsistent in scale and appearance to the residences on adjacent and nearby properties. It would detract from the usability of these homes. In addition, it could adversely affect nearby industrial properties, if its residents were to complain to the owners of these industrial properties about vibration, dust, or other customary effects of normal industrial operations.

E. Whether there are other existing or changing conditions affecting the use and development of the property, which give supporting grounds for either approval or disapproval of the zoning proposal:

The owner of the adjoining property to the south, 2346 Pine Mountain Street, has applied to have the property rezoned from RE (Residential Estate) to M (Light Industrial. The petition to rezone 2346 Pine Mountain Street gives further evidence that properties on Pine Mountain Street are transitioning to light industrial use.

F. Whether the zoning proposal will adversely affect historic buildings, sites, districts, or archaeological resources:

No historic buildings, sites, districts, or archaeological resources are located on the property or in the surrounding area.

G. Whether the zoning proposal will result in a use which will or could cause an excessive or burdensome use of existing streets, transportation facilities, utilities, or schools:

There has been no indication from reviewing agencies that the zoning proposal would be burdensome on existing streets, transportation facilities, utilities, or schools.

H. Whether the zoning proposal adversely impacts the environment or surrounding natural resources:

The submitted site plan indicates that all the trees at the rear of the site would be removed and replaced with a lawn. It would not be necessary or desirable to do so. Retention of some existing trees could screen views of the adjoining industrial property and provide shade for a lawn/play area at the rear of the building.

STAFF RECOMMENDATION: DENIAL.

The proposal for a three-family dwelling would not be a suitable use of the property. Zoning on both sides of Pine Mountain Road is predominantly Light Industrial, even though most of the properties are developed with residences. The zoning pattern echoes the land use designations of the Future Land Use Map. The property and the adjacent and nearby properties are clearly envisioned to be part of the light industrial base of the County. In addition, the proposal is not consistent with the policies of the 2035 Comprehensive Plan, which do not support conversion of industrial land to residential land. Policy No. 6 of the IND (Industrial) Character Area states: "Minimize the rezoning of light industrial properties to residential uses." Policy No. 5 states: "Protect existing and zoned undeveloped industrial land from unnecessary intrusion by conflicting land uses." Residential land uses have the potential to conflict with industrial land uses if residents object to noise, vibration, dust, or other side effects of normal industrial operations. Finally, a three-family dwelling with surface parking at the front of the building would be inconsistent in scale and appearance to the residences on adjacent and nearby properties. Therefore, the Department of Planning and Sustainability recommends "Denial".

If the Planning Commission recommends "Approval" of the proposed development, staff of the Planning and Sustainability recommends that the following conditions be attached to the "Approval":

1. The trees at the rear of the site shall be preserved unless evaluated as diseased or dying by a certified arborist.

2. The approval of this rezoning application by the Board of Commissioners has no bearing on other approvals by the Zoning Board of Appeals or other authority, whose decision should be based on the merits of the application before said authority.

Attachments:

- 1. Department and Division Comments
- 2. Board of Health Comments
- 3. Board of Education Comments
- 4. Application
- 5. Site Plan
- 6. Zoning Map
- 7. Land Use Plan Map
- 8. Aerial Photograph
- 9. Site Photographs

NEXT STEPS

Following an approval of this zoning action, one or several of the following may be required:



- Land Disturbance Permit (Required for of new building construction on non-residential properties, or land disturbance/improvement such as storm water detention, paving, digging, or landscaping.)
- **Building Permit** (New construction or renovation of a building (interior or exterior) may require full plan submittal or other documentation. Zoning, site development, watershed and health department standards will be checked for compliance.)



- **Certificate of Occupancy** (Required prior to occupation of a commercial or residential space and for use of property for a business. Floor plans may be required for certain types of occupants.)
- **Plat Approval** (Required if any parcel is being subdivided, re-parceled, or combined. Issued "administratively"; no public hearing required.)
- **Sketch Plat Approval** (Required for the subdivision of property into three lots or more. Requires a public hearing by the Planning Commission.)
- Overlay Review (Required review of development and building plans for all new construction or exterior modification of building(s) located within a designated overlay district.)
- **Historic Preservation** (A Certificate of Appropriateness is required for any proposed changes to building exteriors or improvements to land when located within the Druid Hills or the Soapstone Geological Historic Districts. Historic Preservation Committee public hearing may be required.)



- **Variance** (Required to seek relief from any development standards of the Zoning Ordinance. A public hearing and action by the Board of Appeals are required for most variances.)
- Minor Modification (Required if there are any proposed minor changes to zoning conditions that were approved by the Board of Commissioners. The review is administrative if the changes are determined to be minor as described by Zoning Code.)
- **Major Modification** (Required submittal of a complete zoning application for a public hearing if there are any proposed major changes to zoning conditions that were approved by the Board of Commissioner for a prior rezoning.)
- **Business License** (Required for any business or non-residential enterprise operating in Unincorporated DeKalb County, including in-home occupations).
- Alcohol License (Required permit to sell alcohol for consumption on-site or packaged for off-site consumption. Signed and sealed distance survey is required. Background checks will be performed.)

Each of the approvals and permits listed above requires submittal of application and supporting documents, and payment of fees. Please consult with the appropriate department/division.



DEKALB COUNTY GOVERNMENT PLANNING DEPARTMENT DISTRIBUTION FORM

The following areas below may warrant comments from the Development Division. Please respond accordingly as the issues relate to the proposed request and the site plan enclosed as it relates to Chapter 14. You may address applicable disciplines.

DEVELOPMENT ANALYSIS:

Transportation/Access/Row

Consult the Georgia DOT as well as the DeKalb County Transportation Department prior to land development permit. Verify widths from the centerline of the roadways to the property line for possible right-of-way dedication. Improvements within the right-of-way may be required as a condition for land development application review approval. Safe vehicular circulation is required. Paved off-street parking is required.

• Storm Water Management

Compliance with the Georgia Stormwater Management Manual, DeKalb County Code of Ordinances 14-40 for Stormwater Management and 14-42 for Storm Water Quality Control, to include Runoff Reduction Volume where applicable is required as a condition of land development permit approval. Use Volume Three of the G.S.M.M. for best maintenance practices. Use the NOAA Atlas 14 Point Precipitation Data set specific to the site. Recommend Low Impact Development features/ Green Infrastructure be included in the proposed site design to protect as much as practicable the statewaters and special flood hazard areas.

• Flood Hazard Area/Wetlands

The presence of FEMA Flood Hazard Area was not indicated in the County G.I.S. mapping records for the site; and should be noted in the plans at the time of any land development permit application. Encroachment of flood hazard areas require compliance with Article IV of Chapter 14 and FEMA floodplain regulations.

• Landscaping/Tree Preservation

Landscaping and tree preservation plans for any building, or parking lot must comply with DeKalb County Code of Ordinances 14-39 as well as Chapter 27 Article 5 and are subject to approval from the County Arborist.

• Tributary Buffer

State water buffer was not reflected in the G.I.S. records for the site. Typical state waters buffer have a 75' undisturbed stream buffer and land development within the undisturbed creek buffer is prohibited without a variance per DeKalb County Code of Ordinances 14-44.1.

Fire Safety

<u>Plans for land development permit must comply with Chapter 12 DeKalb County Code for fire protection and prevention.</u>



DEKALB COUNTY GOVERNMENT PLANNING DEPARTMENT DISTRIBUTION FORM

NOTE: PLEASE RETURN ALL COMMENTS VIA EMAIL OR FAX TO EXPEDITE THE PROCESS TO MICHELLE M ALEXANDER mmalexander@dekalbcountyga.gov OR JOHN REID JREID@DEKALBCOUNTYGA.GOV

COMMENTS FORM: PUBLIC WORKS WATER AND SEWER

Case No.: <u>Z-21-1244542</u>
Parcel I.D. #:16-167-08-010
Address: 2328 Pine Mountain Street
Lithonia, Georgia
WATER:
Size of existing water main: _6" CI Water Main (adequate inadequate)
Distance from property to nearest main: <u>Adjacent to Property</u> Size of line required, if inadequate: <u>N/A</u>
SEWER:
Outfall Servicing Project:Pole Bridge Creek Basin
Is sewer adjacent to property: Yes (X) No () If no, distance to nearest line:
Water Treatment Facility:Pole Bridge WTF () adequate () inadequate
Sewage Capacity; * (MGPD) Current Flow: 6.48 (MGPD)
COMMENTS:
* Please note that the sewer capacity has not been reviewed or approved for this project. A Sewer Capacity Request (SCR) must be completed and submitted for review. This can be a lengthy process and should be addressed early in the process.
Signature:





DEKALB COUNTY GOVERNMENT PLANNING DEPARTMENT DISTRIBUTION FORM

NOTE: PLEASE RETURN ALL COMMENTS VIA EMAIL OR FAX TO EXPEDITE THE PROCESS TO MICHELLE ALEXANDER <u>MMALEXANDER@DEKALBCOUNTYGA.GOV</u> OR JOHN REID <u>JREID@DEKALBCOUNTYGA.GOV</u>

COMMENTS FORM: PUBLIC WORKS TRAFFIC ENGINEERING

Case No.: <u>Z-21-/2</u> Address: <u>Z3</u> 28		Parcel I.D. #:	0-167-08	-610	
PINENDO	117AIN ST , CA 30058				
		Adjacent Roadway (5): (classification) (classi			
	(classifica	tion)		(classification)	
	Latest Count (TPD) Hourly Capacity (VPI Peak Hour. Volume (V Existing number of tr Existing right of way Proposed number of t	H)	Latest Count (7 Hourly Capaci Peak Hour, Vo Existing numb Existing right of Proposed numb	ty (VPH) lume (VPH) er of traffic lanes ber of traffic lanes	
According to studies con generate an average of fi factor. Based on the abo with approximately	ducted by the Institut fteen (15) vehicle trip we formula, the peak hour vehicle trip	e of Traffic Engineers end (VTE) per 1, 000 _square foot place o ends.	(ITE) <u>6/7TH Edition</u> square feet of floor worship building w	area, with an eight (8% would generate	6) percent peak hour vehicle trip ends,
peak hour factor. Based a maximum ofunits	on the above reference per acres, and the giv	ed formula, the en fact that the proje	_(Single Family Res ct site is approximat	sidential) District desig	nation which allows area,daily
COMMENTS: REVIEWED TRAFFIC.	J found	Xlothing	HAT WOO	16 Cisrup	1
	to ti			15	2

A DAM LU Ross

N1. No Comment

N2 & N3. Coordinate and provide the required right of way for the GDOT Managed Lanes I-285 East Project prior to permitting. GDOT PM: Tim Matthews at TMatthews@dot.ga.gov. Rockbridge Road is classified as a minor arterial. Please note the infrastructure requirements in Chapter 5 of the Zoning Code and Chapter 14-190 of the Land Development Code. A right of way dedication of 40 from centerline or such that all public infrastructure (sidewalks/streetlights) are within right of way, whichever greater. Required: 10- foot landscape strip, 6-foot sidewalk, bike lanes, streetlights. All access points must meet minimum intersection and stopping sight distance requirements per AASHTO Greenbook for 35 mph and presented (signed and sealed by a professional engineer) with the land development permit documents.

N4 & N5. Covington Hwy is a state route. Review and approval by GDOT District 7 (Justin Hatch at Juhatch@dot.ga.gov) required prior to issuance land development permit. Covington Hwy is classified as a major arterial. Please note the infrastructure requirements in Chapter 5 of the Zoning Code and Chapter 14-190 of the Land Development Code. A right of way dedication of 50 from centerline or such that all public infrastructure (sidewalks/streetlights) are within right of way, whichever greater. Required at a minimum (GDOT may have additional requirements): 10- foot landscape strip, 6-foot sidewalk, bike lanes or multiuse path, streetlights. All access points must meet minimum intersection and stopping sight distance requirements per AASHTO Greenbook for the posted speed limit and presented (signed and sealed by a professional engineer) with the land development permit documents.

N6 & N7. Pine Mountain Road is classified as a local residential. Please note the infrastructure requirements in Chapter 5 of the Zoning Code and Chapter 14-190 of the Land Development Code. A right of way dedication of 27.5 feet from centerline or such that all public infrastructure (sidewalks/streetlights) are within right of way, whichever greater. Required: 6- foot landscape strip, 5-foot sidewalk, streetlights. All access points must meet minimum intersection and stopping sight distance requirements per AASHTO Greenbook for the posted speed limit and presented (signed and sealed by a professional engineer) with the land development permit documents.

Please note that we received complaints about truck traffic on this street and it is posted no trucks. Consideration should be given to how to handle truck access and traffic. Limit all truck access to SR 124 Turner Hill Road. No truck access on Pine Mountain Rd.

N8. No Comment

N9. This development requires a traffic study (337 units) be presented to identify required improvements prior to zoning. I recommend deferral until a traffic study is submitted so that we can incorporate the result of the traffic study into the zoning conditions. Traffic study should address requirements for left turning lanes and right turn lane on North Druid Hills at the Mont Moriah Road and the need for a potential traffic signal. Please confirm the existing right of way on Mount Moriah Road. The county records show a 60 foot right of way and it appears that the development is encroaching on the right of way. The study should also address the lanes needed to accommodate the traffic exiting Mount Moriah Rd at the intersection. Direct pedestrian access is to be provided from the public sidewalks to the proposed development. North Druid Hills Road is classified as a major arterial. Please note the infrastructure requirements in Chapter 5 of the Zoning Code and Chapter 14-190 of the Land Development Code. A right of way dedication of 50 from centerline or such that all public infrastructure

(sidewalks/streetlights) are within right of way, whichever greater. Required at a minimum: 10- foot landscape strip, 6-foot sidewalk, bike lanes or multiuse path, streetlights. All access points must meet minimum intersection and stopping sight distance requirements per AASHTO Greenbook for the posted speed limit and presented (signed and sealed by a professional engineer) with the land development permit documents. Mount Moriah Road is classified as a local road. Please note the infrastructure requirements in Chapter 5 of the Zoning Code and Chapter 14-190 of the Land Development Code. A right of way dedication of 27.5 feet from centerline or such that all public infrastructure (sidewalks/streetlights) are within right of way, whichever greater. Required at a minimum: 6- foot landscape strip, 5-foot sidewalk, streetlights. Mount Moriah Road must be brought up to minimum county standards to include at least 22 feet of pavement along entire property frontage. All access points must meet minimum intersection and stopping sight distance requirements per AASHTO Greenbook for the posted speed limit and presented (signed and sealed by a professional engineer) with the land development permit documents.

N10 & N11. Pine Mountain Road is classified as a local. Please note the infrastructure requirements in Chapter 5 of the Zoning Code and Chapter 14-190 of the Land Development Code. A right of way dedication of 27.5 feet from centerline or such that all public infrastructure (sidewalks/streetlights) are within right of way, whichever greater. Required: 6- foot landscape strip, 5-foot sidewalk, streetlights. All access points must meet minimum intersection and stopping sight distance requirements per AASHTO Greenbook for the posted speed limit and presented (signed and sealed by a professional engineer) with the land development permit documents.

N12. Requesting a traffic study be completed prior to zoning to determine the impacts of the development on the intersection of Rockbridge Road at Mountain Park Trail and the proposed driveway on Rockbridge Road. Only one access point of Mountain Park Trail. The access point on Mountain Park Trail must be shifted to the rear property line away from Rockbridge Road. Please note the minimum driveway/street separation required in Section 14-200 (6). Remove acceleration lane from Rockbridge Road frontage. Provide direct pedestrian access from public right of way to the proposed destinations. Rockbridge Road is classified as a minor arterial. Please note the infrastructure requirements in Chapter 5 of the Zoning Code and Chapter 14-190 of the Land Development Code. A right of way dedication of 40 from centerline or such that all public infrastructure (sidewalks/streetlights) are within right of way, whichever greater. Required: 10- foot landscape strip, 6-foot sidewalk, bike lanes, streetlights. Mountain Park Trail is classified as a local. Please note the infrastructure requirements in Chapter 5 of the Zoning Code and Chapter 14-190 of the Land Development Code. A right of way dedication of 27.5 feet from centerline or such that all public infrastructure (sidewalks/streetlights) are within right of way, whichever greater. Required: 6- foot landscape strip, 5-foot sidewalk, streetlights. All access points must meet minimum intersection and stopping sight distance requirements per AASHTO Greenbook for 35 mph and presented (signed and sealed by a professional engineer) with the land development permit documents.

N13. Northern Ave is classified as a collector road. Please note the infrastructure requirements in Chapter 5 of the Zoning Code and Chapter 14-190 of the Land Development Code. A right of way dedication of 35 from centerline or such that all public infrastructure (sidewalks/streetlights) are within right of way, whichever greater. Required: 10- foot landscape strip, 6-foot sidewalk, bike lanes or multiuse path, streetlights. All access points must meet minimum intersection and stopping sight

distance requirements per AASHTO Greenbook for the posted speed limit and presented (signed and sealed by a professional engineer) with the land development permit documents.

N14. No comment.

N15, N16 and N17. Panola Road is classified as a major arterial. Please note the infrastructure requirements in Chapter 5 of the Zoning Code and Chapter 14-190 of the Land Development Code. A right of way dedication of 50 feet from centerline or such that all public infrastructure (sidewalks/streetlights) are within right of way, whichever greater. Required at a minimum: 10- foot landscape strip, 6-foot sidewalk, bike lanes or multiuse path, streetlights. All access points must meet minimum intersection and stopping sight distance requirements per AASHTO Greenbook for the posted speed limit and presented (signed and sealed by a professional engineer) with the land development permit documents. Young Road is classified as a collector road. Please note the infrastructure requirements in Chapter 5 of the Zoning Code and Chapter 14-190 of the Land Development Code. A right of way dedication of 35 feet from centerline or such that all public infrastructure (sidewalks/streetlights) are within right of way, whichever greater. Required: 10- foot landscape strip, 6-foot sidewalk, bike lanes, streetlights. All access points must meet minimum intersection and stopping sight distance requirements per AASHTO Greenbook for 35 mph and presented (signed and sealed by a professional engineer) with the land development permit documents. Please note the minimum driveway/street separation required in Section 14-200 (6). Applies to driveways on the opposite side of the road also. Access point on Young Road needs to be relocated away from the traffic signal. The developer is required to upgrade the pedestrian features of the traffic signal at Panola Road at Young Road, as needed, as identified by the Transportation Division of Public Works. A pedestrian connection must be provided from the public sidewalk to the building entrances.

N18. Clairmont Road is a state route. Review and approval by GDOT District 7 required prior to issuance land development permit. Clairmont Road is classified as a major arterial. Only one access point allowed on Clairmont Road located away from the intersection with N Williamsburg Dr. Please note the infrastructure requirements in Chapter 5 of the Zoning Code and Chapter 14-190 of the Land Development Code. A right of way dedication of 50 from centerline or such that all public infrastructure (sidewalks/streetlights) are within right of way, whichever greater. Required at a minimum (GDOT may have additional requirements): 10- foot landscape strip, 6-foot sidewalk, bike lanes or multiuse path, streetlights. All access points must meet minimum intersection and stopping sight distance requirements per AASHTO Greenbook for the posted speed limit and presented (signed and sealed by a professional engineer) with the land development permit documents. N. Williamsburg Drive is classified as a local road. Please note the infrastructure requirements in Chapter 5 of the Zoning Code and Chapter 14-190 of the Land Development Code. A right of way dedication of 27.5 feet from centerline or such that all public infrastructure (sidewalks/streetlights) are within right of way, whichever greater. Required at a minimum: 6- foot landscape strip, 5-foot sidewalk, streetlights. Only one access point allowed on N Williamsburg Road located away from the intersection on Clairmont Road. All access points must meet minimum intersection and stopping sight distance requirements per AASHTO Greenbook for the posted speed limit and presented (signed and sealed by a professional engineer) with the land development permit documents.

N19. No Comment

N20. Clifton Springs Road is classified as a minor arterial. Please note the infrastructure requirements in Chapter 5 of the Zoning Code and Chapter 14-190 of the Land Development Code. A right of way dedication of 40 feet from centerline or such that all public infrastructure (sidewalks/streetlights) are within right of way, whichever greater. Required at a minimum: 10- foot landscape strip, 6-foot sidewalk, bike lanes or multiuse path, streetlights. All access points must meet minimum intersection and stopping sight distance requirements per AASHTO Greenbook for the posted speed limit and presented (signed and sealed by a professional engineer) with the land development permit documents. If interior roads are to public. They will need to meet the requirements for a local road. Please note the infrastructure requirements in Chapter 5 of the Zoning Code and Chapter 14-190 of the Land Development Code. A right of way dedication of 27.5 feet from centerline or such that all public infrastructure (sidewalks/streetlights) are within right of way, whichever greater. Required: 6- foot landscape strip, 5-foot sidewalk, streetlights. All access points must meet minimum intersection and stopping sight distance requirements per AASHTO Greenbook for the posted speed limit and presented (signed and sealed by a professional engineer) with the land development permit documents.

DEKALB COUNTY

Board of Health

02/15/2021

To: Mr. John Reid, Senior Planner

From: Ryan Cira, Environmental Health Manager Cc: Alan Gaines, Technical Services Manager

Re: Rezone Application Review

General Comments:

DeKalb County Health Regulations prohibit use of on-site sewage disposal systems for:

- multiple dwellings
- · food service establishments
- · hotels and motels
- commercial laundries
- funeral homes
- schools
- nursing care facilities
- personal care homes with more than six (6) clients
- child or adult day care facilities with more than six (6) clients
- residential facilities containing food service establishments

If proposal will use on-site sewage disposal, please contact the Land Use Section (404) 508-7900.

Any proposal, which will alter wastewater flow to an on-site sewage disposal system, must be reviewed by this office prior to construction.

This office must approve any proposed food service operation or swimming pool prior to starting construction.

Public health recommends the inclusion of sidewalks to continue a preexisting sidewalk network or begin a new sidewalk network. Sidewalks can provide safe and convenient pedestrian access to a community-oriented facility and access to adjacent facilities and neighborhoods.

For a public transportation route, there shall be a 5ft. sidewalk with a buffer between the sidewalk and the road. There shall be enough space next to sidewalk for bus shelter's concrete pad installation. Recommendation: Provide trash can with liner at each bus stop with bench and monitor for proper removal of waste.

Since DeKalb County is classified as a Zone 1 radon county, this office recommends the use of radon resistant construction.

Board of Health

N.1	TA-21-1244539	2021-2108
	County-Wide (All I	District)
	36	

N.2 LP-21-12439332021-2109/18-011-06-001,18-011-06-004,18-011-06-005,18-011-06-006,18-

011-06-007

District 04 Super District 06

3581 Rockbridge Road, Stone Mountain, GA 30083

3605 Rockbridge Road, Stone Mountain, GA 30083

3611 Rockbridge Road, Stone Mountain, GA 30083

3599 Rockbridge Road, Stone Mountain, GA 30083 3593 Rockbridge Road, Stone Mountain, GA 30083

3581 Rockbridge Road, Stone Mountain, GA 30083

- Please review general comments
- Septic system installed on September 23, 1960 for property 3605
- Septic system installed on September 23, 1960 for property 3611

Total acres 4.8

$Z-21-1243934 \quad 2021-2110 \ / \ 18-011-06-001, \ 18-011-06-004, 18-011-06-005, 18-011-06-006, 18-010-06-006, 18-010-06-006, 18-010-06-006, 18-010-06-006, 18-010-06-006, 18-010-06-006, 18-010-06-006, 18-010-06-006, 1$ N.3

011-06-007

District 04 Super District 06

3581 Rockbridge Road, Stone Mountain, GA 30083

3605 Rockbridge Road, Stone Mountain, GA 30083

3611 Rockbridge Road, Stone Mountain, GA 30083

3599 Rockbridge Road, Stone Mountain, GA 30083

3593 Rockbridge Road, Stone Mountain, GA 30083

3581 Rockbridge Road, Stone Mountain, GA 30083

- Please review general comments
- Septic system installed on September 23, 1960 for property 3605
- Septic system installed on September 23, 1960 for property 3611

Total acres 4.8

N.4 LP-21-1244555 2021-2111 / 15-162-04-008

District 05 Super District 07

5011 Covington Highway, Decatur, GA 30035

Please review general comments

Total acres 0.61

N.5 Z-21-1244408 202102112 / 15-162-04-008

District 05 Super District 07

5011 Covington Highway, Decatur, GA 30045

Please review general comments

Total acres 0.61

LP-21-1244580 2021-2113 / 16-168-01-008 N.6

District 05 Super District 07

2346 Pine Mountain Street, Lithonia, GA 30058

Please review general comments

Total acres 1.2

DeKalb County Board of Health

445 Winn Way - Box 987 Decatur, GA 30031

404.294.3700 • www.dekalbhealth.net

Board of Health

N.7 **Z-21-1244581 2021-2114 / 16-168-01-008** District 05 Super District 07

2346 Pine Mountain Street, Lithonia, GA 30058

- Please review general comments

Total acres 1.2

N.8 **TA-21-1244599 2021-2115**

District 02 Super District 06

North Druid Hills Briarcliff Node, Atlanta, GA 30329

- Please review general comments

Total acres (not stated)

N.9 **Z-21-1244535 2021-2116 / 18-152-01-005, 18-152-01-006, 18-152-01-054**

District 02 Super District 06

2490 North Druid Hills Road, Atlanta, GA 30329

- Please review general comments
- Several surrounding properties with septic system installed Total acres 5.6
- N.10 **LP-21-1244541 2021-2117 / 16-167-08-010** District 05 Super District 07 2328 Pine Mountain Street, Lithonia, GA 30058
 - Please review general comments
 - Several surrounding properties with septic system installed Total acres 0.79
- N.11 **Z-21-1244542 2021-2118 / 16-167-08-010** District 05 Super District 07

2328 Pine Mountain Street, Lithonia, GA 30058


- Please review general comments
- Several surrounding properties with septic system installed

Total acres 0.79



DeKalb County Department of Planning & Sustainability

Michael L. Thurmond Chief Executive Officer Andrew A. Baker, AICP Director



APPLICATION TO AMEND OFFICIAL ZONING MAP OF DEKALB COUNTY, GEORGIA

	Z/GZ No Filing Fee:
Date Received:	Filing Fee: Application No.:
Applicant: Aisha J. Thomas of AJT LAW	E-Mail: aisha@ajtlawfirm.com
Applicant Mailing Address: 931 MONROE DR. NE SUITE A 102-610, ATLANTA, GEORG	GIA 30308
Applicant Phone: 313-516-7294	Fax: <u>866-476-1026</u>
Owner(s): Datona Properties, LLC (If more than one owner, attach as E	E-Mail: danac5006@yahoo.com
Owner's Mailing Address: 5006 Laythan Jace Ct., Snellville, GA 30039	
Owner(s) Phone:	Fax:
Address/Location of Subject Property: 2328 Pine N	Mountain St., Lithonia GA 30058
District(s): Land Lot(s):	Block: Parcel(s:
Acreage: 0.79 Co	mmission District(s): 5 & 7
Present Zoning Category: M	Proposed Zoning Category: MR-1
Present Land Use Category: LIND	******************
	FOLLOWING BEFORE SIGNING
	ore the Planning Department accepts it. It must include the ttachments. An application, which lacks any of the required and shall not be accepted.
In accordance with the Conflict of Interest in Zo must be answered:	Campaign Contributions ning Act, O.C.G.A., Chapter 36-67A, the following questions campaign contributions to a local government official within is application? Yes No
If the answer is yes, you must file a disclosishowing;	ure report with the governing authority of DeKalb County
The name and official position contribution was made. The dollar amount and description	of the local government official to whom the campaign of each campaign contribution made during the two years this application and the date of each such contribution.
NOTARY EXPIRATION DATE / SEAL 330 West Ronce de Leon Avenu [voice] 404371 2155 Planning Fax Web Address http://	r the application is first filed and must be submitted to the b County, 1300 Commerce Drive, Decatur, Ga. 30030. SIGNATURE OF APPLICANT / DATE Check One: Owner Agent = - Suites 100-500 - Decatur, Georgia - 30030 [404] 371-4556 [Development Fax] (404) 371-3007 www.ekalbcountyga.gov/planning andd velopment@dekalbcountyga.gov Revised 1/1/17
SASSESSE OF THE PARTY OF THE PA	



404.371.2155 (o) 404.371.4556 (f) DeKalbCountyGa.gov Clark Harrison Building 330 W. Ponce de Leon Ave Decatur, GA 30030

Chief Executive Officer
Michael Thurmond

DEPARTMENT OF PLANNING & SUSTAINABILITY

Director

Andrew A. Baker, AICP

PRE-APPLICATION FORM

REZONE, SPECIAL LAND USE PERMIT, MODIFICATION, AND LAND USE (Required prior to filing application: signed copy of this form must be submitted at filing)

(470) 1/20 1 aisha Onit lawfirm
Applicant Name: Aisha Thomas Phone: 357-4639 Email: aisha @ajtlawfirm Con
Property Address: 2328 Pine Mountain 34,412 =.f.
Tax Parcel ID: 16-167-08-010 Comm. District(s): 537 Acreage: 39-6015
Property Address: 2328 Pine Mountain Tax Parcel ID: 16-167-08-010 Comm. District(s): 527 Acreage: 39-acres Existing Use: 5-F detached house Proposed Use 35-f. affacted townhomes
Supplemental Regs: Overlay District: DRI:
Rezoning: Yes X No
Existing Zoning: Square Footage/Number of Units:
Rezoning Request:
Land Use Plan Amendment: Yes No No No Now Proposed Land Use: SUB Consistent Inconsistent Special Land Use Permit: Yes No Article Number(s) 27- Special Land Use Request(s)
Major Modification:
Existing Case Number(s):
Condition(s) to be modified:

WHAT TO KNOW BEFORE YOU FILE YOUR AFTERCATION
Pre-submittal Community Meeting: Review Calendar Dates: PC: BOC:
Owner Authorization(s): Campaign Disclosure:
Zoring Conditions: Community Council Meeting: Public Notice, Signs:
Troo Survey Conservation: Land Disturbance Permit (LDP): Sketch Plat:
Bldg Permits: Fire Inspection: Business License: State License:
Lighting Plan: Tent Permit: Submittal Format: NO STAPLES, NO BINDERS PLEASE
Review of Site Plan
Density: 2.37 u Density Bonuses: Open Space: Enhanced
Density: 2014 Density Bonuses: wides cide corner rear Lot Size:
Open Space: Setbacks: front sides side corner rear Lot Size:
Frontage: Street Widths: Landscape Strips: Buffers: Screening:
Parking Lot Landscaping: Parking - Auto: Parking - Bicycle: Screening:
Streetscapes: Sidewalks: Fencing/Walls: Bldg. Height: Bldg.
Orientation: Bldg. Separation: Bldg. Materials: Roofs: Fenestration:
Façade Design: Garages: Pedestrian Plan: Perimeter Landscape Strip:
Possible Variances:
Comments:
No site plan presented @ pre-app.
Planner: Melora Jurinau Date 8/5/20
Filing Fees
REZONING: RE, RLG, R-100, R-85, R-75, R-60, MHP, RSM, MR-1
RNC, MR-2, HR-1, HR-2, HR-3, MU-1, MU-2, MU-3, MU-4, MU-5 \$750.00 OI, OD, OIT, NS, C1, C2, M, M2 \$750.00
LAND USE MAP AMENDMENT
SPECIAL LAND USE PERMIT \$400.00
p:\current_planning\forms\application forms 2018\pre application conference form.docx 11/01/2018 MMA

December 16,2020 7pm SIGN-IN SHEET 2004

NAME	ADDRESS OR AFFILIATION	PHONE#	EMAIL
Jan Costello			Janrostello Egrail con
Bina S. Manghay	8179 Pleasant Hill Rd		manghamlaw Patt, net
ARS / AIS	7195 Turnerhill Rel		The restriction and the restriction
S. Nichols /ARS	7195 Turnenh.11 Rd	A STATE OF THE STA	The second secon
Alsha Thomas	Managing Attorney		AISha@ Ait lawfinor. Con
Chris Pierre	Architect		Chrispierre Ocs.com
Ramon Tookes	Dereloper	7 A 0071400	ramon toukes@ gota 1.com
Dana Christian	owner	770 3314858	in so adatona propertie sice
Anthony Christian	Owner	770 331 4857	inso @ datina propenties / c. co
			Carona propenties No. Co
		TO COLOR OF THE SECOND COL	

Datona Properties LLC 2140 McGee Rd Suite C630 Snellville, Ga 30078

Notice of Land Use Amendment Application Community Meeting

To: (Resident)

We are planning to apply for a Dekalb County Land Use Amendment to 2328 Pine Mountain Lithonia, Ga 30058.

Find out more about the project, ask questions, and voice your opinion at the following community meeting:

Date: December 16, 2020

Time: 7PM

Location: Zoom ID# 404 671 1818 Password 2328

If you have any questions about the meeting, please call 770-331-4858 or email info@datonapropertiesllc.com. We look forward to seeing you there!

Sincerely, Dana Christian email to These PPL

DeKalb County Neighborhood Registry - Commission Distric

First Name	Last Name	Email	Address	City	State	Zip Code	
Dennis	Allen	dennisallen05@comcast.net					Communit
Kenesha	Barksdale	kbarksdal22@gmail.com					Communit
Samson	Burrell	Samson_burrell@yahoo.com		entransation of the contrast of			Communit
Barbara	Campbell	dstcampbell@bellsouth.net			To StratelessMarket		Communit
Jan	Costello	janrcostello@gmail.com					Communit
Jay	Cunningham	jaycunningham2014@yahoo.com					Communit
Marshall	English	marshallenglishsr@yahoo.com					Communit
Tonya	Jones	mstonya@earthlink.net					Communit
Preston	Mercer	mercernic451@gmail.com	 M. martin and their defeatures of the economic result of the economic results and the economic and the economic				Communit
Joscelyn	- O'Neil	oneiloooo4@comcast.net	 Significant superior of the second sec				Communit
Charles	Peagler	konceptatlanta@bellsouth.net					Communit
Jonathan	Phillips	jonathanjaypee@aol.com					Communit
Danny	Tripplin	dadrtrip@yahoo.com					Communit
Wayne	Williams	w_duane_williams@yahoo.com	All the second of the second o				Communit
Michelle	Henson		4140 Creek Stone Court	Stone Mountain	GA	30083	State Rep I
Patricia	Elmore	pedge@urbanretail.com	2929 Turner Hill Rd	Lithonia	GA	30038	Stonecrest
Bina S.	Mangham	manghamlaw@att.net	8179 Pleasant Hill Rd	Lithonia	GA	30058	Eaast DeKa
Marcella	Salter	cellasalt5@yahoo.com	1664 Stone Meadow Rd	Lithonia	GA	30058	Ludst DCK
Larry	Salter	salter37@yahoo.conm	1664 Stone Meadow Rd	Lithonia	e de distante a espais	30058	
Denis	Travis	denisetravis74@gmail.com	1658 Stone Meadow Rd	Lithonia	GA	30058	
Harold	Morrie	harold53@hotmail.com	1743 Harmony Hills Ct	Lithonia	GA	30058	Harmony I
Consuelo	Espinoza Godden	goddenc@gptc.edu	6720 Marbut Road	Lithonia	GA	30058	Georgia Pi

Mail

STATEMENT OF INTENT AND JUSTIFICATION

and

Other Material Required by
DeKalb County Zoning Ordinance
for the
Application to Amend the Official Zoning Map
of

DATONA PROPERTIES, LLC c/o AJT LAW, LLC

For

2328 Pine Mountain St. DeKalb County, GA

Commission Districts 5 & 7

Submitted for Applicant by:

Aisha J. Thomas, Esq. AJT Law, LLC 931 Monroe Dr., Suite A 102-610 Atlanta, GA 30308 470-357-4639 STATEMENT OF INTENT

Please accept this letter on behalf of Datona Properties, LLC (DP), as property owner of 2328

Pine Mountain St., Lithonia, GA 30058. DP is requesting an amendment to the Comprehensive

Land Use Plan and a subsequent amendment to the Zoning of the aforementioned parcel under

Chapter 27, Section 7.3.1. of the Dekalb County Zoning Ordinance. This parcel was previously

owned by the decedent father of the Principal of DP for the fifteen years. DP is requesting the

amendments in order to fulfill the wishes of their father by developing housing on the parcel. This

legacy parcel is currently designated as Light Industrial District and zoned M.

There are currently two dilapidated residential structures on the parcel consisting of a trailer

and a single-family home. DP is respectfully requesting an amendment of the Comprehensive Land

Use Plan to change the use to Suburban or High Corridor in order to facilitate a rezoning to

Medium Density Residential (MR-1). MR-1 zoning would allow DP to develop a permitted use,

3-unit townhome structure on the parcel. The rental townhomes will meet the community housing

goals listed in the Comprehensive Land Use Plan by diversifying housing types and options while

providing new affordable workforce housing. The townhomes will consist of three, two-story

2,000 square feet units with a roof height of 33 feet.

For the foregoing reasons, the Applicant respectfully requests that the Dekalb County Board

of Commissioners amend the Comprehensive Land Use Plan and the Official Zoning Map. Please

note that the Applicant's Notice of Constitutional Allegations and Preservation of Constitutional

Rights have been submitted with this Application and are attached hereto and by this reference

incorporated herein.

This 31st day of December, 2020.

Respectfully submitted,

Rv.

Aisha J. Thomas, Esq.

Attorney for Applicant

2

APPLICATION TO AMEND OFFICIAL ZONING MAP

DEKALB COUNTY, GEORGIA

AJT Law (the "Applicant"), submits this application to amend Official Zoning Map for approximately .79 acres that are located 2328 Pine Mountain St., Lithonia, Georgia 30058 (the "Property"). The Property has a current land use of Light Industrial District and is zoned (M). The Applicant has also requested an amendment of Comprehensive Land Use Plan to Suburban or Highway Corridor and amendment of the zoning to Medium Density Residential (MR-1), in accordance with Section 27-832 of the Zoning Ordinance of Dekalb County, to allow for the development of a new three-unit townhome development that will provide workforce housing to the community.

The Applicant responds to the following standards governing the exercise of the zoning power for amendment of the Official Zoning Map requests:

A. Whether the zoning proposal is in conformity with the policy and intent of the Comprehensive Plan.

The Applicant's zoning proposal is not currently in conformity with the policy and intent of the Comprehensive Plan but has submitted a concurrent application to Amend the Comprehensive Land Use Plan. The Applicant is requesting a down-zoning from Light Industrial (M) to MR-1.

B. Whether the zoning proposal will permit a use that is suitable in view of the use and development of adjacent and nearby property or properties.

The Applicant's zoning proposal will permit a use that is suitable in view of the use and development of adjacent and nearby property or properties. The Property is currently zone Light Industrial District (M) however it was previously zoned residential and currently has two single-family structures on the property. The adjacent parcels south and northwest of the Property are developed with residential homes and zoned Residential Estate (RE).

C. Whether the property to be affected by the zoning proposal may have a reasonable economic use as currently zoned.

While the Property currently has some economic value, the Property is currently underdeveloped with older single-family structures with functional obsolescence. The property is also relatively small for a potential commercial development. As a result, the Property does not have a reasonable economic use as currently zoned without an amendment to the rezoning map as requested by the Applicant.

D. Whether the zoning proposal will adversely affect the existing use or usability of adjacent or nearby property or properties.

The Applicant's zoning proposal will not adversely affect the existing use or usability of adjacent or nearby property or properties. The Applicant's proposal is compatible with the nearby residential uses and provides a buffer to the adjacent commercial uses. The proposed use are three townhomes which will be available for lease to the community.

E. Whether there are other existing or changing conditions affecting the use and development of the property which give supporting grounds for either approval or disapproval of the zoning proposal.

As indicated above, the Applicant proposes a development that will be compatible with the adjacent land uses. The development will support the local community goals by diversifying the housing type and providing workforce housing.

F. Whether the zoning proposal will adversely affect historic buildings, sites, districts, or archaeological resources.

The Applicant's zoning proposal will not impact historic buildings, sites, districts or archaeological resources.

G. Whether the zoning proposal will result in a use which will or could cause an excessive or burdensome use of existing streets, transportation facilities, utilities, or schools.

The Applicant's zoning proposal will not result in uses which will or could cause excessive or burdensome use of existing streets, transportation facilities, utilities, or schools.

The addition of new three-unit three-bedroom townhomes may possibly bring in new students but would not be burdensome to the schools.

The Applicant respectfully requests that the Dekalb County Board of Commissioners amend the Official Zoning Map.

NOTICE OF CONSTITUTIONAL ALLEGATIONS AND PRESERVATION OF CONSTITUTIONAL RIGHTS

APPLICATION FOR LAND USE AMENDMENT AND REZONING DEKALB COUNTY, GEORGIA

Georgia Law and the procedures of Dekalb County Zoning Ordinance require us to raise Federal and State Constitutional objections during the land use amendment and rezoning application process. While the Applicant anticipates a smooth application process, failure to raise constitutional objections at this stage may mean that the Owner/Applicant will be barred from raising important legal claims later in the process. Accordingly, the Applicant raises the following constitutional objections at this time:

The existing inconsistent zoning classifications constitute, and all zoning and plan classifications intervening between the existing inconsistent zoning classification and that required to develop this project would constitute a taking of the owner's private property without just compensation and without due process in violation of the Fifth Amendment and Fourteenth Amendment of the Constitution of the United States, and Article I, Section I, Paragraph I and Article I, Section III, Paragraph I of the Constitution of the State of Georgia and the Due Process Clause of the Fourteenth Amendment of the United States Constitution and the Equal Protection Clause of the Fourteenth Amendment to the Constitution of the United States.

The Applicant further respectfully submits that the DeKalb County Board of Commissioners cannot lawfully impose more restrictive standards upon the development of the property than presently exists as to do so not only would constitute a taking of the property as set forth above, but also would amount to an unlawful delegation of their authority, in response to neighborhood opposition, in violation of Article IX, Section IV, Paragraph II of the Georgia Constitution. Moreover, in the event of opposition to the proposed rezoning, the Applicant submits that opponents do not have standing to assert opposition and can prove no special damages as per the specially aggrieved citizen test.

Accordingly, the Applicant respectfully requests that the DeKalb County Board of Commissioners grant the Amendment to the Comprehensive Land Use Plan and the Amendment to Official Zoning Map requested by the Applicant.

2019117889 DEED BOOK 27721 Pg 514 Filed and Recorded: 8/9/2019 3:53:00 PM

Recording Fee: \$12.00

Real Estate Transfer Tax: \$80.00

Prepared By: 0391778872 0848497841

Return Recorded Document to: PAVIELLE DORTCH, LLC 881 PONCE DE LEON AVENUE, STE 4 ATLANTA, GA 30306 PARCEL ID: Property 1: 16-167-08-010

LIMITED WARRANTY DEED

STATE OF GEORGIA COUNTY OF FULTON

FILE #: 19-05032

THIS INDENTURE made this August 9, 2019 between Carolyn Broughton N/K/A Carolyn Christian, of the County of DeKalb and State of Georgia, as party or parties of the first part, hereinunder called Grantor, and Datona Properties, LLC, a Georgia Limited Liability Company, as party or parties of the second part, hereinafter called Grantee (the words "Grantor" and "Grantee" to include their respective heirs, successors and assigns where the context requires or permits).

WITNESSETH that: Grantor, for and in consideration of the sum of TEN AND NO/100 DOLLARS (\$10.00) and other good and valuable considerations in hand paid, at and before the sealing and delivery of these presents, the receipt whereof is hereby acknowledged, has granted, bargained, sold, aliened, conveyed and confirmed, and by these presents does grant, bargain, sell, alien, convey and confirm unto the said Grantee.

All tract or parcel of land, With house and all other improvements located thereon, lying and being in Land Lot 167 of the 15th District of DeKalb County, Georgia, fronting 110 feet on Jacksonville street, and bounded on the North by Lots known as the Frank Aycox and CE. Cannon lots: With 315 feet bounded on the East by property of CE. Cannon: With 110 feet bounded on the South by property of Carl Goddard, and thence running 315 feet back to Jacksonville Street and then along said Jacksonville Street to the starting point.

Subject Property Address: 2328 PINE MOUNTAIN STREET, Lithonia, GA 30058

Parcel ID: 16 167 08 010

This Deed is given subject to all easements and restrictions of record, if any.

TO HAVE AND TO HOLD the said tract or parcel of land, together with all and singular the rights, members and appurtenances thereof, to the same being, belonging or in anywise appertaining, to the only proper use, benefit and behoof of the said Grantee, forever in FEE SIMPLE, subject, however, to all liens, exceptions, easements, rights-of-way, covenants, conditions, restrictions, reservations, encroachments, protrusions, shortages in area, boundary disputes and discrepancies, matters which could be discovered or would be revealed by, respectively, an inspection or current survey of the Property, encumbrances, impositions (monetary and otherwise), access limitations, licenses, leases, prescriptive rights, rights of parties in possession, rights of tenants, co-tenants, or other co-owners, and any and all other matters or conditions affecting the Subject Property, as well as standby fees, real estate taxes, and assessments on the Property for the current year and prior and subsequent years, and subsequent taxes and assessments

2019117889 DEED BOOK 27721 Pg 515 Debra DeBerry Clerk of Superior Court DeKalb County, Georgia

for prior years due to change in land usage or ownership, and any and all zoning laws, regulations, and ordinances of municipal and other governmental authorities affecting the Property (all of the foregoing being collectively referred to as the "Permitted Encumbrances").

AND THE SAID Grantor will warrant and forever defend the right and title to the above described property unto the said Grantee against the claims of all persons by, through and under the above named grantor, but not otherwise provided, however, that Grantor's conveyance of the Property and Grantor's warranties of title contained in this Deed are and shall be subject to the Permitted Encumbrances.

IN WITNESS WHEREOF, Grantor has hereunto set grantor's hand and seal this day and year first above written.

Signed, sealed and delivered in the presence of:

Witness

PAVIELLE DORTCH

NOTARY FUBLIC FULTOR COUNTY, GEORGIA MY COMMUNICATION EXPIRES Carolyn Broughton N/K/A Carolyn

Christian



404.371.2155 (o) 404.371.4556 (f) DeKalbCountyGa.gov Clark Harrison Building 330 W. Ponce de Leon Ave Decatur, GA 30030

Chief Executive Officer

DEPARTMENT OF PLANNING & SUSTAINABILITY

Director

Michael Thurmond

Andrew A. Baker, AICP

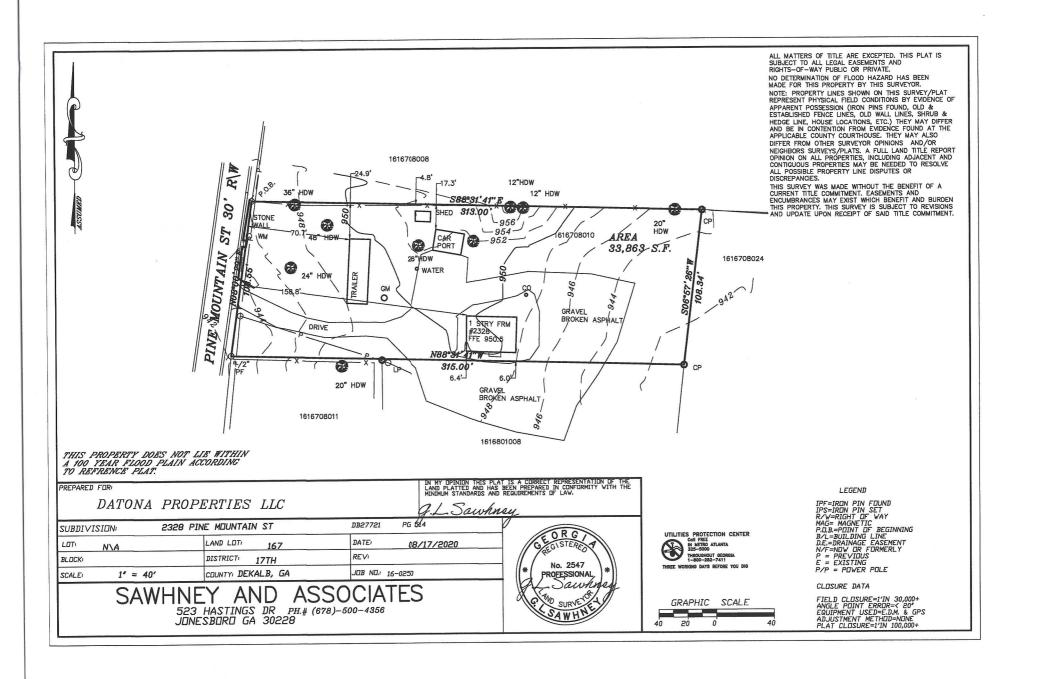
REZONE APPLICATION AUTHORIZATION

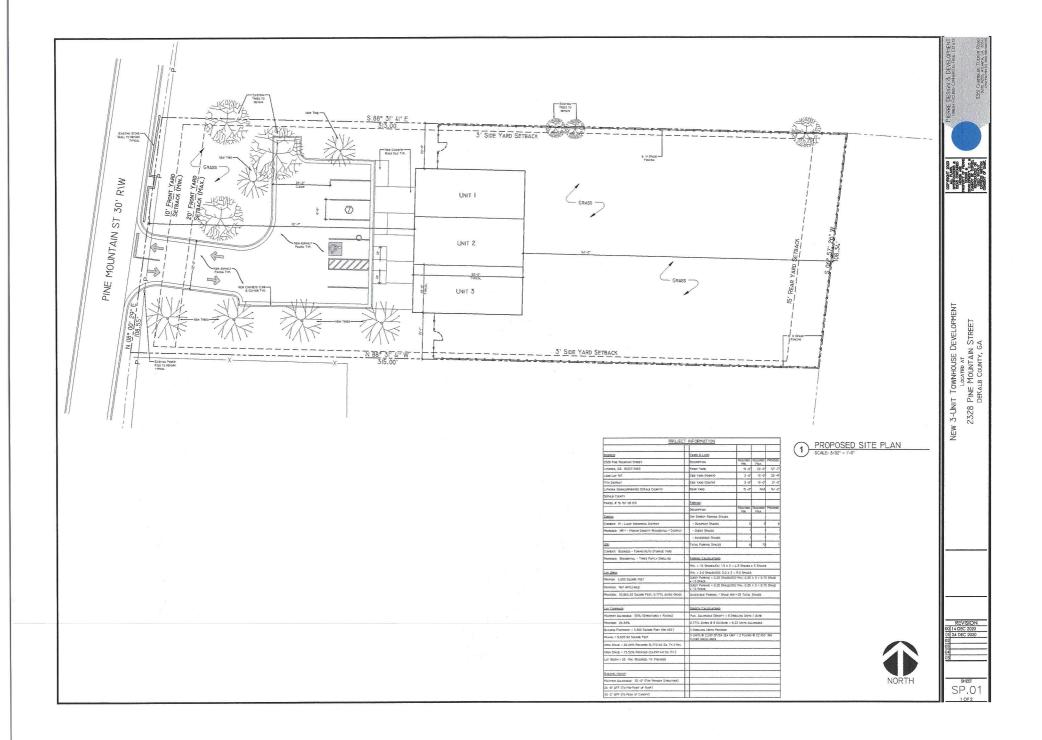
Completion of this form is required if the individual making the request is not the owner of the property.

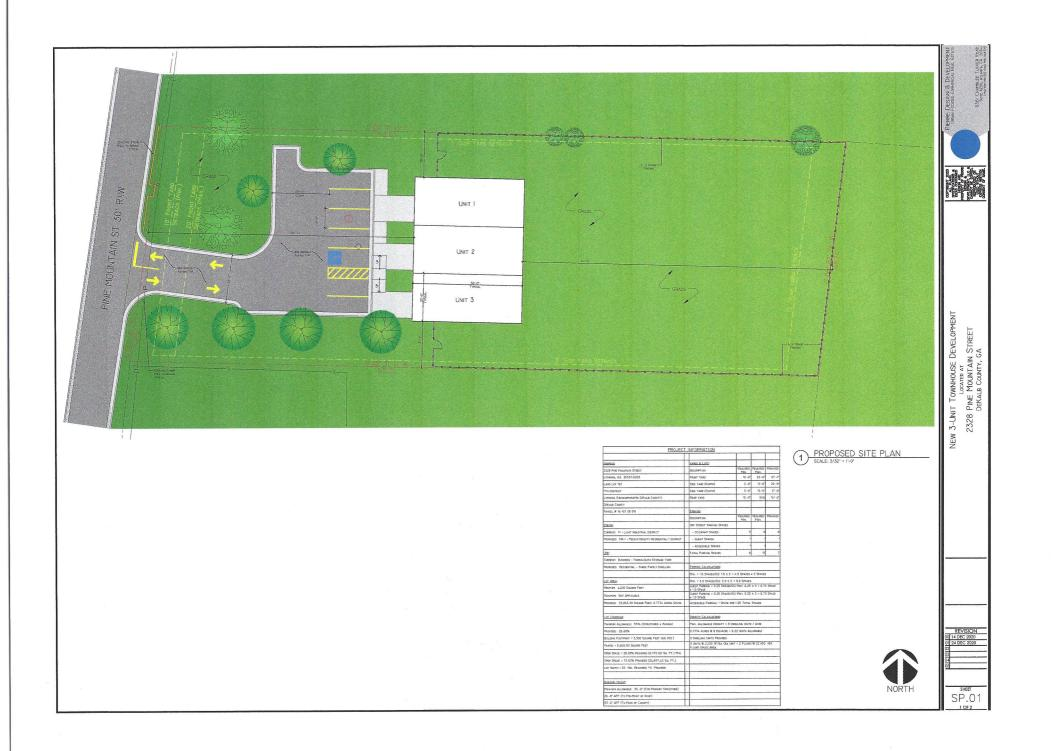
DATE: 12.22.2020 **CHECK TYPE OF APPLICATION:** (LAND USE PLAN (REZONE () MINOR MODIFICATION TO WHOM IT MAY CONCERN: being (owner)/(owners) of the property described below or attached hereby delegate authority to (Name of Applicant or Agent Representing Owner) to file an application on (my) / (our) behalf. Notary Public **Notary Public** Owner **Notary Public** Owner

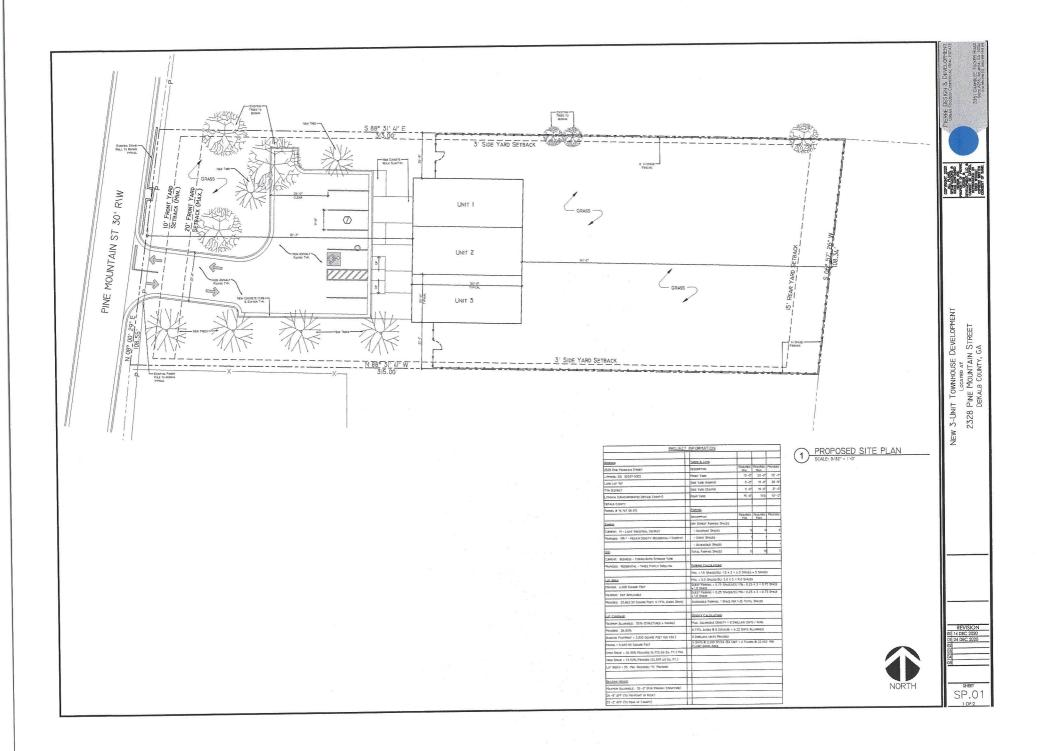
LEGAL DESCRIPTION

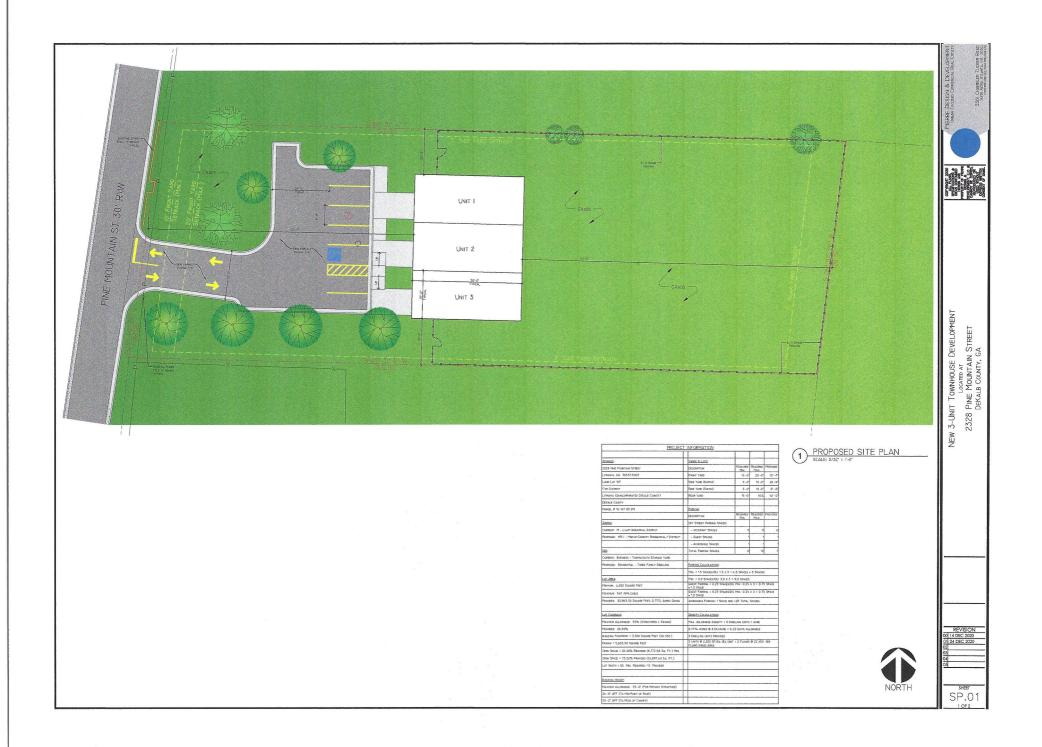
All tract or parcel of land, With house and all other improvements located thereon, lying and being in Land Lot 167 of the 15th District of DeKalb County, Georgia, fronting 110 feet on Jacksonville street, and bounded on the North by Lots known as the Frank Aycox and CE. Cannon lots: With 315 feet bounded on the East by property of CE. Cannon: With 110 feet bounded on the South by property of Carl Goddard, and thence running 315 feet back to Jacksonville Street and then along said Jacksonville Street to the starting point.



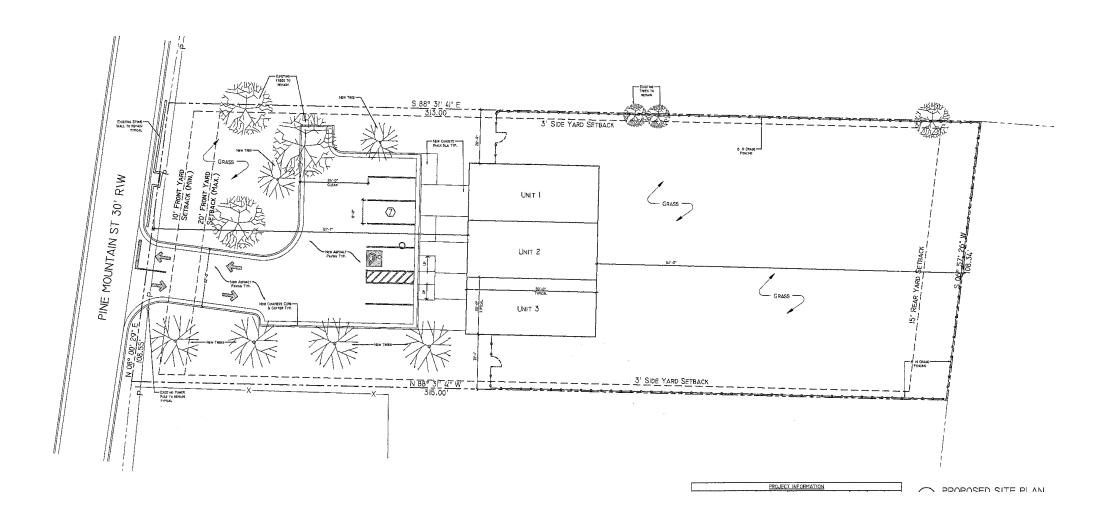






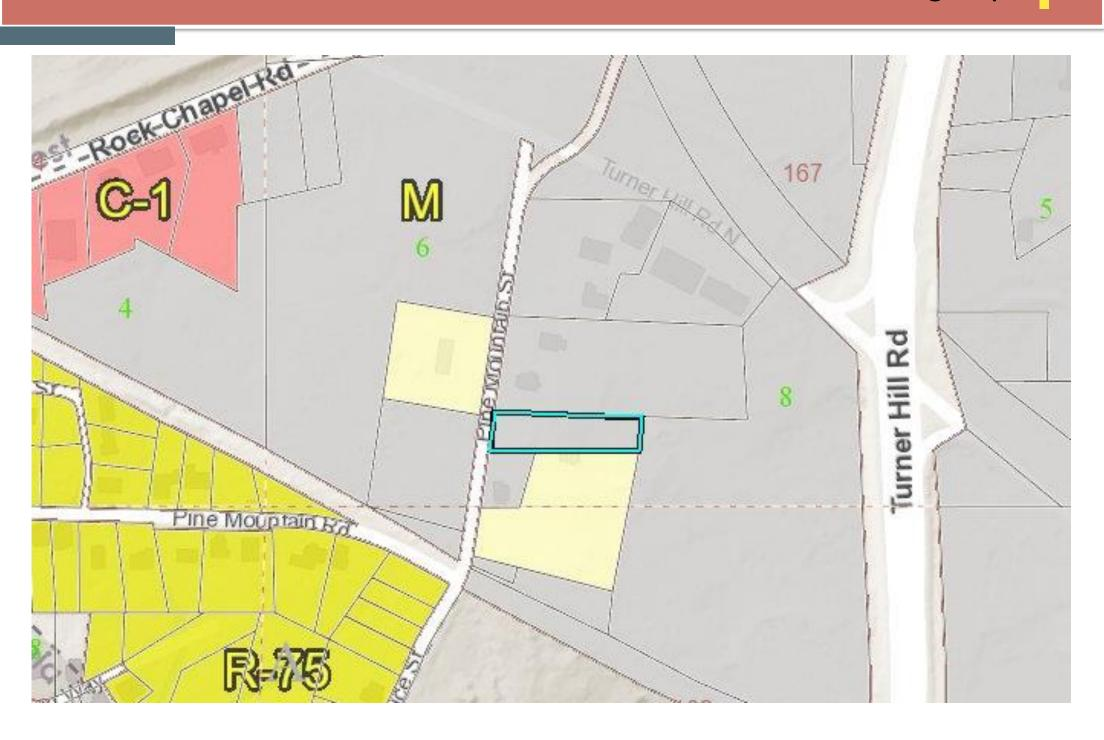




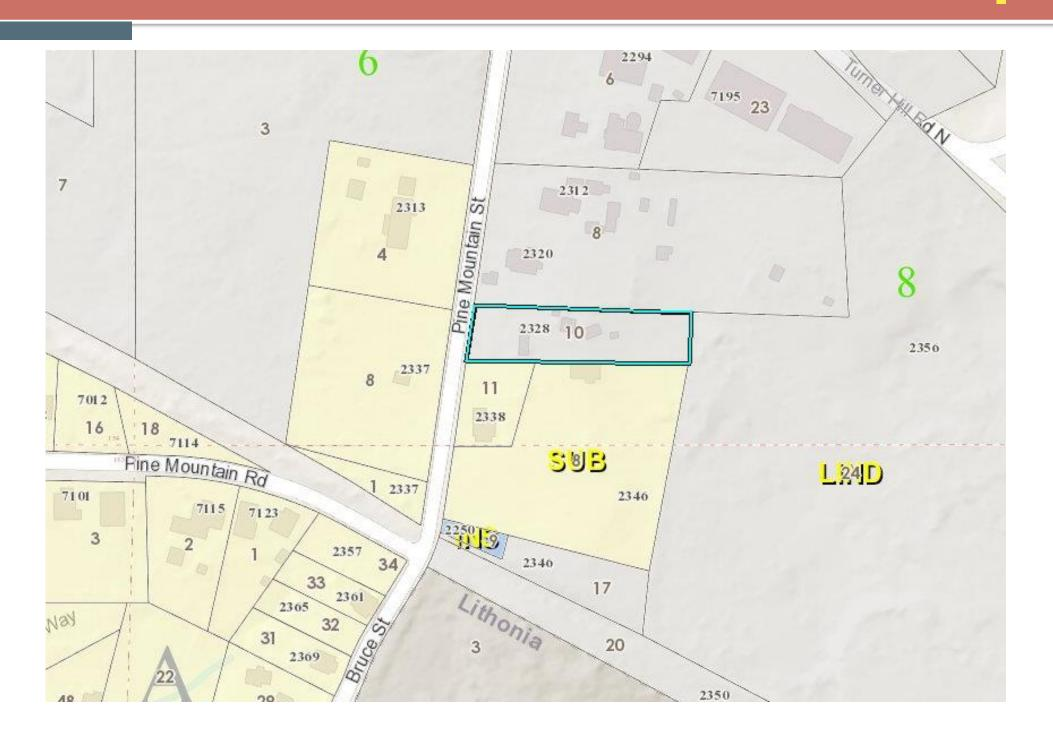


Building Design Rendering





Land Use Map



N. 11 Z-21-1244542 Aerial View



N. 11 Z-21-1244542 Site Photo

