

#### **DeKalb County Department of Planning & Sustainability**

## 330 Ponce De Leon Avenue, Suite 500 Decatur, GA 30030

(404) 371-2155 / plandev@dekalbcountyga.gov

Michael Thurmond Planning Commission Hearing Date: May 4, 2021 5:30 PM Board of Commissioners Hearing Date: May 27, 2021 5:30 PM

#### **STAFF ANALYSIS**

Case No.:	Z-21-1244671	Agenda #: N5		
Location/Address:	4743 Flat Shoals Pkwy, Decatur, GA 30034	Commission District: 03 Super District: 07		
Parcel ID:	15-061-03-001			
Request:	Request to rezone the property from O-I (Office Institutional) to MR-1 (Medium Density Residential) to allow for the development of 122 townhomes.			
Property Owner(s):	Daterco, Inc.			
Applicant/Agent:	D.R. Horton, Inc. c/o Batt	le Law P.C.		
Acreage:	17.52 acres			
Existing Land Use:	Vacant			
Surrounding Properties:	To the north of the subject property is Flat Shoals Parkway, to the south is residential, to the west is residential, and to the east is commercial.			
Adjacent Zoning:	North: NS South: R-100	East: NS, MR-1, R-100 West: MR-1, RSM		
Comprehensive Plan:	Neighborhood Center (N	Consistent Inconsistent		
Proposed Density: 6.85 ur	nits per acre	Existing Density: 0 units per acre		
Proposed Square Ft.: N/A		Existing Units/Square Feet: N/A		
Proposed Lot Coverage: Unknown		Existing Lot Coverage: negligible		

#### **Subject Property**

The subject property is a 17.52 acre site located on the south side of Flat Shoals Parkway and about 640 feet west of Wesley Chapel Road. The property is currently heavily forested and is split by Woodberry Parkway. The property is currently zoned OI (Office Institutional) and is bordered by both commercial and residential uses. Bordering the eastern property line are commercial uses. These commercial uses consist of an existing restaurant and bank zoned C-1 (Local Commercial) and NS (Neighborhood Shopping District). To the southeast of the subject property along the eastern property line is Parkway Grand, an existing garden-style apartment complex zoned R-100 (Residential Medium Lot-100). Bordering the western property line are both multifamily and single family residential units zoned MR-1 (Medium Density Residential) and RSM (Small Lot Residential). Bordering the northern property line is Flat Shoals Parkway and commercial uses that consist of both restaurant and retail zoned NS. The closest public schools to the subject property are Chapel Hill Elementary and Middle schools located about 1 mile east of the subject property.

#### **Zoning History**

Based on DeKalb County records, it appears that in 1989 Trinity Christian Center Santa Ana, Inc. requested to have the property rezoned from R-100 (Residential Medium Lot-100) to O-I (Office Institutional) for what we believe to be the development of a Christian broadcasting station. The request was approved with following conditions: "1. Access and road improvements as may be required by Georgia DOT and DeKalb Public Works; 2. Building limited to two stories." The *DeKalb County 2035 Comprehensive Plan* designates the subject property's future land use as Neighborhood Center (NC). The NC (Neighborhood Center) future land use designation allows for the development of townhomes and permits MR-1 (Medium Density Residential) zoning.

#### **Project Analysis**

The applicant is requesting to rezone the subject property from OI (Office Institutional) to MR-1 (Medium Density Residential-1) for the construction of 122 single-family attached units (i.e. townhomes). Each unit will have a garage. The units include both rear-entry and front entry models, with a portion of the rear-entry units facing Flat Shoals Parkway. The units will be constructed with craftsman style facades with a combination of brick, hardi-plank, board and batten, and fiber cement shake. The proposed development will meet the 20% minimum open space requirement and include a pocket park. The project will be primarily marketed to adults without children, empty nesters, and young professionals. The project will have ingress/egress into Woodberry Parkway (a private road ), which intersects with Flat Shoals Parkway. The plan also appears to include the enhancement and installation of sidewalks along the private road (Woodberry Parkway).

#### **Impact Analysis**

#### A. Whether the zoning proposal is in conformity with the policy and intent of the comprehensive plan:

The proposed rezoning is in conformity with the policies and intent of the *DeKalb County Comprehensive Plan*. The *Comprehensive Plan* designates this site as NC (Neighborhood Center) which has an intent to "identify areas that can serve the local neighborhood's needs for goods and services. These areas shall complement the character of neighborhoods and the location of the commercial areas shall reduce automobile travel, promote walkability and increased transit usage. These areas consist of a neighborhood focal point with a concentration of activities such as general

retail, neighborhood commercial, professional office, higher-density housing, and appropriate public and open space uses that are easily accessible by pedestrians. The proposed density for areas of this type is up to 24 dwelling units per acre" (pg. 67).

Moreover, the subject property sits just outside of the relative core of this Neighborhood Center node near the intersection of Wesley Chapel Road and Flat Shoals Parkway. The preferred maximum densities and maximum building heights for this area is 12-24 dwelling units per acre and 2-3 stories, respectively. However, given the requested zoning, MR-1 (Medium Density Residential-1), the subject property would be permitted up to 140 dwelling units per acre (i.e. 17.52 ACs x 8 DU/AC = 140.16 DU/AC) and up to 3 stories or 45 feet. The applicant is allowed a base maximum density of 8 units per acre and a bonus maximum density of 12 units per acre, with the inclusion of certain amenities or other sustainable practices. The bonus maximum yields 210 units. However, the applicant has not requested bonus density. The proposal does not exceed the maximum number of units allowed, maximum density, or maximum height.

## B. Whether the zoning proposal will permit a use that is suitable in view of the use and development of adjacent and nearby properties:

The proposed rezoning to MR-1 (Medium Density Residential-1) for the development of 122 townhomes will permit a suitable use of the subject property. The current residential zoning of surrounding properties consist of R-100, RSM, and MR-1 designations. Within these zoning districts are existing single-family and multi-family units. Townhome development is a preferred use in the Neighborhood Center character area. The goal is to funnel higher density development to the character area and away from surrounding suburban areas, where applicable. Additionally, the existing commercial portions of the node would support the higher density development and vice versa, which would ultimately reduce the need for travel beyond the general vicinity for neighborhood services. This proposal is consistent with these goals and may be compatible with the existing development patterns.

## C. Whether the property to be affected by the zoning proposal has a reasonable economic use as currently zoned:

The subject property does not appear to have reasonable economic use with the current zoning (O-I). Considering that the existing residential properties adjacent to the subject property are currently zoned R-100, RSM, and MR-1 and do have reasonable economic use, it is expected that the rezoning of the subject site from OI to MR-1 will present reasonable economic use for the subject property.

## D. Whether the zoning proposal will adversely affect the existing use or usability of adjacent or nearby property:

The rezoning request from O-I (Office Institutional) to MR-1 (Medium Density Residential) should not adversely affect the use or usability of adjacent properties. The current environment around the subject property consists of primarily single-family and multi-family residential units. The subject property would be used in a residential manner; consistent with the existing uses in the vicinity.

E. Whether there are other existing or changing conditions affecting the use and development of the property, which give supporting grounds for either approval or disapproval of the zoning proposal:

There are existing conditions on the site that were approved in 1989 (CZ-89011). These conditions prevent any development on the site from exceeding 2-stories and requires that the property comply with Georgia DOT road and access improvements as required. Based on the submitted plans it appears that the conditions have been considered and incorporated into the designs.

See Criterion D as well.

F. Whether the zoning proposal will adversely affect historic buildings, sites, districts, or archaeological resources:

There are no known historic buildings, sites, districts or archeological resources that would be adversely affected by the rezoning request from O-I (Office Institutional) to MR-1 (Medium Density Residential).

G. Whether the zoning proposal will result in a use which will or could cause an excessive or burdensome use of existing streets, transportation facilities, utilities, or schools:

The requested rezoning will contribute to traffic volume impacts on Flat Shoals Parkway. Coordination with the Georgia Department of Transportation (GDOT) and the County Transportation Division will be paramount. Although the number of proposed units does not warrant a traffic impact study, at a minimum, it is recommended that the applicant perform a traffic signal study for the intersection of Flat Shoals Parkway and Woodberry Parkway. A more expansive traffic impact analysis may be required based on present traffic conditions. Nonetheless, if adequately mitigated, the increased density is preferred within the character area.

H. Whether the zoning proposal adversely impacts the environment or surrounding natural resources.

The request for rezoning from O-I (Office Institutional) to MR-1 (Medium Density Residential) should not adversely impact the environment or surrounding natural resources. If approved, environmental impacts will be evaluated and proper mitigation will be determined during the land development permit phase.

#### **Compliance with district standards**

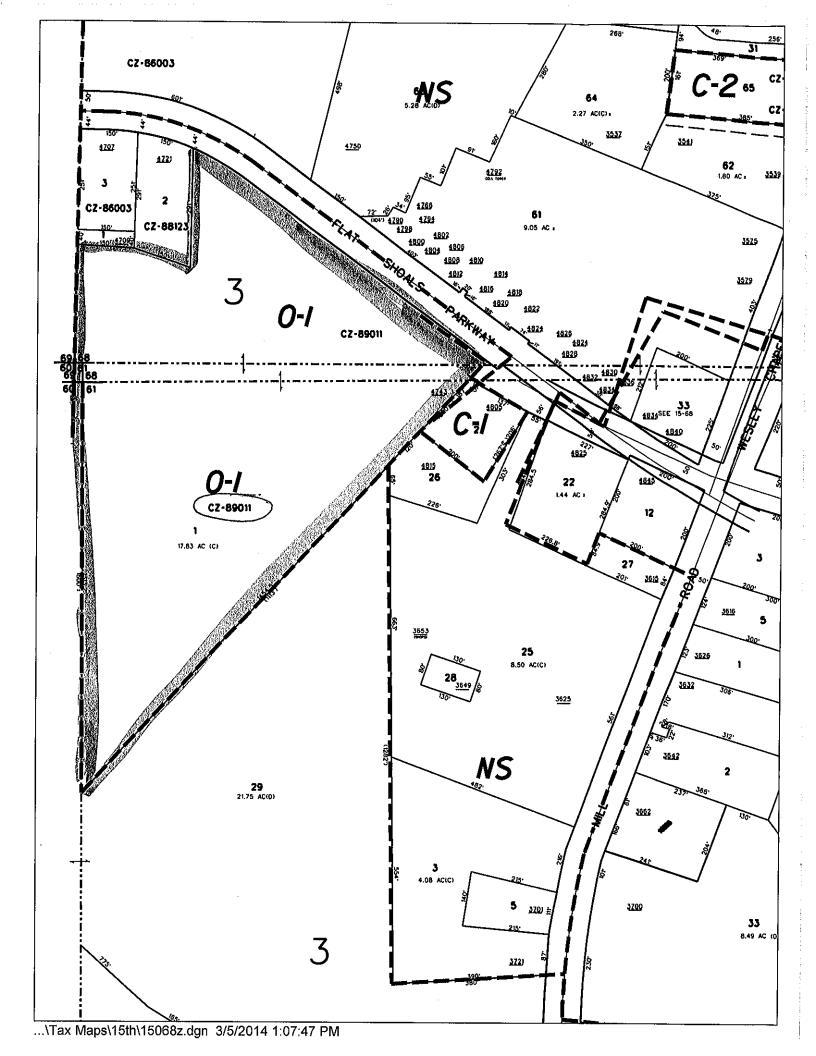
MR-1 STANDARD	REQUIREMENT	PROPOSED	COMPLIANCE
FRONT SETBACK	10ft min/20ft max	10ft min/20ft max	YES

FRONT W/ALLEY	5 FEET	5 FEET	YES
SIDE INTERIOR	O FEET W/ 3 FEET BUILDING SEPARATION	15 FEET	YES
REAR W/O ALLEY	15 FEET	15 FEET	YES
REAR W/ALLEY	10 FEET	10 FEET	YES
SFA MIN SIZE	1200 SQ. FT.	NOT SHOWN	TBD
SFA MAX HEIGHT	3 STORIES/45 FEET	2 STORIES	YES

#### **Staff Recommendation**

Based on the impact and zoning analysis above, the zoning proposal is consistent with the 2035 Comprehensive Plan. The Neighborhood Center (NC) future land use designation supports the requested zoning designation. The rezoning would add to the vitality of the surrounding neighborhood and mesh well with existing residential uses. The zoning proposal will not adversely affect the existing use or usability of adjacent properties, however, the development's impact on the adjacent road network may warrant mitigation Therefore, the Department of Planning and Sustainability recommends approval with the following conditions.

- 1. The subject property shall be developed in substantial conformity with the following site plans: "Flat Shoals Pkwy @ Woodberry Pkwy", prepared by Planners and Engineers Collaborative, and included in the rezoning application package submitted by D.R. Horton, Inc. c/o Battle Law P.C. to the Dekalb County Planning and Sustainability department.
- 2. The applicant shall coordinate with the Georgia Department of Transportation (GDOT) and the DeKalb County Transportation Division to mitigate the development's impact on Flat Shoals Parkway. Any required traffic impact analysis shall be completed prior to preliminary (sketch) plat approval. Mitigation to be provided by the developer and/or applicable public road improvement schedules must be presented to the Planning Commission during the preliminary (sketch) plat process.
- 3. 2. Buildings shall be limited to two stories or 35 feet.
- 4. The applicant must address all comments provided by Public Works water and sewer as well as traffic.
- **5.** No future phases shall be developed on the site.



#### DEKALB COUNTY BOARD OF COMMISSIONERS

#### ZONING AGENDA/MINUTES

MEETING DATE January 24. 1989

ITEM NO.	27.
RESOLUTION	
ORDINANCE	X
PROCLAMATION	· ·

SECT: Rezoning Application - Trinity Christian Center Santa Ana, Inc.

DEPARTMENT: Planning

ATTACHMENT: X Yes No 6 pp

PUBLIC HEARING: X Yes N

INFORMATION CONTACT: Mac Baggett c Charles Colen PHONE NUMBER: 371-2155

PURPOSE: Z-89011 - To consider the application of Trinity Christian Center Santa Ana, Inc., to rezone property located on the southwest side of Flat Shoals Road, approximately 650' northwest of Flakes Mill Road, from R-100 to

<u>DISTRICT</u>: \_\_\_\_1. \_\_\_2. \_\_\_3. \_\_\_4. \_\_\_X\_5. \_\_\_N

SUBJECT PROPERTY: 15-61-3-1 (4743 Flat Shoals Road). The property has frontage of 862' and contains 17.8 acres.

RECOMMENDATION(s): PLANNING DEPARTMENT: Approval with conditions. The request for OI is consistent with recommendations of the Comprehensive Plan and compatible with area zoning. Staff recommendation includes the following conditions:

- 1. Access and road improvements as may be required by Georgia DOT and DeKalb Public Works.
- 2. Building limited to two stories.

PLANNING COMMISSION: Approval per staff.

COMMUNITY COUNCIL: Deferral for a site plan.

ACTION:	FOR USE BY COMMI	SSION OFFICE/CLERK ONLY	
•	•	er, seconded by Commissioner tion as conditioned by the Pla	Williams, and
	*		
	•	•	
OPTED:	A124'89		

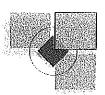
ADOPTED:	JAN 24 '89				•
	(DATE)		CERTIFIED:	JANZ4 (DATE	39
RESIDING OFFICE	E Lanice R ARD OF COMMISSION	NERS	CLERK, DEKALB COUNT	Y BOARD OF COM	MISSIONERS
•					
TRICT 1 - Jean Wi TRICT 2 - Sherry: TRICT 3 - Nathanie TRICT 4 - Robert 1 TRICT 5 - John S. ARGE - Robert 1	Sutton el Mosby	FOR	AGAINST	ABSTENTION	ABSEN: N
ARGE - Robert L ARGE - Annie Co	enion				Contracting to the second



### DeKalb County Department of Planning & Sustainability

Michael L. Thurmond Chief Executive Officer

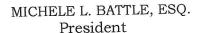
Andrew A. Baker, AICP Director



#### APPLICATION TO AMEND OFFICIAL ZONING MAP OF DEKALB COUNTY, GEORGIA

			Z,	/CZ No	
Data Parolyod:		Ann	•	Filing	Fee:
	D.R. Horton, Inc. etc.				
Applicant:	D.R. Horton, Inc c/c	Dame Law F.O	E-Mail:	mib@battlei	awpc.com
Applicant Malling	- One v	West Court Squar	e, Suite 750 Dec	atur, GA. 30030	
Applicant Phone	e:404-601-76	116	Fax:	404-745-00	)45
*******	Daterco, Inc	******	****** E-Mail: 4")	jdterry143@	**************************************
	Address: 2021 Crow		-		
	954-483-8			NA	
Address/Locatio	n of Subject Property:	4743 Flat	Shoals Parkway	Decatur, GA. 30	034
	Land Lot(s):				
Acreage:17	7.52	Commissi	on District(s):	3, 7	
Present Zoning	Category: OI	P	roposed Zoning (	Category:	MR-1
Present Land Us	se Category: N	<u>c</u>			
********		EAD THE FOLL			********
attachments and	be completed in its er I filing fees identified all be determined as in	on the attachme	nts. An application	on, which lacks a	It must include the any of the required
	Disc	losure of Campa	ılgn Contributio	<u>ns</u>	
In accordance w <u>must</u> be answere	ith the Conflict of Inte	rest in Zoning Ac	t, O.C.G.A., Chap	oter 36-67A, the	following questions
Have you the ap	oplicant made \$250 or liately preceding the fi	more in campai	gn contributions t ation?Ye	to a local govern esNo	ment official within
If the answer is showing;	yes, you must file	a disclosure repo	ort with the gove	erning authority	of DeKalb County
1. The cor 2. The	e name and official htribution was made. e dollar amount and d nediately preceding th	lescription of eac	h campaign cont	ribution made du	iring the two years
The disclosure of C.E.O. and the B	nust be filed within 10 eard of Commissioner	NOTAR EXPIRES	10 Comment	ce Drive, Decatur	, Ga. 30030.
MOTARY May nd Expiration da	JOGA V	GEORGY May 4, 2024 MBLG	GNATURE OF A	PPLICANT / DA	
	330 West Ponce de Le	on A TICO	00-500 – Decatu	r. Georgia – 30030	

330 West Ponce de Leon A. 2016 30-500 – Decatur, Georgia – 30030 [voice] 404.371.2155 – [Planning Fax] (404) 371-4556 [Development Fax] (404) 371-3007 Web Address <a href="http://www.dekalbcountyga.gov/planning">http://www.dekalbcountyga.gov/planning</a> Email Address: <a href="mailto:planning-and-development@dekalbcountyga.gov">planning-and-development@dekalbcountyga.gov</a>





February 5, 2021

RE: A Proposed Rezoning Project at 4743 Flat Shoals Parkway, Decatur, GA 30034

Dear Property Owner:

We would like for you to join our Zoom Video Meeting Saturday, February 20, 2021 from 11:00am – 12:00pm to discuss the proposed rezoning of the property located at 4743 Flat Shoals Parkway, Decatur, GA 30034. My client, D.R. Horton, Inc. is seeking to rezone the property to allow for the development of a Townhome Community.

Below are the meeting instructions. There are multiple ways for you to join the meeting, including via your computer, tablet, or cell phone, with or without video. If you are unable to make it, but would like to learn more, please contact our office at (404) 601-7616 ext. 2 or email us at <a href="mailto:bdc@battlelawpc.com">bdc@battlelawpc.com</a> and we'll send you a summary of the meeting.

You are invited to a Zoom meeting.

When: Feb 20, 2021 11:00 AM Eastern Time (US and Canada)

Website: https://otago.zoom.us/join

or

One Tap Mobile: 1.646.558.8656

Meeting Id: 850 9158 9657

**Passcode: 110187** 

Please contact our offices if you have any questions regarding the meeting.

Sincerely,

Michèle L. Battle



#### **Zoom Step by Step Instructions**

Go to <a href="https://otago.zoom.us/join">https://otago.zoom.us/join</a> and Enter the Meeting ID that you have been provided with in the appropriate field and click "Join" (the meeting ID will be a 9 digit or 10 digit number)

#### If joining from a mobile Device

If you are joining from a mobile device (Android smartphone/tablet, Apple iPhone/iPad) then it will simply prompt you to download the Zoom Cloud Meeting app from the App/Play Store.

#### If Joining from a Computer

When entering a Zoom meeting for the first time from a computer you may need to download a small application file. This process is easy to complete on all commonly used browsers. Google Chrome should automatically download the file.

Just before Entering the meeting you will be prompted to enter a display name. This name is simply to identify you in the meeting.

#### Join Audio via Computer

You will then be prompted how you wish to join your audio. If you wish to join audio via the telephone, follow the instructions further down, otherwise simply select Join Computer by Audio

#### Join Audio via Telephone

Dial in as using the number provided, however after entering the Meeting ID, you will be prompted to enter your Participant ID/Password. Simply enter this number followed by # and the video audio will then be synchronized.

#### **Raising Your Hand**

As the non-speaker if you wish to ask a question or make a point during the meeting it's good protocol to use the "Raise Hand" facility.

If the tool bar is not showing at the bottom of the Zoom window, place your cursor over the Zoom window so it appears and select the "Participants" icon.

A window listing other participants will appear, there is also a "Raise Hand" icon, click the icon to make it known to the Host that you would like to raise your hand.

If you wish to lower your hand, click the "Lower Hand" icon that will have replaced the "Raise Hand" icon.

#### Leave Meeting

To leave a meeting from Zoom on your desktop, select "End Meeting" then "Leave Meeting."

#### ×

## Registrants for 'D.R. Horton, Inc. - 4743 Flat Shoals Parkway C ommunity Meeting '

Search l	by name or email				Search
	Registrants	Email Address	Registration Date		
	Paulette Suggs	paulette_suggs@bellso uth.net	Feb 20, 2021 11:13 AM	Сору	
	Tiffany Hogan	tdhogan@drhorton.co m	Feb 20, 2021 11:05 AM	Сору	
	queenie jay	abdj7701@yahoo.com	Feb 20, 2021 10:57 AM	Сору	
	Joshua Mahoney	jsm@battlelawpc.com	Feb 20, 2021 10:55 AM	Сору	
	yt	msty21@aol.com	Feb 20, 2021 10:51 AM	Сору	
	E. Stevens	atgradio@gmail.com	Feb 20, 2021 10:44 AM	Сору	
Can	acel Registration Resend	Confirmation Email		< 1	>

## STATEMENT OF INTENT AND IMPACT ANALYSIS

and

Other Material Required by DeKalb County Zoning Ordinance for the Application for Rezoning

of

D.R. Horton, Inc. c/o Battle Law, P.C.

for

17.52± acres of land located at 4743 Flat Shoals Parkway

From OI to MR-1

Submitted for Applicant by:

Michèle L. Battle, Esq. Battle Law, P.C. One West Court Square, Suite 750 Decatur, Georgia 30030 Phone: (404) 601-7616

Fax: (404) 745-0045

Email: mlb@battlelawpc.com

#### I. STATEMENT OF INTENT

The Applicant, D.R. Horton, Inc., is seeking to rezone the 17.52 acres of undeveloped land located at 4743 Flat Shoals Parkway in unincorporated Dekalb County (the "Subject Property") from OI to MR-1 for the development of 120 townhomes at a density of 6.85 units per acre, which is less than the 8 units per acre allowed. The Subject Property has a land use designation of Neighborhood Center (NC).

It is the Applicant's desire to develop 120 townhomes on the Subject Property. The units include both rear-entry and front entry models, with a portion of the rear-entry units facing Flat Shoals Parkway. The units will be constructed with craftsman style facades with a combination of brick, hard-plank, board and batten, fiber cement shake. Additionally, each unit will have a garage. The proposed development will meet the 20% minimum open space requirement, which will include a pocket park. The project will be primarily marketed to adults without children, empty nesters and young professionals.

This document is submitted both as a Statement of Intent regarding this Application, a preservation of the Applicant's constitutional rights, and the Impact Analysis of this Application as required by the DeKalb County Zoning Ordinance. A surveyed plat and conceptual site plan of the Subject Property controlled by the Applicant has been filed contemporaneously with the Application, along with other required materials.

#### **II. IMPACT ANALYSIS**

(a) <u>Suitability of use</u>: The proposed rezoning will permit uses that are suitable in view of the uses and developments adjacent and nearby the Subject Property. The Subject Property is abutted by parcels zoned MR-1, R-100, RSM, NS, and C-1. The Subject Property is just

down the road from a commercial corridor where there are many restaurants and grocery stores. It is the Applicant's contention that the development of the Subject Property for townhomes is consistent with the abutting residential and commercial developments and will support existing businesses in the commercial district as well as attract new businesses to the district. The proposed development will allow for townhome units to be developed which are a step up in design and price points from the neighboring townhomes.

- (b) Effect on adjacent property: The proposed development will have a positive impact on the surrounding community, as it will support the commercial district that has developed in this area. It is anticipated that the proposed units will have a sales price starting between \$200,000 and \$225,000 whereas the average price point in the community is \$166,000. As a result, the proposed project will push up the housing price points in the area for single-family detached homes by helping to establish a floor for resale of existing homes in the area which are at the lower end of the housing market.
- (c) <u>Economic use of current zoning</u>: The Subject Property has no use as currently zoned. As a result of the COVID epidemic the office market has been severely impacted as business continue to adapt to their employees working from home. Existing office buildings are losing tenants daily which negatively impacts the ability to finance new office building development.
- (d) <u>Effect on public facilities</u>: The Subject Property is in an area with public utility availability. The proposed rezoning will not cause excessive use of streets, transportation facilities, or utilities in the area. Flat Shoals Parkway is a heavily used arterial road. All access to the community will be off Woodberry Parkway, and any project improvements required by DeKalb County will addressed.

(e) <u>Effect on historic building, sites, etc</u>. The approval of this Application will not have any

adverse impact on any historic buildings, sites, districts or archaeological resources in the

area.

(f) Compatibility with Comprehensive Land Use Plan. The Subject Property

has a land use designation of Neighborhood Center and is abutted by property with land

use designations of Neighborhood Center and Suburban. The MR-1 zoning district is a

permitted zoning district within the Neighborhood Center Land Use District.

**IV. CONCLUSION** 

For the foregoing reasons, the Applicant respectfully requests that the Rezoning

Application at issue be approved. The Applicant also invites and welcomes any comments from

Staff or other officials of DeKalb County so that such recommendations or input might be

incorporated as conditions of approval of this Application. Please note that the Applicant's Notice

of Constitutional Allegations and Preservation of Constitutional Rights have been submitted with

this Application and are attached hereto and by this reference incorporated herein.

This 24<sup>th</sup> day of February, 2021.

Respectfully submitted,

Michèle L. Battle, Esq.

Attorney For Applicant

#### NOTICE OF CONSTITUTIONAL ALLEGATIONS AND PRESERVATION OF

#### **CONSTUTIONAL RIGHTS**

The portions of the DeKalb County Zoning Ordinance, facially and as applied to the Subject Property, which restrict or classify or may restrict or classify the Subject Property so as to prohibit its development as proposed by the Applicant are or would be unconstitutional in that they would destroy the Applicant's property rights without first paying fair, adequate and just compensation for such rights, in violation of the Fifth Amendment and Fourteenth Amendment of the Constitution of the United States and Article I, Section I, Paragraph I of the Constitution of the State of Georgia of 1983, Article I, Section III, Paragraph I of the Constitution of the State of Georgia of 1983, and would be in violation of the Commerce Clause, Article I, Section 8, Clause 3 of the Constitution of the United States.

The application of the DeKalb County Zoning Ordinance to the Subject Property which restricts its use to any classification other than that proposed by the Applicant is unconstitutional, illegal, null and void, constituting a taking of Applicant's Property in violation of the Just Compensation Clause of the Fifth Amendment to the Constitution of the United States, Article I, Section I, Paragraph I, and Article I, Section III, Paragraph I of the Constitution of the State of Georgia of 1983, and the Equal Protection and Due Process Clauses of the Fourteenth Amendment to the Constitution of the United States denying the Applicant an economically viable use of its land while not substantially advancing legitimate state interests.

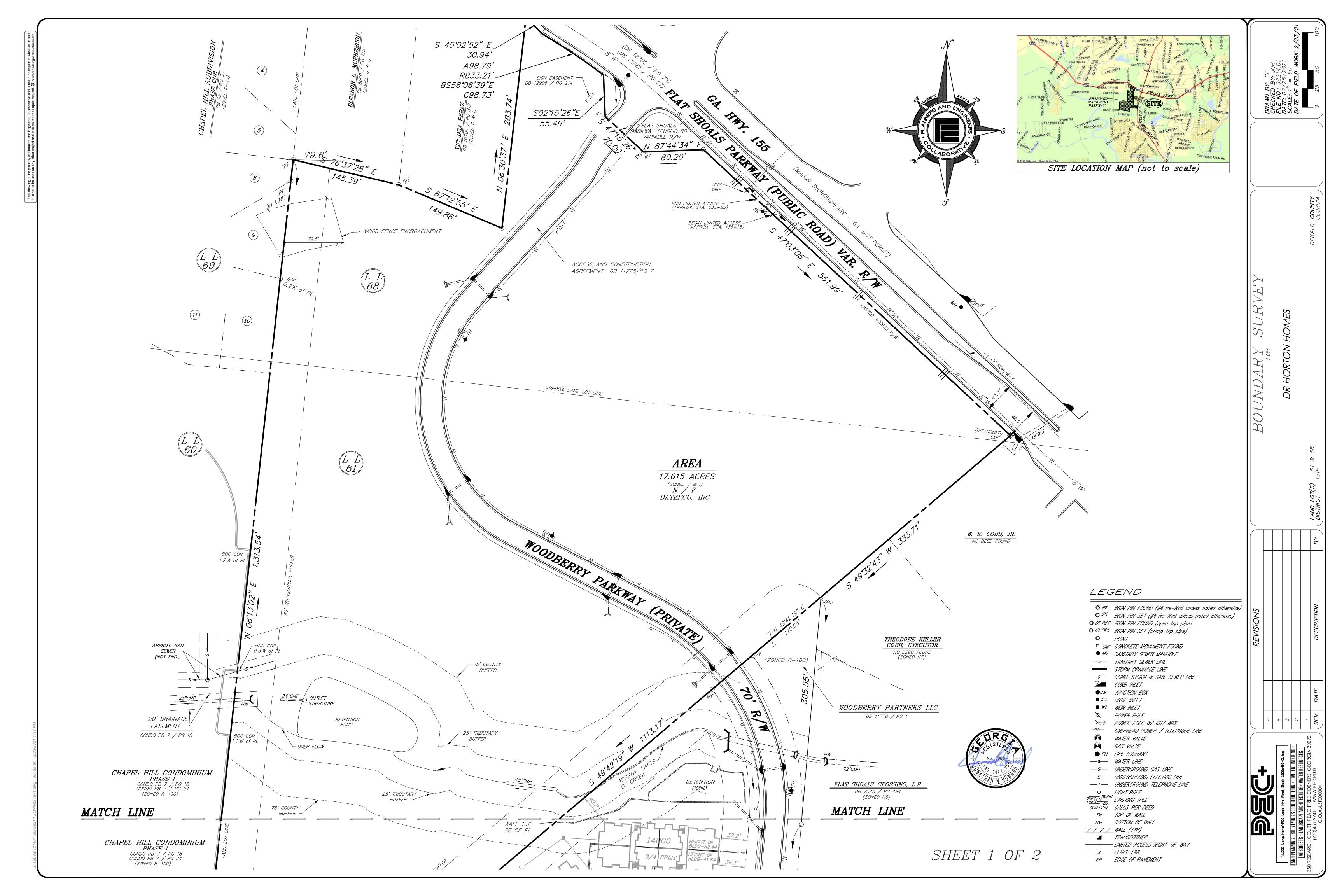
A denial of this Application would constitute an arbitrary irrational abuse of discretion and unreasonable use of the zoning power because they bear no substantial relationship to the public health, safety, morality or general welfare of the public and substantially harm the Applicant in violation of the due process and equal protection rights guaranteed by the Fifth Amendment and Fourteenth Amendment of the Constitution of the United States, and Article I, Section I, Paragraph I and Article I, Section III, Paragraph 1 of the Constitution of the State of Georgia.

A refusal by the DeKalb County Board of Commissioners to rezone the Subject Property to the classification as requested by the Applicant would be unconstitutional and discriminate in an arbitrary, capricious and unreasonable manner between the Applicant and owners of similarly situated property in violation of Article I, Section I, Paragraph II of the Constitution of the State of Georgia of 1983 and the Equal Protection Clause of the Fourteenth Amendment to the Constitution of the United States. Any rezoning of the Property subject to conditions which are different from the conditions requested by the Applicant, to the extent such different conditions would have the effect of further restricting Applicant's utilization of the property, would also constitute an arbitrary, capricious and discriminatory act in zoning the Subject Property to an unconstitutional classification and would likewise violate each of the provisions of the State and Federal Constitutions set forth hereinabove.

A refusal to allow the rezoning in questions would be unjustified from a fact-based standpoint and instead would result only from constituent opposition, which would be an unlawful delegation of authority in violation of Article IX, Section II, Paragraph IV of the Georgia Constitution.

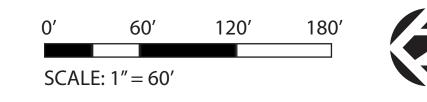
A refusal to allow the rezoning in question would be invalid inasmuch as it would be denied pursuant to an ordinance which is not in compliance with the Zoning Procedures Law, O.C.G.A Section 36-66/1 et seq., due to the manner in which the Ordinance as a whole and its map(s) have been adopted.

The existing zoning classification on the Subject Property is unconstitutional as it applies to the Subject Property. This notice is being given to comply with the provisions of O.C.G.A. Section 36-11-1 to afford the County an opportunity to revise the Property to a constitutional classification. If action is not taken by the County to rectify this unconstitutional zoning classification within a reasonable time, the Applicant is hereby placing the County on notice that it may elect to file a claim in the Superior Court of DeKalb County demanding just and adequate compensation under Georgia law for the taking of the Subject Property, diminution of value of the Subject Property, attorney's fees and other damages arising out of the unlawful deprivation of the Applicant's property rights.











DISCLAIMER: DESIGN IS CONCEPTUAL AT THIS STAGE, AND SUBJECT TO CHANGE DURING DESIGN DEVELOPMENT.







#### DeKalb County Department of Planning & Sustainability

Lee May Interim Chief Executive Officer





#### REZONE APPLICATION AUTHORIZATION

Completion of this form is required if the individual making the request is not the owner of the property.

0 00 01				
DATE: 2-22-21				
CHECK TYPE OF APPLICATION:				
( ) LAND USE PLAN				
(x) REZONE				
( ) MINOR MODIFICATION				
TO WHOM IT MAY CONCERN:				
(1) (WE).	Daterco, Inc.			
	ame of owner(s))		-	•
(Name of Applicar	c. c/o Battle Law, P.C nt or Agent Represen			
Notary Public  ALAN J. LIPHART  MY COMMISSION # GG931550  EXPIRES: November 13, 2023	Daterco, Ins. Owner	m <sup>l</sup> o f	Lier	ny )

330 West Ponce de Leon Avenue — Saites 100-500 — Decatus, Georgia — 30030 (voice) 404.377.2155 — (Planning Fee) (404) 371-4556 (Development Fee) (404) 371-3007 Web Actives a filty instruction boundaries programment and (404) 371-3007 (etc.) (2016) (etc.) (et

Pleasand 2/1/11

#### Campaign Contribution Disclosure Statements Last Updated 2/24/2021

#### CAMPAIGN CONTRIBUTIONS DISCLOSURE STATEMENT

Pursuant to the provisions of 36 O.C.G.A. 67(A), please find below a list of those contributions made by Michèle L Battle or Battle Law, P.C. in the past two years, aggregating \$250.00 or more, to local government officials who will consider this application.

NAME OF	OFFICIAL	AMOUNT OF
GOV'T OFFICIAL	POSITION	CONTRIBUTION
Ted Terry	Commissioner	\$500
Mereda Davis Johnson	Commissioner	\$250

Printed Name: Michele I, Battle

11/01/2018 MMA



# DEPARTMENT OF PLANNING & SUSTAINABILITY

WHAT TO KNOW BEFORE YOU FILE YOUR	APPLICATION
Pre-submittal Community Meeting: Review Calendar Dates:	PC: BOC:
Letter of Intent:Impact Analysis: Owner Authorization(s):	_ Campaign Disclosure:
Zoning Conditions: Community Council Meeting: Pul	blic Notice, Signs:
Tree Survey, Conservation: Land Disturbance Permit (LDP):	Sketch Plat:
Bldg. Permits: Business License:	State License:
Lighting Plan: Tent Permit: Submittal Format: NO STAPL	ES, NO BINDERS PLEASE
Review of Site Plan	
Density: Density Bonuses: Mix of Uses:O_1	pen Space: Enhanced
Open Space: Setbacks: front sides side corner	
Enoute on Side Collici	rear Lot Size: Buffers:
Parking I at I and against D. 11	
Ctuates and Control of the Control o	
Orientation: D11 C	Bldg. Height: Bldg.
Facada Dasiana	Fenestration:
Possible Variances: 7BD	Landscape Strip:
Comments: Chapel Park HOA was contacted.	
OF 122 write 72 will be to the P	
of 122 units, 72 will be reas entry. fro	ntentry-/cargange
- William - Call Gallage . I populated romination	2 110-11-11
The Braces Exculas min. onlen	space (40% monosed
Planner: Mulora Aurman	Date 2/25/21
REZONING: RE. RLG. R-100 R-85 P. 75 P. CO. NOTE: D. CO. N	
REZONING: RE, RLG, R-100, R-85, R-75, R-60, MHP, RSM, MR-1 RNC, MR-2, HR-1, HR-2, HR-3, MU-1, MU-2, MU-3, MU-4, MU-5	\$500.00
OI, OD, OIT, NS, C1, C2, M, M2	\$750.00 \$750.00
LAND USE MAP AMENDMENT	
SPECIAL LAND USE PERMIT	\$500.00
p:\current_planning\forms\application forms 2018\pre application conference form.docx	\$400.00
The street with the street win the street with the street with the street with the street with	

#### REZONING DESCRIPTION

ALL THAT TRACT OR PARCEL OF LAND lying and being in Land Lots 61 & 68 of the 15th District, Dekalb County, Georgia and being more particularly described as follows:

BEGINNING at the intersection of the southwestern right-of-way line of Flat Shoals Parkway, also known as Georgia Highway 155 (variable right-of-way) and the proposed northwestern rightof-way line of Woodberry Parkway (proposed 70' right-of-way); thence along said right-of-way line of Flat Shoals Parkway the following courses and distances: South 47 degrees 15 minutes 26 seconds East a distance of 70.00 feet to a point; thence North 87 degrees 44 minutes 34 seconds East a distance of 80.20 feet to a point; thence South 47 degrees 3 minutes 6 seconds East a distance of 561.99 feet to a point; thence leaving said right-of-way line South 49 degrees 32 minutes 43 seconds West a distance of 333.71 feet to a point; thence South 49 degrees 42 minutes 19 seconds West a distance of 120.65 feet to a point; thence continue Southwesterly along said line, a distance of 70.12 feet; thence continue Southwesterly along said line, a distance of 922.40 feet; thence North 6 degrees 13 minutes 2 seconds East a distance of 1,313.54 feet to a point; thence South 76 degrees 37 minutes 28 seconds East a distance of 145.39 feet to a point; thence South 67 degrees 12 minutes 55 seconds East a distance of 149.86 feet to a point; thence North 6 degrees 30 minutes 37 seconds East a distance of 283.74 feet to a point; thence South 45 degrees 2 minutes 52 seconds East a distance of 30.94 feet to a point; thence 98.79 feet along an arc of a curve to the right, said curve having a radius of 833.21 feet and a chord bearing and distance of South 56 degrees 6 minutes 39 seconds East 98.73 feet to a point; thence South 2 degrees 15 minutes 26 seconds East a distance of 55.49 feet to a point to a point and the TRUE POINT OF BEGINNING.

Said tract containing 17.615 acres.



**NOTE:** PLEASE RETURN ALL COMMENTS VIA EMAIL OR FAX TO EXPEDITE THE PROCESS TO MICHELE M ALEXANDER mmalexander@dekalbcountyga.gov OR JOHN REID IREID@DEKALBCOUNTYGA.GOV

Case No.: <u>Z-21-1244671</u>
Parcel I.D. #:15-061-03-001
Address: 4743 Flat Shoals Pkwy
Decatur, Georgia
WATER:
Size of existing water main: <u>8" DI &amp; 16" DI Water Main</u> (adequate inadequate)
Distance from property to nearest main: Adjacent to Property
Size of line required, if inadequate: <u>N/A</u>
SEWER:
Outfall Servicing Project: Snapfinger Creek Basin
Is sewer adjacent to property: Yes (X) No ( ) If no, distance to nearest line:
Water Treatment Facility: Snapfinger WTF () adequate () inadequate
Sewage Capacity; * (MGPD) Current Flow: 21.77 (MGPD)
COMMENTS:
* Please note that the sewer capacity has not been reviewed or approved for this project. A Sewer Capacity Request (SCR) must be completed and submitted for review. This can be a lengthy process and should be addressed early in the process.
Downstream, wet-weather Sewer Soil, DT
Downstream, wet-weather Sewer Spill, DT Dec. 2020 map
Signature:



The following areas below may warrant comments from the Development Division. Please respond accordingly as the issues relate to the proposed request and the site plan enclosed as it relates to Chapter 14. You may address applicable disciplines.

#### **DEVELOPMENT ANALYSIS:**

#### • Transportation/Access/Row

Consult the Georgia DOT as well as the DeKalb County Transportation Department prior to land development permit. Verify widths from the centerline of the roadways to the property line for possible right-of-way dedication. Improvements within the right-of-way may be required as a condition for land development application review approval. Safe vehicular circulation is required. Paved off-street parking is required.

#### • Storm Water Management

Compliance with the Georgia Stormwater Management Manual, DeKalb County Code of Ordinances 14-40 for Stormwater Management and 14-42 for Storm Water Quality Control, to include Runoff Reduction Volume where applicable is required as a condition of land development permit approval. Use Volume Three of the G.S.M.M. for best maintenance practices. Use the NOAA Atlas 14 Point Precipitation Data set specific to the site.. Recommend Low Impact Development features/ Green Infrastructure be included in the proposed site design to protect as much as practicable the statewaters and special flood hazard areas.

#### Flood Hazard Area/Wetlands

The presence of FEMA Flood Hazard Area was not indicated in the County G.I.S. mapping records for the site; and should be noted in the plans at the time of any land development permit application. Encroachment of flood hazard areas require compliance with Article IV of Chapter 14 and FEMA floodplain regulations.

#### • Landscaping/Tree Preservation

Landscaping and tree preservation plans for any building, or parking lot must comply with DeKalb County Code of Ordinances 14-39 as well as Chapter 27 Article 5 and are subject to approval from the County Arborist.

#### • Tributary Buffer

State water buffer was reflected in the G.I.S. records for the site. Typical state waters buffer have a 75' undisturbed stream buffer and land development within the undisturbed creek buffer is prohibited without a variance per DeKalb County Code of Ordinances 14-44.1.

#### • Fire Safety

Plans for land development permit must comply with Chapter 12 DeKalb County Code for fire protection and prevention.

#### Zoning Comments 4.19.21

N1. SR 8- GDOT review and permits required prior to DeKalb permitting. GDOT District 7: <a href="mailto:juhatch@dot.ga/gov">juhatch@dot.ga/gov</a> Existing curb cut must be modified to come in at a 90 degree angle. Lawrenceville Hwy is a major arterial. Please see Chapter 5 of the Zoning Code and Section 14-190 of the Land Development Code for required infrastructure improvements. Dedicate 50 feet of right of way from centerline OR the amount to include all public infrastructure, whichever greater. Requires bike lanes (or multiuse path), 6-foot sidewalks, streetlights, 10-foot landscape strip.

N2. Private road must be brought up to current standards either as a road or a driveway. We have lots of problem with truck parking in the immediate area (the public part).

N3. Jamieson Place and Market Street both local residential. Please see Chapter 5 of the Zoning Code and Section 14-190 of the Land Development Code for required infrastructure improvements. Dedicate 27.5 feet of right of way from centerline OR the amount to include all public infrastructure, whichever greater. Requires 6-foot sidewalks, streetlights, 6-foot landscape strip. Reviewer will be looking at driveway placement in relationship with the intersection during the development review process- please maximize during design.

#### N4. No comments

N5.. SR 155- GDOT review and permits required prior to DeKalb permitting. GDOT District 7: <a href="mailto:juhatch@dot.ga/gov">juhatch@dot.ga/gov</a> Flat Shoals Parkway is a major arterial. Please see Chapter 5 of the Zoning Code and Section 14-190 of the Land Development Code for required infrastructure improvements. Please be aware of the minimum number of access points for the number of units this road would serve. Complete a traffic signal warrant study at the intersection of Flat Shoals Pkwy at Woodberry Pkwy to include analysis on the number of required exit lanes. Dedicate 50 feet of right of way from centerline OR the amount to include all public infrastructure, whichever greater. Requires bike lanes (or multiuse path), 6-foot sidewalks, streetlights, 10-foot landscape strip.

N6. South Indian Creek Road is classified as a collector street. Please see Chapter 5 of the Zoning Code and Section 14-190 of the Land Development Code for required infrastructure improvements. Dedicate 35 feet of right of way from centerline OR the amount to include all public infrastructure, whichever greater. Requires bike lanes (or multiuse path), 6-foot sidewalks, streetlights, 10-foot landscape strip.

#### DEKALB COUNTY

#### Board of Health

#### 04/19/2021

To: Mr. John Reid, Senior Planner

From: Ryan Cira, Environmental Health Manager Cc: Alan Gaines, Technical Services Manager

Re: Rezone Application Review

#### General Comments:

DeKalb County Health Regulations prohibit use of on-site sewage disposal systems for:

- multiple dwellings
- food service establishments
- hotels and motels
- · commercial laundries
- funeral homes
- schools
- · nursing care facilities
- personal care homes with more than six (6) clients
- child or adult day care facilities with more than six (6) clients
- residential facilities containing food service establishments

If proposal will use on-site sewage disposal, please contact the Land Use Section (404) 508-7900.

Any proposal, which will alter wastewater flow to an on-site sewage disposal system, must be reviewed by this office prior to construction.

This office must approve any proposed Food Service Operations, Tourist Accommodations, Body Art Studios, Swimming Pools and Water Parks prior to starting construction.

Public health recommends the inclusion of sidewalks to continue a preexisting sidewalk network or begin a new sidewalk network. Sidewalks can provide safe and convenient pedestrian access to a community-oriented facility and access to adjacent facilities and neighborhoods.

For a public transportation route, there shall be a 5ft. sidewalk with a buffer between the sidewalk and the road. There shall be enough space next to sidewalk for bus shelter's concrete pad installation. Recommendation: Provide trash can with liner at each bus stop with bench and monitor for proper removal of waste.

Since DeKalb County is classified as a Zone 1 radon county, this office recommends the use of radon resistant construction.

#### Board of Health

N.1 Z-21-1244664 18-116-01-031

2382 Lawrenceville Highway, Decatur, GA 30033

Commission District: 4 Super District: 6

Acreage: .81 acres

- Please review general comments.

N.2 CZ-21-12446688 15-096-02-002,009, -010, & 071, and 15-065-02-04

3138 Snapfinger Road, Decatur GA Commission District: 5 Super District: 3

Acreage: 6.89 acres

- Please review general comments.

N.3 Z-21-1244669 18-067-03-011

3720 Jamieson Place, Clarkston, GA Commission District: 4 Super District: 6

Acreage: .44 acres

- Septic installed October 22,1999

- 1000 gallons

Please review general comments.

N.4 SLUP-19-1243861 15-041-01-152

2902 Cedar Trace Drive, Ellenwood, GA 30294

Commission District: 3 Super District: 6

Acreage: .4 acres

Please see general comments.

N.5 Z-21-1244671 15-061-03-001

4743 Flat Shoals Pkwy, Decatur, GA 30034

Commission District: 03 Super District: 07

Acreage: 17.52 acres

Please review general comments.

N.6 CZ-21-1244672 15-195-08-035

Stone Mountain, GA 30038

Acreage: 1.11 acres

Septic installed in surrounding area.

Please review general comments.

**DeKalb County Board of Health** 

445 Winn Way – Box 987 Decatur, GA 30031 404.294.3700 • www.dekalbhealth.net

## **DeKalb County School District Development Review Comments**

 Submitted to:
 DeKalb County
 Case #:
 Z-21-1244671

 Parcel #:
 15-061-03-001

Name of Development: 4743 Flat Shoals Parkway

**Location:** Flat Shoals Parkway and Woodberry Parkway

**Description:** 120 townhomes proposed on currently vacant land

Impact of Development: When fully constructed, this development would be expected to generate 44 students: 13 at Bob

Mathis Elementary School, 6 at Chapel Hill Middle School, 11 at Southwest DeKalb High School, 14 at other DCSD schools, and 0 at private school. All three neighborhood schools are expected to

**Analysis Date:** 

4/12/2021

have capacity for new students from this development

Current Condition of Schools	Bob Mathis Elementary School	Chapel Hill Middle School	Southwest DeKalb High School	Other DCSD Schools	Private Schools	Total
Capacity	423	1,084	1,850			
Portables	4	0	0			
Enrollment (Fcast. Oct. 2021)	382	765	1,270			
Seats Available	41	319	580			
Utilization (%)	90.3%	70.6%	68.6%			
New students from development	13	6	11	14	0	44
New Enrollment	395	771	1,281	]		
New Seats Available	28	313	569			
New Utilization	93.4%	71.1%	69.2%			

		Attend	Attend other		
		Home	DCSD	Private	
Yield Rates		School	School	School	Total
Elementary		0.1049	0.0670	0.0026	0.0582
Middle		0.0530	0.0237	0.0000	0.0256
High		0.0896	0.0209	0.0020	0.0375
Total		0.0825	0.0372	0.0016	0.0404
Student Calculations					
Proposed Units		120	1		
Unit Type		TH			
Cluster	Southwest D	eKalb High School			
	•	Attend	Attend other		
		Home	DCSD	Private	
Units x Yield		School	School	School	Total
Elementary		12.59	8.04	0.31	20.94
Middle		6.36	2.85	0.00	9.21
High		10.75	2.51	0.25	13.51
Total		29.70	13.40	0.56	43.66
		Attend	Attend other		
		Home	DCSD	Private	
Anticipated Stud	ents	School	School	School	Total
Bob Mathis Elementar	y School	13	8	0	21
Chapel Hill Middle S	School	6	3	0	9
Southwest DeKalb Hig	h School	11	3	0	14
Total		30	14	0	44





NOTE: PLEASE RETURN ALL COMMENTS VIA EMAIL OR FAX TO EXPEDITE THE PROCESS TO MICHELLE ALEXANDER MMALEXANDER@DEKALBCOUNTYGA.GOV OR JOHN REID JREID@DEKALBCOUNTYGA.GOV

## COMMENTS FORM: PUBLIC WORKS TRAFFIC ENGINEERING

Case No.: Z-21-/244671 Parcel I.D. #: /	5-061-03-001
Address: 4743	3-1-1-
· · · · · · · · · · · · · · · · · · ·	
Flor Shorts PKWy DECATOR GO	
DECATOR (D'	
Adjacent	Roadway (s):
(classification)	(classification)
Capacity (TPD)	Capacity (TPD)
Latest Count (TPD) Hourly Capacity (VPH)	
Peak Hour. Volume (VPH)	Peak Hour. Volume (VPH)
Existing number of traffic lanes Existing right of way width	
Proposed number of traffic lanes	Proposed number of traffic lanes
Proposed right of way width	
Please provide additional information relating to the following s	statement.
According to studies conducted by the Institute of Traffic Engin generate an average of fifteen (15) vehicle trip end (VTE) per 1, factor. Based on the above formula, thesquare foot pla with approximatelypeak hour vehicle trip ends.	000 square feet of floor area, with an eight (8%) percent peak hou
Single Family residence, on the other hand, would generate ten peak hour factor. Based on the above referenced formula, the a maximum of units per acres, and the given fact that the p vehicle trip end, and peak hour vehicle trip end would be ge	(Single Family Residential) District designation which allows roject site is approximatelyacres in land area,daily
COMMENTS:	
Plans and field reviewed.	May want to consult
GADOT BECAUSE OF FLA	1 Sheals PKWy Ac
Uslume on Flat Shorts	PKWV. Will need
C.D.O.T 22-012	They ? Volid Heed
GOOT approvace	
	Signature: De Savid M LOSS
	Signature: NAVID M 1-353

//0.621./200 (0) 770.621.7271 (f) DeKalbCountyga.gov

Watershed Management 1580 Roadhaven Drive Stone Mountain, GA 30083

#### Reginald D. Wells, Director



Chief Executive Officer Michael Thurmond

**Board of Commissioners** 

District 1 Robert Patrick

> District 2 Jeff Rader

District 3 Larry Johnson

District 4

Stephen Bradshaw

District 5 Mereda Davis Johnson

District 6

Edward "Ted" Terry

Lorraine Cochran-Johnson

LaSondra H. Hill

April 19, 2021

Planning & Sustainability Division

FROM:

DATE:

TO:

Della A. Taylor, PE

Planning and Development Manager Division of Planning & Development

RE:

MAY 2021 Rezone Application(s) for Planning Commission and Board of Commissioners

**MEMORANDUM** 

Public Hearing

Attached is the Water and Sewer information requested for the rezoning cases in question.

Please be aware that projects may be located within a Sanitary Sewer capacity restricted area.

If additional information is required, please call me directly at @ 404-376-4124.

Della A. Taylor, PE

Planning and Development Manager Division of Planning & Development



**NOTE:** PLEASE RETURN ALL COMMENTS VIA EMAIL OR FAX TO EXPEDITE THE PROCESS TO MICHELLE M ALEXANDER <a href="mmalexander@dekalbcountyga.gov">mmalexander@dekalbcountyga.gov</a> OR JOHN REID <a href="mailto:IREID@DEKALBCOUNTYGA.gov">IREID@DEKALBCOUNTYGA.gov</a>

Case No.: <u>Z-21-1244664</u>
Parcel I.D. #: <u>18-116-01-031</u>
Address: 2382 Lawrenceville Highway
Decatur, Georgia
WATER:
Size of existing water main: 6" CI & 24" DI Water Main (adequate inadequate)
Distance from property to nearest main: Adjacent to Property
Size of line required, if inadequate: <u>N/A</u>
SEWER:
Outfall Servicing Project: South Fork Peachtree Creek Basin
Is sewer adjacent to property: Yes () No (X) If no, distance to nearest line: <u>Approximately 176 feet East of property</u>
Water Treatment Facility: R. M. Clayton WTF () adequate () inadequate
Sewage Capacity; * (MGPD) Current Flow: 127 (MGPD)
COMMENTS:
* Please note that the sewer capacity has not been reviewed or approved for this project. A Sewer Capacity Request (SCR) must be completed and submitted for review. This can be a lengthy process and should be addressed early in the process.
Downstream, unresolved wet-weather sewer
Spill. (Dec. 2020 map) DT
Signature: Carlo



**NOTE:** PLEASE RETURN ALL COMMENTS VIA EMAIL OR FAX TO EXPEDITE THE PROCESS TO **MICHELLE M ALEXANDER** <u>mmalexander@dekalbcountyga.gov</u> OR **JOHN REID** <u>IREID@DEKALBCOUNTYGA.GOV</u>

Case No.:CZ-21-1244668	040 DT
Parcel I.D. #: 15-096-02-002, 15-096-02-009, 15-096-02-010, 15-0	96-02-071, & 15-065-02-004
Address: 3138 Snapfinger Road  Decatur, Georgia 3003A-3625	
WATER:	
Size of existing water main: 6" CI Water Main (adequate	e'inadequate)
Distance from property to nearest main: Adjacent to Property	
Size of line required, if inadequate: N/A	
SEWER:	***************************************
Outfall Servicing Project: Snapfinger Creek Basin	
Is sewer adjacent to property: Yes (X) No ( ) If no, distance to	nearest line:
Water Treatment Facility: <u>Snapfinger WTF</u> () ade	quate ( ) inadequate
Sewage Capacity; _*_ (MGPD)	Current Flow: 21.77 (MGPD)
COMMENTS:	
* Please note that the sewer capacity has not been reviewed or approved must be completed and submitted for review. This can be a lengthy proc	
Downstream wet-weather	sewer soill. Dt
Downstream wet-weather Dec. 2020 map	
,	
Signate	ire: Carlo (1)



**NOTE:** PLEASE RETURN ALL COMMENTS VIA EMAIL OR FAX TO EXPEDITE THE PROCESS TO MICHELLE M ALEXANDER mmalexander@dekaibcountyga.gov OR JOHN REID [REID@DEKALBCOUNTYGA.GOV]

Case No.: <u>Z-21-1244669</u>	
Parcel I.D. #: <u>18-067-03-011</u>	
Address: <u>3720 Jamieson Place</u>	
Clarkston, Georgia	
WATER:	
Size of existing water main: 6" DI & 8" DI Water Main	_(adequate/inadequate)
Distance from property to nearest main: Adjacent to Property	
Size of line required, if inadequate: N/A	
SEWER:	
Outfall Servicing Project: <u>Indian Creek Basin</u>	
Is sewer adjacent to property: Yes () No ( X) If no, distance to property	o nearest line: <u>Approximately 107 feet Southeast of</u>
Water Treatment Facility: Snapfinger Creek WTF	_ ( ) adequate ( ) inadequate
Sewage Capacity; _*_ (MGPD)	Current Flow: 21.77 (MGPD)
COMMENTS:	
* Please note that the sewer capacity has not been reviewed or approve must be completed and submitted for review. This can be a lengthy pro-	d for this project. A Sewer Capacity Request (SCR) ocess and should be addressed early in the process.
Sewer capacity respected Creek, December 2020 may	Upper Snapfinger p. Dr
·	
Signa	ature: Carlo



**NOTE:** PLEASE RETURN ALL COMMENTS VIA EMAIL OR FAX TO EXPEDITE THE PROCESS TO MICHELLE M ALEXANDER <a href="mmalexander@dekalbcountyga.gov">mmalexander@dekalbcountyga.gov</a> OR JOHN REID <a href="mailto:IREID@DEKALBCOUNTYGA.GOV">IREID@DEKALBCOUNTYGA.GOV</a>

Case No.: <u>SLUP-19-1243861</u>	
Parcel I.D. #:15-041-01-152	
Address: 2902 Cedar Trace Drive	
Ellenwood, Georgia	
WATER:	
Size of existing water main: <u>8" DI Water Main</u> adequa	nte/inadequate)
Distance from property to nearest main: Adjacent to Property	<del>-</del>
Size of line required, if inadequate: N/A	
GDW/DD	
SEWER:	
Outfall Servicing Project: Blue Creek Basin	
Is sewer adjacent to property: Yes (X) No ( ) If no, distance to	o nearest line:
Water Treatment Facility: Snapfinger Creek WTF	_ ( ) adequate ( ) inadequate
Sewage Capacity; _*_ (MGPD)	Current Flow: 21.77 (MGPD)
COMMENTS:	
* Please note that the sewer capacity has not been reviewed or approved must be completed and submitted for review. This can be a lengthy pro-	d for this project. A Sewer Capacity Request (SCR) ocess and should be addressed early in the process.
Downstream, wet weather	Sewer spills Dec2000
map DT	
Signa	iture: Carolos S



**NOTE:** PLEASE RETURN ALL COMMENTS VIA EMAIL OR FAX TO EXPEDITE THE PROCESS TO MICHELE M ALEXANDER mmalexander@dekalbcountyga.gov OR JOHN REID IREID@DEKALBCOUNTYGA.GOV

Case No.: <u>Z-21-1244671</u>
Parcel I.D. #:15-061-03-001
Address: 4743 Flat Shoals Pkwy
Decatur, Georgia
WATER:
Size of existing water main: <u>8" DI &amp; 16" DI Water Main</u> (adequate inadequate)
Distance from property to nearest main: Adjacent to Property
Size of line required, if inadequate: <u>N/A</u>
SEWER:
Outfall Servicing Project: Snapfinger Creek Basin
Is sewer adjacent to property: Yes (X) No ( ) If no, distance to nearest line:
Water Treatment Facility: Snapfinger WTF () adequate () inadequate
Sewage Capacity; * (MGPD) Current Flow: 21.77 (MGPD)
COMMENTS:
* Please note that the sewer capacity has not been reviewed or approved for this project. A Sewer Capacity Request (SCR) must be completed and submitted for review. This can be a lengthy process and should be addressed early in the process.
Downstream, wet-weather Sewer Soil, DT
Downstream, wet-weather Sewer Spill, DT Dec. 2020 map
Signature:



**NOTE:** PLEASE RETURN ALL COMMENTS VIA EMAIL OR FAX TO EXPEDITE THE PROCESS TO MICHELLE M ALEXANDER <a href="mmalexander@dekalbcountyga.gov">mmalexander@dekalbcountyga.gov</a> OR JOHN REID <a href="mailto:IREID@DEKALBCOUNTYGA.GOV">IREID@DEKALBCOUNTYGA.GOV</a>

ase No.:CZ-21-1244672
arcel I.D. #:15-195-08-035
ddress: 1630 South Indian Creek Drive
Stone Mountain, Georgia
VATER:
ize of existing water main: 6" CI & 24" DI Water Main (adequate inadequate)
istance from property to nearest main: Adjacent to Property
ize of line required, if inadequate: <u>N/A</u>
EWER:
outfall Servicing Project: Snapfinger Creek Basin
sewer adjacent to property: Yes (X) No ( ) If no, distance to nearest line:
Vater Treatment Escility: Spenfinger WTF () adequate () inadequate
Vater Treatment Facility: Snapfinger WTF () adequate () inadequate
ewage Capacity; * (MGPD)  Current Flow: 21.77 (MGPD)
ewage Capacity; _* (MGPD) Current Flow: _21.77 (MGPD)
Current Flow: _21.77 (MGPD)  OMMENTS:  Please note that the sewer capacity has not been reviewed or approved for this project. A Sewer Capacity Request (SCR) just be completed and submitted for review. This can be a lengthy process and should be addressed early in the process.
ewage Capacity; _*_ (MGPD)  Current Flow: _21.77 (MGPD)  OMMENTS:  Please note that the sewer capacity has not been reviewed or approved for this project. A Sewer Capacity Request (SCR) just be completed and submitted for review. This can be a lengthy process and should be addressed early in the process.  Capacity restricted area at
Current Flow: 21.77 (MGPD)  OMMENTS:  Please note that the sewer capacity has not been reviewed or approved for this project. A Sewer Capacity Request (SCR) must be completed and submitted for review. This can be a lengthy process and should be addressed early in the process.  Capacity restricted area at
Current Flow: 21.77 (MGPD)  OMMENTS:  Please note that the sewer capacity has not been reviewed or approved for this project. A Sewer Capacity Request (SCR) just be completed and submitted for review. This can be a lengthy process and should be addressed early in the process.  Capacity restricted area III
Current Flow: 21.77 (MGPD)  OMMENTS:  Please note that the sewer capacity has not been reviewed or approved for this project. A Sewer Capacity Request (SCR) just be completed and submitted for review. This can be a lengthy process and should be addressed early in the process.  Capacity restricted area III
Current Flow: 21.77 (MGPD)  OMMENTS:  Please note that the sewer capacity has not been reviewed or approved for this project. A Sewer Capacity Request (SCR) just be completed and submitted for review. This can be a lengthy process and should be addressed early in the process.  Capacity restricted area III

#### **NEXT STEPS**

Following an approval of this zoning action, one or several of the following may be required:

**Land Disturbance Permit** (Required for of new building construction on non-residential properties, or land disturbance/improvement such as storm water detention, paving, digging, or landscaping.)

**Building Permit** (New construction or renovation of a building (interior or exterior) may require full plan submittal or other documentation. zoning, site development, watershed and health department standards will be checked for compliance.)

**Certificate of Occupancy** (Required prior to occupation of a commercial space and for use of property for any business type. The issuance follows the review of submitted plans if required based on the type occupancy.)

**Plat Approval** (Required if any parcel is being subdivided, re-parceled, or combined. Issued "administratively"; no public hearing required.)

**Sketch Plat Approval** (Required for the subdivision of property into three lots or more. Requires a public hearing by the Planning Commission.)

**Overlay Review** (Required review of development and building plans for all new construction or exterior modification of building(s) located within a designated overlay district.)

**Historic Preservation** (Certificate of Appropriateness required for any proposed changes to building exteriors or improvements to land when located within the Druid Hills or the Soapstone Geological Historic Districts. Historic Preservation Committee public hearing may be required.)

**Variance or Special Exception** (Required seeking relief from any development standards of the Zoning Ordinance. A public hearing and action by the Board of Appeals are required for most variances.)

**Minor Modification** (Required if there are any proposed minor changes to zoning conditions that were approved by the Board of Commissioners. The review is administrative if the changes are determined to be minor as described by Zoning Code.)

**Major Modification** (Required submittal of a complete zoning application for a public hearing if there are any proposed changes to zoning conditions approved by the Board of Commissioner on a prior rezoning.)

**Business License** (Required for any business or non-residential enterprise operating in Unincorporated DeKalb County, including in-home occupations).

**Alcohol License** (Required permit to sell alcohol for consumption on-site or packaged for off-site consumption. Signed and sealed distance survey is required. Background checks will be performed.)

<u>Each of the approvals and permits listed above require submittal of application, fees and supporting documents.</u> Please consult with the appropriate department/division.